KELLAHIN AND KELLAHIN

ATTORNEYS AT LAW

EL PATIO BUILDING

117 NORTH GUADALUPE POST OFFICE BOX 2265

SANTA FE, NEW MEXICO 87504-2265

TELEPHONE (505) 982-4285 TELEFAX (505) 982-2047

JASON KELLAHIN (RETIRED 1991)

*NEW MEXICO BOARD OF LEGAL SPECIALIZATION RECOGNIZED SPECIALIST IN THE AREA OF NATURAL RESOURCES-OIL AND GAS LAW

W THOMAS KELLAHIN*

POM

October 17, 1994

HAND DELIVERED

Mr. Michael E. Stogner Chief Hearing Examiner Oil Conservation Division P. O. Box 2088 Santa Fe. New Mexico 87501 OCT 1994

RECEIVED
Land Dept.

Re: Albright A Well No. 1, A-25-30N-11W Application of Meridian Oil Inc.

for downhole commingling, San Juan County, New Mexico

Dear Mr. Stogner:

On behalf of Meridian Oil Inc., please find enclosed our referenced application which we request be set for hearing on the next available Examiner's docket now scheduled for November 10, 1994.

By copy of this letter and application, sent certified mail, we are notifying all interested parties of their right to appear at the hearing and participate in this case, including the right to present evidence either in support of or in opposition to the application and that failure to appear at the hearing may preclude them from any involvement in this case at a later date

NMOCD Application Meridian Oil Inc. Page 2

Pursuant to the Division's Memorandum 2-90, all parties are hereby informed that if they appear in this case, then they are requested to file a Pre-Hearing Statement with the Division not later than 4:00 PM on Friday, November 4, 1994, with a copy delivered to the undersigned.

Also enclosed is our proposed advertisement of this case for the NMOCD docket.

Very truly yours.

W. Thomas Kellahin

WTK/wtk Enclosure

cc:

Meridian Oil Inc. and

By Certified Mail - Return Receipt

All Interested Parties

NMOCD Application Meridian Oil Inc. Page 3

PROPOSED ADVERTISEMENT

Case _____: Application of Meridian Oil Inc. for downhole commingling, San Juan County, New Mexico. Applicant, in the above-styled cause, seeks approval to downhole commingle Aztec-Pictured Cliffs Gas Pool (NE/4 dedication) with the Basin-Fruitland Coal Gas Pool production (E/2 dedication) within the wellbore of its Albright A Well No. 1 located 990 feet from the North line and 990 feet from the East line (Unit A) of Section 25, T30N, R11W, NMPM. Said well is located approximately 3 miles southeast of Aztec, New Mexico. IN THE ABSENCE OF OBJECTION, THIS APPLICATION WILL BE TAKEN UNDER ADVISEMENT.

STATE OF NEW MEXICO ENERGY, MINERALS AND NATURAL RESOURCES DEPARTMENT OIL CONSERVATION DIVISION

IN THE MATTER OF THE HEARING CALLED BY THE OIL CONSERVATION DIVISION FOR THE PURPOSE OF CONSIDERING:

APPLICATION OF MERIDIAN OIL INC. FOR DOWNHOLE COMMINGLING, SAN JUAN COUNTY, NEW MEXICO.

CASE:

APPLICATION

Comes now MERIDIAN OIL INC., ("Meridian") by and through its attorneys, Kellahin and Kellahin, and applies to the New Mexico Oil Conservation Division for approval to downhole commingle Aztec-Pictured Cliffs Gas Pool (NE/4 dedication) with the Basin-Fruitland Coal Gas Pool production (E/2 dedication) within the wellbore of its Albright A Well No. 1 located 990 feet from the North line and 990 feet from the East line (Unit A) of Section 25, T30N, R11W, NMPM;

In support of its application, Meridian states:

- (1) Meridian is the operator of the Albright A Well No. 1 in Section 25, T30N, R11W, NMPM, San Juan County, New Mexico which currently is a single completion well in the Aztec-Pictured Cliffs Gas Pool. See Exhibit "A" attached.
- (2) The well is to be recompleted so that production from the Basin-Fruitland Coal Gas Pool and the Pictured Cliffs formation can be downhole commingled in the wellbore.

NMOCD Application Meridian Oil, Inc. Page 2

- (3) The ownership is not common for the well and its respective spacing and proration units in both pools.
- (4) In accordance with Division Rule 303-C-l.(b), the Applicant states and will demonstrate at hearing:
- 1. the downhole commingling in this wellbore is necessary because evidence indicates that the Pictured Cliffs production from this well in this well is now marginally productive and any remaining Pictured Cliffs production will have to be abandoned unless it is downhole commingled with Basin Fruitland Coal Gas production. In addition, it is not economic to attempt to dually complete those formations in this well:
- 2. there will be no crossflow between the two zones commingled;
- 3. neither commingled zones exposes the other to damage by produced liquids;
 - 4. the fluids from each zone are compatible with the other;
- 5. it is expected that the bottom hole pressure of the lower pressure zone is not less than 50 percent of the bottom hole pressure of the higher pressure zone adjusted to a common datum.
- 6. the value of the commingled production will not be less than the sum of the values of the individual production.
- (5) The proposed downhole commingling is necessary in order for the applicant to economically recover Basin-Fruitland Coal Gas and Pictured Cliffs Gas Pool reserves underlying each respective proration unit.

NMOCD Application Meridian Oil, Inc. Page 3

- (6) Due to the nature of the Basin-Fruitland Coal Gas production, straight allocation of gas volumes from both zones is not appropriate. Meridian therefore seeks the adoption of a monthly allocation formula to be presented at the time of the hearing.
- (7) Applicant requests that this matter be docketed for hearing on the Division's Examiner docket now scheduled for November 10, 1994.
- (8) A copy of this application is being sent to all owners of production within each of the respective spacing units for the well who may be affected by downhole commingling.
- (9) Copy of this application has been sent to all offsetting operators to the two spacing units for the well as shown on Exhibits "B" and "C".

WHEREFORE Applicant requests that this matter be set for hearing on November 10, 1994 before a duly appointed Examiner of the Oil Conservation Division and that after notice and hearing as required by law, the Division enter its order granting this application.

Respectfully submitted

W. Thomas Kellahin

KELLAHIN and KELLAHIN

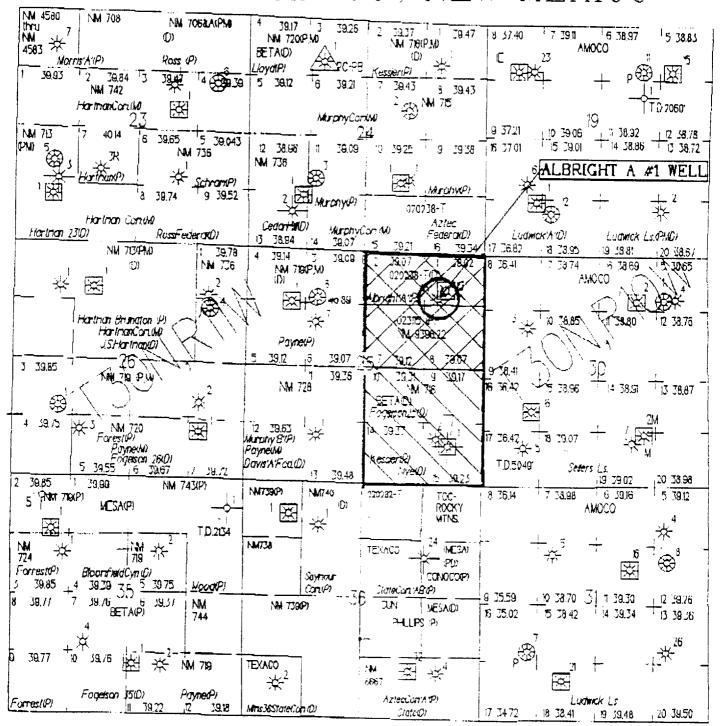
P. O. Box 2265

Santa Fe, New Mexico 87501

(505) 982-4285

Attorneys for Applicant

ALBRIGHT A #1 WELL UNIT A SECTION 25, T30N, R11W SAN JUAN CO. NEW MEXICO



FRUITLAND SAND WELL

FRUITLAND COAL WELL

PICTURED CLIFFS WELL

₩ MESAVERDE WELL

₩ DAKOTA WELL

SALLUP WELL

FRUITLAND COAL SPACING UNIT

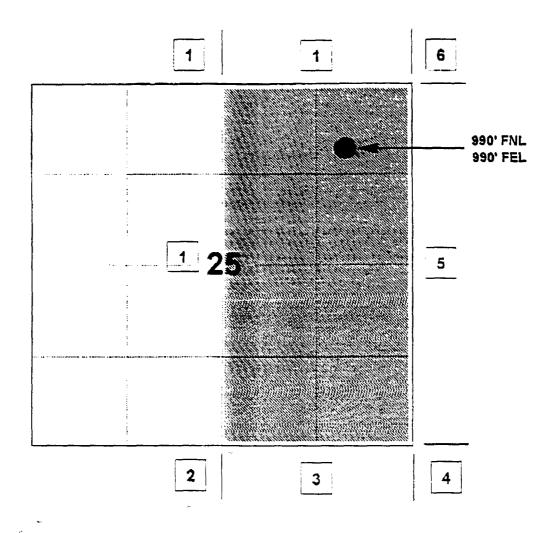
PICTURED CLIPFS
SPACING UNIT

MERIDIAN OIL INC

ALBRIGHT A #1 OFFSET OPERATOR \ OWNER PLAT

Fruitland Coal / Pictured Cliffs Commingle Well

Township 30 North, Range 11 West



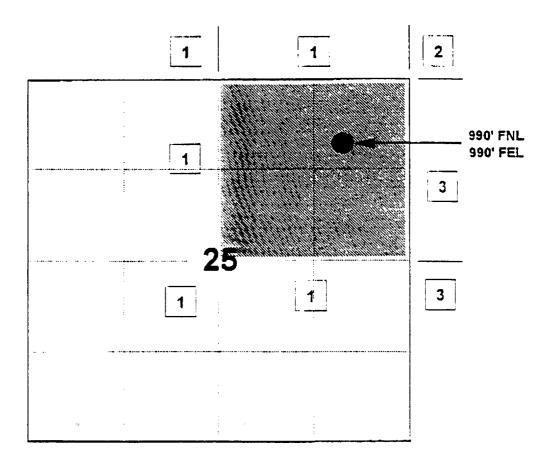
1) Meridian Oil Inc		
2) Meridian Oil Inc &		
Elliott Riggs		PO Box 711, Farmington, NM 87499
3) Meridian Oil Inc &		
Conoco, Inc.		10 Desta Drive, Suite 100W, Midland, TX 79705
Unit Petroleum Company		PO Box 702500, Tulsa, OK 74170-2500
4) Amoco Production Company		PO Box 800, Denver, CO 80201
5) Amoco Production Company	&	Conaco, Inc.
6) Amoco Production Company	&_	
Quintana Petroleum Services, Inc.		PO Box 3331, Houston, TX 77253

MERIDIAN OIL INC

ALBRIGHT A #1 OFFSET OPERATOR \ OWNER PLAT

Fruitland Coal / Pictured Cliffs Commingle Well

Township 30 North, Range 11 West





1) Meridian Oil Inc		
2) Amoco Production Company		PO Box 800, Denver, CO 80201
3) Amoco Production Company	&	
Conoco, Inc.		10 Desta Drive, Suite 100W, Midland, TX 79705