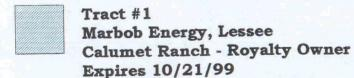


# Marbob Energy Corporation <u>LEASEHOLD MAP</u> <u>Section 11 - T13S - R27E</u>




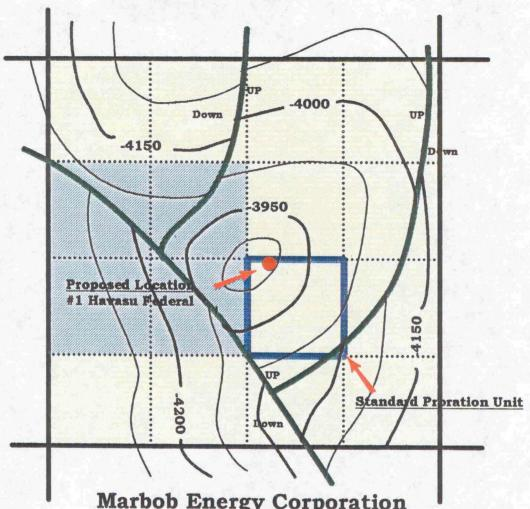


EXHIBIT "A"
CASE #11239



**Marbob Energy Corporation** 

#### Section 11 - T13S - R27E

Structure Map on Top/Siluro-Devonian

Based on 3-D Seismic Information

Contour Interval = 25' Scale: 4"=1 Mile April, 1995



Tract #1 USA-NM92161 Marbob Energy, Lessee



Tract #2 Calumet Ranch Fee Lease Marbob Energy, Lessee

**CASE #11239** EXHIBIT "B"

## BEFORE THE OIL CONSERVATION DIVISION NEW MEXICO DEPARTMENT OF ENERGY, MINERALS AND NATURAL RESOURCES

IN THE MATTER OF THE APPLICATION OF MARBOB ENERGY CORPORATION FOR AN UNORTHODOX WELL LOCATION, CHAVES COUNTY, NEW MEXICO.

CASE NO. 11239

AF	FΙ	D.	A٦	ЛТ
4 . X.L.				

STATE OF NEW MEXICO	)
	) ss
COUNTY OF SANTA FE	)

William F. Carr, authorized representative of Marbob Energy Corporation, the Applicant herein, being first duly sworn, upon oath, states that in accordance with the notice provisions of Rule 1207 of the New Mexico Oil Conservation Division the Applicant has attempted to find the correct addresses of all interested persons entitled to receive notice of this application and that notice has been given at the addresses shown on Exhibit "A" attached hereto as provided in Rule 1207.

William F. ¢arr

SUBSCRIBED AND SWORN to before me this 64 day of April, 1995.

Notary Public

My Commission Expires:

agust 19, 1995

#### **EXHIBIT A**

Calumet Ranch Company Attn: Mr. Douglas Boyd 1717 East 15th Street Tulsa, OK 74104

Bureau of Land Management Attn: Mr. Armando Lopez Post Office Box 1397 Roswell, New Mexico 88202-1397

## BEFORE THE OIL CONSERVATION DIVISION

Santa Fe, New Mexico

Case No. <u>11</u>	239 Exhibit No <b>t</b>
Submitted by: M	arbob Energy Corporation
Hearing Date:	April 6, 1995

AFFIDAVIT, Page 2

## CAMPBELL, CARR, BER & SHERIDAN, P.A.

LAWYERS

MICHAEL B. CAMPBELL
WILLIAM F. CARR
BRADFORD C. BERGE
MARK F. SHERIDAN

MICHAEL H. FELDEWERT
TANYA M. TRUJILLO
NANCY A. RATH

JACK M. CAMPBELL
OF COUNSEL

JEFFERSON PLACE
SUITE 1 - 110 NORTH GUADALUPE
POST OFFICE BOX 2208

SANTA FE, NEW MEXICO 87504-2208
TELEPHONE: (505) 988-4421
TELECOPIER: (505) 983-6043

March 14, 1995

### CERTIFIED MAIL RETURN RECEIPT REQUESTED

Calumet Ranch Company Attn: Mr. Douglas Boyd 1717 East 15th Street Tulsa, OK 74104

Re: Application of Marbob Energy Corporation for an Unorthodox Well Location,

Chaves County, New Mexico

Gentlemen:

This letter is to advise you that Marbob Energy Corporation has filed the enclosed application with the New Mexico Oil Conservation Division seeking approval of an unorthodox well lection for its Havasu Federal No. 1 Well in the Devonian formation. This well is to be drilled to an unorthodox Devonian location 2588 feet from the South line and 2309 feet from the East line of Section 11, Township 13 South, Range 27 East, N.M.P.M., Chaves County, New Mexico. The NW/4 SE/4 of Section 11 will be dedicated to this well.

This application has been set for hearing before an Examiner of the Oil Conservation Division on April 6, 1995. You are not required to attend this hearing, but as an owner of an interest that may be affected by the unorthodox well location, you may appear and present testimony. Failure to appear at that time and become a party of record will preclude you from challenging the matter at a later date.

Parties appearing in cases have been requested by the Division (Memorandum 2-90) to file a Prehearing Statement substantially in the form prescribed by the Division. Prehearing statements should be filed by 4:00 o'clock p.m. on the Friday before a scheduled hearing.

Very truly yours,

WILLIAM **F**. CARR

ATTORNEYS FOR MARBOB ENERGY CORPORATION

Enclosure

#### P 176 016 829



Calumet Ranch Company Attn: Mr. Douglas Boyd 1717 East 15th Street Tulsa, OK 74104

		\$ .32
		1.00
991		1.00
ne 1	Andrew Andrew Andrew Andrew	
ار (	n sing sa nagar Nagara	\$232
800	Porte of John	
PS Form 3800, June 199	3.15	95

	7. Date of Delivery	7. [
		×
	Signature — Agent	0.
requested and fee paid)		×
8. Addressee's Address (ONLY if	Signature — Address	<b>9</b> .
or agent and DATE DELIVERED.		
Always obtain signature of addresses	•	
Express Mail for Merchandise	Tulsa, OK 74104	
Contilled	1717 East 15th Street	
Registered Insured	Attn: Mr. Douglas Boyd	
Type of Service:	Calumet Ranch Company	
121/6 0/6 559	•	
4. Article Number	Article Addressed to:	3
(Extra charge)	Show to whom delivered, date, and addresses a (Euro charge)	\ \ /
Design.	W 16es and check box(es) for additional service(s) requested.	\$
iverse side. Failure to do this will prevent this ill previous the name of the person delivered in previous this person delivered in previous this person delivered in previous this previous this person delivered in previous this person delivered in previous this previous t	Put your address in the "RETURN TO" Space on the reverse aids. Failure to do this will prevent this card from being returned to you. The return receipt the will provide you the name of the person delivered to the card from the card the delivery. For additional face the following securious are walled by the person delivery.	o P
	3 and 4.	

#### CAMPBELL, CARR, BERGE 8 SHERIDAN, P.A.

LAWYERS

MICHAEL B. CAMPBELL WILLIAM F. CARR BRADFORD C BERGE MARK F SHERIDAN

MICHAEL H. FELDEWERT TANYA M. TRUJILLO NANCY A. RATH

JACK M. CAMPBELL OF COUNSEL JEFFERSON PLACE

SUITE 1 - 110 NORTH GUADALUPE POST OFFICE BOX 2208 SANTA FE, NEW MEXICO 87504-2208

TELEPHONE: (505) 988-4421
TELECOPIER: (505) 983-6043

March 14, 1995

## CERTIFIED MAIL RETURN RECEIPT REQUESTED

Bureau of Land Management Attn: Armando Lopez Post Office Box 1397 Roswell, NM 88202-1397

Re: Application of Marbob Energy Corporation for an Unorthodox Well Location,

Chaves County, New Mexico

Gentlemen:

This letter is to advise you that Marbob Energy Corporation has filed the enclosed application with the New Mexico Oil Conservation Division seeking approval of an unorthodox well lection for its Havasu Federal No. 1 Well in the Devonian formation. This well is to be drilled to an unorthodox Devonian location 2588 feet from the South line and 2309 feet from the East line of Section 11, Township 13 South, Range 27 East, N.M.P.M., Chaves County, New Mexico. The NW/4 SE/4 of Section 11 will be dedicated to this well.

This application has been set for hearing before an Examiner of the Oil Conservation Division on April 6, 1995. You are not required to attend this hearing, but as an owner of an interest that may be affected by the unorthodox well location, you may appear and present testimony. Failure to appear at that time and become a party of record will preclude you from challenging the matter at a later date.

Parties appearing in cases have been requested by the Division (Memorandum 2-90) to file a Prehearing Statement substantially in the form prescribed by the Division. Prehearing statements should be filed by 4:00 o'clock p.m. on the Friday before a scheduled hearing.

ery truly yours,

WILLIAM FL CARR

ATTORNEYS FOR MARBOB ENERGY CORPORATION

Enclosure

#### P 176 016 831



Bureau of Land Management Attn: Armando Lopez PO Box 1397 Roswell, NM 88202-1397

3 × 6.	\$ 132
	1.00
1. 1. 1. 1. 1. 1. 1. 1. 1. 1. 1. 1. 1. 1	
n n	1.00
2	
	\$2,32
2 m pr. 7 %	,
3-15	CIC
5-15	95

