LOCATION MAP ARROYO 16 #1 EDDY COUNTY, NEW MEXICO

11.00 1140.37 340.63 340.38 Yorkes Pet, etal	Yoles Pet.,	(Monsente)		146.2) 11233 1129 Expl) 126 . E-10167	Yates Pet, etal	Yares eta Yares Per	Yares,etal	Yates Bros BC H.B.P etal	-Buwt Amoce	
Greesewood-St.	31.6026w000 .	L C. Harris /2 helaw 2520'	KYates Pet, etal E. F	oske O/R) lates	T	L WI 10	1 2 2 2 2 2	MI AMOCO	Amore +	Anadarko
TIBY (Mobil) (M Yetes II	p co Sre			(O fasher)		"RIO PETRISCO"	B. Liess CA. a.S.	2 U.S. Yates, enal	Mer porel Rome:	
19MA Trates Pet. 12 15	Yates get	83	DE Blackmar we Barnhill V2 29 81 Yates Pet.	(wo (Anadorko (wo W.H. Grad shaw Connetox	Cong Disc Cong D	Vales Total	31197 RangCal.	Yates Pet HBC 5/2 ' 9.c R Glass. Penasco etal	Ange Amgeo	
"Mobil-Fed"	Modil 1 . A	Routh a M - Bridsnaw Man resid : che as 2 t Glassers	4 · 5 · 95 Bonnie Matlack, et al	Bradshaw Digital 122 55	Hours 21: 109122	1005 - Total	Lhomplin W. W. M.C.	Yates Pet. Raiph Nix R.E. Glass		on Amer
10' Yates Pet. Yates Pet etgl	Fed.' U.S.	1001	Yates etal, 1 8 74 O Fasher 11 4 77	David Fasken	David Fosken Yates Pet etal & Fasken	(Yates Bros.	Anodorko	Byron 3.Kg	Anadork	S 11:30 Nearburg
3.8 1 3.61 / Cotes Pet etal	Yates Pet.	1979	ARCOE TALL	(Mondo f Fasken) LOpoley etal Attach fi 10000	HEP	0 Fasken	Borge Marrison	teafet.	March Cray	
Janns ton 2 1-95 1-23-25 1367 12-15-54, 2-13-26 1372 7-19-33, 7-11-23		P220 Yotes	Mort Disc; 4	ARCO. Carriera	Bonnie Matlock, etal ? [6:033	A 9 Cg	Yates Pet Pro Fed (wo) (T. Cany, Bisc.) (S. C. Mil.)	Gemian	Algen A.Glass	ShowM SheesMI ShowM ShowM ShowM ShowM Show Milliams Show Milliams
SP. Yates S. Harring A. E. Glaze		3-AN (DAN 9-60)	- AMW (C)	Johnston) lavid Fasken'iz #1 1972	Yotes Pet., etal	2 AOP David	70 FT 67	(Amoco)	6175	esPet I Sm Trs burg Eupl
TIAS (Canora) 3-AET	Yates IS Pyot	(s) Yates Pet	2-ANW		82845 17529	(yecs-199) 0 13 822	3.1.2004 92748 10 4009	Amoco 13-1-2804 92748	5-10-91 6	burg Engl 37,1014-35 , Sm Trs . Clark 8,5 18 96 Sm Trs
Marshalle, Winston, etal Swo R.E. Glass Roy " 11.37 11 Conoce 12. Cuphriston: 57,735	Conoco (S P. Yates)	U.	J. Managita	P010- U.	5.	Serrano-Fed." U.	Yates Pet	RE. G RR Hin Nearbu	ilass kle, etal
Conoco. Syn . R.E ME	Cornece LC John Co	C P. Yates) Liji Conoco 194 Sautherst Ray Me" Dought Green I So West	Cosuma, Amoco to 9470, other 12 17 TB Tales Pet L 1897 Taporejo 54 25 69	HBC IX Yales Ret -Xt Boyd E-10167	Neartyra Neartyra Limocol , 7 149 1 8: 6034 8: 6082 	H6P	Devon Hunt Oil Ener HBP 195000 HBP 195000 AZIASS U.S. Pres	Corton Fed. Cony Disc. Totrs Pet.	Plains 3.23 Radio 11.17	\$9. \$7.
Genoce 16 5 FETT Hentes	Jenny Barbara	orshall dine	LG 864	(Yotes	Neurburg	Yates Fets en	CENeurburg	Yates Pet 113M	3 12.94 511	es. Jenes es. Mones es Monn, etel
# Cast O Sale Coulor		2 (172 Conne	Ancow St 114	Mentanta Comuna		5 Yates Pet Boyd 1.1 Mil. Eppanouer		4 C Grimlen(3)		Nearburg Pet. Nearburg Pet. 9 21 97 4 11 97 11 1 96
Honda Call 30-12-0 red Tologo-	Cappeo Piss	U.S. Conoco	Yotes 50.005	VOICE TEN	(Mondo) Jsage-Boyd 104-28	# 5fore 03210	10190 Yil	4 27-02	A. 1. 1. 1. 1. 1. 1. 1. 1. 1. 1. 1. 1. 1.	4-11 97 11-1 46 MC Clark 5-18-96 5m Tes
16 of Person Per	Johnston Berbara 175W-175W-175W-175W-175W-175W-175W-175W-	Barbara-SE" 18 Wing fan , et al 967 ass, etal	(Spiral Inc.) Si	Nearburg 19	25 The Menn	W M. Boyd, elel (C Grimian ())	Ψ.,,	C. C. Grimlen 51	Beitha & Boyd Snyder	- w Lockey, etai
11 Conoco Votes Conoco Votes Conoco	9-E0 6-EG	4 7895	State 1 9 Hearbur	HBP 112 35		12.94	Bennie Wellock	9-95 9-95 9-13 96 10-14-95 MWJ	Nearburn Nearhur Expl 3 - 28 - 97 3 - 1 - 94	
41.14 2-Ac Tates Dalla	0557142 10630 460 760	000	Votes Pet Cogu-	OSS 102 Thom,etch	Aniweil Ander	Meorburgh	Hearburg Expl	Marbura Para stur	10-14 95 1 12 95 11 12 4 96 S P.	Agrica Vote
Coverteba semely Carl E. Ross(S)	20	(A. 1) (A	Pales Pali Hapers p July g e for Warburg He ar Durg	Neor Whirney	Jegn Yotes sta	Near burg Expl	S P Johnson, III, etal S P vales Neurburg Prod. N	1 75 as 1 1 2 37 as 5 as	inthe 5.P.	10/15 / 100 1/21 10/15 100 1/21
Tractor Connect Property Server Part 130 7 Server Photograph Server Photograph Server Photograph Server Part 130 7 Server Photograph Serve	PIZI PITUS	lass - Ing Jisto	Traces be	Cale of A	A That Menns	6 25 35 6 27 34 7 31 94	Parino 12-1 Cari Fish etai	500 0-01	Proces Nearb	urg Expl
#- Page 014 Fate 1477	Yetes! Patriot AIZ	Side America	P Votes Pri laids ship Coors, rd Ecce anho warburg Espe Corl E Roks	ST NEW WAIT THE	Tage wrontung	Prove feet	Negroung Prod	160 3040	Etinnie Ata Carl Ro	2 10:14 95 1 12:4 96 Nock-Ptol
Water Carrier	CE Coss S	Cross Yotes Alama Por chal	rater Cell 1 7000	(New burgy	Negrburg Expl	Nearburg Expl	M.H warris	W.O. Scott, etal		ing Expl 10, 5 29 97 10 179 Hearburg
"" OIL COL	BEFORE T	HE	Cigiro.	Yoles Pet.	Estoril etali 2-23 34 5 96 Neofbula	(AGGE	norourg i.s	V,E		Tra. Hearburg
Case No. 1	1311	N DIVISIO	N E	Marshan E. W stor	P	"South Boyd" Lee for 48-ter Anna Euroworth	Scott,etal 2		Fh -epay 60	1579 / (Negroura)
Submitted E	By:	IL NO		Negrburg (Pubcd) 2K	NeorburgExpl 2	Coquing HBP 0504364	Newburg Exel	Nearburg Pet 4 23 96	Evel ISchutz 1-1-06 9-1-2004 1-1-06 9-1-2004 1-1-06 9-1-2004 1-1-06 9-1-2004 1-1-06 9-1-2004	
	Asporation Co	ompany	J-A	"State"	4.1.18 CI		Nearburg		94 29 30 00	Hearthurs
Fine U.S. (S) Constitute P320	Narburg Espi.)		State	Heren Meiten	Progra!	U.S	State	E O. Maore, Jr. Neie Hernbeck	U.S.	Si Tenes
	U.S. Rom. HE	1 1 1 1 1 1 1 1 1 1 1 1 1 1 1 1 1 1 1	Mewbourne Oil L-322 M	Mark Prod) Sicie (Arona Disc) (Arona Disc) (A 35 Mil.) (C. 8 · 74)	* 'pring 38-m	AY 22 74	(Chevron) 0504 144 NearburgFrod. H8	Chevron Chevron 1 18 12 1 - 77 8247 3806	Yates Fet, etal 10 · 1 · 99 VA-1282 221 <u>81</u>	100 12
Dayser all stee 1 Hanks	Conoce 32 59 5-1-95 7-350 Alense 97 12 17: Alense	4' Getty 5' Neope prip 10000	HEP Expl.	"	Pon (Pan Amer 24 Pen Amer 24 Pen Disc TO 10 488	2.6 MH. 2- 1			Yafes Pet etal 10 1-99 14-1262 1 -2161
ORA TELES	S-14-93	res Orta etal	Yotes Yotes Yotes Yotes Per, eta' 170	J N Muser 5- 1- 82	Chama Pet.	70 10 44		J. Lebsack	Yates Pe 10va. 20 221 11	1.9901
7.05 4 Hearburg Expl. Yotes	bert Foster	Dogger Drow Swo	9959 L 3022	(Mark Prod)	My Terling (Mentary)	- Manua Manda	Sigra West'n Lakewood	15291		
Print 254ee (Original Print Pr	Service Tolight	Mil U. S.	U.S	Holstun TD 9550 D(A 7 20-74	ego Orac Comply	Head 2	CORP. Fed. U.S.		Gulf Shugari 100'54 2184 29 79 516	v. 1691

Complusory Pooling Hearing New Mexico Oil Conservation Division Case #11311 August 10, 1995

Ownership map

Nearburg Exlporation Com	pany	37.500000%
Yates Petroleum Corporation	ac	37.500000%
Unit Petroleum Company		23.953727%
Nautilus Ventures II		.490196%
Ernie Bello		.033034%
Frances B. Bunn		.033034%
J. W. Gendron		.049551%
David Goodnow		.033034%
Joseph R. Hodge		.005506%
Sanford J. Hodge, III		.005506%
E. H. Holden Trust		.016517%
Issac A. Kawasaki		.033044%
Betsy H. Keller		.016517%
Charles Cline Moore		.082586%
Estate of William Oliver		.066069%
Adolph P. Schuman		.033034%
Space Building Corporation		.082586%
Fredrick Van Uranken		.033034%
Yates Employee's 87, LTD.		.033034%
Fotal		100.000000%
	ARROYO 16 #1 WELL	0
	660' FSL AND 660' FEL OF	
	SECTION 16, T-19-S, R-25-E,	
	EDDY COUNTY, NEW MEXICO	

Nearburg Exploration Company

Exploration and Production 3300 North "A" Street Building 2, Suite 120 Midland, Texas 79705 915/686-8235 Fax 915/686-7806

May 21, 1995

CERTIFIED MAIL - RETURN RECEIPT REQUESTED

TO: WORKING INTEREST OWNERS

(distribution list attached)

Re: Arroyo 16 #1 Well;

660' FSL and 660' FEL of Section 16, T-19-S, R-25-E, Eddy County, New Mexico

Arroyo 16 Prospect

Ladies and Gentlemen:

Nearburg Exploration Company ("NEC") proposes the drilling of the Arroyo 16 #1 well, a proposed 8200' Cisco-Canyon test, to be located 660' FSL and 660' FEL of Section 16, T-19-S, R-25-E, Eddy County, New Mexico. Enclosed herewith please find an AFE setting forth the anticipated costs of the proposed operation. NEC anticipates costs to drill the well to casing point at \$343,895 and total completed well costs of \$722,985. Enclosed is an Operating Agreement designating Nearburg Producing Company ("NPC") as Operator of the proposed unit area. We believe NPC should operate this spacing unit because of its operations in the immediate area and close proximity to its water disposal system. We invite you to participate with NEC in the drilling of this well. Please execute and return the extra set of signature pages attached to your copy of the Operating Agreement.

If you do not desire to participate, NEC will accept a farmout of your interest or would entertain the acquisition of your interest by purchase.

If you have any questions, please feel free to contact the undersigned.

Yours very truly,

Bob Shelton

Consulting Landman

BS:kg

Enclosure

BEFORE THE

OIL CONSERVATION DIVISION Case No. 11311 Exhibit No. 3

Submitted By:

Nearburg Exploration Company
Hearing Date: August 10, 1995

Working Interest Owners May 19, 1995 Page -2-

Distribution:

Yates Petroleum Corporation 105 South Fourth Street Artesla, New Mexico 88210

Unit Petroleum Company P. O. Box 702500 Tulsa, Oklahoma 74170

Nautilus Ventures, II, a General Partnership of which Coquina Oil Corporation is General Partner, P. O. Drawer 2960 Midland, Texas 79701

Ernie Bello 3325 Ala Akulikul Honolulu, Hawaii 96818

Mrs. Frances B. Bunn 2493 Makiki Heights Honolulu, Hawaii 96822

J. W. Gendron 2989 Eucalyptus Hill Santa Barbara, CA 93108

David Goodnow 230 Ridgefield Road Wilton, Connecticut 06897

Joseph R. Hodge c/o V. H. Zoller First City Center, Suite 910 Midland, Texas 79701

Sanford J. Hodge, III c/o V. H. Zoller First City Center, Suite 910 Midland, Texas 79701

E. H. Holden Testamentary Trust 2524 Union Street San Francisco, California 94123

Dr. Isaac A. Kawasaki 1232 S. King Street Honolulu, Hawaii 96814 Working Interest Owners May 19, 1995 Page -3-

Betsy H. Keller 2524 Union Street San Francisco, California 94123

Charles Cline Moore 138 Harvard Avenue Mill Valley, California 94941

Estate of William Oliver c/o Pat Fisher P. O. Box 241 Dallas, Texas 75221

Adolph P. Schuman 2701 16th Street San Francisco, California 94104

Space Building Corporation 250 Cape Highway Route 44 East Taunton, Massachusetts 02718

Fredrick Van Uranken 665 5th Avenue, 10th Floor New York, New York 10022

Yates Employees 87, Ltd. 105 South Fourth Street Artesia, New Mexico 88210

Nearburg Producing Company

Exploration and Production

Dallas, Texas

AUTHORITY FOR EXPENDITURE

LEASE: Arroyo 16

WELL NUMBER: 1

PROPOSED TOTAL DEPTH: 8,200'

LOCATION: 660'FSL and 660' FEL Section 16, T19S, R25E, Eddy County, New Mexico

FIELD:

PROSPECT:

EXPLORATORY, DEVELOPMENT, WORKOVER:

DESCRIPTION OF WORK: Drill and complete as a pumping Cisco/Canyon oil producer.

DATE PREPARED:

ACCOUNTING WELL NUMBER:

COMMUNICATIONS ACCOUNT NUMBER:

INTANGIBLE COSTS:	CODE	TO CSG PT	CODE	COMPLETION	TOTAL WELL
Drilling Footage 8,100 Ft @ 16.00 \$/Ft	1514.101	129,600	l M		129,600
Drilling Daywork D/C/\$/day 3 2 4400	1514.105	13,200	1515 105	8,800	22,000
Drilling Turnkey	1514.110		1515.110		0
Rig Mobilization and Demobilization	1514.115		1515 115		0
Road & Location Expense	1514,120	17,000	1515.123	1,000	18,000
Damages	1514.125	5,000	1515.125		5,000
Directional Drilling - Tools and Service	1514.130		1515.130		0
Drilling Fluids	1514.135	15,000	l Ma [15,000
Fuel, Power, and Water	1514.140	10,000	1515.140	1,500	11,500
Supplies – Bits	1514.145		1515.145	750	750
Supplies - Casing Equipment	1514,150	2,000	1515,150	3,500	5,500
Supplies - Liner Equipment	1514,155		1515,155		0
Supplies - Miscellaneous	1514.160	500	1515.160	500	1,000
Cement and Cmt. Services - Surface Csg	1514.165	17,000	M		17,000
Cement and Cmt. Services - Int. Csg	1514.170		l M T		0
Cement and Cmt. Services - Prod. Csg	M		1515.172	30,000	30,000
Cement and Cmt. Services - Other	1514 175		1515 175		0
Rental - Drilling Tools and Equipment	1514.180	3,000	1515.180	1,000	4,000
Rental - Miscellaneous	1514.185	500	1515 185	1,000	1,500
Testing - Drill Støm / Production	1514.195	6,000	1515 195		6,000
Open Hole Logging	1514 200	20,000	l M		20,000
Mudlogging Services	1514.210	7,500	l Ma l		7,500
Special Services	1514 180		1515.190		0
Plug and Abandon	1514.215	10,000	1515.215	(10,000)	0
Pulling and/or Swabbing Unit	NA		1515.217	12,000	12,000
Reverse Equipment	NA		1515.219	1,200	1,200
Wireline Services	1514.205		1515.205	5,000	5,000
Stimulation	M		1515 221	20,000	20,000
Pump / Vacuum Truck Services	1514.220	500	1515.220	500	1,000
Transportation	1514.225	1,000	1515.225	1,500	2,500
Tubular Goods - Inspection & Testing	1514.230	500	(515.230	6,000	6,500
Unclassified	1514.245		1515.245		0
Telephone and Radio Expense	1514.240	500	1515.240	500	1,000
Engineer / Geologist	1514.250	3,150	1515.250	1,350	4,500
Company Labor - Fleld Supervision	1514.255	12,600	1515 255	4,500	17,100
Contract Labor / Roustabout	1514 265	1,000	1515.265	2,500	3,500
Legal and Professional Services	1514.270	2,500	1515.270	500	3,000
Insurance	1514.275	10,300	1515.275		10,300
Overhead	1514.280	4,600	1515.280	2,000	6,600
SUBTOTAL		292,950		95,600	388,550
Contingencies (10%)		29,295		9,560	38,855
	Į.	1	[1

Exploration and Production

Dallas, Texas

AUTHORITY FOR EXPENDITURE

LEASE: Arroyo 16

WELL NUMBER: 1

PROPOSED TOTAL DEPTH: 8,200'

LOCATION: 660'FSL and 660' FEL Section 16, T19S, R25E, Eddy County, New Mexico

FIELD:

PROSPECT:

EXPLORATORY, DEVELOPMENT, WORKOVER:

DESCRIPTION OF WORK: Drill and complete as a pumping Cisco/Canyon oil producer.

DATE PREPARED:

ACCOUNTING WELL NUMBER:

COMMUNICATIONS ACCOUNT NUMBER:

TANGIBLE COSTS:	CODE	TO CSG PT	CODE	COMPLETION	TOTAL WELL
Conductor Casing	1520.305		NA.		0
Surface Csg 1,300 Ft @ 15.50 \$/Ft	1520.310	20,150	اسا	· · · · · · · · · · · · · · · · · · ·	20,150
Intermediate Csg Ft @ \$/Ft	1520.315	0	NA		0
Protection Csg	1520,320	0	l Ma		
Production Csg 8,100 Ft @ 12.50 \$/Ft	NA		1522.325	101,250	101,250
Protection Liner	1520.330				
Production Liner	M		1522 335		
Tubing 7,800 Ft @ 3.10 \$/Ft	M		1522 340	24,180	24,180
Rods Ft @ \$/Ft	M		1522.345	0	0
Artificial Lift Equipment	M		1522 350	80,000	80,000
Tank Battery	NA		1522,355	15,000	15,000
Separators/Heater Treater/Gas Units/FWKC) MA [1522.360	10,000	10,000
Well Head Equipment & Christmas Tree	1520.365	1,500	1522.365	10,500	12,000
Subsurface Well Equipment	NA		1522.370		0
Flow Lines	NA		1522.375	5,000	5,000
Saltwater Disposal Pump	M		1522 391		0
Gas Meter	м		1522 385	3,000	3,000
Lact Unit	M		1522.387		0
Vapor Recovery Unit	NA		1522.389		0
Other Well Equipment	M		1522.380		
ROW and Damages	M		1522.303		
Surface Equipment Installation Costs	M		1522 395	10,000	10,000
Elect. Installation	М	·	1522 397	15,000	15,000
			l		
ESTIMATED TOTAL TANGIBLES	[21,650	[273,930	295,580
			[
ESTIMATED TOTAL WELL COSTS	<u>.</u>	343,895		379,090	722,985

APPROVAL OF THIS AFE CONSTITUTES APPROVAL OF THE OPERATOR'S OPTION TO CHARGE THE JOINT ACCOUNT WITH TUBULAR GOODS FROM OPERATOR'S WAREHOUSE STOCK AT THE RATES STATED ABOVE, OR LESS, UNLESS THE NON-OPERATOR GIVES NOTIFICATION ON THIS FORM OF HIS INTENT TO FURNISH HIS PROPORTIONATE SHARE IN KIND. THIS AFE IS ONLY AN ESTIMATE. BY SIGNING YOU AGREE TO PAY YOUR SHARE OF THE ACTUAL COSTS INCURRED.

NPC APPROVAL	DATE
PREPARED BY: TRM	
REVIEWED BY:	
APPROVED BY:	

WI APPROVAL:	COMPANY	
	ву	
	TMLE	
	DATE	



ARROYO 16 PROSPECT

OPERATING AGREEMENT

DATED

OPERATOR NEARBURG PRODUCING COMPANY CONTRACT AREA Southeast Quarter (SE/4) of Section 16,

Township 19 South, Range 25 East

May 19 , 19 95 ,

COUNTY OR PARISH OF Eddy STATE OF New Mexico



COPYRIGHT 1982 — ALL RIGHTS RESERVED AMERICAN ASSOCIATION OF PETROLEUM LANDMEN, 4100 FOSSIL CREEK BLVD. FORT WORTH, TEXAS 76137, APPROVED FORM. A.A.P.L. NO. 610 - 1982 REVISED

meaning Date: August 10, 1995

BEFORE THE OIL CONSERVATION DIVISION Case No. 11311 Exhibit No. 3

Submitted By:

Nearburg Exploration Company

TABLE OF CONTENTS

Article	<u>Title</u>	Page
I.	<u>DEFINITIONS</u>	1
H.	<u>EXHIBITS</u>	1
III.	INTERESTS OF PARTIES	2
	A. OIL AND GAS INTERESTS B. INTERESTS OF PARTIES IN COSTS AND PRODUCTION	
	C. EXCESS ROYALTIES, OVERRIDING ROYALTIES AND OTHER PAYMENTS	
	D. SUBSEQUENTLY CREATED INTERESTS	
IV.	<u>TITLES</u>	
	A. TITLE EXAMINATION B. LOSS OF TITLE	
	1. Failure of Title	
	2. Loss by Non-Payment or Erroneous Payment of Amount Due	
	3. Other Losses	
V.	OPERATOR A. DESIGNATION AND RESPONSIBILITIES OF OPERATOR	
	B. RESIGNATION OR REMOVAL OF OPERATOR AND SELECTION OF SUCCESSOR	4
	1. Resignation or Removal of Operator	
	2. Selection of Successor Operator	
	D. DRILLING CONTRACTS	
VI.	DRILLING AND DEVELOPMENT	
	A. INITIAL WELL B. SUBSEQUENT OPERATIONS	• •
	1. Proposed Operations	
	Operations by Less than All Parties Stand-By Time	
	4. Sidetracking	
	C. TAKING PRODUCTION IN KIND	
	D. ACCESS TO CONTRACT AREA AND INFORMATION	
	1. Abandonment of Dry Holes	8
	2. Abandonment of Wells that have Produced	-
	3. Abandonment of Non-Consent Operations	
VII.	EXPENDITURES AND LIABILITY OF PARTIES A. LIABILITY OF PARTIES	
	B. LIENS AND PAYMENT DEFAULTS	9
	C. PAYMENTS AND ACCOUNTING D. LIMITATION OF EXPENDITURES	
	1. Drill or Deepen	
	2. Rework or Plug Back	
	3. Other Operations E. RENTALS, SHUT-IN WELL PAYMENTS AND MINIMUM ROYALTIES	
	F. TAXES	10
	G. INSURANCE	
VIII.	ACQUISITION, MAINTENANCE OR TRANSFER OF INTEREST A. SURRENDER OF LEASES.	11
	B. RENEWAL OR EXTENSION OF LEASES.	<u>-11-</u>
	C. ACREAGE OR CASH CONTRIBUTIONS D. MAINTENANCE OF UNIFORM INTEREST	
	E. WAIVER OF RIGHTS TO PARTITION	
	P. PREFERENTIAL RIGHT TO PURCHASE	12-
IX.	INTERNAL REVENUE CODE ELECTION	
Х.	CLAIMS AND LAWSUITS	N; E, t
	FORCE MAJEURE	FB 41
XII.	NOTICES	13
	TERM OF AGREEMEN'I	! ! !
XIV.	COMPLIANCE WITH LAWS AND REGULATIONS A. LAWS, REGULATIONS AND ORDERS.	14
	B. GOVERNING LAW	969 14 \2\1a
	B. GOVERNING LAW C. REGULATORY AGENCIES	1.1.14
XV.	OTHER PROVISIONS MISCELLANEOUS 9 10 10 10 10 10 10 10 10 10 10 10 10 10	114
XVI.	MISCELLANEOUS	e trieffer des
		4.44

OPERATING AGREEMENT 1 2 Nearburg Producing Company 3 THIS AGREEMENT, entered into by and between___ 4 , hereinafter designated and referred to as "Operator", and the signatory party or parties other than Operator, sometimes hereinafter referred to individually herein 5 as "Non-Operator", and collectively as "Non-Operators". 6 7 8 WITNESSETH: 9 WHEREAS, the parties to this agreement are owners of oil and gas leases and/or oil and gas interests in the land identified in 10 Exhibit "A", and the parties hereto have reached an agreement to explore and develop these leases and/or oil and gas interests for the 11 production of oil and gas to the extent and as hereinafter provided, 12 13 NOW, THEREFORE, it is agreed as follows: 14 15 ARTICLE I. 16 17 DEFINITIONS 18 19 As used in this agreement, the following words and terms shall have the meanings here ascribed to them: 20 A. The term "oil and gas" shall mean oil, gas, casinghead gas, gas condensate, and all other liquid or gaseous hydrocarbons 21 and other marketable substances produced therewith, unless an intent to limit the inclusiveness of this term is specifically stated. B. The terms "oil and gas lease", "lease" and "leasehold" shall mean the oil and gas leases covering tracts of land 22 23 lying within the Contract Area which are owned by the parties to this agreement. C. The term "oil and gas interests" shall mean unleased fee and mineral interests in tracts of land lying within the 24 Contract Area which are owned by parties to this agreement. 25 26 D. The term "Contract Area" shall mean all of the lands, oil and gas leasehold interests and oil and gas interests intended to be 27 developed and operated for oil and gas purposes under this agreement. Such lands, oil and gas leasehold interests and oil and gas interests are described in Exhibit "A". 28 29 E. The term "drilling unit" shall mean the area fixed for the drilling of one well by order or rule of any state or federal body having authority. If a drilling unit is not fixed by any such rule or order, a drilling unit shall be the drilling unit as establish-30 ed by the pattern of drilling in the Contract Area or as fixed by express agreement of the Drilling Parties. 31 F. The term "drillsite" shall mean the oil and gas lease or interest on which a proposed well is to be located. 32 G. The terms "Drilling Party" and "Consenting Party" shall mean a party who agrees to join in and pay its share of the cost of 33 any operation conducted under the provisions of this agreement. 34 H. The terms "Non-Drilling Party" and "Non-Consenting Party" shall mean a party who elects not to participate 35 in a proposed operation. 36 37 Unless the context otherwise clearly indicates, words used in the singular include the plural, the plural includes the 38 39 singular, and the neuter gender includes the masculine and the feminine. 40 41 ARTICLE II. 42 **EXHIBITS** 43 The following exhibits, as indicated below and attached hereto, are incorporated in and made a part hereof: 44 A. Exhibit "A", shall include the following information: 45 46 (1) Identification of lands subject to this agreement, 47 (2) Restrictions, if any, as to depths, formations, or substances, (3) Percentages or fractional interests of parties to this agreement, 48 49 (4) Oil and gas leases and/or oil and gas interests subject to this agreement, (5) Addresses of parties for notice purposes. 50 B. Exhibit "B", Form of Lease. 51 🗵 C. Exhibit "C", Accounting Procedure. 52 D. Exhibit "D", Insurance. 53 E. Exhibit "E", Gas Balancing Agreement. / Notice of Joint Operating Agreement Lien, Security 54 F. Exhibit "F", Non-Discrimination and Certification of Non-Segregated Facilities Interests and Financial Statement 55 -G. Exhibit 'G'', Tax Partnership. There is no Exhibit "G" to this agreement. 56 If any provision of any exhibit, except Exhibits "E" and "G", is inconsistent with any provision contained in the body 57 58

of this agreement, the provisions in the body of this agreement shall prevail.

- 1 -

ARTICLE III. INTERESTS OF PARTIES

A. Oil and Gas Interests:

 If any party owns an oil and gas interest in the Contract Area, that interest shall be treated for all purposes of this agreement and during the term hereof as if it were covered by the form of oil and gas lease attached hereto as Exhibit "B", and the owner thereof shall be deemed to own both the royalty interest reserved in such lease and the interest of the lessee thereunder.

B. Interests of Parties in Costs and Production:

Unless changed by other provisions, all costs and liabilities incurred in operations under this agreement shall be borne and paid, and all equipment and materials acquired in operations on the Contract Area shall be owned, by the parties as their interests are set forth in Exhibit "A". In the same manner, the parties shall also own all production of oil and gas from the Contract Area subject to the payment of royalties to the extent of due on each party's share of which shall be borne as hereinafter set forth.

production

Regardless of which party has contributed the lease(s) and/or oil and gas interest(s) hereto on which royalty is due and payable, each party entitled to receive a share of production of oil and gas from the Contract Area shall bear and shall pay or deliver, or cause to be paid or delivered, to the extent of its interest in such production, the royalty amount stipulated hereinabove and shall hold the other parties free from any liability therefor. No party shall ever be responsible, however, on a price basis higher than the price received by such party, to any other party's lessor or royalty owner, and if any such other party's lessor or royalty owner should demand and receive settlement on a higher price basis, the party contributing the affected lease shall bear the additional royalty burden attributable to such higher price.

Nothing contained in this Article III.B. shall be deemed an assignment or cross-assignment of interests covered hereby.

C. Excess Royalties, Overriding Royalties and Other Payments:

Unless changed by other provisions, if the interest of any party in any lease covered hereby is subject to any royalty, overriding royalty, production payment or other burden on production in excess of the amount stipulated in Article III.B., such party so burdened shall assume and alone bear all such excess obligations and shall indemnify and hold the other parties hereto harmless from any and all claims and demands for payment asserted by owners of such excess burden.

D. Subsequently Created Interests:

If any party should hereafter create an overriding royalty, production payment or other burden payable out of production attributable to its working interest hereunder, or if such a burden existed prior to this agreement and is not set forth in Exhibit "A", or was not disclosed in writing to all other parties prior to the execution of this agreement by all parties, or is not a jointly acknowledged and accepted obligation of all parties (any such interest being hereinafter referred to as "subsequently created interest" irrespective of the timing of its creation and the party out of whose working interest the subsequently created interest is derived being hereinafter referred to as "burdened party"), and:

 1. If the burdened party is required under this agreement to assign or relinquish to any other party, or parties, all or a portion of its working interest and/or the production attributable thereto, said other party, or parties, shall receive said assignment and/or production free and clear of said subsequently created interest and the burdened party shall indemnify and save said other party, or parties, harmless from any and all claims and demands for payment asserted by owners of the subsequently created interest; and.

If the burdened party fails to pay, when due, its share of expenses chargeable hereunder, all provisions of Article VII.B. shall be enforceable against the subsequently created interest in the same manner as they are enforceable against the working interest of the burdened party.

ARTICLE IV. TITLES

A. Title Examination:

Title examination shall be made on the drillsite of any proposed well prior to commencement of drilling operations or, if the Drilling Parties so request, title examination shall be made on the leases and/or oil and gas interests included, or planned to the included, in the drilling unit around such well. The opinion will include the ownership of the working interest, minerals, royalty, overriding royalty and production payments under the applicable leases. At the time a well is proposed, each party contributing leases and/or bil and gas interests to the drillsite, or to be included in such drilling unit, shall furnish to Operator all abstracts (including federal lease status reports), title opinions, title papers and curative material in its possession free of charge. All such information not in the possession of or made available to Operator by the parties, but necessary for the examination of the title, shall be obtained by Operator. Operator shall cause title to be examined by attorneys on its staff or by outside attorneys. Copies of all title opinions shall be furnished to each party hereto. The cost incurred by Operator in this title program shall be borne as follows:

 Option No. 1: Costs incurred by Operator in procuring abstracts and title examination (including preliminary); supply pental, shut in gas royalty opinions and division order title opinions) shall be a part of the administrative overhead as provided in the limit of the administrative overhead as provided in the limit of the administrative overhead as provided in the limit of the l

American Association of Patrologica Landeren

ARTICLE IV continued

Option No. 2: Costs incurred by Operator in procuring abstracts and fees paid outside attorneys for title examination (including preliminary, supplemental, shut-in gas royalty opinions and division order title opinions) shall be borne by the Drilling Parties in the proportion that the interest of each Drilling Party bears to the total interest of all Drilling Parties as such interests appear in Exhibit "A". Operator shall make no charge for services rendered by its staff attorneys or other personnel in the performance of the above functions.

5 6 7

8

9

1

2

3

4

Each party shall be responsible for securing curative matter and pooling amendments or agreements required in connection with leases or oil and gas interests contributed by such party. Operator shall be responsible for the preparation and recording of pooling designations or declarations as well as the conduct of hearings before governmental agencies for the securing of spacing or pooling orders. This shall not prevent any party from appearing on its own behalf at any such hearing.

10 11 12

13

No well shall be drilled on the Contract Area until after (1) the title to the drillsite or drilling unit has been examined as above provided, and (2) the title has been approved by the examining attorney or title has been accepted by all of the parties who are to participate in the drilling of the well.

14 15 16

B. Loss of Title:

17 18

19

20 21

22

23

24

25

26 27

28

29

30

31

32 33

34

35

36

37 38

39

40

- 1. Failure of Title: Should any oil and gas interest or lease, or interest therein, be lost through failure of title, which loss results in a reduction of interest from that shown on Exhibit "A", the party contributing the affected lease or interest shall have ninety (90) days from final determination of title failure to acquire a new lease or other instrument curing the entirety of the title failure, which acquisition will not be subject to Article VIII.B., and failing to do so, this agreement, nevertheless, shall continue in force as to all remaining oil and gas leases and interests: and.
- (a) The party whose oil and gas lease or interest is affected by the title failure shall bear alone the entire loss and it shall not be entitled to recover from Operator or the other parties any development or operating costs which it may have theretofore paid or incurred, but there shall be no additional liability on its part to the other parties hereto by reason of such title failure;
- (b) There shall be no retroactive adjustment of expenses incurred or revenues received from the operation of the interest which has been lost, but the interests of the parties shall be revised on an acreage basis, as of the time it is determined finally that title failure has occurred, so that the interest of the party whose lease or interest is affected by the title failure will thereafter be reduced in the Contract Area by the amount of the interest lost:
- (c) If the proportionate interest of the other parties hereto in any producing well theretofore drilled on the Contract Area is increased by reason of the title failure, the party whose title has failed shall receive the proceeds attributable to the increase in such interest (less costs and burdens attributable thereto) until it has been reimbursed for unrecovered costs paid by it in connection with such
- (d) Should any person not a party to this agreement, who is determined to be the owner of any interest in the title which has failed, pay in any manner any part of the cost of operation, development, or equipment, such amount shall be paid to the party or parties who bore the costs which are so refunded;
- (e) Any liability to account to a third party for prior production of oil and gas which arises by reason of title failure shall be borne by the party or parties whose title failed in the same proportions in which they shared in such prior production; and,
- (f) No charge shall be made to the joint account for legal expenses, fees or salaries, in connection with the defense of the interest claimed by any party hereto, it being the intention of the parties hereto that each shall defend title to its interest and bear all expenses in connection therewith.

41 42 43

44

45

46

47 48

49 50

51

52

53

54

55

56

57

58

59

60

- 2. Loss by Non-Payment or Erroneous Payment of Amount Due: If, through mistake or oversight, any rental, shut-in well payment, minimum royalty or royalty payment, is not paid or is erroneously paid, and as a result a lease or interest therein terminates, there shall be no monetary liability against the party who failed to make such payment. Unless the party who failed to make the required payment secures a new lease covering the same interest within ninety (90) days from the discovery of the failure to make proper payment, which acquisition will not be subject to Article VIII.B., the interests of the parties shall be revised on an acreage basis, effective as of the date of termination of the lease involved, and the party who failed to make proper payment will no longer be credited with an interest in the Contract Area on account of ownership of the lease or interest which has terminated. In the event the party who failed to make the required payment shall not have been fully reimbursed, at the time of the loss, from the proceeds of the sale of oil and gas attributable to the lost interest, calculated on an acreage basis, for the development and operating costs theretofore paid on account of such interest, it shall be reimbursed for unrecovered actual costs theretofore paid by it (but not for its share of the cost of any dry hole previously drilled or wells previously abandoned) from so much of the following as is necessary to effect reimbursement:
- (a) Proceeds of oil and gas, less operating expenses, theretofore accrued to the credit of the lost interest, on an acreage basis, up to the amount of unrecovered costs;
- (b) Proceeds, less operating expenses, thereafter accrued attributable to the lost interest on an acreage basis, of that portion of oil and gas thereafter produced and marketed (excluding production from any wells thereafter drilled) which, in the absence of such lease termination, would be attributable to the lost interest on an acreage basis, up to the amount of unrecovered costs, the proceeds of said portion of the oil and gas to be contributed by the other parties in proportion to their respective interests; and,

(c) Any monies, up to the amount of unrecovered costs, that may be paid by any party who is, or becomes, the owner of the interest lost, for the privilege of participating in the Contract Area or becoming a party to this agreement.

61 62 63

3. Other Losses: All losses incurred, other than those set forth in Articles IV.B.1. and IV.B.2. above, shall be joint losses and shall be borne by all parties in proportion to their interests. There shall be no readjustment of interests in the remaining ortion of the Contract Area.

68 69 70

Andrean Association of Patroleon Landener

- 3 -

A,A.P.L. FORM 610 - MODEL FORM OPERATING AGREEMENT - 1982 ARTICLE V. 1 **OPERATOR** 2 3 A. Designation and Responsibilities of Operator: 4 5 Nearburg Producing Company 6 7 Operator of the Contract Area, and shall conduct and direct and have full control of all operations on the Contract Area as permitted and required by, and within the limits of this agreement. It shall conduct all such operations in a good and workmanlike manner, but it shall 8 have no liability as Operator to the other parties for losses sustained or liabilities incurred, except such as may result from gross 9 negligence or willful misconduct. 10 11 B. Resignation or Removal of Operator and Selection of Successor: 12 13 1. Resignation or Removal of Operator: Operator may resign at any time by giving written notice thereof to Non-Operators. 14 If Operator terminates its legal existence, no longer owns an interest hereunder in the Contract Area, or is no longer capable of serving as 15 Operator, Operator shall be deemed to have resigned without any action by Non-Operators, except the selection of a successor. Operator 16 may be removed if it fails or refuses to carry out its duties hereunder, or becomes insolvent, bankrupt or is placed in receivership, by the 17 affirmative vote of two (2) or more Non-Operators owning a majority interest based on ownership as shown on Exhibit "A" remaining 18 after excluding the voting interest of Operator. Such resignation or removal shall not become effective until 7:00 o'clock A.M. on the 19 20 first day of the calendar month following the expiration of ninety (90) days after the giving of notice of resignation by Operator or action by the Non-Operators to remove Operator, unless a successor Operator has been selected and assumes the duties of Operator at an earlier 21 date. Operator, after effective date of resignation or removal, shall be bound by the terms hereof as a Non-Operator. A change of a cor-22 porate name or structure of Operator or transfer of Operator's interest to any single subsidiary, parent or successor corporation shall not 23 24 be the basis for removal of Operator. 25 2. Selection of Successor Operator: Upon the resignation or removal of Operator, a successor Operator shall be selected by 26 27 the parties. The successor Operator shall be selected from the parties owning an interest in the Contract Area at the time such successor Operator is selected. The successor Operator shall be selected by the affirmative vote of two (2) or more parties owning a majority interest 28 based on ownership as shown on Exhibit "A"; provided, however, if an Operator which has been removed fails to vote or votes only to 29 succeed itself, the successor Operator shall be selected by the affirmative vote of two (2) or more parties owning a majority interest based 30 on ownership as shown on Exhibit "A" remaining after excluding the voting interest of the Operator that was removed. 31 32 33 C. Employees: 34 35 The number of employees used by Operator in conducting operations hereunder, their selection, and the hours of labor and the 36 compensation for services performed shall be determined by Operator, and all such employees shall be the employees of Operator. 37 38 D. Drilling Contracts: 39 All wells drilled on the Contract Area shall be drilled on a competitive contract basis at the usual rates prevailing in the area. If it so 40 41 desires, Operator may employ its own tools and equipment in the drilling of wells, but its charges therefor shall not exceed the prevailing 42 rates in the area and the rate of such charges shall be agreed upon by the parties in writing before drilling operations are commenced, and 43 such work shall be performed by Operator under the same terms and conditions as are customary and usual in the area in contracts of in-44 dependent contractors who are doing work of a similar nature. 45 46 47 48 ARTICLE VI. 49 50 DRILLING AND DEVELOPMENT 51 A. Initial Well: 52 53 On or before the 1st day of August $_{-}$, $_{19}$, Operator shall commence the drilling of a well for 54 oil and gas at the following location: 55 56 660' FSL and 660' FEL of Section 16, T-19-S, R-25-E, 57 Eddy County, New Mexico, 58 59 60 and shall thereafter continue the drilling of the well with due diligence to

an estimated depth of 8200' or sufficient in Operator's opinion to adequately test the Cisco/Canyon formation,

unless granite or other practically impenetrable substance or condition in the hole, which renders further drilling impractical, is encountered at a lesser depth, or unless all parties agree to complete or abandon the well at a lesser depth.

Operator shall make reasonable tests of all formations encountered during drilling which give indication of containing dil and gas in quantities sufficient to test, unless this agreement shall be limited in its application to a specific formation or formations, in event Operator shall be required to test only the formation or formations to which this agreement may apply.

our twier authorized in writing by th

shall be the

- 4 -

TO THE STATE OF TH American Association of Petroleon Lundmen

be authorized to

61

63 64 65

62

66

69

67 68

ARTICLE VI

If, in Operator's judgment, the well will not produce oil or gas in paying quantities, and it wishes to plug and abandon the well as a dry hole, the provisions of Article VI.E.1. shall thereafter apply.

B. Subsequent Operations:

1. Proposed Operations: Should any party hereto desire to drill any well on the Contract Area other than the well provided for in Article VI.A., or to rework, deepen or plug back a dry hole drilled at the joint expense of all parties or a well jointly owned by all the parties and not then producing in paying quantities, the party desiring to drill, rework, deepen or plug back such a well shall give the other parties written notice of the proposed operation, specifying the work to be performed, the location, proposed depth, objective formation and the estimated cost of the operation. The parties receiving such a notice shall have thirty (30) days after receipt of the notice within which to notify the party wishing to do the work whether they elect to participate in the cost of the proposed operation. If a drilling rig is on location, notice of a proposal to rework, plug back or drill deeper may be given by telephone and the response period shall be limited to forty-eight (48) hours, exclusive of Saturday, Sunday and legal holidays. Failure of a party receiving such notice to reply within the period above fixed shall constitute an election by that party not to participate in the cost of the proposed operation. Any notice or response given by telephone shall be promptly confirmed in writing.

 If all parties elect to participate in such a proposed operation, Operator shall, within ninety (90) days after expiration of the notice period of thirty (30) days (or as promptly as possible after the expiration of the forty-eight (48) hour period when a drilling rig is on location, as the case may be), actually commence the proposed operation and complete it with due diligence at the risk and expense of all parties hereto; provided, however, said commencement date may be extended upon written notice of same by Operator to the other parties, for a period of up to thirty (30) additional days if, in the sole opinion of Operator, such additional time is reasonably necessary to obtain permits from governmental authorities, surface rights (including rights-of-way) or appropriate drilling equipment, or to complete title examination or curative matter required for title approval or acceptance. Notwithstanding the force majeure provisions of Article XI, if the actual operation has not been commenced within the time provided (including any extension thereof as specifically permitted herein) and if any party hereto still desires to conduct said operation, written notice proposing same must be resubmitted to the other parties in accordance with the provisions hereof as if no prior proposal had been made.

2. Operations by Less than All Parties: If any party receiving such notice as provided in Article VI.B.1. or VII.D.1. (Option No. 2) elects not to participate in the proposed operation, then, in order to be entitled to the benefits of this Article, the party or parties giving the notice and such other parties as shall elect to participate in the operation shall, within ninety (90) days after the expiration of the notice period of thirty (30) days (or as promptly as possible after the expiration of the forty-eight (48) hour period when a drilling rig is on location, as the case may be) actually commence the proposed operation and complete it with due diligence. Operator shall perform all work for the account of the Consenting Parties; provided, however, if no drilling rig or other equipment is on location, and if Operator is a Non-Consenting Party, the Consenting Parties shall either: (a) request Operator to perform the work required by such proposed operation for the account of the Consenting Parties, or (b) designate one (1) of the Consenting Parties as Operator to perform such work. Consenting Parties, when conducting operations on the Contract Area pursuant to this Article VI.B.2., shall comply with all terms and conditions of this agreement.

If less than all parties approve any proposed operation, the proposing party, immediately after the expiration of the applicable notice period, shall advise the Consenting Parties of the total interest of the parties approving such operation and its recommendation as to whether the Consenting Parties should proceed with the operation as proposed. Each Consenting Party, within forty-eight (48) hours (exclusive of Saturday, Sunday and legal holidays) after receipt of such notice, shall advise the proposing party of its desire to (a) limit participation to such party's interest as shown on Exhibit "A" or (b) carry its proportionate part of Non-Consenting Parties' interests, and failure to advise the proposing party shall be deemed an election under (a). In the event a drilling rig is on location, the time permitted for such a response shall not exceed a total of forty-eight (48) hours (inclusive of Saturday, Sunday and legal holidays). The proposing party, at its election, may withdraw such proposal if there is insufficient participation and shall promptly notify all parties of such decision.

The entire cost and risk of conducting such operations shall be borne by the Consenting Parties in the proportions they have elected to bear same under the terms of the preceding paragraph. Consenting Parties shall keep the leasehold estates involved in such operations free and clear of all liens and encumbrances of every kind created by or arising from the operations of the Consenting Parties. If such an operation results in a dry hole, the Consenting Parties shall plug and abandon the well and restore the surface location at their sole cost, risk and expense. If any well drilled, reworked, deepened or plugged back under the provisions of this Article results in a producer of oil and/or gas in paying quantities, the Consenting Parties shall complete and equip the well to produce at their sole cost, risk,

> tice of this identifying mark is prolabited except whom authorized in certing he the digenous Association of Scholenn Landmen

ARTICLE VI

continued

and the well shall then be turned over to Operator and shall be operated by it at the expense and for the account of the Consenting Parties. Upon commencement of operations for the drilling, reworking, deepening or plugging back of any such well by Consenting Parties in accordance with the provisions of this Article, each Non-Consenting Party shall be deemed to have relinquished to Consenting Parties, and the Consenting Parties shall own and be entitled to receive, in proportion to their respective interests, all of such Non-Consenting Party's interest in the well and share of production therefrom until the proceeds of the sale of such share, calculated at the well, or market value thereof if such share is not sold, (after deducting production taxes, excise taxes, royalty, overriding royalty and other interests not excepted by Article III.D. payable out of or measured by the production from such well accruing with respect to such interest until it reverts) shall equal the total of the following:

200%

(a) #30% of each such Non-Consenting Party's share of the cost of any newly acquired surface equipment beyond the wellhead connections (including, but not limited to, stock tanks, separators, treaters, pumping equipment and piping), plus 100% of each such Non-Consenting Party's share of the cost of operation of the well commencing with first production and continuing until each such Non-Consenting Party's relinquished interest shall revert to it under other provisions of this Article, it being agreed that each Non-Consenting Party's share of such costs and equipment will be that interest which would have been chargeable to such Non-Consenting Party had it participated in the well from the beginning of the operations; and

(b) 500% of that portion of the costs and expenses of drilling, reworking, deepening, plugging back, testing and completing, after deducting any cash contributions received under Article VIII.C., and 500% of that portion of the cost of newly acquired equipment in the well (to and including the wellhead connections), which would have been chargeable to such Non-Consenting Party if it had participated therein.

An election not to participate in the drilling or the deepening of a well shall be deemed an election not to participate in any reworking or plugging back operation proposed in such a well, or portion thereof, to which the initial Non-Consent election applied that is conducted at any time prior to full recovery by the Consenting Parties of the Non-Consenting Party's recoupment account. Any such reworking or plugging back operation conducted during the recoupment period shall be deemed part of the cost of operation of said well and there shall be added to the sums to be recouped by the Consenting Parties one hundred percent (100%) of that portion of the costs of the reworking or plugging back operation which would have been chargeable to such Non-Consenting Party had it participated therein. If such a reworking or plugging back operation is proposed during such recoupment period, the provisions of this Article VI.B. shall be applicable as between said Consenting Parties in said well.

During the period of time Consenting Parties are entitled to receive Non-Consenting Party's share of production, or the proceeds therefrom, Consenting Parties shall be responsible for the payment of all production, severance/excise, gathering and other taxes, and all royalty, overriding royalty and other burdens applicable to Non-Consenting Party's share of production not excepted by Article III.D.

In the case of any reworking, plugging back or deeper drilling operation, the Consenting Parties shall be permitted to use, free of cost, all casing, tubing and other equipment in the well, but the ownership of all such equipment shall remain unchanged; and upon abandonment of a well after such reworking, plugging back or deeper drilling, the Consenting Parties shall account for all such equipment to the owners thereof, with each party receiving its proportionate part in kind or in value, less cost of salvage.

 Within sixty (60) days after the completion of any operation under this Article, the party conducting the operations for the Consenting Parties shall furnish each Non-Consenting Party with an inventory of the equipment in and connected to the well, and an itemized statement of the cost of drilling, deepening, plugging back, testing, completing, and equipping the well for production; or, at its option, the operating party, in lieu of an itemized statement of such costs of operation, may submit a detailed statement of monthly billings. Each month thereafter, during the time the Consenting Parties are being reimbursed as provided above, the party conducting the operations for the Consenting Parties shall furnish the Non-Consenting Parties with an itemized statement of all costs and liabilities incurred in the operation of the well, together with a statement of the quantity of oil and gas produced from it and the amount of proceeds realized from the sale of the well's working interest production during the preceding month. In determining the quantity of oil and gas produced during any month, Consenting Parties shall use industry accepted methods such as, but not limited to, metering or periodic well tests. Any amount realized from the sale or other disposition of equipment newly acquired in connection with any such operation which would have been owned by a Non-Consenting Party had it participated therein shall be credited against the total unreturned costs of the work done and of the equipment purchased in determining when the interest of such Non-Consenting Party shall revert to it as above provided; and if there is a credit balance, it shall be paid to such Non-Consenting Party.

of control of all or or of supplied to the supplied of the sup

ARTICLE VI

continued

If and when the Consenting Parties recover from a Non-Consenting Party's relinquished interest the amounts provided for above, the relinquished interests of such Non-Consenting Party shall automatically revert to it, and, from and after such reversion, such Non-Consenting Party shall own the same interest in such well, the material and equipment in or pertaining thereto, and the production therefrom as such Non-Consenting Party would have been entitled to had it participated in the drilling, reworking, deepening or plugging back of said well. Thereafter, such Non-Consenting Party shall be charged with and shall pay its proportionate part of the further costs of the operation of said well in accordance with the terms of this agreement and the Accounting Procedure attached hereto.

7 8 9

10

11

1 2

3

4

5

6

Notwithstanding the provisions of this Article VI.B.2., it is agreed that without the mutual consent of all parties, no wells shall be completed in or produced from a source of supply from which a well located elsewhere on the Contract Area is producing, unless such well conforms to the then-existing well spacing pattern for such source of supply.

16

17

18 19

The provisions of this Article shall have no application whatsoever to the drilling of the initial well described in Article VI.A. except (a) as to Article VII.D.1. (Option No. 2), if selected, or (b) as to the reworking, deepening and plugging back of such initial well after it has been drilled to the depth specified in Article VI.A. if it shall thereafter prove to be a dry hole or, if initially completed for production, ceases to produce in paying quantities.

20 21 22

23

24

25

26

27

28

29

30 31

3. Stand-By Time: When a well which has been drilled or deepened has reached its authorized depth and all tests have been completed, and the results thereof furnished to the parties, stand by costs incurred pending response to a party's notice proposing a reworking, deepening, plugging back or completing operation in such a well shall be charged and borne as part of the drilling or deepening operation just completed. Stand-by costs subsequent to all parties responding, or expiration of the response time permitted, whichever first occurs, and prior to agreement as to the participating interests of all Consenting Parties pursuant to the terms of the second grammatical paragraph of Article VI.B.2, shall be charged to and borne as part of the proposed operation, but if the proposal is subsequently withdrawn because of insufficient participation, such stand-by costs shall be allocated between the Consenting Parties in the proportion each Consenting Party's interest as shown on Exhibit "A" bears to the total interest as shown on Exhibit "A" of all Consenting Par-

32 33 34

35

36

37 38

39

40

4. Sidetracking: Except as hereinafter provided, those provisions of this agreement applicable to a "deepening" operation shall also be applicable to any proposal to directionally control and intentionally deviate a well from vertical so as to change the bottom hole location (herein called "sidetracking"), unless done to straighten the hole or to drill around junk in the hole or because of other mechanical difficulties. Any party having the right to participate in a proposed sidetracking operation that does not own an interest in the affected well bore at the time of the notice shall, upon electing to participate, tender to the well bore owners its proportionate share (equal to its interest in the sidetracking operation) of the value of that portion of the existing well bore to be utilized as follows:

(a) If the proposal is for sidetracking an existing dry hole, reimbursement shall be on the basis of the actual costs incurred in the initial drilling of the well down to the depth at which the sidetracking operation is initiated.

46 47 48

49

50 51

45

(b) If the proposal is for sidetracking a well which has previously produced, reimbursement shall be on the basis of the well's salvable materials and equipment down to the depth at which the sidetracking operation is initiated, determined in accordance with the provisions of Exhibit "C", less the estimated cost of salvaging and the estimated cost of plugging and abandoning.

56 57

58 59

60

In the event that notice for a sidetracking operation is given while the drilling rig to be utilized is on location, the response period shall be limited to forty-eight (48) hours, exclusive of Saturday, Sunday and legal holidays; provided, however, any party may request and receive up to eight (8) additional days after expiration of the forty-eight (48) hours within which to respond by paying for all stand-by time incurred during such extended response period. If more than one party elects to take such additional time to respond to the notice, standby costs shall be allocated between the parties taking additional time to respond on a day to day basis in the proportion each electing party's interest as shown on Exhibit "A" bears to the total interest as shown on Exhibit "A" of all the electing parties. In all other instances the response period to a proposal for sidetracking shall be limited to thirty (30) days.

61 62 63

C. TAKING PRODUCTION IN KIND:

69

70

have the right to

Each party shall take in kind or separately dispose of its proportionate share of all oil and gas produced from the Contract Area, exclusive of production which may be used in development and producing operations and in preparing and treating bil and gas for marketing purposes and production unavoidably lost. Any extra expenditure incurred in the taking in kind or separate disposition by any party of its proportionate share of the production shall be borne by such party. Any party taking its share of production in kind shall be

the estates and the control of the c Berchan Association of Enhancem Condinen-

ARTICLE VI

continued

required to pay for only its proportionate share of such part of Operator's surface facilities which it uses.

8

9

10

11

12

13

1 2 3

> In the event any party shall fail to make the arrangements necessary to take in kind or separately dispose of its proportionate share of the oil produced from the Contract Area, Operator shall have the right, subject to the revocation at will by the party owning it, but not the obligation, to purchase such oil or sell it to others at any time and from time to time, for the account of the non-taking party at the best price obtainable in the area for such production. Any such purchase or sale by Operator shall be subject always to the right of the owner of the production to exercise at any time its right to take in kind, or separately dispose of, its share of all oil not previously delivered to a purchaser. Any purchase or sale by Operator of any other party's share of oil shall be only for such reasonable periods of time as are consistent with the minimum needs of the industry under the particular circumstances, but in no event for a period in excess of one (1) year.

> Each party shall execute such division orders and contracts as may be necessary for the sale of its interest in production from the Contract Area, and, except as provided in Article VII.B., shall be entitled to receive payment directly from the purchaser thereof for

14 15 16

17

18

In the event one or more parties' separate disposition of its share of the gas causes split-stream deliveries to separate pipelines and/or deliveries which on a day-to-day basis for any reason are not exactly equal to a party's respective proportionate share of total gas sales to be allocated to it, the balancing or accounting between the respective accounts of the parties shall be in accordance with any gas balancing agreement between the parties hereto, whether such an agreement is attached as Exhibit "E", or is a separate agreement.

19 20 21

D. Access to Contract Area and Information:

22 23 24

25

26

27

28

Each party shall have access to the Contract Area at all reasonable times, at its sole cost and risk to inspect or observe operations, and shall have access at reasonable times to information pertaining to the development or operation thereof, including Operator's books and records relating thereto. Operator, upon request, shall furnish each of the other parties with copies of all forms or reports filed with governmental agencies, daily drilling reports, well logs, tank tables, daily gauge and run tickets and reports of stock on hand at the first of each month, and shall make available samples of any cores or cuttings taken from any well drilled on the Contract Area. The cost of gathering and furnishing information to Non-Operator, other than that specified above, shall be charged to the Non-Operator that requests the information.

29 30 31

32 33

34

Abandonment of Wells:

its share of all production.

1. Abandonment of Dry Holes: Except for any well drilled or deepened pursuant to Article VI.B.2., any well which has been drilled or deepened under the terms of this agreement and is proposed to be completed as a dry hole shall not be plugged and abandoned without the consent of all parties. Should Operator, after diligent effort, be unable to contact any party, or should any party fail to reply within forty-eight (48) hours (exclusive of Saturday, Sunday and legal holidays) after receipt of notice of the proposal to plug and abandon such well, such party shall be deemed to have consented to the proposed abandonment. All such wells shall be plugged and abandoned in accordance with applicable regulations and at the cost, risk and expense of the parties who participated in the cost of drilling or deepening such well. Any party who objects to plugging and abandoning such well shall have the right to take over the well and conduct further operations in search of oil and/or gas subject to the provisions of Article VI.B.

40 41 42

43

44

45

46

47

48

49

50

51

52

53

54

55

56

39

2. Abandonment of Wells that have Produced: Except for any well in which a Non-Consent operation has been conducted hereunder for which the Consenting Parties have not been fully reimbursed as herein provided, any well which has been completed as a producer shall not be plugged and abandoned without the consent of all parties. If all parties consent to such abandonment, the well shall be plugged and abandoned in accordance with applicable regulations and at the cost, risk and expense of all the parties hereto. If, within thirty (30) days after receipt of notice of the proposed abandonment of any well, all parties do not agree to the abandonment of such well, those wishing to continue its operation from the interval(s) of the formation(s) then open to production shall tender to each of the other parties its proportionate share of the value of the well's salvable material and equipment, determined in accordance with the provisions of Exhibit "C", less the estimated cost of salvaging and the estimated cost of plugging and abandoning. Each abandoning party shall assign the non-abandoning parties, without warranty, express or implied, as to title or as to quantity, or fitness for use of the equipment and material, all of its interest in the well and related equipment, together with its interest in the leasehold estate as to, but only as to, the interval or intervals of the formation or formations then open to production. If the interest of the abandoning party is or includes an oil and gas interest, such party shall execute and deliver to the non-abandoning party or parties an oil and gas lease, limited to the interval or intervals of the formation or formations then open to production, for a term of one (1) year and so long thereafter as oil and/or gas is produced from the interval or intervals of the formation or formations covered thereby, such lease to be on the form attached as Exhibit

57 58 59

American Association of Petrologia Landinen

ARTICLE VI

continued

"B". The assignments or leases so limited shall encompass the "drilling unit" upon which the well is located. The payments by, and the assignments or leases to, the assignees shall be in a ratio based upon the relationship of their respective percentage of participation in the Contract Area to the aggregate of the percentages of participation in the Contract Area of all assignees. There shall be no readjustment of interests in the remaining portion of the Contract Area.

Thereafter, abandoning parties shall have no further responsibility, liability, or interest in the operation of or production from the well in the interval or intervals then open other than the royalties retained in any lease made under the terms of this Article. Upon request, Operator shall continue to operate the assigned well for the account of the non-abandoning parties at the rates and charges contemplated by this agreement, plus any additional cost and charges which may arise as the result of the separate ownership of the assigned well. Upon proposed abandonment of the producing interval(s) assigned or leased, the assignor or lessor shall then have the option to repurchase its prior interest in the well (using the same valuation formula) and participate in further operations therein subject to the provisions hereof.

 3. Abandonment of Non-Consent Operations: The provisions of Article VI.E.1. or VI.E.2. above shall be applicable as between Consenting Parties in the event of the proposed abandonment of any well excepted from said Articles; provided, however, no well shall be permanently plugged and abandoned unless and until all parties having the right to conduct further operations therein have been notified of the proposed abandonment and afforded the opportunity to elect to take over the well in accordance with the provisions of this Article

ARTICLE VII.

A. Liability of Parties:

EXPENDITURES AND LIABILITY OF PARTIES

The liability of the parties shall be several, not joint or collective. Each party shall be responsible only for its obligations, and shall be liable only for its proportionate share of the costs of developing and operating the Contract Area. Accordingly, the liens granted among the parties in Article VII.B. are given to secure only the debts of each severally. It is not the intention of the parties to create, nor

shall this agreement be construed as creating, a mining or other partnership or association, or to render the parties liable as partners.

B. Liens and Payment Defaults:

Each Non-Operator grants to Operator a lien upon its oil and gas rights in the Contract Area, and a security interest in its share of oil and/or gas when extracted and its interest in all equipment, to secure payment of its share of expense, together with interest thereon at the rate provided in Exhibit "C". To the extent that Operator has a security interest under the Uniform Commercial Code of the state, Operator shall be entitled to exercise the rights and remedies of a secured party under the Code. The bringing of a suit and the obtaining of judgment by Operator for the secured indebtedness shall not be deemed an election of remedies or otherwise affect the lien rights or security interest as security for the payment thereof. In addition, upon default by any Non-Operator in the payment of its share of expense, Operator shall have the right, without prejudice to other rights or remedies, to collect from the purchaser the proceeds from the sale of such Non-Operator's share of oil and/or gas until the amount owed by such Non-Operator, plus interest, has been paid. Each purchaser shall be entitled to rely upon Operator's written statement concerning the amount of any default. Operator grants a like lien and security interest to the Non-Operators to secure payment of Operator's proportionate share of expense.

If any party fails or is unable to pay its share of expense within sixty (60) days after rendition of a statement therefor by Operator, the non-defaulting parties, including Operator, shall, upon request by Operator, pay the unpaid amount in the proportion that the interest of each such party bears to the interest of all such parties. Each party so paying its share of the unpaid amount shall, to obtain reimbursement thereof, be subrogated to the security rights described in the foregoing paragraph.

C. Payments and Accounting:

Except as herein otherwise specifically provided, Operator shall promptly pay and discharge expenses incurred in the development and operation of the Contract Area pursuant to this agreement and shall charge each of the parties hereto with their respective proportionate shares upon the expense basis provided in Exhibit "C". Operator shall keep an accurate record of the joint account hereunder, showing expenses incurred and charges and credits made and received.

 Operator, at its election, shall have the right from time to time to demand and receive from the other parties payment in advance of their respective shares of the estimated amount of the expense to be incurred in operations hereunder during the next succeeding month, which right may be exercised only by submission to each such party of an itemized statement of such estimated expense, together with an invoice for its share thereof. Each such statement and invoice for the payment in advance of estimated expense shall be submitted on or before the 20th day of the next preceding month. Each party shall pay to Operator its proportionate share of such estimate within slifteen (15) days after such estimate and invoice is received. If any party fails to pay its share of said estimate within said time, the amount due shall bear interest as provided in Exhibit "C" until paid. Proper adjustment shall be made monthly between advances and actual expense to the end that each party shall bear and pay its proportionate share of actual expenses incurred, and no more.

D. Limitation of Expenditures:

1. Drill or Deepen: Without the consent of all parties, no well shall be drilled or deepened, except any well drilled princepened pursuant to the provisions of Article VI.B.2. of this agreement. Consent to the drilling or deepening shall include:

the of this identifying mark is prohibited except whom authorized in writing by the Acception Association of Petroleon Landeren

ARTICLE VII

continued

	Option No. 1: All necessary expenditures for the drilling or deepening, testing, completing and equipping of the we	ell, including
nece	essary tankage and/or surface facilities.	

Option No. 2: All necessary expenditures for the drilling or deepening and testing of the well. When such well has reached its authorized depth, and all tests have been completed, and the results thereof furnished to the parties, Operator shall give immediate notice to the Non-Operators who have the right to participate in the completion costs. The parties receiving such notice shall have forty-eight (48) hours (exclusive of Saturday, Sunday and legal holidays) in which to elect to participate in the setting of casing and the completion attempt. Such election, when made, shall include consent to all necessary expenditures for the completing and equipping of such well, including necessary tankage and/or surface facilities. Failure of any party receiving such notice to reply within the period above fixed shall constitute an election by that party not to participate in the cost of the completion attempt. If one or more, but less than all of the parties, elect to set pipe and to attempt a completion, the provisions of Article VI.B.2. hereof (the phrase "reworking, deepening or plugging back" as contained in Article VI.B.2. shall be deemed to include "completing") shall apply to the operations thereafter conducted by less than all parties.

2. Rework or Plug Back: Without the consent of all parties, no well shall be reworked or plugged back except a well reworked or plugged back pursuant to the provisions of Article VI.B.2. of this agreement. Consent to the reworking or plugging back of a well shall include all necessary expenditures in conducting such operations and completing and equipping of said well, including necessary tankage and/or surface facilities.

3. Other Operations: Without the consent of all parties, Operator shall not undertake any single project reasonably estimated to require an expenditure in excess of Twenty-five Thousand Dollars (\$ 25,000) except in connection with a well, the drilling, reworking, deepening, completing, recompleting, or plugging back of which has been previously authorized by or pursuant to this agreement; provided, however, that, in case of explosion, fire, flood or other sudden emergency, whether of the same or different nature, Operator may take such steps and incur such expenses as in its opinion are required to deal with the emergency to safeguard life and property but Operator, as promptly as possible, shall report the emergency to the other parties. If Operator prepares an authority for expenditure (AFE) for its own use, Operator shall furnish any Non-Operator so requesting an information copy thereof for any single project costing in excess of Fifteen Thousand

Dollars (\$15,000) but less than the amount first set forth above in this paragraph.

E. Rentals, Shut-in Well Payments and Minimum Royalties:

Rentals, shut in well payments and minimum royalties which may be required under the terms of any lease shall be paid by the party or parties who subjected such lease to this agreement at its or their expense. In the event two or more parties own and have contributed interests in the same lease to this agreement, such parties may designate one of such parties to make said payments for and on behalf of all such parties. Any party may request, and shall be entitled to receive, proper evidence of all such payments. In the event of failure to make proper payment of any rental, shut in well payment or minimum royalty through mistake or oversight where such payment is required to continue the lease in force, any loss which results from such non-payment shall be borne in accordance with the provisions of Article IV.B.2.

Operator shall notify Non-Operator of the anticipated completion of a shut-in gas well, or the shutting in or return to production of a producing gas well, at least five (5) days (excluding Saturday, Sunday and legal holidays), or at the earliest opportunity permitted by circumstances, prior to taking such action, but assumes no liability for failure to do so. In the event of failure by Operator to so notify Non-Operator, the loss of any lease contributed hereto by Non-Operator for failure to make timely payments of any shut-in well payment shall be borne jointly by the parties hereto under the provisions of Article IV.B.3.

F. Taxes:

 Beginning with the first calendar year after the effective date hereof, Operator shall render for ad valorem taxation all property subject to this agreement which by law should be rendered for such taxes, and it shall pay all such taxes assessed thereon before they become delinquent. Prior to the rendition date, each Non-Operator shall furnish Operator information as to burdens (to include, but not be limited to, royalties, overriding royalties and production payments) on leases and oil and gas interests contributed by such Non-Operator. If the assessed valuation of any leasehold estate is reduced by reason of its being subject to outstanding excess royalties, overriding royalties or production payments, the reduction in ad valorem taxes resulting therefrom shall inure to the benefit of the owner or owners of such leasehold estate, and Operator shall adjust the charge to such owner or owners so as to reflect the benefit of such reduction. If the ad valorem taxes are based in whole or in part upon separate valuations of each party's working interest, then notwithstanding anything to the contrary herein, charges to the joint account shall be made and paid by the parties hereto in accordance with the tax value generated by each party's working interest. Operator shall bill the other parties for their proportionate shares of all tax payments in the manner provided in Exhibit "C".

If Operator considers any tax assessment improper, Operator may, at its discretion, protest within the time and manner prescribed by law, and prosecute the protest to a final determination, unless all parties agree to abandon the protest prior to final determination. During the pendency of administrative or judicial proceedings, Operator may elect to pay, under protest, all such taxes and any interest and penalty. When any such protested assessment shall have been finally determined, Operator shall pay the tax for the joint account, together with any interest and penalty accrued, and the total cost shall then be assessed against the parties, and be paid by them, as provided in Exhibit "C".

Each party shall pay or cause to be paid all production, severance, excise, gathering and other taxes imposed upon or with respect to the production or handling of such party's share of oil and/or gas produced under the terms of this agreement.

Use of this identifying mark is prohibited corept when authorized in writing by the American Assuration of Potentium Landmen

ARTICLE VII

G. Insurance:

At all times while operations are conducted hereunder, Operator shall comply with the workmen's compensation law of the state where the operations are being conducted; provided, however, that Operator may be a self-insurer for liability under said compensation laws in which event the only charge that shall be made to the joint account shall be as provided in Exhibit "C". Operator shall also carry or provide insurance for the benefit of the joint account of the parties as outlined in Exhibit "D", attached to and made a part hereof. Operator shall require all contractors engaged in work on or for the Contract Area to comply with the workmen's compensation law of the state where the operations are being conducted and to maintain such other insurance as Operator may require.

1 2

In the event automobile public liability insurance is specified in said Exhibit "D", or subsequently receives the approval of the parties, no direct charge shall be made by Operator for premiums paid for such insurance for Operator's automotive equipment.

ARTICLE VIII.

ACQUISITION, MAINTENANCE OR TRANSFER OF INTEREST

A. Surrender of Leases:

 The leases covered by this agreement, insofar as they embrace acreage in the Contract Area, shall not be surrendered in whole or in part unless all parties consent thereto.

However, should any party desire to surrender its interest in any lease or in any portion thereof, and the other parties do not agree or consent thereto, the party desiring to surrender shall assign, without express or implied warranty of title, all of its interest in such lease, or portion thereof, and any well, material and equipment which may be located thereon and any rights in production thereafter secured, to the parties not consenting to such surrender. If the interest of the assigning party is or includes an oil and gas interest, the assigning party shall execute and deliver to the party or parties not consenting to such surrender an oil and gas lease covering such oil and gas interest for a term of one (1) year and so long thereafter as oil and/or gas is produced from the land covered thereby, such lease to be on the form attached hereto as Exhibit "B". Upon such assignment or lease, the assigning party shall be relieved from all obligations thereafter accruing, but not theretofore accrued, with respect to the interest assigned or leased and the operation of any well attributable thereto, and the assigning party shall have no further interest in the assigned or leased premises and its equipment and production other than the royalties retained in any lease made under the terms of this Article. The party assignee or lessee shall pay to the party assignor or lessor the reasonable salvage value of the latter's interest in any wells and equipment attributable to the assigned or leased acreage. The value of all material shall be determined in accordance with the provisions of Exhibit "C", less the estimated cost of salvaging and the estimated cost of plugging and abandoning. If the assignment or lease is in favor of more than one party, the interest shall be shared by such parties in the proportions that the interest of each bears to the total interest of all such parties.

Any assignment, lease or surrender made under this provision shall not reduce or change the assignor's, lessor's or surrendering party's interest as it was immediately before the assignment, lease or surrender in the balance of the Contract Area; and the acreage assigned, leased or surrendered, and subsequent operations thereon, shall not thereafter be subject to the terms and provisions of this agreement.

B: Renewal or Extension of Leases:

If any party secures a renewal of any oil and gas lease subject to this agreement, all other parties shall be notified promptly, and shall have the right for a period of thirty (30) days following receipt of such notice in which to elect to participate in the ownership of the renewal lease, insofar as such lease affects lands within the Contract Area, by paying to the party who acquired it their several proper proportionate shares of the acquisition cost allocated to that part of such lease within the Contract Area, which shall be in proportion to the interests held at that time by the parties in the Contract Area.

 If some, but less than all, of the parties elect to participate in the purchase of a renewal lease, it shall be owned by the parties who elect to participate therein, in a ratio based upon the relationship of their respective percentage of participation in the Contract Area to the aggregate of the percentages of participation in the Contract Area of all parties participating in the purchase of such renewal lease. Any renewal lease in which less than all parties elect to participate shall not be subject to this agreement.

Each party who participates in the purchase of a renewal lease shall be given an assignment of its proportionate interest therein by the acquiring party.

The provisions of this Article shall apply to renewal leases whether they are for the entire interest covered by the expiring lease or cover only a portion of its area or an interest therein. Any renewal lease taken before the expiration of its predecessor lease, or taken or contracted for within six (6) months after the expiration of the existing lease shall be subject to this provision; but any lease taken or contracted for more than six (6) months after the expiration of an existing lease shall not be deemed a renewal lease and shall not be subject to the provisions of this agreement.

o2

The provisions in this Article shall also be applicable to extensions of oil and gas leases.

C. Acreage or Cash Contributions:

While this agreement is in force, if any party contracts for a contribution of cash towards the drilling of a well or any other operation on the Contract Area, such contribution shall be paid to the party who conducted the drilling or other operation and shall be applied by it against the cost of such drilling or other operation. If the contribution be in the form of acreage, the party to wholin the contribution is made shall promptly tender an assignment of the acreage, without warranty of title, to the Drilling Parties in the proportions

t is at the extraction aperture pertubient social when authorizing as centurally the wave in texnication of buts been tunding

ARTICLE VIII continued

said Drilling Parties shared the cost of drilling the well. Such acreage shall become a separate Contract Area and, to the extent possible, be governed by provisions identical to this agreement. Each party shall promptly notify all other parties of any acreage or cash contributions it may obtain in support of any well or any other operation on the Contract Area. The above provisions shall also be applicable to optional rights to earn acreage outside the Contract Area which are in support of a well drilled inside the Contract Area.

1 2

If any party contracts for any consideration relating to disposition of such party's share of substances produced hereunder, such consideration shall not be deemed a contribution as contemplated in this Article VIII.C. This paragraph shall not be applicable to the contribution of acreage by the Contributing Parties toward the Initial, Substitute, or Option Test Well. D. Maintenance of Uniform'Interest:

For the purpose of maintaining uniformity of ownership in the oil and gas leasehold interests covered by this agreement, no party shall sell, encumber, transfer or make other disposition of its interest in the leases embraced within the Contract Area and in wells, equipment and production unless such disposition covers either:

1. the entire interest of the party in all leases and equipment and production; or

2. an equal undivided interest in all leases and equipment and production in the Contract Area.

Every such sale, encumbrance, transfer or other disposition made by any party shall be made expressly subject to this agreement and shall be made without prejudice to the right of the other parties.

If, at any time the interest of any party is divided among and owned by four or more co-owners, Operator, at its discretion, may require such co-owners to appoint a single trustee or agent with full authority to receive notices, approve expenditures, receive billings for and approve and pay such party's share of the joint expenses, and to deal generally with, and with power to bind, the co-owners of such party's interest within the scope of the operations embraced in this agreement; however, all such co-owners shall have the right to enter into and execute all contracts or agreements for the disposition of their respective shares of the oil and gas produced from the Contract Area and they shall have the right to receive, separately, payment of the sale proceeds thereof.

E. Waiver of Rights to Partition:

If permitted by the laws of the state or states in which the property covered hereby is located, each party hereto owning an undivided interest in the Contract Area waives any and all rights it may have to partition and have set aside to it in severalty its undivided interest therein.

F: Preferential Right to Purchase:

Area, it shall promptly give written notice to the other parties, with full information concerning its proposed sale, which shall include the name and address of the prospective purchaser (who must be ready, willing and able to purchase), the purchase price, and all other terms of the offer. The other parties shall then have an optional prior right, for a period of ten (10) days after receipt of the notice, to purchase on the same terms and conditions the interest which the other party proposes to sell; and, if this optional right is exercised, the purchasing parties shall share the purchased interest in the proportions that the interest of each bears to the total interest of all purchasing parties. However, there shall be no preferential right to purchase in those cases where any party wishes to mortgage its interests, or to dispose of its interests by merger, reorganization, consolidation, or sale of all or substantially all of its assets to a subsidiary or parent company or to any company in which any one party owns a majority of the stock.

ARTICLE IX. INTERNAL REVENUE CODE ELECTION

This agreement is not intended to create, and shall not be construed to create, a relationship of partnership or an association for profit between or among the parties hereto. Notwithstanding any provision herein that the rights and liabilities hereunder are several and not joint or collective, or that this agreement and operations hereunder shall not constitute a partnership, if, for federal income tax purposes, this agreement and the operations hereunder are regarded as a partnership, each party hereby affected elects to be excluded from the application of all of the provisions of Subchapter "K", Chapter 1, Subtitle "A", of the Internal Revenue Code of 1954, as permitted and authorized by Section 761 of the Code and the regulations promulgated thereunder. Operator is authorized and directed to execute on behalf of each party hereby affected such evidence of this election as may be required by the Secretary of the Treasury of the United States or the Federal Internal Revenue Service, including specifically, but not by way of limitation, all of the returns, statements, and the data required by Federal Regulations 1.761. Should there be any requirement that each party hereby affected give further evidence of this election, each such party shall execute such documents and furnish such other evidence as may be required by the Federal Internal Revenue Service or as may be necessary to evidence this election. No such party shall give any notices or take ally other action inconsistent with the election made hereby. If any present or future income tax laws of the state or states in which the Gontract Area is located or any future income tax laws of the United States contain provisions similar to those in Subchapter "K", Chapter 1, Subtitle "A", of the Internal Revenue Code of 1954, under which an election similar to that provided by Section 761 of the Core is permitted, each party hereby affected shall make such election as may be permitted or required by such laws. In making the foregoing election, each such party st

> the of day identifying mak is politibled ocept other authorized in waiting by the American Association of Pubulgum Landown

1 2 3

5

4

14 15 16

17

18

19

20

13

21 22 23

24

30 31 32

29

33 34 35

36

37

38

39

40 41 42

43

44

49

50

56 57

58

59

ARTICLE X. **CLAIMS AND LAWSUITS**

Operator may settle any single uninsured third party damage claim or suit arising from operations hereunder if the expenditure does not exceed Fifteen Thousand __) and if the payment is in complete settlement of such claim or suit. If the amount required for settlement exceeds the above amount, the parties hereto shall assume and take over the further handling of the claim or suit, unless such authority is delegated to Operator. All costs and expenses of handling, settling, or otherwise discharging such claim or suit shall be at the joint expense of the parties participating in the operation from which the claim or suit arises. If a claim is made against any party or if any party is sued on account of any matter arising from operations hereunder over which such individual has no control because of the rights given Operator by this agreement, such party shall immediately notify all other parties, and the claim or suit shall be treated as any other claim or suit involving operations hereunder.

ARTICLE XI. FORCE MAJEURE

If any party is rendered unable, wholly or in part, by force majeure to carry out its obligations under this agreement, other than the obligation to make money payments, that party shall give to all other parties prompt written notice of the force majeure with reasonably full particulars concerning it; thereupon, the obligations of the party giving the notice, so far as they are affected by the force majeure, shall be suspended during, but no longer than, the continuance of the force majeure. The affected party shall use all reasonable diligence to remove the force majeure situation as quickly as practicable.

The requirement that any force majeure shall be remedied with all reasonable dispatch shall not require the settlement of strikes, lockouts, or other labor difficulty by the party involved, contrary to its wishes; how all such difficulties shall be handled shall be entirely within the discretion of the party concerned.

The term "force majeure", as here employed, shall mean an act of God, strike, lockout, or other industrial disturbance, act of the public enemy, war, blockade, public riot, lightning, fire, storm, flood, explosion, governmental action, governmental delay, restraint or inaction, unavailability of equipment, and any other cause, whether of the kind specifically enumerated above or otherwise, which is not reasonably within the control of the party claiming suspension.

ARTICLE XII. NOTICES

All notices authorized or required between the parties and required by any of the provisions of this agreement, unless otherwise specifically provided, shall be given in writing by mail or telegram, postage or charges prepaid, or by telex or telecopier and addressed to the parties to whom the notice is given at the addresses listed on Exhibit "A". The originating notice given under any provision hereof shall be deemed given only when received by the party to whom such notice is directed, and the time for such party to give any notice in response thereto shall run from the date the originating notice is received. The second or any responsive notice shall be deemed given when deposited in the mail or with the telegraph company, with postage or charges prepaid, or sent by telex or telecopier. Each party shall have the right to change its address at any time, and from time to time, by giving written notice thereof to all other parties.

ARTICLE XIII. TERM OF AGREEMENT

This agreement shall remain in full force and effect as to the oil and gas leases and/or oil and gas interests subject hereto for the period of time selected below; provided, however, no party hereto shall ever be construed as having any right, title or interest in or to any lease or oil and gas interest contributed by any other party beyond the term of this agreement.

Option No. 1. So long as any of the oil and gas leases subject to this agreement remain or are continued in force as to any part of the Contract Area, whether by production, extension, renewal or otherwise.

Option No. 2: In the event the well described in Article VI.A., or any subsequent well drilled under any provision of this agreement, results in production of oil and/or gas in paying quantities, this agreement shall continue in force so long as any such well or wells produce, or are capable of production, and for an additional period of 180 days from cessation of all production; provided, however, if, prior to the expiration of such additional period, one or more of the parties hereto are engaged in drilling, reworking, deepening, plugging back, testing or attempting to complete a well or wells hereunder, this agreement shall continue in force until such operations have been completed and if production results therefrom, this agreement shall continue in force as provided herein. In the gyent the well described in Article VI.A., or any subsequent well drilled hereunder, results in a dry hole, and no other well is producing, of capable of producing oil and/or gas from the Contract Area, this agreement shall terminate unless drilling, deepening, plugging back of feworking operations are commenced within 120 days from the date of abandonment of said well.

It is agreed, however, that the termination of this agreement shall not relieve any party hereto from any liability 🖟 accrued or attached prior to the date of such termination.

> eget when authorized in whiling by th American Association of Petroleom Landmen

ARTICLE XIV. COMPLIANCE WITH LAWS AND REGULATIONS

A. Laws, Regulations and Orders:

This agreement shall be subject to the conservation laws of the state in which the Contract Area is located, to the valid rules, regulations, and orders of any duly constituted regulatory body of said state; and to all other applicable federal, state, and local laws, ordinances, rules, regulations, and orders.

B. Governing Law:

This agreement and all matters pertaining hereto, including, but not limited to, matters of performance, non-performance, breach, remedies, procedures, rights, duties and interpretation or construction, shall be governed and determined by the law of the state in which the Contract Area is located. If the Contract Area is in two or more states, the law of the state of shall govern.

C. Regulatory Agencies:

Nothing herein contained shall grant, or be construed to grant, Operator the right or authority to waive or release any rights, privileges, or obligations which Non-Operators may have under federal or state laws or under rules, regulations or orders promulgated under such laws in reference to oil, gas and mineral operations, including the location, operation, or production of wells, or tracts offsetting or adjacent to the Contract Area.

With respect to operations hereunder, Non-Operators agree to release Operator from any and all losses, damages, injuries, claims and causes of action arising out of, incident to or resulting directly or indirectly from Operator's interpretation or application of rules, rulings, regulations or orders of the Department of Energy or predecessor or successor agencies to the extent such interpretation or application was made in good faith. Each Non-Operator further agrees to reimburse Operator for any amounts applicable to such Non-Operator's share of production that Operator may be required to refund, rebate or pay as a result of such an incorrect interpretation or application, together with interest and penalties thereon owing by Operator as a result of such incorrect interpretation or application.

Non-Operators authorize Operator to prepare and submit such documents as may be required to be submitted to the purchaser of any crude oil sold hereunder or to any other person or entity pursuant to the requirements of the "Crude Oil Windfall Profit Tax Act of 1980", as same may be amended from time to time ("Act"), and any valid regulations or rules which may be issued by the Treasury Department from time to time pursuant to said Act. Each party hereto agrees to furnish any and all certifications or other information which is required to be furnished by said Act in a timely manner and in sufficient detail to permit compliance with said Act.

ARTICLE XV. OTHER PROVISIONS

Notwithstanding any provisions herein to the contrary, the parties hereto agree as follows:

A. Notwithstanding any other provisions herein, if during the term of this agreement, a well is required to be drilled, deepened, reworked, plugged back, sidetracked, or recompleted, or any other operation that may be required in order to (1) continue a lease or leases in force and effect, or (2) maintain a unitized area or any portion thereof in and to any oil and/or gas and other interest which may be owned by a third party or which, failing in such operation, may revert to a third party, or (3) comply with an order issued by a regulatory body having jurisdiction in the premises, failing in which certain rights would terminate, the following shall apply. The party desiring to drill, deepen, rework, plug back, sidetrack, recomplete, or to perform any other operation that may be required pursuant to this paragraph D, shall give the other parties written notice of the proposed operation specifying the work to be performed, the location, proposed depth, objective formation, and the estimated cost of the operation. The parties receiving such notice shall have fifteen (15) days after receipt of the notice within which to notify the party wishing to do the work whether they elect to participate in the proposed operation, and any party electing to participate must pay its share of the cost within the lifteen (15) day period after receipt of the notice, failing in which the parties interest who elected to participate but did not timely pay will be subject to the reassignment provision as set forth below. If a drilling rig is on location, notice of a proposal to rework, drill, deepen, plug back, sidetrack, recomplete, or any other operation pursuant to this paragraph D may be given by telephone and the response period shall be limited to forty-eight (48) hours inclusive of Saturdays, Sundays, and legal holidays. Failure of a party receiving such notice to reply or pay its share of the cost within the period above fixed shall make such parties interest subject to the reassignment provision provided for below. Any notice or response given by telephone shall be promptly confirmed in writing.

B. Operator shall comply where applicable with the following clauses contained in 41 CFR:

0U-1.4(a)	(Equal Employment Opportunity);
1-12.803-10	(Certification of Non-Segregated Facilities);
60-250	(Employment Opportunity for Veterans);
60-741	(Employment Opportunity for Handicapped Individuals);
1-1.710	(Subcontracting With Small Business Concerns);
1-1.805	(Subcontracting With Labor Surplus Area Concerns);
. 1.1.1310	(Subcontracting With Minority Business Enterprises);
1.1.2302-2	(Environmental Protection).

These clauses are incorporated herein by reference if and to the extent applicable to this contract by law, executive order, or regulation. Operator represents that he is in compliance with the reporting requirements of 41 CFR 60-1.7 and the Affirmative Action Program requirements of 41 CFR 60-1.40 and 60-2.

C. Non-Operators authorize Operator to receive, and direct all product purchasers to pay to Operator, all proceeds of production from or attributable to the Contract Area. As evidence of this authority all products purchasers may rely solely on a copy of this provision, authenticated by Operator, in lieu of the need for any additional consents or transfer orders from the Non-Operators. While Operator is receiving all proceeds of production, Operator obligates itself to make payments of all Working and Royalty Interests Revenues attributable to the Interests, covered hereby.

- D. Any party creating the necessity for separate measurement facilities shall alone bear all costs of such facilities. Any party using separate production measurement facilities shall keep accurate records of such production in accordance with applicable state and federal regulations, and upon Operator's request, under the terms of this agreement or any agreement executed in conjunction with this agreement, true and complete copies of said records shall be furnished to Operator. Said production records supplied to the Operator shall be treated as confidential information and shall be used by Operator only to the extent necessary to fulfill its duties as Operator.
- E. All costs and expenses incurred by Operator in securing attorneys, geologists, engineers, exhibits and related documentation, for the preparation and filing of material relative to the sale of oil and/or gas shall be borne by all parties in accordance with their respective interest as set forth on Exhibit "A" attached hereto and made a part hereof.
- F. All costs and expenses including fees and expenses of attorneys and consultants incurred by Operator which may arise due to other operators in the area applying for non-standard locations and/or other regulatory hearings shall be borne by all parties in accordance with their respective interests as set forth in Exhibit "A" attached hereto and made a part hereof.
- G. The parties hereto agree to execute a Notice of Joint Operating Agreement Lien in the form of Exhibit "F" to this agreement in order to permit perfection of the hereinabove described security interests by placing said NOTICE of record in the county in which the Contract Area is located and in accordance with the Uniform Commercial Code of the State in which the Contract Area is located.
- H. If a party to this agreement elects not to participate in a proposed operation or, if a non-consenting party fails to timely pay its share of the cost involved in such operation, and is determined to be a non-participating party, shall not have access to or be entitled to receive well information with regard to operations conducted on the Contract Area.
- I. No party shall propose the drilling of a subsequent well while a proposal for a well is being considered or a well is being drilled or completed.

ARTICLE XVI. MISCELLANEOUS

This agreement shall be binding upon and shall inure to the benefit of the parties hereto and to their respective heirs, devisees, legal representatives, successors and assigns.

This instrument may be executed in any number of counterparts, each of which shall be considered an original for all purposes.

IN WITNESS WHEREOF, this agreement shall be effective as of this 19th day of May, 1995.

OPERATOR

ATTEST OR WITNESS	NEARBURG PRODUCING COMPANY
	Joe E. Fitzgerald
	Type or Print Name
	Title Consulting Landman
	Date <u>May 19, 1995</u>
	Tax ID or SS No. 74-1666262
	NON-OPERATORS
ATTEST OR WITNESS	NEARBURG EXPLORATION COMPANY
	By: May (Clalo
	Robert G. Shelton Type or Print Name
	Title Attorney-in-Fact
	Date <u>May 19, 1995</u>
	Tax ID or SS No. 462-80-5563
ATTEST OR WITNESS	YATES PETROLEUM CORPORATION
	Ву:
	Type or Print Name
	Title
	Date
	Tax ID or SS No
ATTEST OR WITNESS	UNIT PETROLEUM COMPANY
	ву:
· · · · · · · · · · · · · · · · · · ·	Type or Print Name
	Title
	Date
	Tax ID or SS No.

ATTEST OR WITNESS	NAUTILUS VENTURES, II, a General Partnership of which Coquina Oil Corporation is General Partner
	Ву:
	Type or Print Name
	Title
	Date
	Tax ID or SS No.
ATTEST OR WITNESS	Ernie Bello
	Date
	Tax ID or SS No.
ATTEST OR WITNESS	Frances B. Bunn
	Date
	Tax ID or SS No.
ATTEST OR WITNESS	J. W. Gendron
	Date
	Tax ID or SS No
ATTEST OR WITNESS	David Goodnow
	Date
	Tax ID or SS No
ATTEST OR WITNESS	Joseph R. Hodge
	•
	Date
	Tax ID or SS No
ATTEST OR WITNESS	
	Sanford J. Hodge, III
	Date
	Tax ID or SS No.
ATTEST OR WITNESS	E. H. HOLDEN TESTAMENTARY TRUST
	Ву:
	Type or Print Name
	Title
·	Date
	Tax ID or SS No
ATTEST OR WITNESS	
	Isaac A. Kawasaki
	Date
	Tax ID or SS No.

ATTEST OR WITNESS	Betsy H. Keller
	Date
	Tax ID or SS No
	Tax 15 of 55 No.
ATTEST OR WITNESS	Charles Cline Moore
	Date
	Tax ID or SS No.
ATTEST OR WITNESS	ESTATE OF WILLIAM OLIVER
	Ву:
	Type or Print Name
	Title
	Date
	Tax ID or SS No
AMERICA OR NIMBER	
ATTEST OR WITNESS	Adolph P. Schuman
	Date
	Tax ID or SS No
ATTEST OR WITNESS	SPACE BUILDING CORPORATION
	Ву:
	Type or Print Name
	Title
	Date
	Tax ID or SS No
AMERICA OR HYMNEGO	
ATTEST OR WITNESS	Fredrick Van Uranken
	Date
	Tax ID or SS No
ATTEST OR WITNESS	YATES EMPLOYEES 87, LTD.
	Ву:
	Type or Print Name
	Title
	Date
	Tax ID or SS No

ACKNOWLEDGEMENTS

STATE OF TEXAS §	
COUNTY OF MIDLAND §	
The foregoing instrument was acknown 1995, by Joe E. Fitzgerald, Senior Landmore Corporation, on behalf of said corporation. KAYE H. GASSIE NOTARY PUBLIC State of Texas Comm. Exp. 11-06-97 STATE OF TEXAS	owledged before me on the 19th day of May, an of NEARBURG PRODUCING COMPANY, a Texas tion. Notary Public, State of Texas
COUNTY OF MIDLAND \$	
This instrument was acknowledged by ROBERT G. SHELTON, as Attorney-in-F sole proprietorship, on behalf of said	before me on the 19th day of May, 1995, act for NEARBURG EXPLORATION COMPANY, a sole proprietorship. Notary Public, State of Texas
KAYE H. GASSIE	
NOTARY PUBLIC State of Texas Comm. Exp. 11-06-97	
STATE OF NEW MEXICO §	
S COUNTY OF CHAVES S	
-	nowledged before me on the day of
The foregoing instrument was ack	nowledged before me on the day of of or behalf of
The foregoing instrument was ack	
The foregoing instrument was acking the foregoing the foregoing instrument was acking the foregoing th	as of
The foregoing instrument was acking the foregoing the foregoing instrument was acking the foregoing th	as of
The foregoing instrument was acknown and the second statement was acknown and the second seco	as of corporation, on behalf of
The foregoing instrument was acknown and the foregoing instrument was acknown as acknown and the foregoing instrument was acknown and the foregoing instrument w	as of corporation, on behalf of
The foregoing instrument was acking the foregoing instrument was acking the second sec	as of corporation, on behalf of Notary Public, State of New Mexico
The foregoing instrument was acknown, 1995, by YATES PETROLEUM CORPORATION, a said corporation. STATE OF OKLAHOMA S COUNTY OF TULSA S The foregoing instrument was acknown as	as of corporation, on behalf of
The foregoing instrument was acknown and the foregoing instrument was acknown	as of corporation, on behalf of Notary Public, State of New Mexico
The foregoing instrument was acknown and the foregoing instrument was acknown	as of corporation, on behalf of Notary Public, State of New Mexico
The foregoing instrument was acknown and the foregoing instrument was acknown	nowledged before me on the day of of corporation, on behalf of of of corporation, on behalf of said
The foregoing instrument was acknown and service of the composition and service and servic	nowledged before me on the day of of corporation, on behalf of of of corporation, on behalf of said
The foregoing instrument was acknown and service of the service of	nowledged before me on the day of of corporation, on behalf of of of corporation, on behalf of said
The foregoing instrument was acknown and corporation. STATE OF OKLAHOMA S S S S S S S S S COUNTY OF MIDLAND S S S S The foregoing instrument was acknown and corporation.	nowledged before me on the day of of corporation, on behalf of of of corporation, on behalf of said

Notary Public, State of Texas

COUNTY OF	\$ \$ \$
The foregoing day of	instrument was acknowledged before me on this the
	Notary Public, State of Hawaii
STATE OF HAWAII COUNTY OF The foregoing	S S S instrument was acknowledged before me on this the, 1995, by Frances B. Bunn.
day or	Notary Public, State of Hawaii
STATE OF CALIFORNIA COUNTY OF The foregoing day of	\$ \$ \$ \$ instrument was acknowledged before me on this the
	Notary Public, State of California
STATE OF CONNECTIONS COUNTY OF The foregoing day of	S S S instrument was acknowledged before me on this the , 1995, by David Goodnow.
	Notary Public, State of Connecticut
STATE OF TEXAS COUNTY OF MIDLAND The foregoing day of	\$ \$ \$ instrument was acknowledged before me on this the, 1995, by Joseph R. Hodge.
	,,
STATE OF TEXAS COUNTY OF MIDLAND The foregoing day of	§ § s s instrument was acknowledged before me on this the, 1995, by Sanford J. Hodge.
•	Notary Public. State of Texas

STATE OF CALIFORNIA COUNTY OF	\$ \$ \$
The foregoing day of GOLDEN TESTAMENTARY	instrument was acknowledged before me on this the , 1995, by, as Trustee of the E. G. TRUST, on behalf of such Trust.
	Notary Public, State of California
STATE OF HAWAII	\$ \$ \$
The foregoing day of	instrument was acknowledged before me on this the, 1995, by Isaac A. Kawasaki.
	Notary Public, State of Hawaii
STATE OF CALIFORNIA	\$ \$ \$
The foregoing day of	instrument was acknowledged before me on this the, 1995, by Betsy H. Keller.
	Notary Public, State of California
STATE OF CALIFORNIA COUNTY OF	\$
The foregoing day of	instrument was acknowledged before me on this the, 1995, by Charles Cline Moore.
	Notary Public, State of California
STATE OF TEXAS COUNTY OF DALLAS	\$ \$ \$
The foregoing day of the Estate of Willi	instrument was acknowledged before me on this the, 1995, by, as

COUNTY OF	\$ \$ \$			
The foregoing ins	trument was 1995, by Ado	acknowledged bei lph P. Schuman.	fore me on this	the
•		Notary Public,	State of Calin	fornia
STATE OF MASSACHUSETTS	\$ \$			
COUNTY OF	Š			
The foregoing ins	trument was	acknowledged bei	fore me on the	day of
, 19 SPACE BUILDING CORPORAT Baid corporation.	10N, a		as corporation	on behalf of
		Notary Public,	State of Massa	achusetts
STATE OF NEW YORK COUNTY OF NEW YORK	\$ \$ \$			
The foregoing ins	trument was	acknowledged bei drick Van Uranke	fore me on this	s the
		Notary Public,	State of New Y	ork
STATE OF NEW MEXICO	\$ \$			
COUNTY OF	Š			
The foregoing ins day of YATES EMPLOYEES 87,	1995, by	acknowledged bei	_, as	of

Notary Public, State of New Mexico

EXHIBIT "A"

ATTACHED TO AND MADE A PART OF THAT CERTAIN OPERATING AGREEMENT DATED THE 19TH DAY OF MAY, 1995, BY AND BETWEEN NEARBURG PRODUCING COMPANY, AS OPERATOR, AND NEARBURG EXPLORATION COMPANY, ET AL, AS NON-OPERATORS

I. Identification of Lands Subject to this Agreement:

The Southeast Quarter (SE/4) of Section 16, T-19-S, R-25-E, Eddy County, New Mexico

II. Restrictions as to Depths or Formations:

This Agreement is limited to an interval between the surface of the earth and the base of the Cisco/Canyon formation.

III. Percentages of Parties to this Agreement:

Nearburg Exploration Company	37.500000%
Yates Petroleum Corporation	37.500000%
Unit Petroleum Company	23.953727%
Nautilus Ventures, II, a General	.490196%
Partnership of which Coquina Oil	
Corporation is General Partner,	
Ernie Bello	.033034%
Frances B. Bunn	.033034%
J. W. Gendron	.049551%
David Goodnow	.033034%
Joseph R. Hodge	.005506%
Sanford J. Hodge, III	.005506%
E. H. Holden Testamentary Trust	.016517%
Isaac A. Kawasaki	.033034%
Betsy H. Keller	.016517%
Charles Cline Moore	.082586%
Estate of William Oliver	.066069%
Adolph P. Schuman	.033034%
Space Building Corporation	.082586%
Fredrick Van Uranken	.033034%
Yates Employees 87, Ltd.	.033034%

100.000000%

IV. Oil and Gas Lease Subject to this Agreement:

State of New Mexico E-10167-3 June 19, 1956 Lease:

Date:

Lessor: State of New Mexico

L. C. Harris Lessee:

INSOFAR AND ONLY INSOFAR as said lease covers the Desc:

SE/4 of Section 16, T-19-S, R-25-E, Eddy County, New Mexico, limited to all depths below the San Andres

formation

V. Addresses of Parties to this Agreement:

Nearburg Producing Company 5447 Glen Lakes Drive Dallas, TX 75382-3085

Nearburg Exploration Company 5447 Glen Lakes Drive Dallas, Texas 75382-3085

Yates Petroleum Corporation 105 South Fourth Street Artesia, New Mexico 88210

Unit Petroleum Company P. O. Box 702500 Tulsa, Oklahoma 74170

Nautilus Ventures, II, a General Partnership of which Coquina Oil Corporation is General Partner, P. O. Drawer 2960 Midland, Texas 79701

Ernie Bello 3325 Ala Akulikul Honolulu, Hawaii 96818

Addresses of Parties to this Agreement: continued

Mrs. Frances B. Bunn 2493 Makiki Heights Honolulu, Hawaii 96822

J. W. Gendron 2989 Eucalyptus Hill Santa Barbara, CA 93108

David Goodnow 230 Ridgefield Road Wilton, Connecticut 06897

Joseph R. Hodge c/o V. H. Zoller First City Center, Suite 910 Midland, Texas 79701

Sanford J. Hodge, III c/o V. H. Zoller First City Center, Suite 910 Midland, Texas 79701

E. H. Holden Testamentary Trust 2524 Union Street San Francisco, California 94123

Dr. Isaac A. Kawasaki 1232 S. King Street Honolulu, Hawaii 96814

Betsy H. Keller 2524 Union Street San Francisco, California 94123

Charles Cline Moore 138 Harvard Avenue Mill Valley, California 94941

Estate of William Oliver c/o Pat Fisher P. O. Box 241 Dallas, Texas 75221

Adolph P. Schuman 2701 16th Street San Francisco, California 94104

Space Building Corporation 250 Cape Highway Route 44 East Taunton, Massachusetts 02718

Fredrick Van Uranken 665 5th Avenue, 10th Floor New York, New York 10022

Yates Employees 87, Ltd. 105 South Fourth Street Artesia, New Mexico 88210

TEXAS	å	NE	w	MEX	ico	
PAULI	m	POC	QQ.	DEV	10	15 72

OIL, GAS AND MINERAL LEASE

ereinafter called "Lessor", v	shether one or more and			
	nd in consideration of the sum of	•		, hereinalier called "
Dollars (\$	—), receipt of which is hereby a ease and let exclusively unto Less s of exploring by geological, geophys her bydrocarbons, and all other m uding primary, secondary, tertiary, tal rights thereto, and to establish a lines, electric power and telephone li d above, and the products therefro	cknowledged and of the royalties	herein provided and the agrees of the land hereinster describe f drilling, producing and op- ilar or dissimilar, that may be thock of recovery and all oth subsurface disposal of salt water is structures thereon, to produce	ments of Lessee berein c d, together with any revi- rating wells or mines produced from any wall er methods, whether nor c, and to construct, man e, store, transport, treat
usted in the County of	a shore, and the products inference		ss and egress to and from said h	nd. The land hereby leas
		EXHIBIT "B"		
	Attached to and m	ade a part of that	certain	
		ent dated May 19, 1		
		ourg Producing Comp rburg Exploration	•	
	et al, as Non-Ope	9	oompony,	
This lease covers all of the	land described above, including any	interests therein that any signator	y hereto has the right or pow	ver to lease, and in ad-
djacent, contiguous, or a par inced or unfenced, and wheth arveys. The bonus money pa- ained therein, but the land i	t of the tract or tracts described also her such lands are inside or outside id for this lesse is in gross, and not necluded within this lesse is estimate	of the metes and bounds description to by the acre, and shall be effective	set form, all lands how or herea be owned or claimed by deed, a set forth above, or are in the to cover all such land irrespec	lior owned or claimed by limitation, or otherwise, named survey, or other si tive of the number of ac
	omises" D the leased premises for a term of hydrocarbons, or other minerals of the second of the se			
In consideration of the nee	mises it is hereby agreed as follows	•		3/1665
met udaid ukatocutoom bu	e shall deliver to Lessor, at the we oduced and saved from the leased p a of like grade and gravity prevails	remises, of Lessee, at its option, in-	ly buy or sell such X 4816 toyalty	and pay Lessor the mark
at in either case shall bear to 2. Royally On Gas. Less I <u>l the premises</u> NIM of the	ta proportion of any expenses for to see shall pay to Lessor as royalty or net proceeds at the well received for	ansporting and treating oil to make a gas, including casinghoad gas or com the sale thereof, provided that	e it marketable as crude, other gaseous substances produce on gas used off the premises or	d from said land and sol by Lessee in the manufa
asoline or other products the ract, the price received by L. J. Royalty On Other Sub-	a of like grade and gravity prevail, its proportion of any expenses for it es shall pay to Lessor as royalty or net proceeds at the well received freefrom, the royalty shall be the messee for such gas shall be conclusived. Lessor oduce, save and market from the le	arket value at the well of Prison of value at the well of Proceed as royalty on any substances on	the gas so used; as to all gas solls at the well or the market valuered by this lease other than oil	d by lesser under a writte at the well for the gas
which Lesses may elect to processing costs.	oduce, save and market from the le	ased premises, 13th of the procee	ds received by Lessee from the	sale thereof after deduct
the leased premises or on lan- elore or after production the	If at any time, or from time to t ds with which the leased premises ar erefrom, such well shall be conside manner as though gas therefrom we	ame, enner before or after the expi e pooled or unitized and which is red under all provisions of this le	capable of producing in paying capable of producing in paying see as a well producing gas in	is lease, there is any gas quantities, but which is paying quantities and the
he sum of	manner as though gas therefrom we actually shut in, unless this lease is his lease courses to be maintained in	being maintained in force and ef	(\$) perfect by some other provision here	regrees to pay Lessor, as reanism for the period or reof, in which event. mid
	his lease couses to be maintained in sor in the depository bank named i y (90) days from the date this lease therato, except temporary sales, or			
ate of the period for which a r on lands with which the k	uch prior payment was made. No ac sased premises are pooled or unitized	iditional payments shall be required I. The term "gas well" shall inclu	if there is more than one shut-i de wells capable of producing	D gas Well on the lessed :
ascous substance, and wells :	classified as gas wells by any govern ations for drilling or mining on the	imental authority having jurisdictio	D.	-
	year from the data of this lease, a		erminate as to both parties unles	s on or before one (1) ye
ollars (\$), which shall cover the privilege e (1) year period. In like manner an	of deferring commencement of suc ad upon like payments or tenders an	nually, the commencement of su-	ch operations may be defe
uccessive periods of the same	number of months, during the prime	ry term. Payments or tenders may	be made to the Lessor or	to the Lesson's credit
d by another bank, or for an essor shall have delivered to	y reason fail or refuse to accept ren- Lessee a recordable instrument make	tal, the rental paying date for any paint provision for another method of	your shall be extended until the e I payment or tender and any d	xpiration of thirty (30) de epository charge shall be
han one, on or before the ren ermination of this lease.	nent or tender of rental may be mad tal paying data. Mailing of rental or If Lesson should drill and shandor	or before the rental paying date	shall be deemed a timely tende	r thereof and shall preci
ne production thereof should obled or unitized, or drilling cilling operations on the less	cease from any cause, and, in either or reworking operations are not being each premises within sixty (60) days	r event, there are no other producing conducted thereon, this lease show thereafter or, if it be within the n	g wells on the leased premises all not terminate if Lesses con rimary term. Lesses commences	or on lands with which t nmences reworking or at or resumes the navosent o
I rentals or commences operal such shandonment or cesse	stions for drilling or reworking on a stion of production. If such abundon	r before the rental paying date next ment or constion of production occ keep the lease in force during the r	i ensuing after the expiration of ura at any time during the last f empiriter of the primary term. If	itteen (15) months of the
erm, oil, gas or other miner	als are not being produced from the drilling or reworking of any well.	leased premises or from lands will this lease shall remain in force so	h which the leased premises are long as such drilling or rework	pooled of unitized, but ing operations are prosec
eworking operations on any more than sixty (60) consecuted. The state of the state	well or additional drilling operations tive days, and if any such operation ceby granted the right, at any time	s result in production then as long and from time to time, whether be	thereafter as such production of the state o	ed therewith, with his centinues. I this lesse for the produ
il, gas or condensate, or an	y or either of them, as to the land	covered hereby, or any zone or p	cortion thereof, or as to any man	meral or royalty interest
10%) thereof for oil, and un overnmental authority havin a created or enlarged to con-	the above described land, or lands as oyalty interest therein. Such pooling its not exceeding six hundred forty (g jurisdiction prescribe or pennit thorn in size to the drilling or spacin. or from one well. Lessee may pooled to the content of the	040) acres each plus an acreage tole e creation of any drilling, spacing of g units so prescribed or permitted of	erance of ten percent (10%) there or proration units larger than the or to the proration units as ma-	sor for gas, provided that se apecified above, such w y be suthorized for obtain
ounties, in which the premise scaled and the development as but in one well, shall be seen	es are located, identifying and described operation on such land, including sidered and construed and shall have	the commencement, drilling, complete the same effect, except for the nav	tion and operation of a well the	ing zone of portion of the reon, or the existence ther development and operation
xistence of a shut-in gas well ate shall be allocated to the l he movalty unwided for hereit	on the leased premises, regardless of leased premises in the proportion than a shall be calculated up the portion.	t the acreage of the leased premises of the production so allocated. The	included within the units bears to rovalty so payable on allocated	the total acreage in the upproduction shall be in ils
ther royalty that would accor	ue to Lessor from the production of	oil, gas or condensate from any zon	sions and in the smount set for	th in this lease. In the st
by tiling for record, in the co- a. Use Of Oil, Gas And	s oil, gas or condensate in paying quanty, or counties where the land is a Water For Operations. Lesses is things hermoder, and the royalty on	ituated, a written declaration of suchall have the free use of oil, gas coll and gas shall be computed at	b termination. and water from the leased present deducting the amount as the	niess, except water from
9. Removal Of Equipment, a the leased premises by La	unity, or counties where the land is a water For Operations. Leases a stitute and the royalty or Leases shall have the right, at seco, including the right to withdraw of Ownership. The rights of admiristrators successors and assis	any time during or after the exp w and remove all casing.	diration of this lesse, to remove	all property and fixture
and to the beins, executors, ball operate to enlarge the o	of Oundrains. The rights of administrators, successors, and assistabilitations or diminish the rights of the for any purpose and shall not it moveledge thereof) until sixty (60) of the following the	ns, but no change or division in or	wherehip of the land, rentals or he ownership of the land, rentals	or royalties, however according to the state of the state
a, susti de didatur abou l'e	men for any purpose and that not be	lays after such person acquiring an)	interest has furnished Lesses w	ith the instrument or inst
	natituting his chain of title from the tale payable hereunder shall be appoone Leases shall not affect the rights			

EXHIBIT

" C "

Attached to and made a part of that certain Operating Agreement dated May 19, 1995, by and between Nearburg Producing Company, as Operator, and Nearburg Exploration Company et al, that certain Operating Agreement dated May 19, 1995, by and as Non-Operators.

ACCOUNTING PROCEDURE JOINT OPERATIONS

1. GENERAL PROVISIONS

Definitions

"Joint Property" shall mean the real and personal property subject to the agreement to which this Accounting Procedure is attached.

"Joint Operations" shall mean all operations necessary or proper for the development, operation, protection and maintenance of the Joint Property.

"Joint Account" shall mean the account showing the charges paid and credits received in the conduct of the Joint Operations and which are to be shared by the Parties.

"Operator" shall mean the party designated to conduct the Joint Operations.

"Non-Operators" shall mean the Parties to this agreement other than the Operator.

"Parties" shall mean Operator and Non-Operators.

"First Level Supervisors" shall mean those employees whose primary function in Joint Operations is the direct supervision of other employees and/or contract labor directly employed on the Joint Property in a field operating capacity.

"Technical Employees" shall mean those employees having special and specific engineering, geological or other professional skills, and whose primary function in Joint Operations is the handling of specific operating conditions and problems for the benefit of the Joint Property.

"Personal Expenses" shall mean travel and other reasonable reimbursable expenses of Operator's employees.

"Material" shall mean personal property, equipment or supplies acquired or held for use on the Joint Property.
"Controllable Material" shall mean Material which at the time is so classified in the Material Classification Manual as most recently recommended by the Council of Petroleum Accountants Societies.

2. Statement and Billings

Operator shall bill Non-Operators on or before the last day of each month for their proportionate share of the Joint Account for the preceding month. Such bills will be accompanied by statements which identify the authority for expenditure, lease or facility, and all charges and credits summarized by appropriate classifications of investment and expense except that items of Controllable Material and unusual charges and credits shall be separately identified and fully described in detail.

Advances and Payments by Non-Operators 3.

- Unless otherwise provided for in the agreement, the Operator may require the Non-Operators to advance their share of estimated cash outlay for the succeeding month's operation within fifteen (15) days after receipt of the billing or by the first day of the month for which the advance is required, whichever is later. Operator shall adjust each monthly billing to reflect advances received from the Non-Operators.
- Each Non-Operator shall pay its proportion of all bills within fifteen (15) days after receipt. If payment is not made within such time, the unpaid balance shall bear interest monthly at the prime rate in effect at Texas Commerce Bank of Dallas, Texas on the first day of the month in which delinquency occurs plus 15 or the maximum contract rate permitted by the applicable usury laws in the state in which the Joint Property is located, whichever is the lesser, plus attorney's fees, court costs, and other costs in connection with the collection of unpaid amounts.

Adjustments

Payment of any such bills shall not prejudice the right of any Non-Operator to protest or question the correctness thereof; provided, however, all bills and statements rendered to Non-Operators by Operator during any calendar year shall conclusively be presumed to be true and correct after twenty-four (24) months following the end of any such calendar year, unless within the said twenty-four (24) month period a Non-Operator takes written exception thereto and makes claim on Operator for adjustment. No adjustment favorable to Operator shall be made unless it is made within the same prescribed period. The provisions of this paragraph shall not prevent adjustments resulting from a physical inventory of Controllable Material as provided for in Section V.

COPYRIGHT® 1985 by the Council of Petroleum Accountants Societies.



5. Audits

- A. A Non-Operator, upon notice in writing to Operator and all other Non-Operators, shall have the right to audit Operator's accounts and records relating to the Joint Account for any calendar year within the twenty-four (24) month period following the end of such calendar year; provided, however, the making of an audit shall not extend the time for the taking of written exception to and the adjustments of accounts as provided for in Paragraph 4 of this Section I. Where there are two or more Non-Operators, the Non-Operators shall make every reasonable effort to conduct a joint audit in a manner which will result in a minimum of inconvenience to the Operator. Operator shall bear no portion of the Non-Operators' audit cost incurred under this paragraph unless agreed to by the Operator. The audits shall not be conducted more than once each year without prior approval of Operator, except upon the resignation or removal of the Operator, and shall be made at the expense of those Non-Operators approving such audit.
- B. The Operator shall reply in writing to an audit report within 180 days after receipt of such report.

6. Approval By Non-Operators

Where an approval or other agreement of the Parties or Non-Operators is expressly required under other sections of this Accounting Procedure and if the agreement to which this Accounting Procedure is attached contains no contrary provisions in regard thereto, Operator shall notify all Non-Operators of the Operator's proposal, and the agreement or approval of a majority in interest of the Non-Operators shall be controlling on all Non-Operators.

II. DIRECT CHARGES

Operator shall charge the Joint Account with the following items:

1. Ecological and Environmental

Costs incurred for the benefit of the Joint Property as a result of governmental or regulatory requirements to satisfy environmental considerations applicable to the Joint Operations. Such costs may include surveys of an ecological or archaeological nature and pollution control procedures as required by applicable laws and regulations.

2. Rentals and Royalties

Lease rentals and royalties paid by Operator for the Joint Operations.

3. Labor

- A. (1) Salaries and wages of Operator's field employees directly employed on the Joint Property in the conduct of Joint Operations.
 - (2) Salaries of First Level Supervisors in the field.
 - (3) Salaries and wages of Technical Employees directly employed on the Joint Property if such charges are excluded from the overhead rates.
- (4) Salaries and wages of Technical Employees either temporarily or permanently assigned to and directly employed in the operation of the Joint Property if such charges are excluded from the overhead rates, which shall include the salaries and wages of professional employees associated with the sale B. Operator's cost of holiday, vacation, sickness and disability benefits and other custoffary allowances pand to employees
- B. Operator's cost of Norday, vacation, sickness and disability benefits and other custollary allowances patieto employees whose salaries and wages are chargeable to the Joint Account under Paragraph 3A of this Section II. Such costs under this Paragraph 3B may be charged on a "when and as paid basis" or by "percentage assessment" on the amount of salaries and wages chargeable to the Joint Account under Paragraph 3A of this Section II. If percentage assessment is used, the rate shall be based on the Operator's cost experience.
- C. Expenditures or contributions made pursuant to assessments imposed by governmental authority which are applicable to Operator's costs chargeable to the Joint Account under Paragraphs 3A and 3B of this Section II.
- D. Personal Expenses of those employees whose salaries and wages are chargeable to the Joint Account under Paragraph 3A of this Section II.

4. Employee Benefits

Operator's current costs of established plans for employees' group life insurance, hospitalization, pension, retirement, stock purchase, thrift, bonus, and other benefit plans of a like nature, applicable to Operator's labor cost chargeable to the Joint Account under Paragraphs 3A and 3B of this Section II shall be Operator's actual cost not to exceed the percent most recently recommended by the Council of Petroleum Accountants Societies.

5. Material

Material purchased or furnished by Operator for use on the Joint Property as provided under Section IV. Only such Material shall be purchased for or transferred to the Joint Property as may be required for immediate use and is reasonably practical and consistent with efficient and economical operations. The accumulation of surplus stocks shall be avoided.

6. Transportation

Transportation of employees and Material necessary for the Joint Operations but subject to the following limitations:

A. If Material is moved to the Joint Property from the Operator's warehouse or other properties, no charge shall be made to the Joint Account for a distance greater than the distance from the nearest reliable supply store where like material is normally available or railway receiving point nearest the Joint Property unless agreed to by the Parties.



- B. If surplus Material is moved to Operator's warehouse or other storage point, no charge shall be made to the Joint Account for a distance greater than the distance to the nearest reliable supply store where like material is normally available, or railway receiving point nearest the Joint Property unless agreed to by the Parties. No charge shall be made to the Joint Account for moving Material to other properties belonging to Operator, unless agreed to by the Parties.
- C. In the application of subparagraphs A and B above, the option to equalize or charge actual trucking cost is available when the actual charge is \$400 or less excluding accessorial charges. The \$400 will be adjusted to the amount most recently recommended by the Council of Petroleum Accountants Societies.

7. Services

The cost of contract services, equipment and utilities provided by outside sources, except services excluded by Paragraph 10 of Section II and Paragraph i, ii, and iii, of Section III. The cost of professional consultant services and contract services of technical personnel directly engaged on the Joint Property if such charges are excluded from the overhead rates. The cost of professional consultant services or contract services of technical personnel not directly engaged on the Joint Property shall not be charged to the Joint Account unless previously agreed to by the Parties.

8. Equipment and Facilities Furnished By Operator

- A. Operator shall charge the Joint Account for use of Operator owned equipment and facilities at rates commensurate with costs of ownership and operation. Such rates shall include costs of maintenance, repairs, other operating expense, insurance, taxes, depreciation, and interest on gross investment less accumulated depreciation not to exceed see below percent (=======) per annum. Such rates shall not exceed average commercial rates currently prevailing in the immediate area of the Joint Property.
- B. In lieu of charges in paragraph 8A above, Operator may elect to use average commercial rates prevailing in the immediate area of the Joint Property less 20%. For automotive equipment, Operator may elect to use rates published by the Petroleum Motor Transport Association.

9. Damages and Losses to Joint Property

All costs or expenses necessary for the repair or replacement of Joint Property made necessary because of damages or losses incurred by fire, flood, storm, theft, accident, or other cause, except those resulting from Operator's gross negligence or willful misconduct. Operator shall furnish Non-Operator written notice of damages or losses incurred as soon as practicable after a report thereof has been received by Operator.

10. Legal Expense

Expense of handling, investigating and settling litigation or claims, discharging of liens, payment of judgements and amounts paid for settlement of claims incurred in or resulting from operations under the agreement or necessary to protect or recover the Joint Property, except that no charge for services of Operator's legal staff or fees or expense of outside attorneys shall be made unless proviously agreed to by the Parties. All other legal expense is considered to be covered by the overhead provisions of Section III unless otherwise agreed to by the Parties; except as provided in Section I, Paragraph

11. Taxes

All taxes of every kind and nature assessed or levied upon or in connection with the Joint Property, the operation thereof, or the production therefrom, and which taxes have been paid by the Operator for the benefit of the Parties. If the ad valorem taxes are based in whole or in part upon separate valuations of each party's working interest, then notwithstanding anything to the contrary herein, charges to the Joint Account shall be made and paid by the Parties hereto in accordance with the tax value generated by each party's working interest.

12. Insurance

Net premiums paid for insurance required to be carried for the Joint Operations for the protection of the Parties. In the event Joint Operations are conducted in a state in which Operator may act as self-insurer for Worker's Compensation and/or Employers Liability under the respective state's laws, Operator may, at its election, include the risk under its self-insurance program and in that event, Operator shall include a charge at Operator's cost not to exceed manual rates.

13. Abandonment and Reclamation

Costs incurred for abandonment of the Joint Property, including costs required by governmental or other regulatory authority.

14. Communications

Cost of acquiring, leasing, installing, operating, repairing and maintaining communication systems, including radio and microwave facilities directly serving the Joint Property. In the event communication facilities/systems serving the Joint Property are Operator owned, charges to the Joint Account shall be made as provided in Paragraph 8 of this Section II.

15. Other Expenditures

Any other expenditure not covered or dealt with in the foregoing provisions of this Section II, or in Section III and which is of direct benefit to the Joint Property and is incurred by the Operator in the necessary and proper conduct of the Joint Operations.

*prime rate of interest in effect at Texas Commerce Bank of Dallas, Texas, on the first day of the month in which usage occurs plus two percent (2%).



HI. OVERHEAD

1. Overhead - Drilling and Producing Operations

- i. As compensation for administrative, supervision, office services and warehousing costs, Operator shall charge drilling and producing operations on either:
 - (x) Fixed Rate Basis, Paragraph 1A, or() Percentage Basis, Paragraph 1B

Unless otherwise agreed to by the Parties, such charge shall be in lieu of costs and expenses of all offices and salaries or wages plus applicable burdens and expenses of all personnel, except those directly chargeable under Paragraph 3A, Section II. The cost and expense of services from outside sources in connection with matters of taxation, traffic, accounting or matters before or involving governmental agencies shall be considered as included in the overhead rates provided for in the above selected Paragraph of this Section III unless such cost and expense are agreed to by the Parties as a direct charge to the Joint Account.

- ii. The salaries, wages and Personal Expenses of Technical Employees and/or the cost of professional consultant services and contract services of technical personnel directly employed on the Joint Property:
 - () shall be covered by the overhead rates, or (x) shall not be covered by the overhead rates.
- iii. The salaries, wages and Personal Expenses of Technical Employees and/or costs of professional consultant services and contract services of technical personnel either temporarily or permanently assigned to and directly employed in the operation of the Joint Property; including the costs and expenses of professional employees associated with and employed for the sale of gas and/or casinghead gas from any well () shall be covered by the overhead rates, or located on the Contract Area.

 (x) shall not be covered by the overhead rates.

A. Overhead - Fixed Rate Basis

(1) Operator shall charge the Joint Account at the following rates per well per month:

Drilling Well Rate \$ 5,440 (Prorated for less than a full month)

Producing Well Rate \$ 540

- (2) Application of Overhead Fixed Rate Basis shall be as follows:
 - (a) Drilling Well Rate
 - (1) Charges for drilling wells shall begin on the date the well is spudded and terminate on the date the drilling rig, completion rig, or other units used in completion of the well is released, whichever is later, except that no charge shall be made during suspension of drilling or completion operations for fifteen (15) or more consecutive calendar days.
 - (2) Charges for wells undergoing any type of workover or recompletion for a period of five (5) consecutive work days or more shall be made at the drilling well rate. Such charges shall be applied for the period from date workover operations, with rig or other units used in workover, commence through date of rig or other unit release, except that no charge shall be made during suspension of operations for fifteen (15) or more consecutive calendar days.

(b) Producing Well Rates

- (1) An active well either produced or injected into for any portion of the month shall be considered as a one-well charge for the entire month.
- (2) Each active completion in a multi-completed well in which production is not commingled down hole shall be considered as a one-well charge providing each completion is considered a separate well by the governing regulatory authority.
- (3) An inactive gas well shut in because of overproduction or failure of purchaser to take the production shall be considered as a one-well charge providing the gas well is directly connected to a permanent sales outlet.
- (4) A one-well charge shall be made for the month in which plugging and abandonment operations are completed on any well. This one-well charge shall be made whether or not the well has produced except when drilling well rate applies.
- (5) All other inactive wells (including but not limited to inactive wells covered by unit allowable, lease allowable, transferred allowable, etc.) shall not qualify for an overhead charge.
- (3) The well rates shall be adjusted as of the first day of April each year following the effective date of the agreement to which this Accounting Procedure is attached. The adjustment shall be computed by multiplying the rate currently in use by the percentage increase or decrease in the average weekly earnings of Crude Petroleum and Gas Production Workers for the last calendar year compared to the calendar year preceding as shown by the index of average weekly earnings of Crude Petroleum and Gas Production Workers as published by the United States Department of Labor, Bureau of Labor Statistics, or the equivalent Canadian index as published by Statistics Canada, as applicable. The adjusted rates shall be the rates currently in use, plus or minus the computed adjustment.

B. Overhead - Percentage Basis

(1) Operator shall charge the Joint Account at the following rates:



			JUľ
	(a)	Development	
			%) of the cost of development of the Joint Property exclusive of costs provided
		under Paragraph 10 of Section	n II and all salvage credits.
	(b)	Operating	
		Paragraphs 2 and 10 of Section	%) of the cost of operating the Joint Property exclusive of costs provided under n II, all salvage credits, the value of injected substances purchased for secondary sessments which are levied, assessed and paid upon the mineral interest in and
(2)	Apı	plication of Overhead - Percen	tage Basis shall be as follows:
	sha wel erty who exp	Ill include all costs in connectio lls involving the use of drilling y; also, preliminary expenditure en the well is not completed as pansion of fixed assets and any	arges on a percentage basis under Paragraph 1B of this Section III, development in with drilling, redrilling, deepening, or any remedial operations on any or all grig and crew capable of drilling to the producing interval on the Joint Propes necessary in preparation for drilling and expenditures incurred in abandoning a producer, and original cost of construction or installation of fixed assets, the other project clearly discernible as a fixed asset, except Major Construction as action III. All other costs shall be considered as operating.
Overhe	ad ·	- Major Construction	
fixed as Joint P	sets rope	s, and any other project clearly erty, Operator shall either neg	ts incurred in the construction and installation of fixed assets, the expansion of discernible as a fixed asset required for the development and operation of the optiate a rate prior to the beginning of construction, or shall charge the Joint ing rates for any Major Construction project in excess of \$:
Α	7.5	% of first \$100,000 or total	cost if less, plus

Total cost shall mean the gross cost of any one project. For the purpose of this paragraph, the component parts of a single project shall not be treated separately and the cost of drilling and workover wells and artificial lift equipment shall be excluded.

3. Catastrophe Overhead

2.

To compensate Operator for overhead costs incurred in the event of expenditures resulting from a single occurrence due to oil spill, blowout, explosion, fire, storm, hurricane, or other catastrophes as agreed to by the Parties, which are necessary to restore the Joint Property to the equivalent condition that existed prior to the event causing the expenditures, Operator shall either negotiate a rate prior to charging the Joint Account or shall charge the Joint Account for overhead based on the following rates:

7.5 % of total costs through \$100,000; plus 5.0 % of total costs in excess of \$100,000 but less than \$1,000,000; plus 2.5 % of total costs in excess of \$1,000,000.

5.0 % of costs in excess of \$100,000 but less than \$1,000,000, plus

C. 2.5 % of costs in excess of \$1,000,000.

Expenditures subject to the overheads above will not be reduced by insurance recoveries, and no other overhead provisions of this Section III shall apply.

Amendment of Rates

The overhead rates provided for in this Section III may be amended from time to time only by mutual agreement between the Parties hereto if, in practice, the rates are found to be insufficient or excessive.

IV. PRICING OF JOINT ACCOUNT MATERIAL PURCHASES, TRANSFERS AND DISPOSITIONS

Operator is responsible for Joint Account Material and shall make proper and timely charges and credits for all Material movements affecting the Joint Property. Operator shall provide all Material for use on the Joint Property; however, at Operator's option, such Material may be supplied by the Non-Operator. Operator shall make timely disposition of idle and/or surplus Material, such disposal being made either through sale to Operator or Non-Operator, division in kind, or sale to outsiders. Operator may purchase, but shall be under no obligation to purchase, interest of Non-Operators in surplus condition A or B Material. The disposal of surplus Controllable Material not purchased by the Operator shall be agreed to by the Parties.

Purchases

Material purchased shall be charged at the price paid by Operator after deduction of all discounts received. In case of Material found to be defective or returned to vendor for any other reasons, credit shall be passed to the Joint Account when adjustment has been received by the Operator.

2. Transfers and Dispositions

Material furnished to the Joint Property and Material transferred from the Joint Property or disposed of by the Operator, unless otherwise agreed to by the Parties, shall be priced on the following basis exclusive of cash discounts:



A. New Material (Condition A)

- (1) Tubular Goods Other than Line Pipe
 - (a) Tubular goods, sized 2% inches OD and larger, except line pipe, shall be priced at Eastern mill published carload base prices effective as of date of movement plus transportation cost using the 80,000 pound carload weight basis to the railway receiving point nearest the Joint Property for which published rail rates for tubular goods exist. If the 80,000 pound rail rate is not offered, the 70,000 pound or 90,000 pound rail rate may be used. Freight charges for tubing will be calculated from Lorain, Ohio and casing from Youngstown, Ohio.
 - (b) For grades which are special to one mill only, prices shall be computed at the mill base of that mill plus transportation cost from that mill to the railway receiving point nearest the Joint Property as provided above in Paragraph 2.A.(1)(a). For transportation cost from points other than Eastern mills, the 30,000 pound Oil Field Haulers Association interstate truck rate shall be used.
 - (c) Special end finish tubular goods shall be priced at the lowest published out-of-stock price, f.o.b. Houston, Texas, plus transportation cost, using Oil Field Haulers Association interstate 30,000 pound truck rate, to the railway receiving point nearest the Joint Property.
 - (d) Macaroni tubing (size less than 2% inch OD) shall be priced at the lowest published out-of-stock prices f.o.b. the supplier plus transportation costs, using the Oil Field Haulers Association interstate truck rate per weight of tubing transferred, to the railway receiving point nearest the Joint Property.

(2) Line Pipe

- (a) Line pipe movements (except size 24 inch OD and larger with walls ¾ inch and over) 30,000 pounds or more shall be priced under provisions of tubular goods pricing in Paragraph A.(1)(a) as provided above. Freight charges shall be calculated from Lorain, Ohio.
- (b) Line pipe movements (except size 24 inch OD and larger with walls ¾ inch and over) less than 30,000 pounds shall be priced at Eastern mill published carload base prices effective as of date of shipment, plus 20 percent, plus transportation costs based on freight rates as set forth under provisions of tubular goods pricing in Paragraph A.(1)(a) as provided above. Freight charges shall be calculated from Lorain, Ohio.
- (c) Line pipe 24 inch OD and over and ¾ inch wall and larger shall be priced f.o.b. the point of manufacture at current new published prices plus transportation cost to the railway receiving point nearest the Joint Property.
- (d) Line pipe, including fabricated line pipe, drive pipe and conduit not listed on published price lists shall be priced at quoted prices plus freight to the railway receiving point nearest the Joint Property or at prices agreed to by the Parties.
- (3) Other Material shall be priced at the current new price, in effect at date of movement, as listed by a reliable supply store nearest the Joint Property, or point of manufacture, plus transportation costs, if applicable, to the railway receiving point nearest the Joint Property.
- (4) Unused new Material, except tubular goods, moved from the Joint Property shall be priced at the current new price, in effect on date of movement, as listed by a reliable supply store nearest the Joint Property, or point of manufacture, plus transportation costs, if applicable, to the railway receiving point nearest the Joint Property. Unused new tubulars will be priced as provided above in Paragraph 2 A (1) and (2).
- B. Good Used Material (Condition B)

Material in sound and serviceable condition and suitable for reuse without reconditioning:

- (1) Material moved to the Joint Property
 - eighty, percent (80%) At seventy five percent (75%) of current new price, as determined by Paragraph A.
- (2) Material used on and moved from the Joint Property
 - eighty percent (80%)
 (a) At seventy live percent (75%) of current new price, as determined by Paragraph A, if Material was originally charged to the Joint Account as new Material or
 - (b) At sixty-five percent (65%) of current new price, as determined by Paragraph A, if Material was originally charged to the Joint Account as used Material.
- (3) Material not used on and moved from the Joint Property
 - eighty percent (80%) At seventy-five percent (45%) of current new price as determined by Paragraph A.

The cost of reconditioning, if any, shall be absorbed by the transferring property.

C. Other Used Material

(1) Condition C

Material which is not in sound and serviceable condition and not suitable for its original function until after reconditioning shall be priced at fifty percent (50%) of current new price as determined by Paragraph A. The cost of reconditioning shall be charged to the receiving property, provided Condition C value plus cost of reconditioning does not exceed Condition B value.



(2) Condition D

Material, excluding junk, no longer suitable for its original purpose, but usable for some other purpose shall be priced on a basis commensurate with its use. Operator may dispose of Condition D Material under procedures normally used by Operator without prior approval of Non-Operators.

- (a) Casing, tubing, or drill pipe used as line pipe shall be priced as Grade A and B seamless line pipe of comparable size and weight. Used casing, tubing or drill pipe utilized as line pipe shall be priced at used line pipe prices.
- (b) Casing, tubing or drill pipe used as higher pressure service lines than standard line pipe, e.g. power oil lines, shall be priced under normal pricing procedures for casing, tubing, or drill pipe. Upset tubular goods shall be priced on a non upset basis.

(3) Condition E

Junk shall be priced at prevailing prices. Operator may dispose of Condition E Material under procedures normally utilized by Operator without prior approval of Non-Operators.

D. Obsolete Material

Material which is serviceable and usable for its original function but condition and/or value of such Material is not equivalent to that which would justify a price as provided above may be specially priced as agreed to by the Parties. Such price should result in the Joint Account being charged with the value of the service rendered by such Material.

E. Pricing Conditions

- (1) Loading or unloading costs may be charged to the Joint Account at the rate of twenty-five cents (25¢) per hundred weight on all tubular goods movements, in lieu of actual loading or unloading costs sustained at the stocking point. The above rate shall be adjusted as of the first day of April each year following January 1, 1985 by the same percentage increase or decrease used to adjust overhead rates in Section III, Paragraph 1.A(3). Each year, the rate calculated shall be rounded to the nearest cent and shall be the rate in effect until the first day of April next year. Such rate shall be published each year by the Council of Petroleum Accountants Societies.
- (2) Material involving erection costs shall be charged at applicable percentage of the current knocked-down price of new Material.

3. Premium Prices

Whenever Material is not readily obtainable at published or listed prices because of national emergencies, strikes or other unusual causes over which the Operator has no control, the Operator may charge the Joint Account for the required Material at the Operator's actual cost incurred in providing such Material, in making it suitable for use, and in moving it to the Joint Property; provided notice in writing is furnished to Non-Operators of the proposed charge prior to billing Non-Operators for such Material. Each Non-Operator shall have the right, by so electing and notifying Operator within ten days after receiving notice from Operator, to furnish in kind all or part of his share of such Material suitable for use and acceptable to Operator.

4. Warranty of Material Furnished By Operator

Operator does not warrant the Material furnished. In case of defective Material, credit shall not be passed to the Joint Account until adjustment has been received by Operator from the manufacturers or their agents.

V. INVENTORIES

The Operator shall maintain detailed records of Controllable Material.

1. Periodic Inventories, Notice and Representation

At reasonable intervals, inventories shall be taken by Operator of the Joint Account Controllable Material. Written notice of intention to take inventory shall be given by Operator at least thirty (30) days before any inventory is to begin so that Non-Operators may be represented when any inventory is taken. Failure of Non-Operators to be represented at an inventory shall bind Non-Operators to accept the inventory taken by Operator.

2. Reconciliation and Adjustment of Inventories

Adjustments to the Joint Account resulting from the reconciliation of a physical inventory shall be made/within six months following the taking of the inventory. Inventory adjustments shall be made by Operator to the Joint Account for overages and shortages, but, Operator shall be held accountable only for shortages due to lack of reasonable diligence.

3. Special Inventories

Special inventories may be taken whenever there is any sale, change of interest, or change of Operator in the Joint Property. It shall be the duty of the party selling to notify all other Parties as quickly as possible after the transfer of interest takes place. In such cases, both the seller and the purchaser shall be governed by such inventory. In cases involving a change of Operator, all Parties shall be governed by such inventory.

4. Expense of Conducting Inventories

- A. The expense of conducting periodic inventories shall not be charged to the Joint Account unless agreed to by the Parties.
- B. The expense of conducting special inventories shall be charged to the Parties requesting such inventories, except inventories required due to change of Operator shall be charged to the Joint Account.

*at the expense of the party(s) causing such inventory to occur

EXHIBIT "D"

ATTACHED TO AND MADE A PART OF THAT CERTAIN OPERATING AGREEMENT DATED THE 19TH DAY OF MAY, 1995, BY AND BETWEEN NEARBURG PRODUCING COMPANY, AS OPERATOR, AND NEARBURG EXPLORATION COMPANY, ET AL, AS NON-OPERATORS

INSURANCE

Operator shall carry insurance for the benefit of the joint account covering Operator's operations upon the Unit Area subject to the Operating Agreement to which this Exhibit "D" is attached as follows:

- (a) Workmen's compensation insurance in accordance with the requirements of the laws of the State or States where work is conducted and employers liability insurance of Five Hundred Thousand Dollars (\$500,000.00) bodily injury by accident and Five Hundred Thousand Dollars (\$500,000.00) bodily injury by disease per employee, with a policy limit of Five Hundred Thousand Dollars (\$500,000.00) for bodily injury by disease.
- (b) Public liability insurance with limits of One Million Dollars (\$1,000,000) as to any one person, and One Million Dollars (\$1,000,000) as to any one occurrence.
- (c) Automobile public liability insurance with a combined single limit of up to One Million Dollars (\$1,000,000) per accident.
- (d) Umbrella catastrophe liability of Ten Million Dollars (\$10,000,000) each occurrence and Ten Million Dollars (\$10,000,000) aggregate.

Each policy of insurance issued pursuant to the provisions of (a), (b), (c) or (d) of this section shall provide by endorsement or otherwise that the provisions of the policy are extended to cover the interest of the Non-Operator for whom the assured is acting as Operator, agent, or contractor under contract, but only with respect to operations conducted by named assured, and shall charge the premiums for all such insurance to the joint account.

Operator carries Control of Well Insurance covering his proportionate share of expenses involved in controlling a blowout, the expense of redrilling and certain other related costs. Coverage under this insurance is available to non-operating working interest owners. Such insurance is optional, however, and if not rejected by the non-operating working interest owners prior to spud date, they will be billed accordingly. Any working interest owner rejecting above coverage shall be responsible for his proportionate share of such loss, anything in this agreement to the contrary notwithstanding.

Operator shall furnish, upon request, to Non-Operators a certificate covering each policy of insurance issued pursuant to this section.

EXHIBIT "E"

ATTACHED TO AND MADE A PART OF THAT CERTAIN OPERATING AGREEMENT DATED THE 19TH DAY OF MAY, 1995 BY AND BETWEEN NEARBURG PRODUCING COMPANY, AS OPERATOR, AND NEARBURG EXPLORATION COMPANY, ET AL, AS NON-OPERATORS

GAS BALANCING AGREEMENT

During the period or periods when any party hereto has no market for, or such party's purchaser is unable to take, or if any party fails to take its share of gas, the other parties shall be entitled to produce, take and deliver each month one hundred percent of the allowable gas production assigned to the unit area by the appropriate governmental entity having jurisdiction, and each of such parties shall be entitled to take its pro-rata share of such production. All parties hereto shall share in and own the condensate recovered at the surface in accordance with their respective interests, but each party taking such gas shall own all of the gas delivered to its purchaser.

Each party unable to market its full share of the gas produced shall be credited with underproduction equal to its share of the gas produced, less its share of gas taken or sold, used in lease operations, vented or lost. Operator shall maintain a current account of the gas balance between the parties and shall furnish all parties hereto annual statements showing the total quantity of gas produced, taken or sold, used in lease operations, vented or lost, and the total quantity of condensate recovered. After seventy two (72) hours prior notice to Operator, any party may begin taking or delivering its share of the gas produced.

In addition to its share, each underproduced party, until it has recovered its underproduction and balanced its gas account, shall be entitled to take or deliver a volume of gas equal to twenty-five percent (25%) of each overproduced party's share of gas produced. If more than one party is entitled to take additional gas, they shall divide such additional gas in proportion to their unit participation.

It is recognized that the purpose of this Provision is to permit any party not marketing or taking its share of current gas production to defer its production from the reservoir and permit the other party or parties to pass clear title to all gas which is marketed or taken on a current basis. Therefore, in the event production of gas permanently ceases prior to the time that the accounts of the parties have been balanced, the complete balancing shall be made based upon the price actually received by each overproduced party for gas produced and sold in excess of its share, such gas being the last volumes produced from such well or wells.

Each party producing and taking gas shall pay any and all production taxes due on such gas. At all times while gas is produced from the contract area, each party hereto, while producing, taking or delivering any gas to a purchaser, shall pay or cause to be paid, all royalties due on the gas produced, taken or delivered to a purchaser. Such royalty payments shall be paid to all royalty owners in the well spaced unit of the well being produced and shall be for each royalty owner's proportionate share of the royalty due on the production.

If, after one (1) year from the date of first sales and on a quarterly basis thereafter, an out-of-balance condition exists because of any party's inability or failure to take or deliver its share of production, then at the election of either the over-balanced party or the under-balanced party, either may require a cash balancing. The price basis for a cash-balancing pursuant to terms of this paragraph shall be the lower of either the over-balanced party's or parties' average price received during the period for which the cash balancing covers or the under-balanced party's or parties' average gas purchase contract price for such period. In the event an under-balanced party does not have a gas purchase contract, the price basis shall be the average price received by the over-balanced party or parties. This option may be exercised quarterly by either party during the thirty day period immediately following the quarterly anniversary of the date of first sales of gas by the first party selling any gas from the well.

EXHIBIT "F"

ATTACHED TO AND MADE A PART OF THAT CERTAIN OPERATING AGREEMENT DATED THE 19TH DAY OF MAY, 1995, BETWEEN NEARBURG PRODUCING COMPANY, AS OPERATOR, AND NEARBURG EXPLORATION COMPANY, ET AL, AS NON-OPERATORS

NOTICE OF JOINT OPERATING AGREEMENT, LIEN, SECURITY INTERESTS AND FINANCING STATEMENT

STATE OF NEW MEXICO

S

COUNTY OF EDDY

Š

WHEREAS, A Joint Operating Agreement dated May 19, 1995, has been entered into between Nearburg Producing Company, as Operator, and the undersigned parties, as Non-Operators, with respect to the exploration, development and operation of their Working Interest and Mineral Interest, insofar as said interests pertain to the following described land (hereinafter called "Contract Area") in Eddy County, New Mexico, to wit:

The Southeast Quarter (SE/4) of Section 16, T-19-S, R-25-E.

AND, WHEREAS the said Operating Agreement provides in part that the parties hereto have granted certain liens and security interests in the above referenced property, fixtures and production located thereon or produced therefrom, to wit:

"Liens and Payment Defaults:

Each Non-Operator grants to Operator a lien upon it oil and gas rights in the Contract Area, and a security interest in its share of oil and/or gas when extracted and its interest in all equipment, to secure payment of its share of expense, together with interest thereon at a rate provided in Exhibit "C" to the above referenced Operating Agreement. To the extent that Operator has a security interest under the Uniform Commercial Code of the state, Operator shall be entitled to exercise the rights and remedies of a secured party under the Code. The bringing of a suit and the obtaining of judgment by Operator for the secured indebtedness shall not be deemed as election of remedies or otherwise affect the lien rights or security interest as security for the payment thereof. In addition, upon default by any Non-Operator in the payment of its share of expense, Operator shall have the right, without prejudice to other rights or remedies, to collect from the purchaser the proceeds from the sale of such Non-Operator's share of oil and/or gas until the amount owed by such Non-Operator, plus interest, has been paid. Each purchaser shall be entitled to rely upon Operator's written statement concerning the amount of any default. Operator grants a like lien and security interest to the Non-Operators to secure payment of Operator's proportionate share of expense."

WHEREAS, it is the intent of the parties to give third parties notice of this instrument by filing same in the records of Eddy County, New Mexico.

NOW, THEREFORE, the undersigned parties do hereby grant to each other those rights described in said Agreement regarding liens priority and security interests upon the property described above insofar as said parties' property is covered by the terms of the Joint Operating Agreement outlined herein.

Operator and Non-Operator agree that a carbon, photograph or other reproduction of this Notice shall be sufficient as a financing statement.

For the purpose of filing this Notice of Joint Operating Agreement Lien, Security Interests and Financing Statement as a financing statement, the mailing address of secured parties and debtor are set forth on the signature page attached hereto.

ATTENTION OF RECORDING OFFICE: This instrument gives notice of and grants liens and security interests to both Operator and Non-Operators. Operator is both a secured party and a debtor. Non-operators are both a secured party and debtor. This Notice. as a financing statement, should be indexed accordingly.

EXHIBIT "F"
NOTICE OF JOINT OPERATING AGREEMENT LIEN,
SECURITY INTERESTS AND FINANCING STATEMENT
PAGE -2-

The original of the Operating Agreement herein referenced, or a copy thereof, is maintained at Operator's office at P. O Box 823085, Dallas, Texas 75382-3085.

This instrument may be executed in multi-counterparts, no one of which need be executed by all parties hereto and the same shall be binding upon those parties, as well as their successors and assigns, who execute same, whether or not all named parties join in execution hereof. Counterparts thus executed shall together constitute but one and the same instrument. In the interest of facilitating, filing or recording this instrument thus executed in multi-counterparts, each executing party hereby authorizes removal of signature and acknowledgement pages and reassembly of the same into a single document composed of one copy of the substantive portions of this instrument attached to multiple, separately executed signature and acknowledgement pages.

This Agreement shall be effective the 1st day of May, 1995.

	OPERATOR
	NEARBURG PRODUCING COMPANY
P. O. Box 823085	ву:
Dallas, Texas 75382	Joe E. Fitzgerald
	Type or Print Namé
	Title: <u>Senior Landman</u>
	Date: May 19, 1995
	Tax ID or SS No. 74-1666262
	NON-OPERATORS
,	NEARBURG EXPLORATION COMPANY
P. O. Box 823085	By: Mobert Shila
Dallas, Texas 75382	Robert G. Shelton
	Type or Print Name
	Title: Attorney-in-Fact
	Date: May 19, 1995
	Tax ID or SS No. 462-80-5563
ATTEST OR WITNESS	YATES PETROLEUM CORPORATION
	ву:
	Type or Print Name
	Title
	Date
	Tax ID or SS No
ATTEST OR WITNESS	UNIT PETROLEUM COMPANY
	Ву:
	Type or Print Name
	Title
	Date

Tax ID or SS No.

EXHIBIT "F"
NOTICE OF JOINT OPERATING AGREEMENT LIEN,
SECURITY INTERESTS AND FINANCING STATEMENT
PAGE -3-

ATTEST OR WITNESS	NAUTILUS VENTURES, II, a General Partnership of which Coquina Oil Corporation is General Partner
•	Ву:
	Type or Print Name
	Title
	Date
	Tax ID or SS No
ATTEST OR WITNESS	Ernie Bello
	Date
	Tax ID or SS No
ATTEST OR WITNESS	
	Frances B. Bunn
	Date
	Tax ID or SS No
ATTEST OR WITNESS	
	J. W. Gendron
	Date
	Tax ID or SS No
ATTEST OR WITNESS	David Goodnow
	Tax ID or SS No
ATTEST OR WITNESS	Joseph R. Hodge
	Date
	Tax ID or SS No
ATTEST OR WITNESS	
ATTEST OR WITNESS	Sanford J. Hodge, III
	Date
	Tax ID or SS No.
ATTEST OR WITNESS	E. H. HOLDEN TESTAMENTARY TRUST
	Ву:
	Type or Print Name
	Title
	Date

Tax ID or SS No.____

EXHIBIT "F"
NOTICE OF JOINT OPERATING AGREEMENT LIEN,
SECURITY INTERESTS AND FINANCING STATEMENT
PAGE -4-

ATTEST OR WITNESS	
	Isaac A. Kawasaki
	Date
	Tax ID or SS No
ATTEST OR WITNESS	Betsy H. Keller
	<u>-</u>
_	Date
	Tax ID or SS No.
ATTEST OR WITNESS	Charles Cline Moore
	Date
	Tax ID or SS No.
ATTEST OR WITNESS	ESTATE OF WILLIAM OLIVER
	By:
	Type or Print Name
	Title
	Date
	Tax ID or SS No
ATTEST OR WITNESS	
ATTEST OR WITNESS	Adolph P. Schuman
	Date
	Tax ID or SS No
ATTEST OR WITNESS	SPACE BUILDING CORPORATION
	By:
	Type or Print Name
	Title
	Date
	Tax ID or SS No
ATTEST OR WITNESS	
	Fredrick Van Uranken
	Date
	Tax ID or SS No

EXHIBIT "F" NOTICE OF JOINT OPERATING AGREEMEN SECURITY INTERESTS AND FINANCING S PAGE -5-	
ATTEST OR WITNESS	YATES EMPLOYEES 87, LTD.
	By:
•	
	Type or Print Name
	Title
	Date
	Tax ID or SS No
ACK	NOWLEDGEMENTS
STATE OF TEXAS §	-
S COUNTY OF MIDLAND S	
	acknowledged before me on the 19th day of May, Landman of NEARBURG PRODUCING COMPANY, a Texas poration. Notary Public, State of Texas
STATE OF TEXAS S COUNTY OF MIDLAND This instrument was acknowle by ROBERT G. SHELTON, as Attorney sole proprietorship, on behalf of	dged before me on the 19th day of May, 1995, -in-Fact for NEARBURG EXPLORATION COMPANY, a said sole proprietorship.
KAYE H. GASSIE NOTARY PUBLIC State of Texas Gemm. Exp. 11-06-97	Notary Public, State of Texas
STATE OF NEW MEXICO \$ COUNTY OF CHAVES \$	
The foregoing instrument was	acknowledged before me on the day of
YATES PETROLEUM CORPORATION, a	as of corporation, on behalf of
·	Notary Public, State of New Mexico
STATE OF OKLAHOMA §	
COUNTY OF TULSA §	
The foregoing instrument was	acknowledged before me on the day of
UNIT PETROLEUM COMPANY, a	asofofcorporation, on behalf of said

NOTICE OF JOINT OPERATING AGREEMENT LIEN, SECURITY INTERESTS AND FINANCING STATEMENT PAGE -6-			
STATE OF TEXAS §			
COUNTY OF MIDLAND \$			
of, 1995, Nautilus Ventures, II, a	ument was acknowledged before me on this the day, by, as of General Partnership, on behalf of such Partnership.		
	Notary Public, State of Texas		
	· · · · · · · · · · · · · · · · · · ·		
STATE OF HAWAII \$			
COUNTY OFS			
The foregoing instr	ument was acknowledged before me on this the		
day of, 19	95, by Ernie Bello.		
	Notary Public, State of Hawaii		
STATE OF HAWAII \$ COUNTY OF \$			
	ument was acknowledged before me on this the		
day of, 19	95, by Frances B. Bunn.		
	Notary Public, State of Hawaii		
STATE OF CALIFORNIA §			
COUNTY OFS			
	ument was acknowledged before me on this the		
day of, 19	95, by J. W. Gendron.		
	Notary Public, State of California		
STATE OF CONNECTICUT S COUNTY OF S			
	ument was acknowledged before me on this the		
day of, 19	95, by David Goodnow.		

EXHIBIT "F" NOTICE OF JOINT OPER SECURITY INTERESTS A PAGE -3-	ATING AGREEMENT LIEN, ND FINANCING STATEMENT
STATE OF TEXAS	\$ \$
COUNTY OF MIDLAND	\$ instrument was acknowledged before me on this the
day of	, 1995, by Joseph R. Hodge.
	Notary Public, State of Texas
STATE OF TEXAS COUNTY OF MIDLAND	\$ \$ \$
The foregoing day of	instrument was acknowledged before me on this the, 1995, by Sanford J. Hodge.
	Notary Public, State of Texas
STATE OF CALIFORNIA COUNTY OF The foregoing day of GOLDEN TESTAMENTARY	S S S instrument was acknowledged before me on this the , 1995, by , as Trustee of the E. G. TRUST, on behalf of such Trust. Notary Public, State of California
STATE OF HAWAII COUNTY OF The foregoing day of	S S S instrument was acknowledged before me on this the, 1995, by Isaac A. Kawasaki. Notary Public, State of Hawaii
STATE OF CALIFORNIA COUNTY OF The foregoing	\$ \$ \$ instrument was acknowledged before me on this the

EXHIBIT "F" NOTICE OF JOINT OPERATING AGREEMENT LIEN, SECURITY INTERESTS AND FINANCING STATEMENT PAGE -8-
STATE OF CALIFORNIA \$ COUNTY OF \$
The foregoing instrument was acknowledged before me on this the
Notary Public, State of California
STATE OF TEXAS S COUNTY OF DALLAS The foregoing instrument was acknowledged before me on this the day of, 1995, by, as of the Estate of William Oliver.
Notary Public, State of Texas
STATE OF CALIFORNIA \$ COUNTY OF \$ The foregoing instrument was acknowledged before me on this the day of, 1995, by Adolph P. Schuman. Notary Public, State of California
STATE OF MASSACHUSETTS \$ COUNTY OF \$ The foregoing instrument was acknowledged before me on the day of as of SPACE BUILDING CORPORATION, a corporation, on behalf of said corporation.
Notary Public, State of Massachusetts STATE OF NEW YORK \$ COUNTY OF NEW YORK \$ The foregoing instrument was acknowledged before me on this the

EXHIBIT "F"
NOTICE OF JOINT OPERATING AGREEMENT LIEN,
SECURITY INTERESTS AND FINANCING STATEMENT
PAGE -9-

STATE OF NEW MEXICO	§ 6				
COUNTY OF	\$				
	instrument was	acknowledged	before me on	this the _	
day of YATES EMPLOYEES 8	_, 1995, by		, as , on	behalf of	of such
•					

Notary Public, State of New Mexico

EXHIBIT "F"
NOTICE OF JOINT OPERATING AGREEMENT LIEN,
SECURITY INTERESTS AND FINANCING STATEMENT
PAGE -2-

The original of the Operating Agreement herein referenced, or a copy thereof, is maintained at Operator's office at P. O Box 823085, Dallas, Texas 75382-3085.

This instrument may be executed in multi-counterparts, no one of which need be executed by all parties hereto and the same shall be binding upon those parties, as well as their successors and assigns, who execute same, whether or not all named parties join in execution hereof. Counterparts thus executed shall together constitute but one and the same instrument. In the interest of facilitating, filing or recording this instrument thus executed in multi-counterparts, each executing party hereby authorizes removal of signature and acknowledgement pages and reassembly of the same into a single document composed of one copy of the substantive portions of this instrument attached to multiple, separately executed signature and acknowledgement pages.

This Agreement shall be effective the 1st day of May, 1995.

P. O. Box 823085 Dallas, Texas 75382	OPERATOR NEARBURG PRODUCING COMPANY By: Joe E. Fitzgerald Type or Print Name Title: Senior Landman
P. O. Box 823085 Dallas, Texas 75382	Date: May 19, 1995 Tax ID or SS No. 74-1666262 NON-OPERATORS NEARBURG EXPLORATION COMPANY By: Robert G. Shelton Type or Print Name Title: Attorney-in-Fact
ATTEST OR WITNESS	Date: May 19, 1995 Tax ID or SS No. 462-80-5563 YATES PETROLEUM CORPORATION By:
	Type or Print Name Title Date Tax ID or SS No
ATTEST OR WITNESS	UNIT PETROLEUM COMPANY By:
	Type or Print Name Title Date Tax ID or SS No.

EXHIBIT "F"
NOTICE OF JOINT OPERATING AGREEMENT LIEN,
SECURITY INTERESTS AND FINANCING STATEMENT
PAGE -3-

ATTEST OR WITNESS	NAUTILUS VENTURES, II, a General Partnership of which Coquina Oil Corporation is General Partner
	Ву:
	Type or Print Name
	Title
	Date
	Tax ID or SS No
ATTEST OR WITNESS	
	Ernie Bello
	Date
	Tax ID or SS No
ATTEST OR WITNESS	
	Frances B. Bunn
	Date
	Tax ID or SS No
ATTEST OR WITNESS	
	J. W. Gendron
	Date
	Tax ID or SS No
ATTEST OR WITNESS	
ATTEST OR WITNESS	David Goodnow
	Date
	Tax ID or SS No
ATTEST OR WITNESS	Joseph R. Hodge
	Date
<u></u>	Tax ID or SS No
ATTEST OR WITNESS	Sanford J. Hodge, III
	Date
	Tax ID or SS No
ATTEST OR WITNESS	E. H. HOLDEN TESTAMENTARY TRUST
	Ву:
	Type or Print Name
	Title

Tax ID or SS No.____

EXHIBIT "F"
NOTICE OF JOINT OPERATING AGREEMENT LIEN,
SECURITY INTERESTS AND FINANCING STATEMENT
PAGE -4-

ATTEST OR WITNESS	Isaac A. Kawasaki
	Date
	Tax ID or SS No
ATTEST OR WITNESS	
	Betsy H. Keller
	Date
	Tax ID or SS No.
ATTEST OR WITNESS	
	Charles Cline Moore
	Date
	Tax ID or SS No
ATTEST OR WITNESS	ESTATE OF WILLIAM OLIVER
	Ву:
	Type or Print Name
	Title
	Date
	Tax ID or SS No
ATTEST OR WITNESS	
	Adolph P. Schuman
	Date
	Tax ID or SS No.
ATTEST OR WITNESS	SPACE BUILDING CORPORATION
	Ву:
	Type or Print Name
	Title
	Date
	Tax ID or SS No
ATTEST OR WITNESS	
	Fredrick Van Uranken
	Date
	Tax ID or SS No

EXHIBIT "F" NOTICE OF JOINT OPERA SECURITY INTERESTS AN PAGE -5-	TING AGREEM D FINANCING	ENT LIEN, STATEMENT
ATTEST OR WITNESS		YATES EMPLOYEES 87, LTD.
		Ву:
	•	
	·	Type or Print Name
		Title
		Date
		Tax ID or SS No
	<u>A</u>	CKNOWLEDGEMENTS
STATE OF TEXAS	S	
COUNTY OF MIDLAND	§ §	
	rald, Senio	as acknowledged before me on the 19th day of May, r Landman of NEARBURG PRODUCING COMPANY, a Texas corporation.
		Notary Public, State of Texas
STATE OF TEXAS	S	
COUNTY OF MIDLAND	§ §	
by ROBERT G. SHELTON,	as Attorne	eledged before me on the 19th day of May, 1995, ey-in-Fact for NEARBURG EXPLORATION COMPANY, a set said sole proprietorship.
		Notary Public, State of Texas
STATE OF NEW MEXICO	£	
	§ §	
COUNTY OF CHAVES	§	
The foregoing i	nstrument w 1995, by	as acknowledged before me on the day of of of of of corporation, on behalf of
YATES PETROLEUM CORPO said corporation.	RATION, a	corporation, on behalf of
		Notary Public, State of New Mexico
CUPALE OF ORIVIORS	£	
STATE OF OKLAHOMA	<u>\$</u> \$	
COUNTY OF TULSA	§	
The foregoing i	nstrument w 1995, bv	as acknowledged before me on the day of of
UNIT PETROLEUM COMPAN corporation.	Y, a	corporation, on behalf of said

NOTICE OF JOINT OPERATION SECURITY INTERESTS AND PAGE -6-		
STATE OF TEXAS	\$ \$	
COUNTY OF MIDLAND	\$	
The foregoing inst of, 199	trument was a 95, by a General Pa	acknowledged before me on this the day of artnership, on behalf of such Partnership.
		Notary Public, State of Texas
STATE OF HAWAII	\$ \$	
COUNTY OF	S	
The foregoing ins day of	trument was 1995, by Ern	acknowledged before me on this the
		Notary Public, State of Hawaii
STATE OF HAWAII COUNTY OF The foregoing ins day of,	\$ \$ \$ trument was 1995, by Fra	
		Notary Public, State of Hawaii
STATE OF CALIFORNIA COUNTY OF	\$ \$	
-	\$ trument was	acknowledged before me on this the
day of,	1995, by J.	W. Gendron.
		Notary Public, State of California
STATE OF CONNECTICUT	\$ \$ \$	
		acknowledged before me on this the
day of,	1995, by Dav	rid Goodnow.

	RATING AGREEMENT LIEN, AND FINANCING STATEMENT
STATE OF TEXAS	S
COUNTY OF MIDLAND	\$ \$
The foregoing day of	instrument was acknowledged before me on this the
	Notary Public, State of Texas
STATE OF TEXAS COUNTY OF MIDLAND	\$ \$ \$
The foregoing day of	instrument was acknowledged before me on this the
	Notary Public, State of Texas
day of	S S S instrument was acknowledged before me on this the , 1995, by TRUST, on behalf of such Trust. Notary Public, State of California
STATE OF HAWAII COUNTY OF The foregoing day of	instrument was acknowledged before me on this the, 1995, by Isaac A. Kawasaki. Notary Public, State of Hawaii
STATE OF CALIFORNIA COUNTY OF	\$ \$ \$ \$ instrument was acknowledged before me on this the
day of	, 1995, by Betsy H. Keller.

EXHIBIT "F" NOTICE OF JOINT OPERA SECURITY INTERESTS AND PAGE -8-		
STATE OF CALIFORNIA	\$ \$ \$	
The foregoing i	nstrument was , 1995, by Ch	acknowledged before me on this thearles Cline Moore.
		Notary Public, State of California
STATE OF TEXAS COUNTY OF DALLAS	S S S	
The foregoing inday of the Estate of William	nstrument was 1995, by Oliver.	acknowledged before me on this the
		Notary Public, State of Texas
STATE OF CALIFORNIA COUNTY OF The foregoing inday of	\$ \$ nstrument was	acknowledged before me on this the olph P. Schuman. Notary Public, State of California
STATE OF MASSACHUSETTS COUNTY OF The foregoing is SPACE BUILDING CORPORS said corporation.	\$ \$ nstrument was	acknowledged before me on the day of as or corporation, on behalf or
•		Notary Public, State of Massachusetts
STATE OF NEW YORK	S S S	
The foregoing in day of	nstrument was , 1995, by Fro	acknowledged before me on this theedrick Van Uranken.

EXHIBIT "F"
NOTICE OF JOINT OPERATING AGREEMENT LIEN,
SECURITY INTERESTS AND FINANCING STATEMENT
PAGE -9-

STATE OF NEW MEXICO	ş					
COUNTY OF	\$					
		knowledged before	me on	this the		
day of YATES EMPLOYEES 8	, 1995, by		on on	behalf	of	of such
•						

Notary Public, State of New Mexico



No Insurance Coverage Provided Do not use for International Mail (See Reverse)

	Street and No.		
	P.O., State and ZIP Code		
	Postage	\$	
	Certified Fee		
	Special Delivery Fee		
	Restricted Delivery Fee		
1993	Return Receipt Showing to Whom & Date Delivered		
	Return Receipt Showing to Whom, Date, and Addressee's Address		
, March	TOTAL Postage & Fees	\$	
Form 3800,	Postmark or Date	<u> </u>	THE
e E	arroyo 16	1	BEFORE THE DIVISION OIL CONSERVATION DIVISION
ν. F			Case No. 184
<u> </u>			Submitted By: Nearburg Exploration Company Hearing Date: August 10 1005
			Hearing Data
SENDER: • Complete items 1 and/or 2			l also wish to receive the
	k b. s on the reverse of this form so t	hat we can	followin pervices (for an extra- fee):
	it of the mailpiece, or on the back	if space	1. Addressee's Address
	sted'' on the mailpiece below the a		2. Restricted Delivery
delivered.			Consult postmaster for fee.
3. Article Addressed to	1	4a. Artic	cle Number
ADOLPH P SCHUM	ΔN	2	111008/28
2701 16TH STREET			vice Type tered Insured
SAN FRANCISCO C	A	Certif	
		3	Sa Mail Return Receipt for
		The Expid	Merchandise
	en e	1	of Defivery
5. Signature (Addressee)	Salver of the second of the se	7. Date	IVIGICITATIONSE

6. Signature (Agent)

ADDRESS completed



P.O., State and ZIP Code	-
	<u> </u>
Postage	\$
Certified Fee	
Special Delivery Fee	
Restricted Delivery Fee	
Return Receipt Showing to Whom & Date Delivered	
Return Receipt Showing to Whom, Date, and Addressee's Address	
TOTAL Postage & Fees	\$

the reverse side?	SENDER: Complete items 1 and/or 2 for additional services. Complete items 3, and ^ & b. Print your name and a son the reverse of this form so that we return this card to you. Attach this form to the front of the mailpiece, or on the back if specifies not permit. Write "Return Receipt Requested" on the mailpiece below the article of the Return Receipt will show to whom the article was delivered and the	ace number	2. Dijestricted Delivi
5	delivered.		Consult postmaster for fe
þ	3. Article Addressed to:	a. Ar	ticle Number
ete		Z	111 008 124
ᅙ			rvice Type
Š	230 RIDGEFIELD ROAD		istered 🔲 Insured
S		Cert	tified 🔲 COD
RES	WILTON CONNECTION OF	Exp	ress Mail Return Rece Merchandise
DC	7.	Date	e of Delivery
AZ	asson 16	. 1.5	MAY 3 0 1995
5	5. Signature (Addressee) 8.		ressee's Address (Only if re
	2 goodnow	and	fee is paid)
our R	6. Signature (Agent)	•	
~	PS Form 3811 December 1001 - 1100 PO - 1000 007 F00		OMEOTIC PETUDAL PE



No Insurance Coverage Provided Do not use for International Mail (See Reverse)

Sent & Bace Buil	dina
Street and No	
P.O., State and ZIP Code	
^t Postage	\$
Certified Fee	
Special Delivery Fee	
Restricted Delivery Fee	
Return Receipt Showing to Whom & Date Delivered	
Return Receipt Showing to Whom, Date, and Addressee's Address	
TOTAL Postage & Faes	\$
Postmark or Date An oyo	16

7	OFNER		k.
ğ	SENDER:		I also wish to receive the
S	 Complete items 1 and/or 2 for additional services. Complete items 3, '4a & b. 		follow services (for an extr
Se	Print your name a. dress on the reverse of this form so that	t we can	1 · · · · · · · · · · · · · · · · · · ·
ē	return this card to you.		fee):
rev	 Attach this form to the front of the mailpiece, or on the back if 	space	1. Addressee's Address
Ē	does not permit.		- M-
Ě	Write "Return Receipt Requested" on the mailpiece below the article.		2. Restricted Delivery
_	 The Return Receipt will show to whom the article was delivered ar delivered. 	nd the date	Consult postmaster for fee.
Ö		An Art	cle Number
B	3. Article Addressed to:		
et		4	(11 008 129
ğ	SPACE BUILDING CORPORATION 5	4b. Ser	vice Type
Ę		☐ Begi:	
ŭ	250 CAPE HIGHWAY RT 44		<u> </u>
Š	EAST TAUNTON MA 02718	Certi	
RES			ess Mail Return Receipt fo Merchandise
ŏ	And the same of th	7. Date	of Delivery
A	Curryo 16		5/30
Z	5. Signature (Addressee)		essee's Address (Only if request
5	· · · · · · · · · · · · · · · · · · ·	and	fee is paid)
E			
<u>~</u>	6. Signature (Agent)	1111	111 11 11111 1.35 363
Ž	Hall Wange of III	lilil	111 11 1111 1111
>	PS Form 3811, December 1991 2008. GPO: 1993-352-	714 DO	DMESTIC RETURN RECEI
<u>s</u>			

.



No Insurance Coverage Provided Do not use for International Mail (See Reverse)

O , State and ZIP Code	
ostage	\$
Certified Fee	
Special Delivery Fee	
Restricted Delivery Fee	
Return Receipt Showing to Whom & Date Delivered	
Return Receipt Showing to Whom, Date, and Addressee's Address	
TOTAL Postage & Fees	\$
Postmark or Date	

<u>. </u>	
SENDER: • Complete items 1 ard 2 for additional services. • Complete items 3, 1 & b. • Print your name and ress on the reverse of this form so that return this card to you. • Attach this form to the front of the mailpiece, or on the back if does not permit. • Write "Return Receipt Requested" on the mailpiece below the article. • The Return Receipt will show to whom the article was delivered and delivered.	1. Addressee's Address
3. Article Addressed to: ERNIE BELLO 3325 ALA AKULIKUL HONOLULU HI 96818	4a. Article Number 2
5. Signature (Addressee) 6. Signature (Agent)	8. Addressee's Address (Only if requested and fee is paid)

DOMESTIC RETURN RECEIPT



Postage	\$
Certified Fee	
Special Delivery Fee	
Restricted Delivery Fee	
Return Receipt Showing to Whom & Date Delivered	
Return Receipt Showing to Whom, Date, and Addressee's Address	
TOTAL Postage & Fees	\$
Postmark or Date Mospo /6	

			
on the reverse side?	• Complete items 1 and/or 2 for additional services. • Complete items 3, 7 4a & b. • Print your name an ess on the reverse of this form so the return this card to you. • Attach this form to the front of the mailpiece, or on the back i does not permit. • Write "Return Receipt Requested" on the mailpiece below the article The Return Receipt will show to whom the article was delivered a delivered.	f space cle number.	I also wish to receive the follow ervices (for an extra fee): 1. Addressee's Address 2. Restricted Delivery Consult postmaster for fee.
ADDRESS completed c	3. Article Addressed to: YATES EMPLOYEES 87 LTD 105 SOUTH FOURTH STREET ARTESIA NM 88210	4b. Ser	cle Number /// 008 /3 / vice Type / Insured
IL RETURN	5. Signature (Agent) 6. Signature (Agent)		essee's Address (Only if requested fee is paid)



P.O., State and ZIP Code	
. State and ZIF Code	
Postage	\$
Certified Fee	
Special Delivery Fee	
Restricted Delivery Fee	
Return Receipt Showing to Whom & Date Delivered	
Return Receipt Showing to Whom, Date, and Addressee's Address	
TOTAL Postage & Fees	\$
Postmark or Date	
surgo 16	

۸.			
on the reverse side	SENDER: Complete items 1 and 2 for additional services. Complete items 3, & b. Print your name and ess on the reverse of this form so the return this card to you. Attach this form to the front of the mailpiece, or on the back it does not permit. Write "Return Receipt Requested" on the mailpiece below the article The Return Receipt will show to whom the article was delivered at delivered.	f space cle number.	I also wish to receive the following rvices (for an extra fee): 1. Addressee's Address 2. Restricted Delivery Consult postmaster for fee.
eted	3. Article Addressed to:	i .	cle Number (// 008 /04
SS compl	UNIT PETROLEUM COMPANY P O BOX 702500 TULSA OK 74170	4b. Ser Regis	vice Type stered
ADDRESS	arroso 16	L	of Delivery MAY 2 / 1005
RETURN	5. Signature (Addressee) 6. Signature (Agent)		ressee's Address (Only if request fee is paid)
your	PS Form/3811, December 1991 &U.S. GPO: 1993—352	-714 D(OMESTIC RETURN RECEI



Street and No P.O., State and ZIP Code	
Postage	\$
Certified Fee	
Special Delivery Fee	
Restricted Delivery Fee	
Return Receipt Showing to Whom & Date Delivered	
Return Receipt Showing to Whom, Date, and Addressee's Address	
TOTAL Postage & Fees	\$
Postmark or Date Arrayo 16	

' 📥			
on the reverse side?	SENDER: • Complete items 1 anr' 2 for additional services. • Complete items 3, ε & b. • Print your name and ess on the reverse of this form so tha return this card to you. • Attach this form to the front of the mailpiece, or on the back it does not permit. • Write "Return Receipt Requested" on the mailpiece below the article. • The Return Receipt will show to whom the article was delivered and delivered.	f space cle number	I also wish to receive the following rvices (for an extra fee): 1. Addressee's Address 2. Restricted Delivery Consult postmaster for fee.
ESS completed	3. Article Addressed to: MRS FRANCES B BUNN 2493 MAKIKI HEIGHTS HONOLULU HI 96822	4b. Ser □ Regi	icle Number
IRN ADDR	5. Signature (Addressee)	8. Add	ressee's Address (Only if requested fee is paid)
your RETU	6. Signature (Agent) PS Form 3811, December 1991 #U.S. GRO: 1993—352		OMESTIC RETURN RECEIPT



P.O., State and ZIP Code	
Postage	\$
Certified Fee	
Special Delivery Fee	
Restricted Delivery Fee	
Return Receipt Showing to Whom & Date Delivered	
Return Receipt Showing to Whom, Date, and Addressee's Address	
TOTAL Postage & Fees	\$
Postmark or Date	

on the reverse side?	SENDER: • Complete items 1 and/or 2 for additional services. • Complete items 3, e 'a & b. • Print your name an ess on the reverse of this form so the return this card to you. • Attach this form to the front of the mailpiece, or on the back i does not permit. • Write "Return Receipt Requested" on the mailpiece below the article The Return Receipt will show to whom the article was delivered a delivered.	f space icle number.	I also wish to receive the following revices (for an extraction of the fee): 1. Addressee's Address 2. Restricted Delivery Consult postmaster for fee.
pe	3. Article Addressed to:	1	cle Number
턀	and the second of the second o	こ こ	111008 127
ğ	ESTATE OF WILLIAM OLIVER		vice Type
Ö	C/O PAT FISHER		stered 🗀 Insured
S	P O BOX 241	Certi	fied: COD
DDRES	DALLAS TX 75221	1	ess Mail Return Receipt fo Merchandise
ADD	Certono 16	7. Date	MAY 11 2 7 5 1995
TURN	5. Signature (Addressee)	8. Addr	essee's Address (Only if request fee is páid)
our RE	6. Signature (Agent)		
Š	PS Form 3811, December 1991 &U.S. GPO: 1993-352	-714 DC	MESTIC RETURN RECEIL



UNITED STATE

No Insurance Coverage Provided Do not use for International Mail (See Reverse)

P.O., State and ZIP Code Postage	\$
Certified Fee	-
Special Delivery Fee	
Restricted Delivery Fee	
Return Receipt Showing to Whom & Date Delivered	
Return Receipt Showing to Whom, Date, and Addressee's Address	
TOTAL Postage & Fees	\$
Postmark or Date	

SENDER:	
 Complete items 1 and/or 2 for additional services. 	I also wish to receive the
• Complete items 3, 1 a & b.	follow ervices (for an extra
Print your name an result is so the reverse of this form so the return this card to you.	hat we can fee):
Attach this form to the front of the mailpiece, or on the back does not permit.	if space 1. Addressee's Address
 Write "Return Receipt Requested" on the mailpiece below the ar The Return Receipt will show to whom the article was delivered 	and the date
delivered.	Consult postmaster for fee.
3. Article Addressed to:	4a. Article Number
	2111 008 125
BETSY H KELLER	4b. Service Type
2524 UNION STREET	☐ Registered ☐ Insured
SAN FRANCISCO CA 94123	Certified COD
	Express Mail Return Receipt for Merchandise
lines (6	7. Date of Delivery
5. Signature [Addressee]	8. Addressee's Address (Only if requested
Selm Ille	and fee is paid)
6. Signature (Agent)	
	11 11 111 1 1111 11111
PS Form 3811, December 1991 Au.s. GPO: 1993-35	21714 ' DOMESTIC RETURN RECEIPT

	1	2	•_
4	J		_
_	_		

(See Reverse)	- Condi
Condo	
sweet and No	
P.O. Stath and ZIP Code	
Postage	\$
Certified Fee	
Special Delivery Fee	
Restricted Delivery Fee	
Return Receipt Showing to Whom & Date Delivered	
Return Receipt Showing to Whom, Date, and Addressne's Address	
OTAL Postage Fees	\$
ostmark or Date	
moyo 16	

on the reverse side?	SENDER: • Complete items 1 and 2 for additional services. • Complete items 3, a & b. • Print your name and bares on the reverse of this form so the return this card to you. • Attach this form to the front of the mailpiece, or on the back if does not permit. • Write "Return Receipt Requested" on the mailpiece below the article. • The Return Receipt will show to whom the article was delivered and delivered.	. Z. I Destilled Delivery '=		
ted o	YATES PETROLEUM CORP 105 SOUTH FOURTH ST ARTESIA NM 88210 5. Signature (Agent) 6. Signature (Agent)		cie ivumber	È.
ADDRESS comple			stered Insured fied COD ess Mail Return Receipt for Merchandise of Marchandise	you tor using Return
our RETURN			essee's Address (Only if requested . fee is paid)	Luank

					Certified No Insurance Do not use f (See Reverse Strift and No P O , State and ZIP Code	e Coverage Provided or International Mai
		The second		Mailin	Postage	\$
	io (124			many the	Certified Fee	
6 2			1-77		Special Delivery Fee	
			The state of the s		Restricted Delivery Fee	
		The state of the s		Same of the same of	Return Receipt Showing to Whom & Date Delivered	
		ON		*****	Return Receipt Showing to Whom & Date Delivered Return Receipt Showing to Who Date, and Addressee's Address TOTAL Postage	om,
1 5 5 A	*				& Faes	\$
(A10)					Postmark or Date Grays / G	

BEFORE THE
OIL CONSERVATION DIVISION
Case No. 11311 Exhibit No.
Submitted By:
Nearburg Exploration Company

SENDER: Complete items 1 and/or 2 for additional services.	I also wish to receive the
· Complete items 3, and 4a & b.	following services (for an extra
 Print your name and address on the reverse of this form so that we can return this card to you. 	
 Attach this form to the front of the mailpiece, or on the back if space 	cit space 1. Addressee's Address
does not permit.	
Write "Return Receipt Requested" on the maiplece below the article number The Parties British and the second sec	ride number: 2. Restricted Delivery
delivered.	Consult postmaster for fee.
3. Article Addressed to:	4s. Article Number
	7/1/008/11/2
JOSEPH R HODGE	Y De
C/O V H ZOLLER	Begistered Insured
* FIRST CITY CENTER #910	Ceruffed Condition
MIDLAND TX 79701	Express Mail .
	7. Date of Delivery
Luciano/	はないはないというというというというとなっています。 しんしょう かんしょう かんしょう しょうしょう かんしょう しょうしょう かんしょう かんしょう しょうしょう しょうしょうしょう しょうしょうしょう しょうしょう しょう
5. Signature/(Addressee)	dress (Only
	Special specia
8. Signatura (Agent)	大学 一大学 一大学 一大学
一一一一一一一一一一大大大大大	
PS Form 3811, December 1991 * Usara, 1992 and DOMESTIC RETURN RECEIPT.	or coo DOMESTIC RETURN RECE
はからない ないできない からない からない はんしん	である。 では、これでは、これでは、これでは、これでは、これでは、これでは、これでは、これ

					7	Receipt for Certified M No Insurance Co	ail _{verage} Provide
					Sent Street and N	Do not use for Ir (See Reverse)	Hodge
· · · · · · · · · · · · · · · · · · ·					PO State	and ZIP Code	14
			1860		Certified Fee	9	\$
				12	Special Deli		
1			all with the		Restricted I	Delivery Fee	
(C.25	第	97	N		Return Rec	eipt Showing Date Delivered	
			W		Return Rec	eipt Showing to Whom, Addressee's Address	
					TOTAL Pos & Fees		\$
					Postmark WY	or Date	
				Secapt Service	unten Buren	Thank you to	
CERTIFIED Z 111 008 148 MAIL				wish to receive the services ffor an extre ddiressee's Address estricted Delivery setmester for fee.	OR 148	Merchandise iress (Only if requested	DOMESTIC RETORN RECEIPT
RTIFI II ODB MAIL				S	4b. Service Type	7. Date of Delivery 8. Addresses's Address	
Ö				n so that we can back if space the article number wered and the data	\$□ X (□		
				a of this form so that we co ca, or on the back if space abject below the article num ticke was delivered and the of 48.	i :		
				of this for an area of the formal of the for			
				tional service of a reverse of a malbisca, or or the malbisca, or or the malbisca on the articles.	2		
				DER: ————————————————————————————————————	# # #		Account to the control of the contro
				NDER: ————————————————————————————————————	J HODGE I OLLER Y CENTER	A 7970 Addresse Agenti	
				HER:	H ZO H		
				SENDER: — Complete items 1 and/or 2 for additional services. V Complete items 3, and 4e it b. Pint your name and address on the reverse of this return this card to you. A Attach that form to the front of the malpiece, or on goes nort permit. — 1/4. — The Neum Receipt Nequested — on the malpiece be — The Neum Receipt Well show to whom the article was delivered. 3. Article Additessed to:	SANFORD J HODGE III C/OV H ZOLLER FIRST CITY CENTER #910		
				100 · > · E · 8 · · 8	EZS combler	RODA NRUTAR Suc	
	and former or whiteler Dynamic	The arriver of the Land	ar Taran				



Receipt for Certified Mail No Insurance Coverage Provided Do not use for International Mail (See Reverse)

	Street and No.	dron
	P O , State and ZIP Code	
	Postage	\$
טי ואומוניו וששט	Certified Fee	
	Special Delivery Fee	
	Restricted Delivery Fee	
	Return Receipt Showing to Whom & Date Delivered	
	Return Receipt Showing to Whom, Date, and Addressee's Address	
	TOTAL Postage & Fees	\$

arrago 16

CERTIFIED

RS Form 3800,

7197113 21 362217 1. Addressee's Address 2.

| Restricted Delivery TO THE PROPERTY OF Express Mail Return Receipt 8. Addressee's Address (Only if reque CERTIFIED MAIL 7. Date of Delivery address on the reverse of this form so that we can thach this form to the front of the mailpiece, or on the back if space 一部が大きななる NAUTILUS VENTURES II Article Addressed to:

Receipt for
Certified Mail
No Insurance Coverage Provided
Do not use for International Mail
(See Reverse)

(See Heverse)						
Sent to Cawasaki						
Street and No.						
:P O., State and ZIP Code						
Postage	\$					
Certified Fee						
Special Delivery Fee						
Restricted Delivery Fee						
Return Receipt Showing to Whom & Date Delivered						
Return Receipt Showing to Whom, Date, and Addressee's Address						
TOTAL Postage & Fees	\$					
Postmark or Date	6					
	Sent to Caudas and Street and No. P.O., State and ZIP Code Postage Certified Fee Special Delivery Fee Restricted Delivery Fee Return Receipt Showing to Whom & Date Delivered Return Receipt Showing to Whom Act, and Addressee's Address TOTAL Postage & Fees Postmark or Date					

DR ISAAC A KKWASAKI 1232 S KING STREET HONOLULU /HI 96814

\$	2 5	(\$3.)	4- 1 -34			relati	101 na	184	20	•
	I also wish to receive the following services (for an extra	1. Addresses's Address	<u>ئ</u> و چ			Express AND Off People Receipt for		And the state of t	V. W.	28 to December 1991 design ground and the contract of the cont
4	9 5	Y A	or fe		, .	0.9			-	
	2 2		o di	1	10	. 54				
	rist.	1 5	i i	9	2	CONTROL BOOK	150	X		
	∛ 0 ⊑		L 5	3		13	£0	到		
1	- A O	3	Consult postmester for fee.	200	E B	1	30	1		
. 7	- 2	2	(.0				OH			
		0		Constitution Number	E?	Express (M) Company	7. Darg of Delication 7.	Add		1
, . 4	3		2 2	0 A	母	Q D	.	ω _k κ	7.4	13
100	Complete forms 2, and 4a to 10 per exp. And the first your mans and address on the complete forms of the first control of the first con	Attach the form to the front of the mellecon, or on the back if space	with the many factority of the majorist below the artists may factority the artists may favored. The factority will show to whom the artists was delivered and the gas and the gas and the gas artists was delivered and the gas and the gas artists was delivered and the gas artists with the gas artists was delivered and the gas artists and the gas artists are	10	\mathcal{Y}	1		8	が発展	
3		5	0 8 0 8	M					12	8
《	ľŽi	Attach the card to you. Let the first of the melipses, or on second permit.		ं ()		ئى ئىرى			16	١
	4		26.		14	A				3
	18	1 6 d	8 8	<u> </u>	9 4 7	19-1	1		W	166
	2.0	1 E	a a	Sa	Honolulu HI 96814	117	11		复	3
1 1 1 1 1 1 1 1 1 1 1 1 1 1 1 1 1 1 1	5,5	3	The Return Receipt Naquested The Return Receipt will show to worked to their	a Mic	90 H	43	1	1	懸	Ē
	- 6	8	K X	Α.	j H		Micho		E	å
		5 6 Å	A P	/ U	7.2		4	2	经	2
		um this card to Attach this form	9 5	ISa	. [TAN	3		鼷	ř
AL SENDER	Complete terms 1 and/or 2 for additional services. Complete terms 3 and 4 at 8 biggs of 2 per additional services. Print your interes and additional services.	T V	T W	Dr Isaac A Kawasaki	Honolulu HI 96814	The same		通	疆	ş
· 漢20	N8 081	DVOT O	us uo p	ereidu Oreidu	COU	SHES	AP M		Control of the second of the s	
1 3150		2 A C	واشته سد	ئے سے ۔		-	7			4



Receipt for Certified Mail No Insurance Coverage Provided Do not use for International Mail (See Reverse)

P.O., State and ZIP Code	
Poštagė	\$
Certified Fee	
Special Delivery Fee	
Restricted Delivery Fee	
Return Receipt Showing to Whom & Date Delivered	
Return Receipt Showing to Whom, Date, and Addressee's Address	
TOTAL Postage	\$

SENDER STORMARD ORDER EXPIRED



haceipt for Certified Mail No Insurance Coverage Provided Do not use for International Mail (See Reverse)

P.O., State and ZIP Code	
Postage	\$
Certified Fee	
Special Delivery Fee	
Restricted Delivery Fee	
Return Receipt Showing to Whom & Date Delivered	
Return Receipt Showing to Whom, Date, and Addressee's Address	
TOTAL Postage & Fees	\$

P. O. BOX 939 HONOLULU, HAWAII 96808

fonolius fonosis proportion

June 1, 1995

-6 IUU

Nearburg Exploration Company Building 2, Suite 120 3300 North "A" Street Midland, Texas 79705

Attention: Mr. Bob Shelton

Consulting Landman

Re: Arroyo 16 #1 Well

660' FSL and 660' FEL of Section 16, T-19-S, R-25-E Eddy County, New Mexico

Gentlemen:

Enclosed find, signed by my wife, Frances B. Bunn, a copy of the AFE, an executed and notarized copy of the signature pages from the Model Form Operating Agreement, and an executed and acknowledged set of signature pages from Exhibit" F".

Very truly yours

Robert B. Bunn

Encls.

BEFORE THE
OIL CONSERVATION DIVISION
Case No. 11311 Exhibit No.
Submitted By:
Nearburg Exploration Company
Hearing Date: August 10, 1995

Nearburg Producing Company

Exploration and Production

Dallas, Texas

AUTHORITY FOR EXPENDITURE

LEASE: Arroyo 16

WELL NUMBER: 1

PROPOSED TOTAL DEPTH: 8,200'

LOCATION: 660'FSL and 660' FEL Section 16, T19S, R25E, Eddy County, New Mexico

FIFI D:

PROSPECT:

EXPLORATORY, DEVELOPMENT, WORKOVER:

DESCRIPTION OF WORK: Drill and complete as a pumping Cisco/Canyon oil producer.

DATE PREPARED:

ACCOUNTING WELL NUMBER:

COMMUNICATIONS ACCOUNT NUMBER:

INTANGIBLE COSTS:	CODE	TO CSG PT	CODE	COMPLETION	TOTAL WELL
Drilling Footage 8,100 Ft @ 16.00 \$/Ft	1514.101	129,600	M		129,600
Drilling Daywork D/C/\$/day 3 2 4400 1514.		13,200	1515 105	8,800	22,000
Drilling Turnkey	1514.110		1515.110		O
Rig Mobilization and Demobilization	1514.115		1515.115		0
Road & Location Expense	1514,120	17,000	1515,123	1,000	18,000
Damages	1514.125	5,000	1515 125		5,000
Directional Drilling - Tools and Service	1514.130		1515.130		0
Drilling Fluids	1514.135	15,000	l M		15,000
Fuel, Power, and Water	1514.140	10,000	1515 140	1,500	11,500
Supplies - Bits	1514.145		1515.145	750	750
Supplies - Casing Equipment	1514.150	2,000	1515.150	3,500	5,500
Supplies - Liner Equipment	1514,155		1515, 155		0
Supplies - Miscellaneous	1514.160	500	1515.160	500	1,000
Cement and Cmt. Services - Surface Csg	1514.165	17,000	l Ma		17,000
Cement and Cmt. Services - Int. Csg	1514 170		l NA		0
Cement and Cmt. Services - Prod. Csg	M		1515 172	30,000	30,000
Cement and Cmt. Services - Other	1514 175		1515.175		0
Rental - Drilling Tools and Equipment	1514.180	3,000	1515.180	1,000	4,000
Rental - Miscellaneous	1514.185	500	1515,185	1,000	1,500
Testing - Drill Stem / Production	1514.195	6,000	1515,195		6,000
Open Hole Logging	1514.200	20,000			20,000
Mudlogging Services	1514.210	7,500	Na		7,500
Special Services	1514.180		1515.190		0
Plug and Abandon	1514,215	10,000	1515.215	(10,000)	0
Pulling and/or Swabbing Unit	NA		1515.217	12,000	12,000
Reverse Equipment	NA		1515.219	1,200	1,200
Wireline Services	1514.205		1515.205	5,000	5,000
Stimulation	🚧 [1515.221	20,000	20,000
Pump / Vacuum Truck Services	1514.220	500	1515.220	500	1,000
Transportation	1514.225	1,000	1515.225	1,500	2,500
Tubular Goods - Inspection & Testing	1514.230	500	1515.230	6,000	6,500
Unclassified	1514.245		1515.245		0
Telephone and Radio Expense	1514.240	500	1515.240	500	1,000
Engineer / Geologist	1514.250	3,150	1515.250	1,350	4,500
Company Labor - Field Supervision	1514.255	12,600	1515.255	4,500	17,100
Contract Labor / Roustabout	1514.265	1,000	1515.265	2,500	3,500
Legal and Professional Services	1514.270	2,500	1515.270	500	3,000
Insurance	1514.275	10,300	1515.275		10,300
Overhead	1514,280	4,600	1515.280	2,000	6,600
SUBTOTAL		292,950		95,600	388,550
Contingencies (10%)		29,295		9,560	38,855
ESTIMATED TOTAL INTANGIBLES		322,245		105,160	427,405

Exploration and Production

Dallas, Texas

AUTHORITY FOR EXPENDITURE

LEASE: Arroyo 16

WELL NUMBER: 1

PROPOSED TOTAL DEPTH: 8,200'

LOCATION: 660'FSL and 660' FEL Section 16, T19S, R25E, Eddy County, New Mexico

FIELD:

PROSPECT:

EXPLORATORY, DEVELOPMENT, WORKOVER:

DESCRIPTION OF WORK: Drill and complete as a pumping Cisco/Canyon oil producer.

DATE PREPARED:

ACCOUNTING WELL NUMBER:

COMMUNICATIONS ACCOUNT NUMBER:

TANGIBLE COSTS:	CODE	TO CSG PT	CODE	COMPLETION	TOTAL WELL
Conductor Casing	1520,305		l na [0
Surface Csg 1,300 Ft @ 15.50 \$/Ft	1520.310	20,150	l Ma l		20,150
Intermediate Csg Ft @ \$/Ft	1520.315	0	l m [0
Protection Csg	1520.320	0	M [
Production Csg 8,100 Ft @ 12.50 \$/Ft	I MA		1522.325	101,250	101,250
Protection Liner	1520.330		l na [
Production Liner	M		1522 335		
Tubing 7,800 Ft @ 3.10 \$/Ft	1 MA L		1522 340	24,180	24,180
Rods Ft @ \$/Ft	I NA		1522 345	0	0
Artificial Lift Equipment	M		1522.350	80,000	80,000
Tank Battery	MA L		1522.355	15,000	15,000
Separators/Heater Treater/Gas Units/FWK	이ա[1522 360	10,000	10,000
Well Head Equipment & Christmas Tree	1520.365	1,500	1522.365	10,500	12,000
Subsurface Well Equipment	NA		1522.370		0
Flow Lines	MA [1522 375	5,000	5,000
Saltwater Disposal Pump	M		1522.391		0
Gas Meter	MA		1522.385	3,000	3,000
Lact Unit	NA.		1522.387		0
Vapor Recovery Unit	NA		1522.389		0
Other Well Equipment	M		1522 380		
ROW and Damages	M		1522.393		
Surface Equipment Installation Costs	NA _		1522.395	10,000	10,000
Elect. Installation	M		1522.397	15,000	15,000
ESTIMATED TOTAL TANGIBLES	-	21,650	- -	273,930	295,580
ESTIMATED TOTAL WELL COSTS		343,895	-	379,090	722,985

APPROVAL OF THIS AFE CONSTITUTES APPROVAL OF THE OPERATOR'S OPTION TO CHARGE THE JOINT ACCOUNT WITH TUBULAR GOODS FROM OPERATOR'S WAREHOUSE STOCK AT THE RATES STATED ABOVE, OR LESS, UNLESS THE NON-OPERATOR GIVES NOTIFICATION ON THIS FORM OF HIS INTENT TO FURNISH HIS PROPORTIONATE SHARE IN KIND. THIS AFE IS ONLY AN ESTIMATE. BY SIGNING YOU AGREE TO PAY YOUR SHARE OF THE ACTUAL COSTS INCURRED.

NPC APPROVA		DATE
PREPARED BY:	TRM	
REVIEWED BY:		
APPROVED BY:		

WI APPROVAL:	COMPANY	Frances B Burn
	ВҮ	
	TITLE	Frances B. Bunn -
	DATE	5/31/95

A.A.P.L. FORM 610 - MODEL FORM OPERATING AGREEMENT - 1982

ARTICLE XVI. MISCELLANEOUS

This agreement shall be binding upon and shall inure to the benefit of the parties hereto and to their respective heirs, devisees, legal representatives, successors and assigns.

This instrument may be executed in any number of counterparts, each of which shall be considered an original for all purposes.

IN WITNESS WHEREOF, this agreement shall be effective as of this 19th day of May, 1995.

OPERATOR

ATTEST OR WITNESS	NEARBURG PRODUCING COMPANY
	Ву:
	Joe E. Fitzgerald
	Type or Print Name
	Title <u>Consulting Landman</u>
	Date_ <u>May 19, 1995</u>
	Tax ID or SS No. 74-1666262
	NON-OPERATORS
ATTEST OR WITNESS	NEARBURG EXPLORATION COMPANY
	By: Notació She
	Robert G. Shelton Type or Print Name
	Title Attorney-in-Fact
	Date <u>May 19, 1995</u>
	Tax ID or SS No. 462-80-5563
ATTEST OR WITNESS	YATES PETROLEUM CORPORATION
	Ву:
	Type or Print Name
	Title
	Date
	Tax ID or SS No
ATTEST OR WITNESS	UNIT PETROLEUM COMPANY
miles on without	D
	Marco and Dudad Warring
•	Type or Print Name
	Title
	Date
	Tax ID or SS No

ATTEST OR WITNESS	NAUTILUS VENTURES, II, a General Partnership of which Coquina Oil Corporation is General Partner
	Ву:
	Type or Print Name
	Title
	Date
	Tax ID or SS No
ATTEST OR WITNESS	Ernie Bello
	Date
	Tax ID or SS No
	- 0 P
ATTEST OR WITNESS	Frances B. Bunn
Barbara L. Breckeninge	Date 5/31/95
	Tax ID or SS No. 128-32-2204
ATTEST OR WITNESS	J. W. Gendron
	Date
	Tax ID or SS No
ATTEST OR WITNESS	David Goodnow
	Date
	Tax ID or SS No.
ATTEST OR WITNESS	Joseph R. Hodge
	Date
	Tax ID or SS No
ATTEST OR WITNESS	Sanford J. Hodge, III
	Date
	Tax ID or SS No
ATTEST OR WITNESS	E. H. HOLDEN TESTAMENTARY TRUST
	Ву:
	Type or Print Name
	Title
	Date
	Tax ID or SS No
ATTEST OR WITNESS	Isaac A. Kawasaki
	Date
	Tax ID or SS No.

ATTEST OR WITNESS	<u> </u>
	Betsy H. Keller
	Date
	Tax ID or SS No
ATTEST OR WITNESS	
ATTEST ON WITNESS	Charles Cline Moore
	Date
	Tax ID or SS No
ATTEST OR WITNESS	ESTATE OF WILLIAM OLIVER
	Ву:
	Type or Print Name
·	Title
	Date
	Tax ID or SS No
ATTEST OR WITNESS	Adolph P. Schuman
	-
	Date
	Tax ID or SS No
ATTEST OR WITNESS	SPACE BUILDING CORPORATION
	Ву:
	Type or Print Name
	Title
	Date
	Tax ID or SS No
ATTEST OR WITNESS	
	Fredrick Van Uranken
	Date
	Tax ID or SS No
AMMERICA OD WINNESS	Valled what overe 07 and
ATTEST OR WITNESS	YATES EMPLOYEES 87, LTD.
	Ву:
	Type or Print Name
	Title
	Date
	Tay ID or SS No

<u>ACKNOWLEDGEMENTS</u>

STATE OF TEXAS	\$ \$
COUNTY OF MIDLAND	§
	trument was acknowledged before me on the 19th day of May, ald, Senior Landman of NEARBURG PRODUCING COMPANY, a Texas of said corporation
NOTARY State o	GASSIE PUBLIC f Texas 1. 11-06-97
STATE OF TEXAS COUNTY OF MIDLAND	\$ \$ \$
by ROBERT G. SHELTON,	was acknowledged before me on the 19th day of May, 1995, as Attorney-in-Fact for NEARBURG EXPLORATION COMPANY, a behalf of said sole proprietorship.
KAYE H. NOTARY State of Comm. Exp.	PUBLIC Texas
STATE OF NEW MEXICO COUNTY OF CHAVES	S S S
	strument was acknowledged before me on the day of
	95, by of
	Notary Public, State of New Mexico
STATE OF OKLAHOMA COUNTY OF TULSA	\$ \$ \$
The foregoing ins	strument was acknowledged before me on the day of
UNIT PETROLEUM COMPANY, corporation.	as of corporation, on behalf of said
	Notary Public, State of Oklahoma
STATE OF TEXAS COUNTY OF MIDLAND	\$ \$ \$
The foregoing ins of, 19	trument was acknowledged before me on this the day of
Nautilus Ventures, II,	95, by, as of a General Partnership, on behalf of such Partnership.
	Notary Public, State of Texas

STATE OF HAWAII	S S	
COUNTY OF	\$	
The foregoing day of	instrument was , 1995, by Ern	acknowledged before me on this theie Bello.
		Notary Public, State of Hawaii
STATE OF HAWAII COUNTY OF HONOLULU	\$ \$ \$	
The foregoing	instrument was	acknowledged before me on this the 315+
day of May		
		Pumela Jean Simon Notary Public, State of Hawaii MYCOMMISSIONEXPIRES: 9-13-95
STATE OF CALIFORNIA	§ §	
COUNTY OF	§	
The foregoing day of	instrument was _, 1995, by J.	acknowledged before me on this theW. Gendron.
		Notary Public, State of California
STATE OF CONNECTICUT	•	
COUNTY OF	S S	
The foregoing day of	instrument was , 1995, by Dav	acknowledged before me on this the
		Notary Public, State of Connecticut
STATE OF TEXAS	§	
COUNTY OF MIDLAND	\$ \$ \$	
	-	acknowledged before me on this the
day of	_, 1995, by Jos	eph R. Hodge.
		Notary Public, State of Texas
STATE OF TEXAS	§ §	
COUNTY OF MIDLAND	§	
The foregoing day of		acknowledged before me on this the

STATE OF CALIFORNIA COUNTY OF	§ § §			
The foregoing day of GOLDEN TESTAMENTARY	instrument was , 1995, by TRUST, on behal	acknowledged before f of such Trust.	me on this the as Trustee of the E. G	; .
		Notary Public, Stat	te of California	
STATE OF HAWAII COUNTY OF		acknowledged before	me on this the	
day of	, 1995, by Isa	ac A. Kawasaki.	me on this the	_
		Notary Public, Stat	te of Hawaii	
STATE OF CALIFORNIA COUNTY OF	S S	acknowledged before	me on this the	
day of	, 1995, by Bet	sy H. Keller.	me on this the	_
		Notary Public, Sta	te of California	
STATE OF CALIFORNIA	\$ \$ \$			
	instrument was	acknowledged before rles Cline Moore.	me on this the	
		Notary Public, Stat	te of California	
STATE OF TEXAS COUNTY OF DALLAS	\$. \$ \$			
	, 1995, by	acknowledged before		ōĒ
•		Notary Public, Stat	ce of Texas	

Notary Public, State of New Mexico

EXHIBIT "F"
NOTICE OF JOINT OPERATING AGREEMENT LIEN,
SECURITY INTERESTS AND FINANCING STATEMENT
PAGE -2-

The original of the Operating Agreement herein referenced, or a copy thereof, is maintained at Operator's office at P. O Box 823085, Dallas, Texas 75382-3085.

This instrument may be executed in multi-counterparts, no one of which need be executed by all parties hereto and the same shall be binding upon those parties, as well as their successors and assigns, who execute same, whether or not all named parties join in execution hereof. Counterparts thus executed shall together constitute but one and the same instrument. In the interest of facilitating, filing or recording this instrument thus executed in multi-counterparts, each executing party hereby authorizes removal of signature and acknowledgement pages and reassembly of the same into a single document composed of one copy of the substantive portions of this instrument attached to multiple, separately executed signature and acknowledgement pages.

This Agreement shall be effective the 1st day of May, 1995.

	OPERATOR
	NEARBURG PRODUCING COMPANY
P. O. Box 823085	Ву:
Dallas, Texas 75382	Joe E. Fitzgerald Type or Print Name
	Title: Senior Landman
	Date: <u>May 19, 1995</u>
	Tax ID or SS No. 74-1666262
	NON-OPERATORS
	NEARBURG EXPLORATION COMPANY
P. O. Box 823085	By: Nobell Cill
Dallas, Texas 75382	Robert G. Shelton Type or Print Name
	Title: Attorney-in-Fact
	Date: <u>May 19, 1995</u>
	Tax ID or SS No. 462-80-5563
ATTEST OR WITNESS	YATES PETROLEUM CORPORATION
	Ву:
	Type or Print Name
	Title
	Date
	Tax ID or SS No
ATTEST OR WITNESS	UNIT PETROLEUM COMPANY
	Ву:
	Type or Print Name
	Title
	Date
	Tax ID or SS No

EXHIBIT "F"
NOTICE OF JOINT OPERATING AGREEMENT LIEN,
SECURITY INTERESTS AND FINANCING STATEMENT
PAGE -3-

ATTEST OR WITNESS	NAUTILUS VENTURES, II, a General Partnership of which Coquina Oil Corporation is General Partner
	Ву:
	Type or Print Name
	Title
	Date
	Tax ID or SS No
ATTEST OR WITNESS	Ernie Bello
	Date
	Tax ID or SS No
ATTEST OR WITNESS	Frances B. Bunn
Barbara L. Breskenrike	Date 5/3/(95
3	
	Tax ID or SS No. 128-32-2264
ATTEST OR WITNESS	J. W. Gendron
	Date
	Tax ID or SS No
	14. 15 61 55 10.
ATTEST OR WITNESS	David Goodnow
	Date
	Tax ID or SS No.
ATTEST OR WITNESS	Joseph R. Hodge
	Date
	Tax ID or SS No
ATTEST OR WITNESS	Sanford J. Hodge, III
	Date
	Tax ID or SS No
ATTEST OR WITNESS	E. H. HOLDEN TESTAMENTARY TRUST
	Ву:
	Type or Print Name
	Title
	Date
	Tax ID or SS No

EXHIBIT "F"
NOTICE OF JOINT OPERATING AGREEMENT LIEN,
SECURITY INTERESTS AND FINANCING STATEMENT
PAGE -4-

ATTEST OR WITNESS	
	Isaac A. Kawasaki
	Date
	Tax ID or SS No
ATTEST OR WITNESS	
	Betsy H. Keller
	Date
	Tax ID or SS No
ATTEST OR WITNESS	
	Charles Cline Moore
	Date
	Tax ID or SS No
ATTEST OR WITNESS	ESTATE OF WILLIAM OLIVER
	Ву:
	Type or Print Name
	Title
	Date
	Tax ID or SS No
ATTEST OR WITNESS	
	Adolph P. Schuman
	Date
	Tax ID or SS No
ATTEST OR WITNESS	SPACE BUILDING CORPORATION
	Ву:
	Type or Print Name
	Title
	Date
	Tax ID or SS No
ATTEST OR WITNESS	
	Fredrick Van Uranken
	Date
	Tax ID or SS No

EXHIBIT "F" NOTICE OF JOINT OPERATING AGREEMEN' SECURITY INTERESTS AND FINANCING S' PAGE -5-	
ATTEST OR WITNESS	YATES EMPLOYEES 87, LTD.
	Ву:
•	
	Type or Print Name
	Title
	Date
	Tax ID or SS No
<u>ACK</u>	<u>NOWLEDGEMENTS</u>
STATE OF TEXAS §	
COUNTY OF MIDLAND §	
The foregoing instrument was 1995, by Joe E. Fitzgerald, Senior I corporation, on behalf of said corporation. KAYE H. GASSIE NOTARY PUBLIC State of Texas Comm. Exp. 11-06-97	acknowledged before me on the 19th day of May, Landman of NEARBURG PRODUCING COMPANY, a Texas poration. Notary Sublic, State of Texas
STATE OF TEXAS §	
COUNTY OF MIDLAND S	
This instrument was acknowled by ROBERT G. SHELTON, as Attorneysole proprietorship, on behalf of KAYE H. GASSIE NOTARY PUBLIC State of Texas Comm. Exp. 11-06-97	adged before me on the 19th day of May, 1995, -in-Fact for NEARBURG EXPLORATION COMPANY, a said sole proprietorship. Aggentation Notary Public, State of Texas
STATE OF NEW MEXICO §	
S COUNTY OF CHAVES S	
-	acknowledged before me on the day of
, 1995, by	as of corporation, on behalf of
said corporation.	corporacion, on behalf of
	Notary Public, State of New Mexico
STATE OF OKLAHOMA §	
COUNTY OF TULSA §	
The foregoing instrument was	acknowledged before me on the day of
UNIT PETROLEUM COMPANY, a corporation.	as of of corporation, on behalf of said

EXHIBIT "F" NOTICE OF JOINT OPERATING AGREEMENT SECURITY INTERESTS AND FINANCING STA PAGE -6-	LIEN, ATEMENT
STATE OF TEXAS	
COUNTY OF MIDLAND §	
The foregoing instrument was a of, 1995, by	cknowledged before me on this the day of thership, on behalf of such Partnership.
	Notary Public, State of Texas
STATE OF HAWAII \$	
COUNTY OF \$	
	acknowledged before me on this theie Bello.
	Notary Public, State of Hawaii
STATE OF HAWAII COUNTY OF HONOLVLY The foregoing instrument was a day of May, 1995, by Fran	acknowledged before me on this the 315+ nces B. Bunn. TAMELA JEM SIMON Notary Public, State of Hawaii MY COMMISSION EXPIRES: 9-13 95
STATE OF CALIFORNIA \$ SCOUNTY OF \$ The foregoing instrument was a day of, 1995, by J. W	Acknowledged before me on this the
STATE OF CONNECTICUT \$ COUNTY OF \$	
The foregoing instrument was a day of, 1995, by David	acknowledged before me on this the

	RATING AGREEMENT LIEN, AND FINANCING STATEMENT
STATE OF TEXAS COUNTY OF MIDLAND	\$ \$ \$
The foregoing	instrument was acknowledged before me on this the, 1995, by Joseph R. Hodge.
	Notary Public, State of Texas
STATE OF TEXAS COUNTY OF MIDLAND	\$ \$ \$
The foregoing day of	instrument was acknowledged before me on this the, 1995, by Sanford J. Hodge.
	Notary Public, State of Texas
STATE OF CALIFORNIA COUNTY OF The foregoing day of GOLDEN TESTAMENTARY	\$ \$ \$ instrument was acknowledged before me on this the , 1995, by, as Trustee of the E. G. TRUST, on behalf of such Trust. Notary Public, State of California
STATE OF HAWAII COUNTY OF The foregoing day of	\$ \$ \$ instrument was acknowledged before me on this the, 1995, by Isaac A. Kawasaki. Notary Public, State of Hawaii
STATE OF CALIFORNIA COUNTY OF	\$ \$ \$
The foregoing day of	instrument was acknowledged before me on this the, 1995, by Betsy H. Keller.

EXHIBIT "F" NOTICE OF JOINT OPERATION SECURITY INTERESTS AND PAGE -8-	G AGREEMENT LIEN, INANCING STATEMENT	
STATE OF CALIFORNIA	\$ \$	
COUNTY OF	S	
The foregoing ins day of,	rument was acknowledged b 995, by Charles Cline Moo	efore me on this the
	Notary Public	, State of California
STATE OF TEXAS COUNTY OF DALLAS The foregoing ins	§ § § rument was acknowledged k	efore me on this the
day of , 1 the Estate of William O	95, by	, asof
	Notary Public	, State of Texas
STATE OF CALIFORNIA COUNTY OF The foregoing ins day of,	S S S rument was acknowledged b 995, by Adolph P. Schuman Notary Public	efore me on this the , State of California
STATE OF MASSACHUSETTS	S	
COUNTY OF	§ §	
The foregoing ins	rument was acknowledged b	efore me on the day of
SPACE BUILDING CORPORAT said corporation.	ON, a	as of corporation, on behalf of
	Notare Dubli-	, State of Massachusetts
	Notaly Public	, State of Massachusetts
STATE OF NEW YORK	\$ \$	
COUNTY OF NEW YORK	\$ \$	
The foregoing instant day of,	rument was acknowledged b 995, by Fredrick Van Uran	efore me on this theken.

EXHIBIT "F"
NOTICE OF JOINT OPERATING AGREEMENT LIEN,
SECURITY INTERESTS AND FINANCING STATEMENT
PAGE -9-

STATE OF NEW MEXICO	\$				
COUNTY OF	§ 6				
	3				
		acknowledged be		this the	
day of YATES EMPLOYEES 8	, 1995, by		, as _ , on	behalf o	of such
	,, 215., u		,	Denail (JI BUCII

Notary Public, State of New Mexico

List of wells proposed by Yates to Nearburg et. al. from February 23, 1995 to March '9, 1995.

- 1) Ross E. G. Com #14
- Rodke "AOY" Com #1 2)
- 3) Aspden "AOH" Federal Com #2
- 4) Foster Fee 31 Com #1
- 5) B&B #4
- 6) B&B #5
- 7) B&B #6
- 8) Ross Ranch #4
- 9) Ross Ranch #3
- 10) Boyd X #7
- 11) Boyd X #6
- 12) Tackitt #3
- 13) Tackitt #4
- 14) Aspden "AOH" Federal Com #3
- 15) Patriot "AIZ" #7
- 16) Daggar Draw 31 Federal #8
- Ross "EG" Federal Com #15 17)
- Patriot "AIZ" #6 18)
- Cutter "APC" #1 19)
- 20) Big Walt 2 State #4.
- 21) B&B #11
- 22) B&B #8

Floating Date. August 10, 1333

BEFORE THE OIL CONSERVATION DIVISION


Case No. 11311 Exhibit No. Submitted By:

Nearburg Exploration Company Hanring Date: Aviation 10 1005

Page -2-

List of wells proposed by Yates to Nearburg et. al. between February 23, 1995 and March 9, 1995, continued.

- 23) B&B #2
- 24) B&B #9
- 25) B&B #7
- 26) Voight "AJD #1; Rework
- 27) B&B #3
- 28) Hinkle "ALD" #4
- 29) Patriot "AIZ" #10
- 30) Patriot "AIZ" #12
- 31) Patriot "AIZ" #9
- 32) Patriot "AIZ" #8
- 33) Patriot "AIZ" #11
- 34) Amole "AMM" Com State
- 35) Vann "APD" #1
- 36) Hinkle "ALD" #3
- 37) Boyd X State Com #9
- 38) Boyd X State Com #8
- 39) Hooper "AMP" Com #4
 C:\wordw in\bob\38wellex.doc





105 SOUTH FOURTH STREET ARTESIA, NEW MEXICO 88210 TELEPHONE (505) 748-1471

S. P. YATES
CHAIRMAN OF THE BOAPD
JOHN A. YATES
PRESIDENT
PEYTON YATES
EXECUTIVE VICE PRESIDENT
RANDY G. PATTERSON
SECRETARY
DENNIS G. KINSEY
TREASURER

February 23, 1995

FEB 27 1995

To:

Working Interest Owners Address List Attached

Re:

Ross EG Com. #14

Township 19 South, Range 25 East

Section 21: NE/4

Eddy County, New Mexico

Gentlemen:

Pursuant to Nearburg's request and our concerns about the Alto AOL Com. #1 location being between two SWD wells, Yates Petroleum Corporation is proposing the Ross EG Com. #14 at a location of 660' FNL and 1980' FEL of Section 21-T19S-R25E to test the Canyon formation. Enclosed are two (2) copies of an Authority for Expenditure for your review.

We will be furnishing you in the near future with a revised page 4 and Exhibit A to the August 23, 1994 Operating Agreement to reflect the new proposal.

If the AFE is acceptable and you would like to participate in the drilling of this well, please sign and return one (1) executed copy of the AFE to our office.

Thank you.

Very truly yours,

YATES PETROLEUM CORPORATION

Melea Maurita Mecca Mauritsen

Landman

MM:dke enclosure(s)

MARTIN YATES, III 1912 - 1985 FRANK W. YATES 1936 - 1986



105 SOUTH FOURTH STREET

ARTESIA, NEW MEXICO 88210

TELEPHONE (505) 748-1471

March 3, 1995

Nearburg Exploration Company 3300 North "A" Street Building 2, Suite 120 Midland, Texas 79705

Attention: Mr. Bob Shelton

Re: B&B #5

Section 22-T19S-R25E Eddy County, New Mexico

Gentlemen:

Pursuant to the Operating Agreement covering the captioned acreage, Yates Petroleum Corporation proposes the drilling of the captioned well. The proposed footage location is 660' FNL and 1980' FWL of Section 22-T19S-R25E to test the Canyon formation. Authority for Expenditure costs for the 8300' test are \$253,700 dry hole and \$685,700 completed. Enclosed for your review are two (2) copies of the detailed AFE.

Please indicate your election to join by signing and returning one copy of the AFE to our office.

Thank you.

Very truly yours,

YATES PETROLEUM CORPORATION

Randy G. Patterson Land Manager


RGP/mw

Enclosures

S. P. VATES
CHAIRMAN OF THE BOARD
JOHN A. YATES
PRESIDENT
PEYTON YATES

EXECUTIVE VICE PRESIDENT
RANDY G. PATTERSON
SECRETARY

DENNIS G. KINSEY TREASURER



MARTIN YATES, III 1912 - 1985 FRANK W. YATES 1936 - 1986



105 SOUTH FOURTH STREET
ARTESIA, NEW MEXICO 88210
TELEPHONE (505) 748-1471

March 3, 1995

Nearburg Exploration Company 3300 North "A" Street Building 2, Suite 120 Midland, Texas 79705

Attention: Mr. Bob Shelton

Re: B&B #6

Section 22-T19S-R25E Eddy County, New Mexico

Gentlemen:

Pursuant to the Operating Agreement covering the captioned acreage, Yales Petroleum Corporation proposes the drilling of the captioned well. The proposed footage location is 1980' FNL and 1980' FWL of Section 22-T19S-R25E to test the Canyon formation. Authority for Expenditure costs for the 8300' test are \$253,700 dry hole and \$685,700 completed. Enclosed for your review are two (2) copies of the detailed AFE.

Please indicate your election to join by signing and returning one copy of the AFE to our office.

Thank you.

Very truly yours,

YATES PETROLEUM CORPORATION

Randy G. Patterson Land Manager

RGP/mw

Enclosures

S. P. YATES
CHAIRMAN OF THE BOARD
JOHN A. YATES
PRESIDENT
PEYTON YATES
EXECUTIVE VICE PRESIDENT
RANDY G. PATTERSON
SECRETARY
DENNIS G. KINSEY
TREASURER



S. P. YATES
CHAIRMAN OF THE BOARD
JOHN A. YATES


PRESIDENT

PEYTON YATES

EXECUTIVE VICE PRESIDENT

RANDY G. PATTERSON SECRETARY

DENNIS G. KINSEY





105 SOUTH FOURTH STREET ARTESIA, NEW MEXICO 88210

· TELEPHONE (505) 748-1471

March 3, 1995

MAR - 6 1995

Nearburg Exploration Company 3300 North "A" Street Building 2, Suite 120 Midland, Texas 79705

Attention: Mr. Bob Shelton

Re: Ross Ranch #4

Section 22-T19S-R25E Eddy County, New Mexico

Gentlemen:

Pursuant to the Operating Agreement covering the captioned acreage, Yates Petroleum Corporation proposes the drilling of the captioned well. The proposed footage location is 660' FSL and 660' FWL of Section 22-T19S-R25E to test the Canyon formation. Authority for Expenditure costs for the 8300' test are \$253,700 dry hole and \$685,700 completed. Enclosed for your review are two (2) copies of the detailed AFE.

Please indicate your election to join by signing and returning one copy of the AFE to our office.

Thank you.

Very truly yours,

YATES PETROLEUM CORPORATION

Randy G. Patterson Land Manager

RGP/mw

Enclosures





105 SOUTH FOURTH STREET ARTESIA, NEW MEXICO 88210

TELEPHONE (505) 748-1471

March 3, 1995

Nearburg Exploration Company 3300 North "A" Street Building 2, Suite 120 Midland, Texas 79705

Attention: Mr. Bob Shelton

966 9 - 80W

Ross Ranch #3
Socilor 22 T105 P255

S. P. YATES CHAIRMAN OF THE BOARD JOHN A. YATES

PRESIDENT

PEYTON YATES

EXECUTIVE VICE PRESIDENT
RANDY G. PATTERSON
SECRETARY

DENNIS G. KINSEY
TREASURER

Re:

Section 22-T19S-R25E
Eddy County, New Mexico

Gentlemen:

Pursuant to the Operating Agreement covering the captioned acreage, Yates Petroleum Corporation proposes the drilling of the captioned well. The proposed footage location is 660' FNL and 660' FWL of Section 22-T19S-R25E to test the Canyon formation. Authority for Expenditure costs for the 8300' test are \$253,700 dry hole and \$595,700 completed. Enclosed for your review are two (2) copies of the detailed AFE.

Please indicate your election to join by signing and returning one copy of the AFE to our office.

Thank you.

Very truly yours,

YATES PETROLEUM CORPORATION

Randy G. Patterson Land Manager

RGP/mw

S. P. YATES CHAIRMAN OF THE BOARD JOHN A. YATES

PRESIDENT

PEYTON YATES

EXECUTIVE VICE PRESIDENT

RANDY G. PATTERSON SECRETARY

DENNIS G. KINSEY

MARTIN YATES, III 1912 - 1985 FRANK W. YATES 1936 - 1986



105 SOUTH FOURTH STREET ARTESIA, NEW MEXICO 88210 TELEPHONE (505) 748-1471

March 3, 1995

Nearburg Exploration Company 3300 North "A" Street Building 2, Suite 120 Midland, Texas 79705

Attention: Mr. Bob Shelton

WAR - 6 1995

Re:

Boyd X #7

Section 29-T19S-R25E Eddy County, New Mexico

Gentlemen:

Pursuant to the Operating Agreement covering the captioned acreage, Yates Petroleum Corporation proposes the drilling of the captioned well. The proposed footage location is 660' FSL and 660' FEL of Section 29-T19S-R25E to test the Canyon formation. Authority for Expenditure costs for the 8300' test are \$253,700 dry hole and \$595,700 completed. Enclosed for your review are two (2) copies of the detailed AFE.

Please indicate your election to join by signing and returning one copy of the AFE to our office.

Thank you.

Very truly yours,

YATES PETROLEUM CORPORATION

Randy G. Patterson Land Manager

RGP/mw

11

S. P. YATES CHAIRMAN OF THE BOARD JOHN A. YATES

PRESIDENT

PEYTON YATES

EXECUTIVE VICE PRESIDENT RANDY G. PATTERSON

MARTIN YATES, III 1912 - 1985 FRANK W. YATES 1936 - 1986



105 SOUTH FOURTH STREET
ARTESIA, NEW MEXICO 88210

TELEPHONE (505) 748-1471

March 3, 1995

DENNIS G. KINSEY
TREASURER

MAR - 6 1995

Nearburg Exploration Company 3300 North "A" Street Building 2, Suite 120 Midland, Texas 79705

Attention: Mr. Bob Shelton

Re:

Boyd X #6

Section 29-T19S-R25E Eddy County, New Mexico

Gentlemen:

Pursuant to the Operating Agreement covering the captioned acreage, Yates Petroleum Corporation proposes the drilling of the captioned well. The proposed footage location is 660' FSL and 1980' FEL of Section 29-T19S-R25E to test the Canyon formation. Authority for Expenditure costs for the 8300' test are \$253,700 dry hole and \$595,700 completed. Enclosed for your review are two (2) copies of the detailed AFE.

Please indicate your election to join by signing and returning one copy of the AFE to our office.

Thank you.

Very truly yours,

YATES PETROLEUM CORPORATION

Randy G. Patterson Land Manager

RGP/mw

S. P. YATES CHAIRMAN OF THE BOARD JOHN A. YATES


PRESIDENT

PEYTON YATES

EXECUTIVE VICE PRESIDENT

RANDY G. PATTERSON SECRETARY

DENNIS G. KINSEY TREASURER





105 SOUTH FOURTH STREET
ARTESIA, NEW MEXICO 88210
TELEPHONE (505) 748-1471

March 3, 1995

Nearburg Exploration Company 3300 North "A" Street Building 2, Suite 120 Midland, Texas 79705

Attention: Mr. Bob Shelton

MAR - 6 1995

Re:

Tackitt AOT #3

Section 28-T19S-R25E Eddy County, New Mexico

Gentlemen:

Pursuant to the Operating Agreement covering the captioned acreage, Yates Petroleum Corporation proposes the drilling of the captioned well. The proposed footage location is 660' FSL and 1980' FEL of Section 28-T19S-R25E to test the Canyon formation. Authority for Expenditure costs for the 8300' test are \$253,700 dry hole and \$595,700 completed. Enclosed for your review are two (2) copies of the detailed AFE.

Please indicate your election to join by signing and returning one copy of the AFE to our office.


Thank you.

Very truly yours,

YATES PETROLEUM CORPORATION

Rándy G. Patterson Land Manager

RGP/mw





105 SOUTH FOURTH STREET ARTESIA, NEW MEXICO88210

TELEPHONE (505) 748-1471

March 3, 1995

Nearburg Exploration Company 3300 North "A" Street Building 2, Suite 120 Midland, Texas 79705

Attention: Mr. Bob Shelton

Re: Tackitt AOT #4

> Section 28-T19S-R25E **Eddy County, New Mexico**



Pursuant to the Operating Agreement covering the captioned acreage, Yates Petroleum Corporation proposes the drilling of the captioned well. The proposed footage location is 660' FSL and 660' FEL of Section 28-T19S-R25E to test the Canyon formation. Authority for Expenditure costs for the 8300' test are \$253,700 dry hole and \$595,700 completed. Enclosed for your review are two (2) copies of the detailed AFE.

Please indicate your election to join by signing and returning one copy of the AFE to our office.

Thank you.

Very truly yours,

YATES PETROLEUM CORPORATION

Randy G. Patterson Land Manager

RGP/mw

Enclosures



S. P. YATES CHAIRMAN OF THE BOARD JOHN A. YATES

PRESIDENT

PEYTON YATES

EXECUTIVE VICE PRESIDENT

RANDY G. PATTERSON

DENNIS G. KINSEY TREASURER





S. P. YATES CHAIRMAN OF THE BOARD JOHN A. YATES PRESIDENT

PEYTON YATES
EXECUTIVE VICE PRESIDENT
RANDY G. PATTERSON

DENNIS G. KINSEY

105 SOUTH FOURTH STREET
ARTESIA, NEW MEXICO 88210

TELEPHONE (505) 748-1471

March 6, 1995

CERTIFIED MAIL
RETURN RECEIPT REQUESTED

TO WORKING INTEREST OWNERS ADDRESSEE LIST ATTACHED

RE: Aspden "AOH" Federal Com #3

Township 19 South, Range 25 East

Section 29: NW/4

Eddy County, New Mexico

Gentlemen:

Pursuant to the Operating Agreement covering the captioned acreage, Yates Petroleum Corporation proposes the drilling of the captioned well at a location 1,980' FNL and 1,980' FWL of Section 29, T19S-R25E to a depth of 8,300' to test the Canyon formation. Authority for Expenditure costs for the 8,300' test are \$238,745 dry hole and \$508,745 completed. We invite you to join with us in drilling this well. Enclosed for your consideration are two copies of the detailed AFE.

If satisfactory, please indicate your election to join by signing and returning one copy of the AFE to our office.

Thank you.

Very truly yours,

YATES PETROLEUM CORPORATION

Randy G. Patterson

Land Manager

RGP/dep Encl. MARTIN YATES, III 1912 - 1985 FRANK W. YATES 1936 - 1986



105 SOUTH FOURTH STREET ARTESIA, NEW MEXICO 88210

PRESIDENT
PEYTON YATES
EXECUTIVE VICE PRESIDENT
RANDY G. PATTERSON
SECRETARY
DENNIS G. KINSEY
TREASURER

JOHN A. YATES

TELEPHONE (505) 748-1

March 6, 1995

MAR - 8 1995

To: Working Interest Owners Addressee List Attached

Re: Patriot AIZ #7

Township 19 South, Range 25 East

Section 21: SE/4

Eddy County, New Mexico

Gentlemen:

Pursuant to the Operating Agreement covering the captioned acreage, Yates Petroleum Corporation proposes the drilling of the captioned well. The proposed footage location is 1980' FSL and 1980' FEL of Section 21-T19S-R25E to test the Canyon formation. Authority for Expenditure costs for the 8300' test are \$253,700 dry hole and \$595,700.00 completed. Enclosed for your review are two (2) copies of the detailed AFE.

Please indicate your election to join by signing and returning one copy of the AFE to our office.


Thank you.

Very truly yours,

YATES PETROLEUM CORPORATION

Randy G. Patterson Land Manager

RGP:de enclosure(s)





105 SOUTH FOURTH STREET ARTESIA, NEW MEXICO 88210

TELEPHONE (505) 748-1471

March 7, 1995

S. P. YATES
CHAIRMAN OF THE BOARD
JOHN A. YATES
PRESIDENT
PEYTON YATES
EXECUTIVE VICE PRESIDENT
RANDY G. PATTERSON
SECRETARY
DENNIS G. KINSEY

TREASURER

MAR - 8 1995

Attention: Bob Shelton

Nearburg Exploration Company

3300 North "A" Street Building 2, Suite 120 Midland, Texas 79705 Attention: District Manager Conoco, Inc. 10 Desta Drive, Suite 100 West Midland, TX 79705-4500

CERTIFIED MAIL
RETURN RECEIPT REQUESTED

RE:

Dagger Draw 31 Federal #8

Township 19 South, Range 25 East, NMPM

Section 31: NE/4

Eddy County, New Mexico

Gentlemen:

Pursuant to that certain Operating Agreement dated March 8, 1991, Yates Petroleum Corporation proposes the drilling of the captioned at a location of 1980' FNL and 1980' FEL of Section 31, Township 19 South, Range 25 East. Approximate Authority for Expenditure costs for the 8,300' Canyon test are \$253,700 dry hole and \$685,700 completed.

Enclosed for your review are two (2) copies of the AFE. If this meets with your approval, please execute and timely return one (1) copy to our office if you desire to join and drill.

Thank you.

Very truly yours,

YATES PETROLEUM CORPORATION

Randy G. Patterson Land Manager

RGP/jrw Enclosures MARTIN YATES, III 1912 - 1985 FRANK W. YATES 1936 - 1986



JOHN A. YATES
PRESIDENT
PEYTON YATES
EXECUTIVE VICE PRESIDENT
RANDY G. PATTERSON
SECRETARY

DENNIS G. KINSEY
TREASURER

105 SOUTH FOURTH STREET

ARTESIA, NEW MEXICO 88210

TELEPHONE (505) 748-1471

March 7, 1995

MAR - 8 1995

CERTIFIED MAIL
RETURN RECEIPT REQUESTED

TO WORKING INTEREST OWNERS
ADDRESSEE LIST ATTACHED

RE: Ross "EG" Federal Com #15

Township 19 South, Range 25 East

Section 20: NE/4

Eddy County, New Mexico

Gentlemen:

Pursuant to the Operating Agreement covering the captioned acreage, Yates Petroleum Corporation proposes the drilling of the captioned well at a location 860' FNL and 1,780' FEL of Section 20, T19S-R25E to a depth of 8,300' to test the Canyon formation. Authority for Expenditure costs for the 8,300' test are \$253,700 dry hole and \$595,700 completed. We invite you to join with us in drilling this well. Enclosed for your consideration are two copies of the detailed AFE.

If satisfactory, please indicate your election to join by signing and returning one copy of the AFE to our office.

Thank you.

Very truly yours,

YATES PETROLEUM CORPORATION

Randy G. Patterson

Land Manager

a ca la elan.

RGP/dep Encl.

S. P. YATES CHAIRMAN OF THE BOARD

JOHN A. YATES

PRESIDENT
PEYTON YATES

EXECUTIVE VICE PRESIDENT

RANDY G. PATTERSON

DENNIS G. KINSEY TREASURER

MARTIN YATES, III 1912 - 1985 FRANK W. YATES 1936 - 1986



105 SOUTH FOURTH STREET ARTESIA, NEW MEXICO 88210

TELEPHONE (505) 748-1471

March 6, 1995

MAR - 8 1995

To: Working Interest Owners Addressee List Attached

Re: Patriot AIZ #6

Township 19 South, Range 25 East

Section 21: SE/4

Eddy County, New Mexico

Gentlemen:

Pursuant to the Operating Agreement covering the captioned acreage, Yates Petroleum Corporation proposes the drilling of the captioned well. The proposed footage location is 1980' FSL and 660' FEL of Section 21-T19S-R25E to test the Canyon formation. Authority for Expenditure costs for the 8300' test are \$253,700 dry hole and \$595,700.00 completed. Enclosed for your review are two (2) copies of the detailed AFE.

Please indicate your election to join by signing and returning one copy of the AFE to our office.


Thank you.

Very truly yours,

YATES PETROLEUM CORPORATION

Randy G. Patterson Land Manager

RGP:de enclosure(s)





S. P. YATES
CHAIRMAN OF THE BOARD
JOHN A. YATES
PRESIDENT

PEYTON YATES EXECUTIVE VICE PRESIDENT RANDY G. PATTERSON

DENNIS G. KINSEY

105 SOUTH FOURTH STREET
ARTESIA, NEW MEXICO 882

TELEPHONE (505) 748-1471

U____

CERTIFIED MAIL
RETURN RECEIPT REQUEST

TO WORKING INTEREST OWNERS ADDRESSEE LIST ATTACHED

RE: Hooper "AMP" Com #4

Township 19 South, Range 25 East

Section 20: NE/4

Eddy County, New Mexico

Gentlemen:

March 7, 1995

By letter dated March 1, 1995 we received Nearburg's proposal for the drilling of a well at a location 660' FNL and 660' FEL of Section 20, T19S-R25E. Pursuant to the Operating Agreement covering the captioned acreage, Yates Petroleum Corporation, as operator, hereby proposes the drilling of the captioned well at a location 660' FNL and 660' FEL of Section 20, T19S-R25E to a depth of 8,300' to test the Canyon formation. Authority for Expenditure costs for the 8,300' test are \$253,700 dry hole and \$595,700 completed. We invite you to join with us in drilling this well. Enclosed for your consideration are two copies of the detailed AFE.

If satisfactory, please indicate your election to join by signing and returning one copy of the AFE to our office.

Thank you.

Very truly yours,

YATES PETROLEUM CORPORATION

Randy G. Patterson Land Manager

RGP/dep Encl.

JOHN A. YATES
PRESIDENT

PEYTON YATES

EXECUTIVE VICE PRESIDENT RANDY G. PATTERSON

DENNIS G. KINSEY TREASURER

MARTIN YATES, III 1912 - 1985 FRANK W. YATES 1936 - 1986



105 SOUTH FOURTH STREET ARTESIA, NEW MEXICO 88210

TELEPHONE (505) 748-1471

March 6, 1995

MAR - 8 locs

To:

Working Interest Owners Addressee List Attached

Re:

Cutter APC #1

Township 19 South, Range 25 East

Section 21: SE/4

Eddy County, New Mexico

Gentlemen:

Pursuant to the Operating Agreement covering the captioned acreage, Yates Petroleum Corporation proposes the drilling of the captioned well. The proposed footage location is 660' FSL and 660' FEL of Section 21-T19S-R25E to test the Canyon formation. Authority for Expenditure costs for the 8300' test are \$253,700 dry hole and \$685,700.00 completed. Enclosed for your review are two (2) copies of the detailed AFE.

Please indicate your election to join by signing and returning one copy of the AFE to our office.

Thank you.

Very truly yours,

YATES PETROLEUM CORPORATION

Randy G. Patterson

Land Manager

RGP:de enclosure(s)

MARTIN YATES, III . 1912 - 1985 FRANK W. YATES 1936 - 1986



105 SOUTH FOURTH STREET
ARTESIA, NEW MEXICO 88210
TELEPHONE (505) 748-1471


CHAIRMAN OF THE BOARD
JOHN A. YATES
PRESIDENT
PEYTON YATES
EXECUTIVE VICE PRESIDENT
RANDY G. PATTERSON
SECRETARY
DENNIS G. KINSEY
TREASURER

S. P. YATES

10

March 9, 1995

Nearburg Exploration Company 3300 North 'A' Street Bldg 2 Suite 120 Midland, Texas 79705 CERTIFIED MAIL
RETURN RECEIPT REQUESTED



RE: Big Walt 2 State Com #4

<u>Township 22 South, Range 24 East</u>

Section 2: E/2

Eddy County, New Mexico

Gentlemen:

Yates Petroleum Corporation proposes drilling the Big Walt 2 State Com #4 well to a depth of 8,800' to test the Canyon formation at a location 1,980' FNL and 660' FEL of Section 2, T22S-R24E, Eddy County, New Mexico. Estimated costs for drilling this test are \$408,800 dry hole and \$832,600 completed. An Authority for Expenditure in duplicate is enclosed for your consideration. We invite you to join with us in drilling this well.

If satisfactory, please sign and return one copy of the enclosed AFE.

Thank you.

Very truly yours,

YATES PETROLEUM CORPORATION

Randy G. Patterson

Land Manager

RGP/dep Encl.

LARGE FORMAT EXHIBIT HAS BEEN REMOVED AND IS LOCATED IN THE NEXT FILE