

DISTRICT I P.C. Box 1980, Hobbs, NM 88240

State of New Mexico

Energy, Minerals and Natural Resources Department

Form C-102
Revised February 10, 1994
Instruction on back
Submit to Appropriate District Office

o Appropriate District Office State Lease - 4 Copies Fee Lease - 3 Copies

DISTRICT II P.O. Drawer DD, Artesia, NM 88210

DISTRICT III 1000 Rio Brazos Rd., Aztec, NM 87410

OIL CONSERVATION DIVISION

P.O. Box 2088 Santa Fe, New Mexico 87504-2088

☐ AMENDED REPORT

WELL LOCATION AND ACREAGE DEDICATION PLAT

API Nu	Pool Code			Pool Name KING WOLFCAMP, PENN. AND DEVONIAN							
Property Code			Property Name LOWE 25						Well Number		
OGRID No.			SULLIVAN	N AND (ator Nam	PROGRAM I	L.L.C.		Elevation 3859	
Surface Location											
UL or lot No. S	Section 25	Township 13 S	Range 37 E			m the	North/South line	Feet from the	East/West line WEST	County	
Bottom Hole Location If Different From Surface											
UL or lot No. Se	o. Section Township Range Lot Idn Feet from the			North/South line	East/West line	County					
E	25	13 S	37 E		220)5	NORTH	100	WEST	LEA	
Dedicated Acres											
NO ALLOWABLE WILL BE ASSIGNED TO THIS COMPLETION UNTIL ALL INTERESTS HAVE BEEN CONSOLIDATED OR A NON-STANDARD UNIT HAS BEEN APPROVED BY THE DIVISION											
2105						- + -		R CERTIFICATION certify the the information is true and complete to the ledge and belief. EIDSON CERTIFICATION			
Sulliva	M CON	EXAMINER OF SERVATION EXHIBIT NO	DIVISION				a N	I hereby certify on this plat we actual surveys supervison, an correct to th Date Surveys Signature to Protessional	that the well locates plotted from field made by me or defended that the same is a best of my believe of the same is a best of my believe of the same of the same is a best of t	ion shown d notes of under my true and f. MST MST 6-13-95	

District I PO Box 1980, Hobbs, NM 88241-1980 District II PO Drawer DD, Artesia, NM 88211-0719 District III

OIL CONSERVATION DIVISION PO Box 2088 Santa Fe, NM 87504-2088

State of New Mexico
Energy, Minerals & Natural Resources Department

Form C-101
Revised February 10, 1994
Instructions on back
Submit to Appropriate District Office
State Lease - 6 Copies
Fee Lease - 5 Copies

District III

1000 Rio Brazos Rd., Aztec, NM 87410

District IV

PO Box 2088, Santa Fe, NM 87504-2088

MAMENDED REPORT

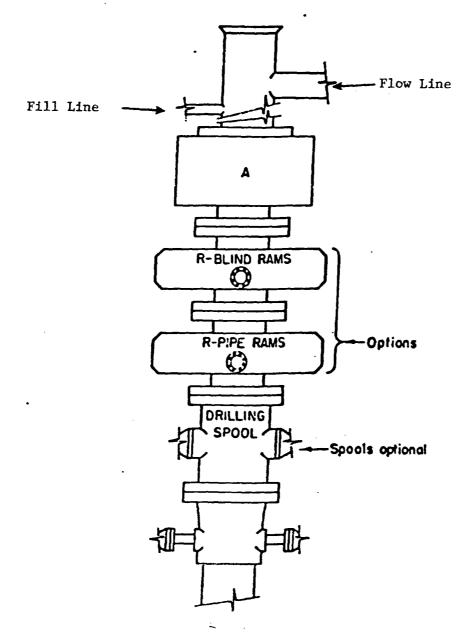
APPLICA	TION	FOR PE	RMIT '	TO DRI	LL, RE-EN	ITER, DEI	EPEI	N, PLUGBA	ACK,	OR AI	DD A ZONE		
Operator Name and Address. SULLIVAN & COMPANY 3D PROGRAM I L.L.C. 3031 1st PLACE TOWER 15 EAST 5th STREET										¹ OGRID Number			
		OMA 741			,	ATT: MARC GARRETT				'API Number 30 - 0 25 - 33 00 2			
⁴ Property Code						⁵ Property Name					' Well No.		
			L	OWE "25					l_	1			
,	, .		ce Location					,					
UL or lot no.	Section	Township	Range	Lot Ida	Feet from the			East/West line		Lea			
·B· &	25	13S	37E	<u> </u>	2105'	North			West		Lea		
8 Proposed Bottom Hole Location If Different From Surface [III. or lot no. Section Township Range Lot Idn Feet from the North/South line Feet from the East/West line County													
UL or lot no.	Section 25	Township 13S	Range 37E	Lot Idn	Feet from the 2205'	North/South North	and a	Feet from the 100'			Lea		
	*Proposed Pool 1												
King-	Devoni	Lan	359	910		<u> </u>							
" Work Type Code " Well Typ			e Code	¹³ Cabl	e/Rotary 14		Lease Type Code		15 Ground Level Elevation				
N			0			R		P		3859			
" Mu		⁷ Proposed	Depth	" For	metios		" Contractor		²⁶ Spud Date				
					Devonian		NORTON			6/28/95			
			21	Propose	ed Casing a	and Cement	Pro	ogram					
	Hole Size				ig weight/foot		Setting Depth		Sacks of Cement				
	17½"		13 3/8"		48#			425 Sx.			TOXICUIOCC		
12½"		8 5/8"		32#	 		46501		1190 Sx. "C" 235 Sx. "H"		3220200		
7 7/8"		3%	5½" 17		& 201F	12600'	J0' 235 Sx		H"				
· · · · · · · · · · · · · · · · · · ·		 		- 	· , · · · · · · · · · · · · · · · · · ·			_					
" Describe the	proposed p	rograms. If the	is application	on is to DEE	PEN or PLUG B	ACK give the date	on th	e present producti	YE 20 0e i	nd propose	d new productive		
l. Dr: wit	i11 17 th 425	hole Sx. Cla	to 400	0' run " plus	additives	00" of 13 , circula	te c	3" H-40 48; sement to s	surfa	ce.			
wit	th 940	Sx. Cla	ass "C	" light		lus addit		/8" J-55 32 s tail in v			. Cement Class "C"		
But	t. cs	g. Cemer	nt with	h 235 S	x. Class			½" N-80 1; us additiv			&C and ment 12000		
²³ I hereby certify that the information given above is true and complete to the best of my knowledge and belief.						OIL CONSERVATION DIVISION							
Signature:	<u> 7</u>	ca	Approved by: Orig. Signed by										
Printed name:	Janica	1	Title: Geologist										
Tide: Agent						Approval Date: JUN 2 7 1995 Expiration Date:							
Date: 06	11/. /05		Phone:	202 2111	,	Conditions of Approval :							

Attached 12

BEFORE EXAMINER CATANACH

OIL CONSERVATION DIVISION

Sold on Exhibit NO.



ARRANGEMENT SRRA

11" 900 Series 3000 PSI WP Post Office Box 866937 · Plano · Texas · 75086-6937 · (214) 867-2575 · Fax (214) 867-6745

May 5, 1995

Mr. C. Robert Crawford BTA Oil Producers 104 S. Pecos Midland, TX 79701

RE: WAIVER

Unorthodox Well Locations W/2 Sec. 25 and E/2 Sec. 26 T-13-S, R-37-E, N.M.P.M. Lea County, New Mexico

Dear Bob:

Bahlburg Exploration, Inc. plans to seek approval from the New Mexico Oil Conservation Division for one or more unorthodox well locations in the King Field Devonian and Wolfcamp pools. As we have discussed, our recent 3-D seismic survey over the referenced acreage has identified a structure which lies directly under the section line between sections 25 and 26, T13S, R37E. We intend to drill one or more well locations which would most likely be closer than the minimum 330 ft. distance from the section line. This seems to be the only prudent approach to testing and developing the identified structure. As an offset leasehold owner to any such unorthodox well location we respectfully request your agreement to waive your right to object or protest to the application(s) of Bahlburg Exploration, Inc. (or designated successor operator) seeking approval of such unorthodox wellbore locations for any wells drilled on the referenced lands.

If you agree to waive your right to object and protest to our application seeking approval for an unorthodox well location(s) for any wells drilled on the referenced lands, please so indicate your acceptance and approval by executing this letter in the space provided below and returning one (1) copy to the undersigned at your earliest convenience.

BEFORE EXAMINER STATE

OIL CONSERVATION DIVISION

Very truly yours,

BAHLBURG EXPLORATION, INC.

Sullivan EXHIBIT NO. 5

CASE NO. 11319

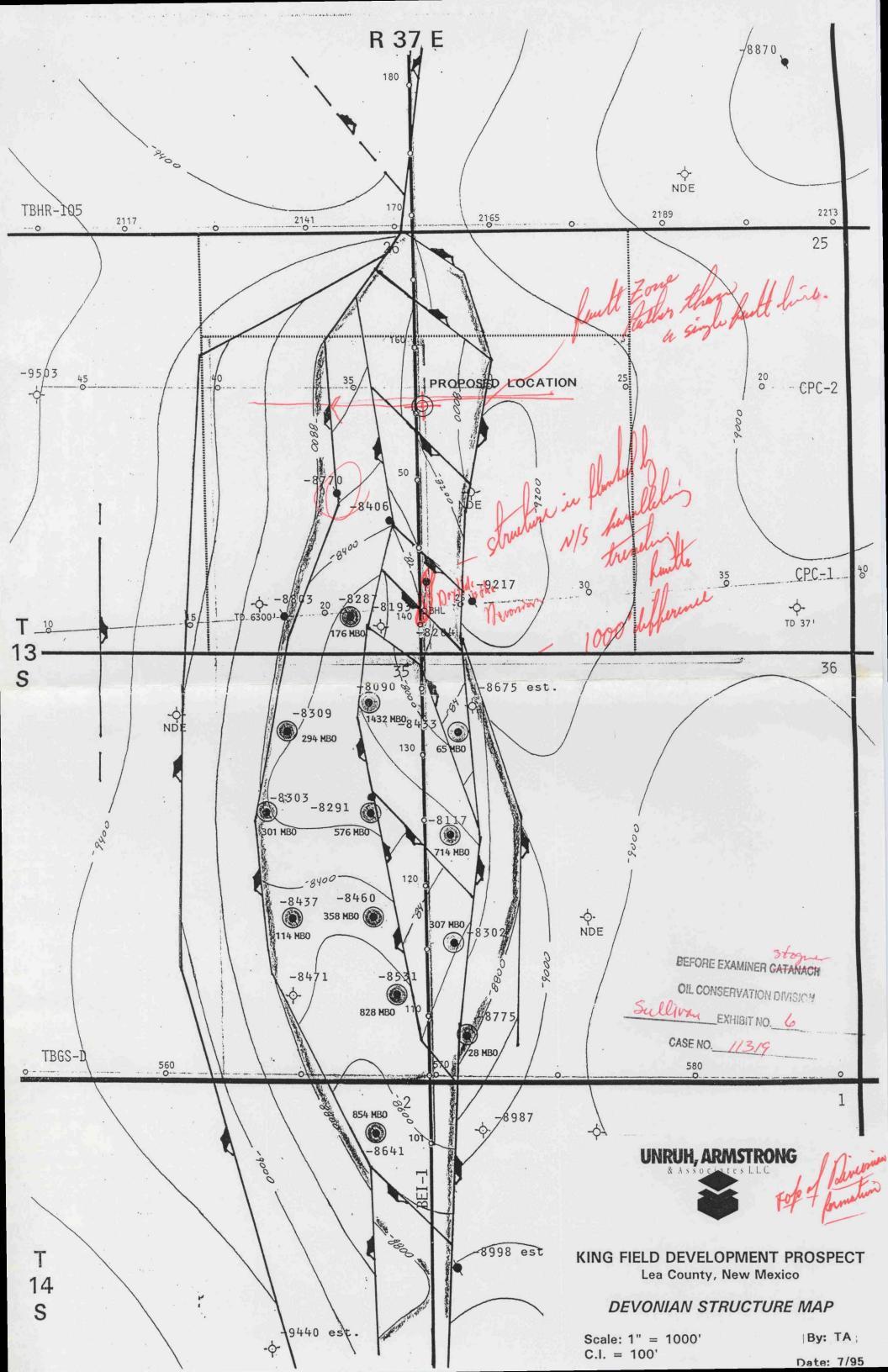
William C. Bahlburg

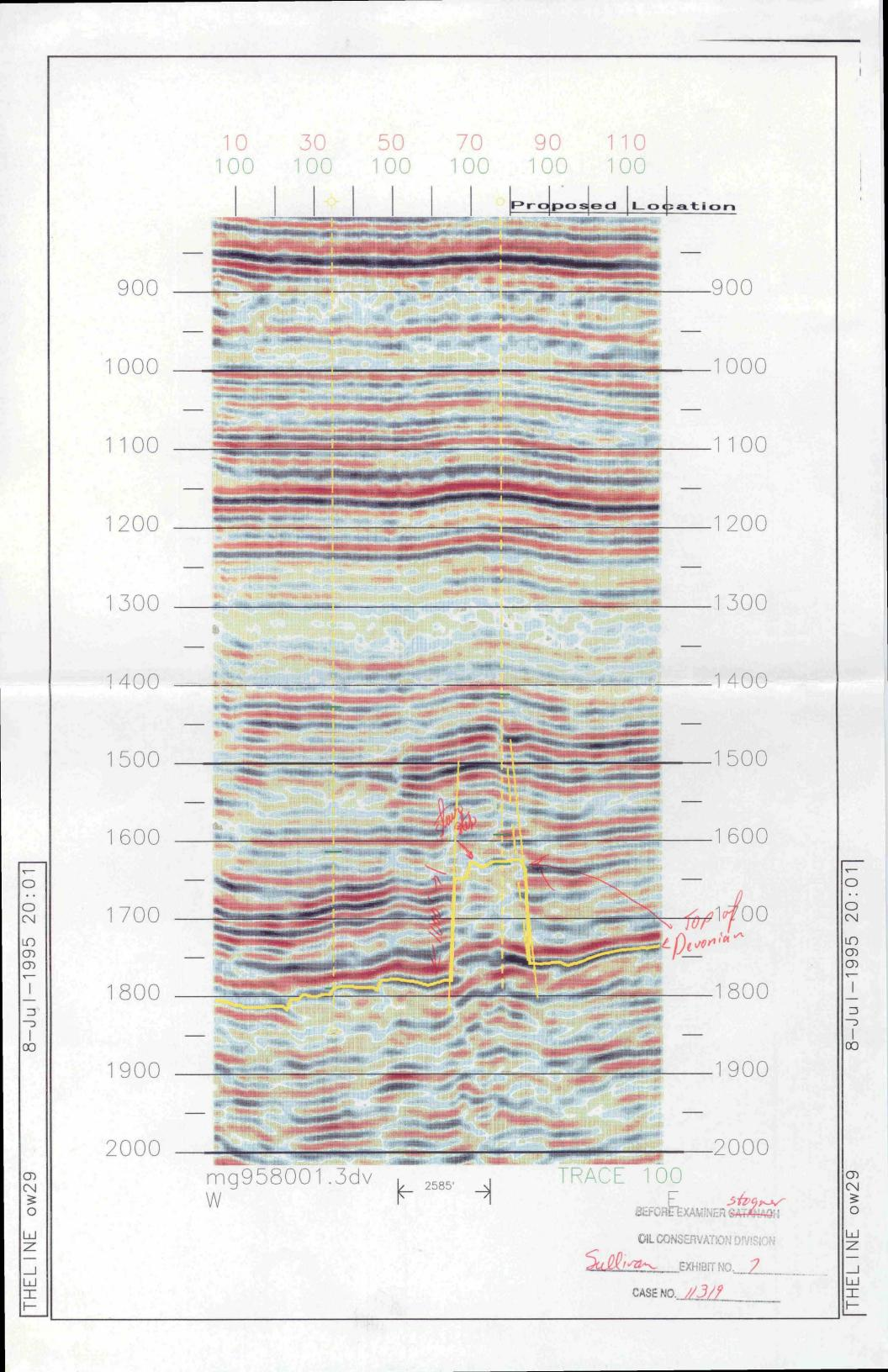
This Waiver ACCEPTED and AGREED TO this 22nd day of May, 1994.

BTA OIL PRODUCERS

By: Pete W Dunza

PETE WILKINSON





LARGE FORMAT EXHIBIT HAS BEEN REMOVED AND IS LOCATED IN THE NEXT FILE