KELLAHIN AND KELLAHIN

W. THOMAS KELLAHIN*

*NEW MEXICO BOARD OF LEGAL SPECIALIZATION RECOGNIZED SPECIALIST IN THE AREA OF NATURAL RESOURCES-OIL AND GAS LAW

JASON KELLAHIN (RETIRED 1991)

ATTORNEYS AT LAW EL PATIO BUILDING 117 NORTH GUADALUPE POST OFFICE BOX 2265 SANTA FE, NEW MEXICO 87504-2265

Telephone (505) 982-4285 Telefax (505) 982-2047

February 12, 1996

HAND DELIVERED

Mr. William J. LeMay, Director Oil Conservation Division 2040 South Pacheco Santa Fe, New Mexico 87505

Re: Hancock Well No. 3 Application of Meridian Oil Inc. for Downhole Commingling, San Juan County, New Mexico

Dear Mr. LeMay:

On behalf of Meridian Oil Inc., please find enclosed our application for downhole commingling of Aztec-Pictured Cliffs and Blanco-Mesaverde Pool production within its Hancock Well No. 3 which we request be set for hearing on the Examiner's docket now scheduled for March 7, 1996. Also enclosed is our proposed advertisement of this case for the NMOCD docket.

Very trůly yo W. Thomas Kellahin

cc: Meridian Oil Inc. Attn: Alan Alexander

TER LA RES

,4.80

PROPOSED ADVERTISEMENT

2

<u>Case 1</u> (%): Application of Meridian Oil Inc. for downhole commingling, San Juan County, New Mexico. Applicant, in the above-styled cause, seeks approval to downhole commingle conventional Aztec-Pictured Cliffs Gas Pool production (160acre standard dedication comprising the SW/4) with gas production from the Blanco-Mesaverde Gas Pool (320-acre standard dedication comprising the W/2) within the wellbore of its existing Hancock Well No. 3 located 890 feet from the South line and 990 feet from the West line (Unit M) of Section 22, T28N, R9W, NMPM. Applicant further seeks an exception to the pressure differential limitations of Rule 303(C)(b)(v). Said well is located approximately 5 miles southeast of Blanco, New Mexico.

IN THE ABSENCE OF OBJECTION, THIS APPLICATION WILL BE TAKEN UNDER ADVISEMENT.

STATE OF NEW MEXICO ENERGY, MINERALS AND NATURAL RESOURCES DEPARTMENT OIL CONSERVATION DIVISION

IN THE MATTER OF THE HEARING CALLED BY THE OIL CONSERVATION DIVISION FOR THE PURPOSE OF CONSIDERING:

APPLICATION OF MERIDIAN OIL INC. FOR DOWNHOLE COMMINGLING, SAN JUAN COUNTY, NEW MEXICO.

Second 14801935

APPLICATION

Comes now MERIDIAN OIL INC., ("Meridian") by and through its attorneys, Kellahin and Kellahin, and applies to the New Mexico Oil Conservation Division for approval to downhole commingle conventional Aztec-Pictured Cliffs Gas Pool production (160-acre standard dedication comprising the SW/4) with gas production from the Blanco-Mesaverde Gas Pool (320-acre standard dedication comprising the W/2) within the wellbore of its existing Hancock Well No. 3 located 890 feet from the South line and 990 feet from the West line (Unit M) of Section 22, T28N, R9W, NMPM. Applicant further seeks an exception to the pressure differential limitations of Rule 303(C)(b)(v).

In support of its application, Meridian states:

(1) Meridian is the operator of the Hancock Well No. 3 located 890 feet from the South line and 990 feet from the West line of Section 22, T28N, R9W, NMPM, San Juan County, New Mexico which currently is a dual completion well within a 160-acre standard spacing and proration unit for the Aztec-Pictured Cliffs Gas Pool and within a 320-acres standard spacing and proration unit for the Blanco-Mesaverde Gas Pool. See Exhibit "A" attached.

(2) The well is to be recompleted so that production from the Blanco-Mesaverde Gas Pool and the Aztec-Pictured Cliffs Gas Pool can be downhole commingled in the wellbore.

(3) On September 14, 1996, Meridian filed an administrative application with the Division for the proposed downhole commingling which was denied by the Division on October 17, 1996 because the shut-in pressure of the Pictured Cliffs formation was 188 psi and for the Blanco Mesaverde was 550 psi.

NMOCD Application Meridian Oil Inc. Page 2

(4) Meridian seeks an exception from the pressure differential limitations set forth in Rule 303(C)(1)(b)(v) and will demonstrate at hearing:

1. the downhole commingling in this wellbore is necessary because evidence indicates that both the Pictured Cliffs and Mesaverde production from this well is now marginally productive and both Pictured Cliffs and Mesaverde production will have to be prematurely abandoned unless downhole commingled.

2. there will not be any unrecovered crossflow between the two zones commingled;

3. neither commingled zones exposes the other to damage by produced liquids;

4. the fluids from each zone are compatible with the other;

5. the bottom hole pressure of the highest pressured zone is less than the original bottom hole pressure of the lowest pressured zone.

6. the value of the commingled production will not be less than the sum of the values of the individual production.

7. ownership is common for both spacing units.

(6) an allocation formula to be presented at the time of the hearing.

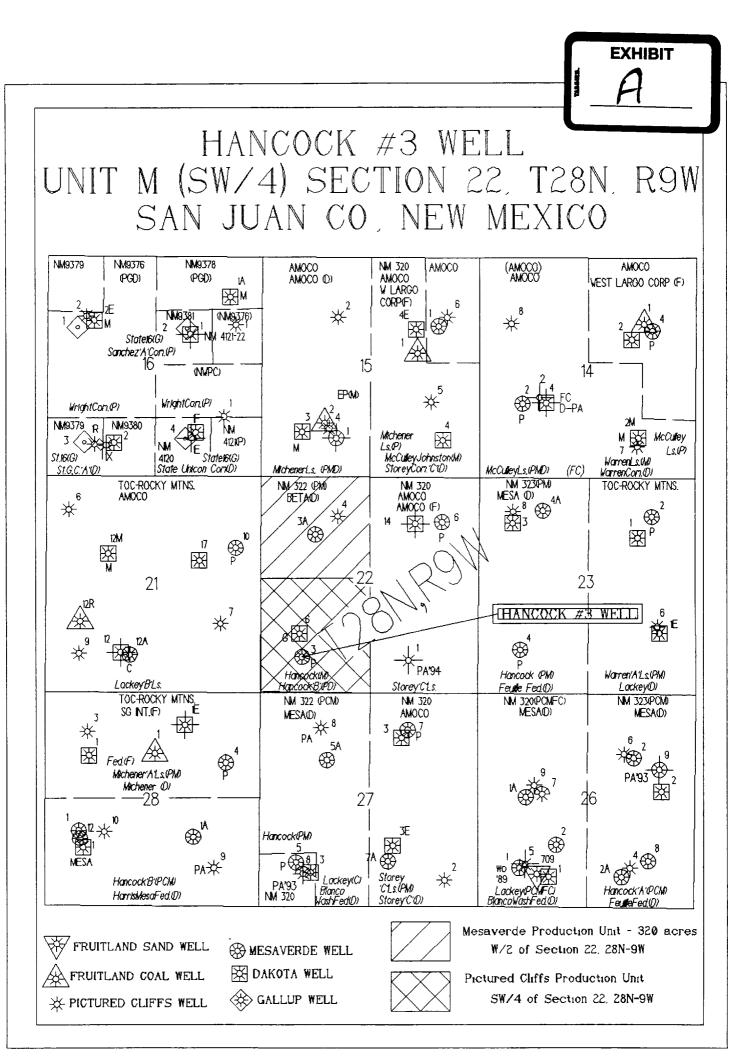
(7) Applicant requests that this matter be docketed for hearing on the Division's Examiner docket now scheduled for March 7, 1996 and that in the absence of any objection this matter be taken under advisement.

(8) Copy of this application has been sent to all offsetting operators to the two spacing units for the well as shown on Exhibits "B", "C" and "D".

WHEREFORE Applicant requests that this matter be set for hearing on March 7, 1996 before a duly appointed Examiner of the Oil Conservation Division and that after notice and hearing as required by law, the Division enter its order granting this application.

Respectfully submitted

W. Thomas Kellahin KELLAHIN and KELLAHIN P. O. Box 2265 Santa Fe, New Mexico 87501 (505) 982-4285 Attorneys for Applicant



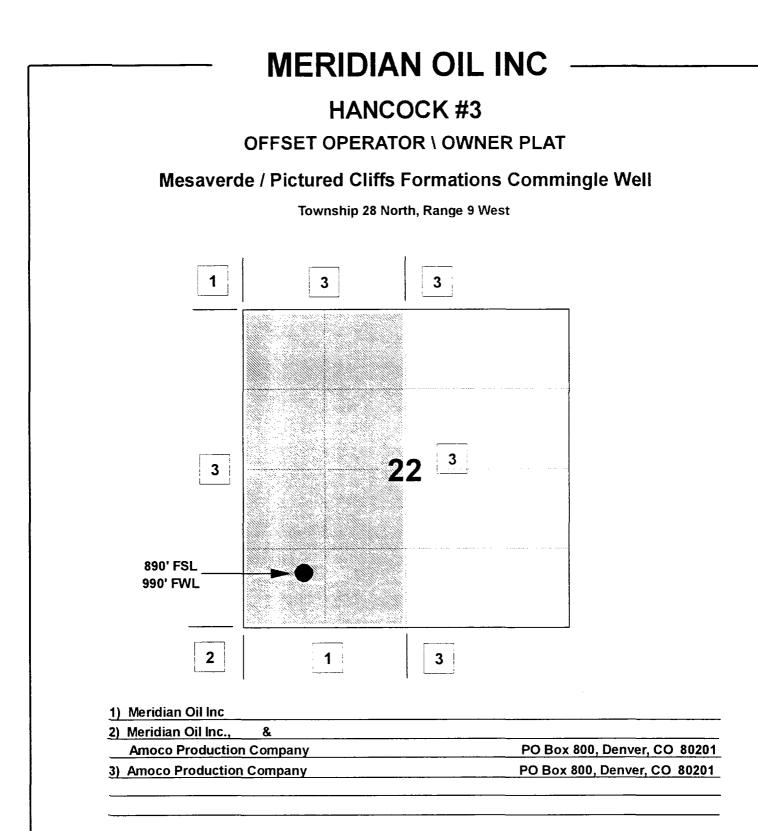


EXHIBIT
B

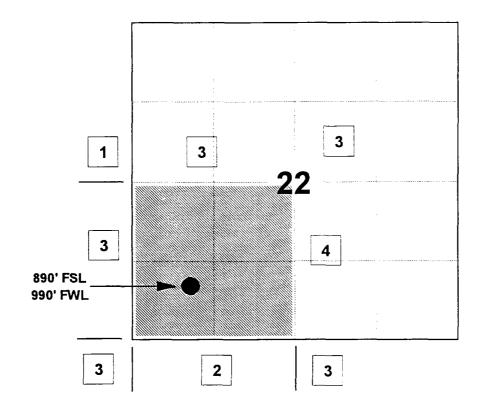
MERIDIAN OIL INC

HANCOCK #3

OFFSET OPERATOR \ OWNER PLAT

Mesaverde / Pictured Cliffs Formations Commingle Well

Township 28 North, Range 9 West



1) Meridian Oil Inc

Louis Dreyfus Gas Holdings Inc.	1400 Quail Springs Parkway, Suite 600, Oklahoma City, OK 73134 11th Floor, Texas Commerce Bank Bldg, El Paso, TX 79901
R H Feuille Special	
Marathon Oil Company	PO Box 552, Midland, TX 79702
3) Amoco Production Company	PO Box 800, Denver, CO 80201
4) Amoco Production Company &	
Conoco, Inc.	10 Desta Drive, Suite 100W, Midland, TX 79705




EXHIBIT "D"

Amoco Production Company P. O. Box 800 Denver, Colorado 80201 Attn: Pam Staley

Conoco, Inc. 10 Desta Drive, Suite 100W Midland, Texas 79705 Attn: Jerry Hoover

Louis Dreyfus Gas Holding, Inc. 1400 Quail Springs Parkway, Suite 600 Oklahoma City, OK 73134

R. H. Feuille Special 11th Floor Texas Commerce Bank Bldg El Paso Texas 79901

Marathon Oil Company P. O. Box 522 Midland, Texas 79702 Attn: Thomas C. Lowry, Esq.

Bureau of Land Management 1235 LaPlata Hwy Farmington, New Mexico 87401