
LARGE FORMAT EXHIBIT HAS BEEN REMOVED AND IS LOCATED IN THE NEXT FILE



. . . . . . . . . . . . .... (

### COYOTE PROSPECT (NM-184) BURROWS "17" #1 WELL

#### WORKING INTEREST OWNERS PERCENTAGE Maralo Inc. **Uncommitted interests**

100.00%

81.25%

<u>18.75%</u>



**BEFORE THE OIL CONSERVATION DIVISION** Santa Fe, New Mexico

Case No. <u>11642</u> Exhibit No. <u>3</u>

Submitted by: Maralo, Inc.

Hearing Date: November 7, 1996

## MARALO INC. AFE

WELL\_\_\_<u>Burrows "17" #1</u>\_\_\_\_\_\_PRO.DEPTH\_\_\_\_<u>11,700'\_</u>PROSPECT\_\_\_<u>Coyote</u>\_\_\_DATE\_<u>July 25, 1996</u>

CO\_\_Lea\_

ł

Lea

FM \_\_\_\_\_\_FIELD\_\_\_\_\_FIELD\_\_\_\_

STATE NM LOCATION 870' FNL 1180' FEL, Sec. 17, T-17-S, R-38-E

AFE #

WELL COST INTANGIBLES	240-XXX CODE	COMPLETED	DRY HOLE
LOCATION, ROADWAY, DAMAGES	001	20,000	20,000
RIG MOBLIZATION	002	0	20,000
DRILLING: FTG 11,700' @\$ 19.00 /FT	003	222,300	222,300
DAYWORK 4 @\$ 4,500.00 /DAY	004	18,000	18,000
	018	0	
FUEL & WATER	005	15,000	15,000
MUD & CHEMICALS	006	40,000	40,000
CEMENT & CEMENTING SERV ICES	007	50,000	50,000
CORING, DST, TEMPERATURE SURVEY (3 DST)	008	10,000	10,000
ELECTRICAL LOGGING + MUD LOGGING	009	48,000	48,000
PERFORATING-ACIDIZING-FRACTURING	010	40,000	0
SPECIAL SERVICES, (INSPECTION, RENTAL)	010	7,000	3,000
SERVICE UNIT	012	15,000	0
SUPPLIES (BIT, REAMERS, ETC)	012		
		5,000	4,000
	014	7,000	4,000
	015	12,000	8,000
LOCATION CLEANUP	016	4,000	4,000
LEGAL	019	7,000	7,000
ABANDONMENT COSTS	025	0	5,000
ADMINISTRATIVE OVERHEAD	040	8,000	7,000
MISC AND 10% CONTINGENCY	017	52,830	46,530
TOTAL WELL INTANGIBLE		581,130	511,830
TANGIBLES - WELL EQUIPMENT	230-XXX CODE		<u> </u>
WELLHEAD ASSEMBLY	001	35,000	5,000
CASING:	002	169,000	78,000
CONDUCTOR         20         'OD         40'         \$ 3,000.00           SURFACE         13 3/8         'OD         500'         \$ 9,500.00			
SURFACE         13 3/8         'OD         500'         \$ 9.500.00           1ST INTERMEDIATE         8 5/8         'OD         5500'         \$ 65.000.00			
2ND INTERMEDIATE "OD			
PRODUCTION         5 ½         "OD         11.700'         \$ 91.000.00           TUBING:         2 7/8         "OD         11.700'         \$ 48.500.00	003	48.500	0
PACKERS, DOWNHOLE PUMPS, ETC	004	5,000	0
SURFACE PUMP EQ & POWER SUPPLY	005	0	0
SUCKER RODS	006	0	0
TOTAL WELL TANGIBLES		257,500	83,000
TANGIBLES-PRODUCTION & LEASE FACILITIES	230-XXX CODE		
STORAGE TANKS	010	17,000	0
FLUID - GAS SEPARATION EQUIPMENT	011	8,000	0
LACT UNITS & GAS FLOW METERS	012	10,000	0
MISCELLANEOUS CONTROLLABLE EQUIPMENT	013	5,000	0
FLOW LINE & LINE PIPE	014	3,000	0
MISC SMALL VALVES & FITTINGS	015	8,000	0
LABOR TO INSTALL FACILITIES	016	8,000	0
MISCELLANEOUS NON-CONTROLLABLE EQUIPMENT	017	2,000	0
TOTAL FACILITY TANGIBLES		61,000	0
TOTAL TANGIBLES		318,500	83,000
TOTAL EXPENDITURE		899,630	594,830
COMPANY MARAL	.o/ihc/ ///	1 James	1 8/23/9L
BY:DATE:BY:	1 mg M	M MULL	
APPROVED:DISAPPROVED:W.IAPPROVED:			,50

buro17#1.ate DIST 8/27/96 HUNT/ SULLIVAN (2)/ LOUGH/ LOGAN/ BALLARD/ FILE (2)

### BEFORE THE OIL CONSERVATION DIVISION Santa Fe, New Mexico

Case No. <u>11642</u> Exhibit No. <u>4</u>

Submitted by: <u>Maralo, Inc.</u>

Hearing Date: November 7, 1996

#### WILLIAM F. SMITH PROFESSIONAL LANDMAN P. O. BOX 7444 MIDLAND, TEXAS 79708 (915) 682-6992

October 11, 1996

Neighbor of Saundra Jones 15613 Aztec Apple Valley, CA 92307

Re: Saundra Dell Hann Jones

Dear Neighbor:

I am searching for Saundra Dell Hann Jones ("Ms. Jones") whose last known address was 15615 Aztec. Ms. Jones is the granddaughter of Lois M. Burrows, now deceased, who was the owner of three-fourths (3/4) of the mineral rights under 160 acres in Lea County, New Mexico. It appears that Ms. Jones may be entitle to receive royalties from oil and gas production from such land, however, we have been unable to locate her.

If you know the whereabouts of Ms. Jones, please contact her and ask her to call me collect at the above number. If you do not know where she is, but can offer information that will help me locate her, feel free to call me collect at the above number.

Your time and attention on this matter is greatly appreciated.


Yours very truly, William F. Smith

BEFORE THE OIL CONSERVATION DIVISION Santa Fe. New Mexico

Case No. <u>11642</u> Exhibit No. <u>5</u>

Submitted by: <u>Maralo, Inc.</u>

Hearing Date: <u>November 7, 1996</u>



and the second secon

and the second second

٤.

#### WILLIAM F. SMITH PROFESSIONAL LANDMAN P. O. BOX 7444 MIDLAND, TEXAS 79708 (915) 682-6992

October 11, 1996

Neighbor of Saundra Jones 15614 Aztec Apple Valley, CA 92307

Re: Saundra Dell Hann Jones

Dear Neighbor:


I am searching for Saundra Dell Hann Jones ("Ms. Jones") whose last known address was 15615 Aztec. Ms. Jones is the granddaughter of Lois M. Burrows, now deceased, who was the owner of three-fourths (3/4) of the mineral rights under 160 acres in Lea County, New Mexico. It appears that Ms. Jones may be entitle to receive royalties from oil and gas production from such land, however, we have been unable to locate her.

If you know the whereabouts of Ms. Jones, please contact her and ask her to call me collect at the above number. If you do not know where she is, but can offer information that will help me locate her, feel free to call me collect at the above number.

Your time and attention on this matter is greatly appreciated.

Yours very truly,

William F. Smith



#### WILLIAM F. SMITH PROFESSIONAL LANDMAN P. O. BOX 7444 MIDLAND, TEXAS 79708 (915) 682-6992

October 11, 1996

Neighbor of Saundra Jones 15612 Aztec Apple Valley, CA 92307

Re: Saundra Dell Hann Jones

Dear Neighbor:

I am searching for Saundra Dell Hann Jones ("Ms. Jones") whose last known address was 15615 Aztec. Ms. Jones is the granddaughter of Lois M. Burrows, now deceased, who was the owner of three-fourths (3/4) of the mineral rights under 160 acres in Lea County, New Mexico. It appears that Ms. Jones may be entitle to receive royalties from oil and gas production from such land, however, we have been unable to locate her.

If you know the whereabouts of Ms. Jones, please contact her and ask her to call me collect at the above number. If you do not know where she is, but can offer information that will help me locate her, feel free to call me collect at the above number.

Your time and attention on this matter is greatly appreciated.

Yours very truly,

William F. Smith

William F. Smith P. O. Box 7444 Midland, TX 79708

\$





Neighbor of Saundra Jones 15612 Aztec Apple Valley, CA 92307



Č,

#### WILLIAM F. SMITH PROFESSIONAL LANDMAN P. O. BOX 7444 MIDLAND, TEXAS 79708 (915) 682-6992

October 11, 1996

Saundra Dell Hann Jones 15615 Aztec Apple Valley, CA 92307

#### Re: Estate of Lois Burrows - NE/4 of Section 17, T-17-S, R-38-E, NMPM, Lea County, New Mexico.

Dear Ms. Jones:

Maralo Inc. has acquired oil and gas leases covering the captioned land from Minta C. Burrows, James L. Burrows and Elizabeth E. Waldrip Duke, among other lessors. Maralo now plans to drill an exploratory well on said property. In preparation for such well, Maralo has asked their title attorney to render an opinion as to the ownership of the mineral interest of said land.


After a careful review of the documents included with the probate of the will of Lois M. Burrows (Cause No. 4518, Lea County, NM), it is the attorney's opinion that you could possibly assert a claim to one-fourth (1/4) of the mineral interest owned by Mrs. Burrows in said land. It is the requirement of our attorney that Maralo contact you, prior to the drilling of a well, to determine if you assert any claim to the aforesaid mineral interest and then obtain the necessary documentation to remove any cloud from our title. Maralo will prepare all necessary documents at their expense.

I have been unable to locate a telephone number for you, please call me collect at your earliest convenience.

Yours very truly, William F. Smith

Fold at line over top of envelope to the right of the return address

	our I	RETUF ص	IN AD	DRI	ESS	<u>5</u> cc	) J	olete		on t				ide? ∎Ω
X PS Form <b>3811</b> , December 1994	6. Signature: (Addressee or Agent)	5. Received By: (Print Name)		Apple Valley, CA 42307	13012 110110	1 rille Aster	Aunara Mexi	A A A Vanz Jones	3. Article Addressed to:	delivered.	■Write 'Return Receipt Requested' on the mailpiece below the article number. ■Write 'Return Receipt will show to whom the article was delivered and the date	Attach this form to the front of the mailpiece, or on the back if space does not permit	■ Complete items 3, 44, and 40. ■ Print your name and address on the reverse of this form so that we can return this part to you.	Complete Items 1 and/or 2 for additional services.
Domestic Return Receipt		8. Addressee's Address (Only if requested and fee is paid)	7. Date of Delivery	Return Receipt for Merchandise     COD	Express Mail     Insured	Registered     Centified	4b. Service Type	6592 ALO 318	,	Consult postmaster for fee.	2. C Restricted Delivery	1. 🔲 Addressee's Address	extra fee):	I also wish to receive the



Fold at I

#### WILLIAM F. SMITH PROFESSIONAL LANDMAN P. O. BOX 7444 MIDLAND, TEXAS 79708 (915) 682-6992

October 11, 1996

Neighbor of Saundra Jones 15617 Aztec Apple Valley, CA 92307

Re: Saundra Dell Hann Jones

Dear Neighbor:

I am searching for Saundra Dell Hann Jones ("Ms. Jones") whose last known address was 15615 Aztec. Ms. Jones is the granddaughter of Lois M. Burrows, now deceased, who was the owner of three-fourths (3/4) of the mineral rights under 160 acres in Lea County, New Mexico. It appears that Ms. Jones may be entitle to receive royalties from oil and gas production from such land, however, we have been unable to locate her.

If you know the whereabouts of Ms. Jones, please contact her and ask her to call me collect at the above number. If you do not know where she is, but can offer information that will help me locate her, feel free to call me collect at the above number.

Your time and attention on this matter is greatly appreciated.

Yours very truly, William F. Smith

William F. Smith P. O. Box 7444 Midland, TX 79708

X

Neighbor of Saundra Jones 15617 Aztec Apple Valley, CA 92307

222.22.22

فيعيد ومشاور والم

. .

-----

į

"DDESSA CDLLEGE'S SOTH YEAR" 10-11-96 17:59



.

#### **BEFORE THE**

#### OIL CONSERVATION DIVISION

#### NEW MEXICO DEPARTMENT OF ENERGY, MINERALS AND NATURAL RESOURCES

IN THE MATTER OF THE APPLICATION OF MARALO, INC. FOR COMPULSORY POOLING AND AN UNORTHODOX OIL WELL LOCATION, LEA COUNTY, NEW MEXICO.

CASE NO. 11642

#### <u>AFFIDAVIT</u>

STATE OF NEW MEXICO)) ss.COUNTY OF SANTA FE)

William F. Carr, authorized representative of Maralo, Inc., the Applicant herein, being first duly sworn, upon oath, states that in accordance with the notice provisions of Rule 1207 of the New Mexico Oil Conservation Division the Applicant has attempted to find the correct addresses of all interested persons entitled to receive notice of this application and that notice has been given at the addresses shown on Exhibit "A" attached hereto as provided in Rule 1207.

SUBSCRIBED AND SWORN to before me this 5% day of November, 1996.

My Commission Expires:

19, 1999

## EXHIBIT A

Sandra Dell Hann Jones 15615 Aztec Apple Valley, California 92307

Minta C. Burrows Rt. 65, Box 792 Pavillion, Wyoming 82523

James L. Burrows 1022 Cambridge Yukon, Oklahoma 73099

Elizabeth E. Waldrip Duke 2202 Clovis Road Lubbock, Texas 79415

#### BEFORE THE OIL CONSERVATION DIVISION Santa Fe, New Mexico

Case No. <u>11642</u> Exhibit No. <u>6</u>

Submitted by: <u>Maralo, Inc.</u>

Hearing Date: <u>November 7, 1996</u>

AFFIDAVIT, Page 2

#### CAMPBELL, CARR, BERGE

#### & SHERIDAN, P.A.

LAWYERS

MICHAEL B. CAMPBELL WILLIAM F. CARR BRADFORD C. BERGE MARK F. SHERIDAN

MICHAEL H. FELDEWERT TANYA M. TRUJILLO PAUL R. OWEN

JACK M. CAMPBELL OF COUNSEL JEFFERSON PLACE SUITE I - 110 NORTH GUADALUPE POST OFFICE BOX 2208 SANTA FE, NEW MEXICO 87504-2208 TELEPHONE: (505) 988-4421 TELECOPIER: (505) 983-6043

October 17, 1996

## CERTIFIED MAIL RETURN RECEIPT REQUESTED

Sandra Dell Hann Jones 15615 Aztec Apple Valley, CA 92307

Re: Application of Maralo, Inc. for Compulsory Pooling and an Unorthodox Well Location, Lea County, New Mexico

Gentlemen:

This letter is to advise you that Maralo, Inc. has filed the enclosed application with the New Mexico Oil Conservation Division seeking the force pooling of certain mineral interests in and under the NE/4 NE/4 of Section 17, Township 17 South, Range 38 East, N.M.P.M., Lea County, New Mexico. Maralo, Inc. proposes to drill its Burrows "17" No. 1 Well at an unorthodox location 870 feet from the North line and 1180 feet from the East line of said Section 17.

This application has been set for hearing before a Division Examiner on November 7, 1996. You are not required to attend this hearing but as an owner of an interest that may be affected by this application, you may appear and present testimony. Failure to appear at that time and become a party of record will preclude you from challenging the matter at a later date.

Parties appearing in cases have been requested by the Division (Memorandum 2-90) to file a Prehearing Statement substantially in the form prescribed in the Division. Prehearing statements should be filed by 4:00 p.m. on the Friday before a scheduled hearing.

illian A. En

WILLIAM'F. CARR ATTORNEY FOR MARALO, INC. WFC:ss Enc.

#### CAMPBELL, CARR, BERGE & SHERIDAN, P.A.

LAWYERS

TANYA M. TRUJILLO PAUL R. OWEN

OF COUNSEL

JEFFERSON PLACE SUITE I - 110 NORTH GUADALUPE POST OFFICE BOX 2208 SANTA FE, NEW MEXICO 87504-2208 TELEPHONE: (505) 988-4421 TELECOPIER: (505) 983-6043

October 17, 1996

## CERTIFIED MAIL RETURN RECEIPT REQUESTED

Minta C. Burrows Rt. 65, Box 792 Pavillion, WY 82523

Re: Application of Maralo, Inc. for Compulsory Pooling and an Unorthodox Well Location, Lea County, New Mexico

Gentlemen:

This letter is to advise you that Maralo, Inc. has filed the enclosed application with the New Mexico Oil Conservation Division seeking the force pooling of certain mineral interests in and under the NE/4 NE/4 of Section 17, Township 17 South, Range 38 East, N.M.P.M., Lea County, New Mexico. Maralo, Inc. proposes to drill its Burrows "17" No. 1 Well at an unorthodox location 870 feet from the North line and 1180 feet from the East line of said Section 17.

This application has been set for hearing before a Division Examiner on November 7, 1996. You are not required to attend this hearing but as an owner of an interest that may be affected by this application, you may appear and present testimony. Failure to appear at that time and become a party of record will preclude you from challenging the matter at a later date.

Parties appearing in cases have been requested by the Division (Memorandum 2-90) to file a Prehearing Statement substantially in the form prescribed in the Division. Prehearing statements should be filed by 4:00 p.m. on the Friday before a scheduled hearing.

illian 7.

WILLIAM F. CARR ATTORNEY FOR MARALO, INC. WFC:ss Enc.

## CAMPBELL, CARR, BERGE & SHERIDAN, P.A.

LAWYERS

JEFFERSON PLACE SUITE I - 110 NORTH GUADALUPE POST OFFICE BOX 2208 SANTA FE, NEW MEXICO 87504-2208 TELEPHONE: (505) 988-4421 TELECOPIER: (505) 983-6043

October 17, 1996

## CERTIFIED MAIL RETURN RECEIPT REQUESTED

Minta C. Burrows Rt. 65, Box 792 Pavillion, WY 82523

Re: Application of Maralo, Inc. for Compulsory Pooling and an Unorthodox Well Location, Lea County, New Mexico

Gentlemen:

This letter is to advise you that Maralo, Inc. has filed the enclosed application with the New Mexico Oil Conservation Division seeking the force pooling of certain mineral interests in and under the NE/4 NE/4 of Section 17, Township 17 South, Range 38 East, N.M.P.M., Lea County, New Mexico. Maralo, Inc. proposes to drill its Burrows "17" No. 1 Well at an unorthodox location 870 feet from the North line and 1180 feet from the East line of said Section 17.

This application has been set for hearing before a Division Examiner on November 7, 1996. You are not required to attend this hearing but as an owner of an interest that may be affected by this application, you may appear and present testimony. Failure to appear at that time and become a party of record will preclude you from challenging the matter at a later date.

Parties appearing in cases have been requested by the Division (Memorandum 2-90) to file a Prehearing Statement substantially in the form prescribed in the Division. Prehearing statements should be filed by 4:00 p.m. on the Friday before a scheduled hearing.

illiant I

WILLIAM F. CARR ATTORNEY FOR MARALO, INC. WFC:ss Enc.

6. Signature: (Addresseed Agent) X M (June Agent) PS Form <b>3811</b> , December 1994	5. Received By: (Print Name)	7	Pavillion, Wyoming 82523	KI. b5, $B0X / 92$		3. Article Addressed to: 4 Minta C. Burrows	delivered.	Write "Return Receipt Requested" on the mailpiece below the article number. The Return Receipt will show to whom the article was delivered and the date	Attach this form to the front of the mailpiece, or on the back if space does not permit.	SENDER: Complete items 1 and/or 2 for additional services. Complete items 3, 4a, and 4b. Print your name and address on the reverse of this form so that we can return this card to you?
Domestic Return Receipt	8. Addressee's Address (Only if requested and fee is paid)		Express Mail     Insured     Insured     COD	Registered     Zertified	4b. Service Type	4a. Article Number 9 50 2 240 38/ 8	Consult postmaster for fee.	2.  Restricted Delivery	1. 🗖 Addressee's Address	I also wish to receive the following services (tor an extra fee):

+

P 502 240 381 US Postal Service **Receipt for Certified Mail** Minta C. Burrows Rt. 65, Box 792 Pavillion, Wyoming 82523

	Postage	\$
	Centified Fee	
	Special Delivery Fee	
.0	Restricted Delivery Fee	
April 1995	Return Receipt Showing to Whom & Date Delivered	
April	Return Receipt Showing to Whom, Date: & Addressee's Address	1
800	TOTAL Postage & Fees	\$ 252
PS Form 3800,	Postmark or Date	- 110

# CAMPBELL, CARR, BERGE & SHERIDAN, P.A. LAWYERS

MICHAEL H. FELDEWERT TANYA M. TRUJILLO PAUL R. OWEN

JACK M. CAMPBELL

JEFFERSON PLACE SUITE I - 110 NORTH GUADALUPE POST OFFICE BOX 2208 SANTA FE, NEW MEXICO 87504-2208 TELEPHONE: (505) 988-4421 TELECOPIER: (505) 983-6043

October 17, 1996

## CERTIFIED MAIL RETURN RECEIPT REQUESTED

James L. Burrows 1022 Cambridge Yukon, OK 73099

Re: Application of Maralo, Inc. for Compulsory Pooling and an Unorthodox Well Location, Lea County, New Mexico

Gentlemen:

This letter is to advise you that Maralo, Inc. has filed the enclosed application with the New Mexico Oil Conservation Division seeking the force pooling of certain mineral interests in and under the NE/4 NE/4 of Section 17, Township 17 South, Range 38 East, N.M.P.M., Lea County, New Mexico. Maralo, Inc. proposesto drill its Burrows "17" No. 1 Well at an unorthodox location 870 feet from the North line and 1180 feet from the East line of said Section 17.

This application has been set for hearing before a Division Examiner on November 7, 1996. You are not required to attend this hearing but as an owner of an interest that may be affected by this application, you may appear and present testimony. Failure to appear at that time and become a party of record will preclude you from challenging the matter at a later date.

Parties appearing in cases have been requested by the Division (Memorandum 2-90) to file a Prehearing Statement substantially in the form prescribed in the Division. Prehearing statements should be filed by 4:00 p.m. on the Friday before a scheduled hearing.

illan X

WILLIAM'F. CARR ATTORNEY FOR MARALO, INC. WFC:ss Enc.

6. Signature: (Addressee or Agent) X S(V(L)A & O(L) PS Form <b>3811</b> , December 1994	5. Received By: (Print Name)	Yukon, Oklahoma 73099	1022 Cambridge	3. Anticle Addressed to:	<ul> <li>Write "Return Receipt Requested" on the mailpiece below the article number.</li> <li>The Return Receipt will show to whom the article was delivered and the date delivered.</li> </ul>	Attach this form to the front of the mailpiece, or on the back if space does not permit.	SENDER: Complete items 1 and/or 2 for additional services. Complete items 3, 4a, and 4b. Print your name and address on the reverse of this form so that we can return this card to you.
Domestic Return Receipt	8. Addressee's Address (Only if requested and fee is paid)	L Express Mail     Insured     Return Receipt for Merchandise     COD     Tote of Delivery	A Certified	<sup>67</sup> 240 382	2. Consult postmaster for fee.	1. 🔲 Addressee's Address	I also wish to receive the following services (for an extra fee):

P 502 240 382 US Postal Service Receipt for Certified Mail James L. Burrows 1022 Cambridge Yukon, Oklahoma 73099

	Postage	\$
	Certified Fee	
	Special Delivery Fee	
_	Restricted Delivery Fee	
1990	Return Receipt Showing to Whom & Date Delivered	
	Return Receipt Showing to Whom, Date, & Addressee's Address	
220	TOTAL Postage & Fees	\$ 2.52
0 =	Postmark or Date	
LO LOUIN SOUC, April 1990	1017	96

~ \_

## CAMPBELL, CARR, BERGE & SHERIDAN, P.A.

MICHAEL B. CAMPBELL WILLIAM F. CARR BRADFORD C. BERGE MARK F. SHERIDAN MICHAEL H. FELDEWERT TANYA M. TRUJILLO PAUL R. OWEN

JACK M. CAMPBELL OF COUNSEL JEFFERSON PLACE SUITE I - 110 NORTH GUADALUPE POST OFFICE BOX 2208 SANTA FE, NEW MEXICO 87504-2208 TELEPHONE: (505) 988-4421 TELECOPIER: (505) 983-6043

October 17, 1996

## CERTIFIED MAIL RETURN RECEIPT REQUESTED

Elizabeth E. Waldrip Duke 2202 Clovis Road Lubbock, TX 79415

Re: Application of Maralo, Inc. for Compulsory Pooling and an Unorthodox Well Location, Lea County, New Mexico

Gentlemen:

This letter is to advise you that Maralo, Inc. has filed the enclosed application with the New Mexico Oil Conservation Division seeking the force pooling of certain mineral interests in and under the NE/4 NE/4 of Section 17, Township 17 South, Range 38 East, N.M.P.M., Lea County, New Mexico. Maralo, Inc. proposes to drill its Burrows "17" No. 1 Well at an unorthodox location 870 feet from the North line and 1180 feet from the East line of said Section 17.

This application has been set for hearing before a Division Examiner on November 7, 1996. You are not required to attend this hearing but as an owner of an interest that may be affected by this application, you may appear and present testimony. Failure to appear at that time and become a party of record will preclude you from challenging the matter at a later date.

Parties appearing in cases have been requested by the Division (Memorandum 2-90) to file a Prehearing Statement substantially in the form prescribed in the Division. Prehearing statements should be filed by 4:00 p.m. on the Friday before a scheduled hearing.

ulant t

WILLIAM F. CARR <sup>(</sup> ATTORNEY FOR MARALO, INC. WFC:ss Enc.

## P 502 240 383

US Postal Service **Receipt for Certified Mail** Elizabeth E. Waldrip Duke 2202 Clovis Road Lubbock, Texas 79415

	Postage	\$
	Certified Fee	
	Special Delivery Fee	
	Restricted Delivery Fee	
1995	Return Receipt Showing to Whom & Date Delivered	·
April	Return Receipt Showing to Whom, Date. & Addressee's Address	
800,	TOTAL Postage & Fees	\$ 2,52
m <b>3</b>	Postmark or Date	
PS Form 3800, April 1995	10-17	0)

SENDER:       I also wish to receive         • Complete items 1 and/or 2 for additional services.       I also wish to receive         • Complete items 3, 4a, and 4b.       I also wish to receive         • Print your name and address on the reverse of this form so that we can return this reaction to the front of the malipiece, or on the back if space does not permit.       I also wish to receive         • Write 'felum Receipt will show to whom the article was delivered and the date delivered.       1. □ Addressee's.         3. Article Addressed to:       1. □ Addressee's.         Elizabeth E. Waldrip Duke       4a. Article Number         2202 Clovis Road       □ Restricted Delivered         1. ubbock, Texas 79415       □ Registered         □ Received By: (Print Name)       8. Addressee's Address (Only if required if space)         • Signature: (addressee or Ngenny       8. Addressee's Address (Only if required if space)         • Signature: (addressee or Ngenny       B. Addressee's Address (Only if required if space)         • Signature: (addressee or Ngenny       B. Addressee's Address (Only if required if space)	ls you	ir <u>RETU</u>	<u>RN AD</u>	DRES	<u>è</u> com	pleted	on the reverse side?
	X. 7 1 1 141 PS Form <b>3811</b> , December 1994				2202 Clovis Road	3. Article Addressed to: Elizabeth E. Waldrin Duke	<b>SENDER:</b> Complete items 1 and/or 2 for additional services. Complete items 3, 4a, and 4b. Print your name and address on the reverse of this form so that we card to you. Attach this form to the front of the mailpiece, or on the back if space permit. Write 'Return Receipt Requested' on the mailpiece below the article "The Return Receipt will show to whom the article was delivered and delivered.
Here     Vertice     Vertice     Vertice       Receipt     Steel     COD     Vertice       Insured     COD     Proventifie       Insured     D       Insured     Proventifie       Ins	Domestic Return Receipt	dress (Only if requested	21-96	□ Insured Merchandise □ COD	Z Certified	240 383	I also wish to receive the following services (for an extra fee): 1.

+

8-7579 -7615 · -7573 -7612 -7604 -7530) R 38 E 7439 7358 Ð -7475 -7417 7599 -7581 -7580 -7620 -7555 -7617 -7555 -7491 -7573 -7533 7457 7600-7450 -7527 -7504 -7471 -7458 -7584 -7544 3 7592 -7539 7549 -7570 :7500 -7586 -7578 -7528 ·-7579 7534 -7520 -7476 -7429 -7557 749 -7466 -7477 -7496 7451 -7526 7520 7457 -7474 7452 7434 -7481 -7488 -7544 -7471 7558 -746 -7471 -7529 -7470 7469 • -7545 ·-7461 7585 -7520 -7446 7451 -7429 -7450 -7510 00 7442 -7504 7432 7449 -7460 -7443 -7410 743 • 516 -7515 -7503 -7534 7552 427 -7410 -7411 361 7476 7451 -418 7448 7346 -7495 FÁS -7506 MARALO. IN Burrows 7380 (-7. 403 7576 -7419 -7506 -7533 -7489 7398 -7505 500 7442 7510 -7388 -7385 359 -7526 -7350) -7458 -7492 340 -7420 -7390 -7504 7523 .7417 7390 -7372 -742 -7376 -7386 -7404 7409 -7556 -7399 7445 -7418 7470 7386 408 737 885 -7465 7424 57400 748. 744 -7439 -7452 7420 -7418 448 -7505 -740 -7436 -7505 -7424 M -7479 15004 -7430 -7449 -7433 -7484 -7433 -7435 -7503 428 -7446 -7498 -7486 -7485 -7428 -7503 -7408 -7480 6 -7436 -7418 7421 7451 -7490 1315-7371 -7468 -7436 -7458 η -7450 -7417 -7412 -7472 -7494 80 -7450 -7434 7480 -7470 -7451 -7476 7455 • -7452 • 444 F -7434 -7364 -7424 5 7413 -7361 -7448 -7429 7485 -7370 150-7461 27436 -7430 -7431 -7449 7393 -7415 737 7409 -7457 -7466 -7460 -7417 -7432 7381 -7432 -7403 -7420 7404 739 -7443 7436 -7429 -7431 -7444 -7430 -7413 393 -7430 -7403 -7405 -7410 7443 7433 (In 7460 -7443 • -7433 -7431 •-7434 -7438 7434 -7419 -7400 7433 -7449 -7430 -7405 -7377 7422 -7465 -7469 -7439 -7435 -7453 -7445 3 -7434 -7433 -7437 7423 -7418 -7390 -7450 -7506 ä -7420 -7447 -7503 -7476 -7467 -7471 -7467 -7471 -7453 -7457 -7406 -7435 736 SEĎ TRK 7498 -7504 -7473 7/81 -7491 -7417 -7400 740A(-O -7458 -7491 -7471 -7453 **BEFORE THE OIL CONSERVATION DIVISION** 7453 Santa Fe, New Mexico CC Case No. <u>11642</u> Exhibit No. <u>7</u> SPEC XIC Maralo, Inc. MAP Submitted by: STRAWN DEPTH OWER. **CONTOUR INTERVAL 25** November 7, 1996 195 Hearing Date: SCALE : 1" = 1.000

the set of a set of the set of th Ş

LARGE FORMAT EXHIBIT HAS BEEN REMOVED AND IS LOCATED IN THE NEXT FILE