# MINERAL LEASEHOLD TAKEOFF AS OF JANUARY 9, 1997

# COVERING LANDS IN LEA COUNTY, NEW MEXICO

# TOWNSHIP 16 SOUTH, RANGE 36 EAST, N.M.P.M. SECTION 11: S/2SW/4

### Containing 80.00 acres, more or less

MINERAL OWNER	INTEREST	<u>LEASE</u> <u>STATUS</u>
Marion Steve Gregory, a single man 1706 Bluebonnet Ave. Denison, TX 75020-5702	1/784	SunValley 3-27-2000
William Newton Gregory, a single man 1706 Bluebonnet Ave. Denison, TX 75020-5702	1/784	SunValley 3-27-2000
Bobby W. Jones, a single man 4601 Del Rio Trail Wichita Falls, TX 76310	11/168	SunValley 3-28-2000
Jimmy Charles Browning, et ux 14311 North Towerglen Loop Houston, TX 77084	1/56	SunValley 4-11-2000
Oscura Resources, Inc., Trustee P.O. Box 59 Roswell, NM 88202-0059	1/112	SunValley 5-25-98
Kay Neely Bateman, sole & separate P.O. Box 276 Forney, TX 75126	1/392	SunValley 4-28-2000
Charles R. Wiggins P.O. Box 866937 Plano, TX 75086 formerly owned by Aubrey O. Butts & Noah As	7/192 kew	SunValley 4/29/99 4/24/2000
William C. Bahlburg P.O. Box 10862 Midland, TX 79702 formerly owned by Aubrey O. Butts & Noah As	7/192 kew	SunValley 4/29/99 4/24/2000

MINERAL OWNER	INTEREST	LEASE STATUS
Opal L. Butts, a single woman 410 E. 23rd Street, Space #10 Roswell, NM 88201	1/336	SunValley 5-23-2000
Mary Morton Craft, sole & separate Rt. 1, Box 347 Midland, TX 75147	1/392	SunValley 4-28-2000
Herman E. and Catherine Matthews 2216 Arlington Houston, TX 77008	1/784	SunValley 4-24-2000
Wayne E. Matthews, et ux P.O. Box 179 Alba, TX 75412	1/784	SunValley 4-19-2000
Jo Ann Moore, sole and separate 5001 Emerald Lake Drive Ft. Worth, TX 76103	1/280	SunValley 4-24-2000
John Shultz, a single man P.O. Box 203 Alba, TX 75410	1/1176	SunValley 5-23-2000
Steve T. & wife Lynn Matthews #2 Downie Place Austin, TX 78746	1/392	SunValley 7-5-2000
Wanda Smith, a widow P.O. Box 907 Rosamond, CA 93560	1/392	SunValley 6-22-2000
Virgabeth Irions and husband A.B. Cheek 111 Henry IV Trace Mabank, TX 75147	1/1176	SunValley 8-1-2000
June D. Speight, sole and separate P.O. Drawer 1687 Lovington, NM 88260	1/8	SunValley 4-12-98

MINERAL OWNER	INTEREST	LEASE STATUS
Edith Varnon, a widow Rt. 2, Box 397 Emory, TX 75440	1/1176	SunValley 5-24-2000
Pauline Lough, sole and separate 2630 Stevie Mike Drive Midlothian, TX 76065	1/840	SunValley 5-24-2000
Glenda Zimmerman, a widow #11 Kevin Court Mansfield, TX 76063	1/280	SunValley 4-24-2000
Jerry A. Gee and wife Elizabeth G. Gee 2100 Sandalwood Place Gautier, Miss 39553	1/1176	SunValley 6-1-2000
Lucille Shultz, a widow 422 Villa Drive Corpus Christi, TX 78408	1/1176	SunValley 4-24-2000
Donald Lewis Butts, et ux 44 Harkness Street Houston, TX 77076	1/280	SunValley 4-24-2000
Dan Cox, Agent and AIF for Roy V. Cox 200 N. Shelby, Suite 400 Carthage, TX 75633-1800	1/784	SunValley 6-2-2000
Robert P. Holmes, Ind. Exec. for the Est. of Velma E. Holmes, dec'd. 6100 Trail Lake Drive Ft. Worth, TX 76113	1/1176	SunValley 5-24-2000
Wallace E. Mahan, Jr., sole and separate 7933 Pamarack Dublin, CA 94568	3/32	Manzano 6-26-98
Mercantile Trading Corporation 2200 Ross Avenue, Suite 4900 West Dallas, TX 75201	753/6720	Manzano 2-20-96

MINERAL OWNER	INTEREST	<u>LEASE</u> <u>STATUS</u>
Barton L. Ingraham 2830 Calle De Oriente Santa Fe, NM 87505	35% of 5/168	Manzano 3-11-99
Merrill L. Norton P.O. Box 1567 Lovington, NM 88260	.65 x 5/168	Manzano 3-11-99
Doreen Welch 8547 East Arapahoe Rd. J408 Greenwood Village, CO 80112	11/336	Manzano 3-11-99
David A. Lynch, a single man P.O. Box 1904 Lovington, NM 88260	1/3584	Manzano 3-11-99
Ruth Ann Lemmons, sole and separate 1029 Tower Drive Cedar Hill, TX 75104	1/840	Manzano 3-26-2001
Amerada Hess Corporation 500 Dallas Street Houston, TX 77002	1/8	Manzano 4-1-96
Bob Phipps and wife Nayna P. Phipps P.O. Box 3172 West Somerset, KY 42501	91/16,464	Manzano 3-28-99
Robert H. and wife Maxine B. Hannifin P.O. Box 218 Midland, TX 79702	91/16,464	Manzano 3-28-99
Robert Neagle 824 W. Jefferson Avenue Lovington, NM 88260	1/16	Manzano 5-1-99
Freddy Earl Noack 1308 W. Avenue M Lovington, NM 88260	1/336	Manzano 4-29-99

MINERAL OWNER	INTEREST	LEASE STATUS
Mildred Arlene Gee 9449 Briar Forest Apt. #3607 Houston, TX 77063	1/1176	Manzano 3-26-2001
Linda Kay Young 4101 W. Juniper Tucson, AZ 85741	1/896	Manzano 4-30-2001
Estate of Vance O. Schultz, Deceased Rt. 4 Hogenville, KY 42748	1/1176	Manzano 4-30-99
Rodey, Dickason, Sloan, Akin & Robb, P.A. c/o Mr. James C. Ritchie P.O. Box 1888 Albuquerque, NM 87103	5/224	Manzano 1-10-2000
Roylene Klinglesmith 804 Bobwhite Drive Frisco, TX 75034	1/1176	Manzano 12-17-2001
Dr. Ralph Butts P.O. Drawer 13 Hurst, TX 76053	1/280	Manzano 4-24-2000
Mrs. Ruth Schup 7200 Karen Ft. Worth, TX 76118	1/280	Manzano 8-1-2001
Ruthie Marie Smith P.O. Box 77 Normanna, TX 78142	1/448	Manzano 4-29-99
Hazel Sinclair Brown P.O. Box 77 Normanna, TX 78142	1/448	Manzano 4-29-99
Betty Ann Voss P.O. Box 77 Normanna, TX 78142	1/448	Manzano 4-29-99

MINERAL OWNER	INTEREST	<u>LEASE</u> <u>STATUS</u>
Brian Cade Cox P.O. Box 342 Cottonwood, AZ 86326	1/3584	Manzano 5-1-99
Duane Leland Cox P.O. Box 342 Cottonwood, AZ 86326	1/3584	Manzano 5-1-99
Timothy Lee Cox P.O. Box 342 Cottonwood, AZ 86326	1/3584	Manzano 5-1-99
David A. Lynch formerly owned by Silvyn Butts Ponder P.O. Box 1904 Lovignton, NM 88260-1904	11/336	Unleased
Freda Crawford 2426 McKee Street Orange, TX 77630	1/392	Unleased
Mr. & Mrs. Walter Shields P.O. Box 334 Daingerfield, TX 75738	1/1176	Unleased
Mr. & Mrs. Choice B. Matthews 1000 Remschel Kerrville, TX 78028	1/784	Unleased
Oliver Wayne Butts 610 W. Hubbard, Suite 501 Coeurd'Alene, ID 83814	1/336	Unleased
Eutie Velma Andrew P.O. Box 1143 Karnes City, TX	1/112	Unleased
Alva Hagan 3216 Daniels Street Dallas, TX	1/168	Unleased

MINERAL OWNER	<u>INTEREST</u>	<u>LEASE</u> <u>STATUS</u>
Opal Poovey 510 Drexel El Dorado, AR	1/840	Unleased
L. Wayne Mahan 8400 N. Cactus Hobbs, NM 88241	3/32	Unleased
Estate of Mittie Kerr, deceased Route 3, 402 South Main Quitman, TX 75783	1/1176	Unleased
Estate of James T. Butts, Deceased 880 Tully #21 Houston, TX 77079	1/140	Unleased
Estate of Vernon Rue Evans, Deceased Rt. 1, Box 301 Brenham, TX 77833	1/1176	Unleased
Lawrence T. Cox P.O. Box 271 Solomon, AZ 85551	1/896	Unleased
Rue Paula Mitchell P.O. Box 2452 Globe, AZ 85501	1/896	Unleased

# BEFORE THE OIL CONSERVATION DIVISION

Santa Fe, New Mexico

Case No. <u>11688</u> Exhibit No. <u>2</u>
Submitted by: Manzano Oil Corporation
Hearing Date: January 23, 1997

### MANZANO OIL CORPORATION P.O. BOX 2107 ROSWELL, NEW MEXICO 88202-2107


#### AUTHORIZATION FOR EXPENDITURE

Date: December 16, 1996

Lease/Well "SV" Chipshot #2 Location 1000'FS	<u>. &amp; .</u>	467'FW	L Sec 11, T16	
				2,000'
Objective Zones Strawn Type Well Explor/O	<u> </u>	EST St	art Date rep	1, 1997
Intangible Costs:	Dru	Hole	Completion	Total
Surveying		800	\$	\$ 800
Lease Restoration		,000	¥	2,000
Location, Roads & Pit Liner		,000		15,000
Drlg-Footage: Depth 12,000'@ \$18.50/ft				222,000
Drilling-Daywork: 6 days @ \$4650 /day		,900		27,900
Completion Rig: 15 days @ \$1500 /day	<i></i> ,	, 500	22,500	22,500
Mud Logging: 15 days @ \$425 /day	6	,400	22,000	6,400
Drill Stem Tests: No 2		,000		7,000
Roustabouts, Trucking		,500	5,000	8,500
Mud Chemicals		,000	3,000	16,000
Cement & Services - Surface		,300		3,300
- Intermediate		,000		13,000
- Production	10	, 000	18,000	18,000
Open Hole Logging & Sidewall Cores	10	,000	18,000	10,000
	10	, 000	0 000	8,000
Tie In Logging & Perforation			8,000	•
Acidizing & Fracturing			8,000	8,000
Tk Batty Install & Electrification		000	5,000	5,000
Engineering & Geological Services		,000	1,000	5,000
Well Supervision		,500	5,500	9,000
Administrative Overhead		,000	2,500	7,500
Rental Tools & Equipment		,000	5,000	9,000
Permits, Title & Damages		,000	3,000	13,000
Water		,000	1,000	4,000
Miscellaneous Contingencies		,000	10,000	35,000
Gross Receipts Tax		,500	5,000	26,500
Total Intangible Costs:	3402	, 900	\$ 99,500	\$502,400
Mangible Costs:				
Tangible Costs: Casing:				
Conductor w/surface	, ,	500	ć	¢ 2 500
		,500	\$	\$ 2,500
		,400		8,400
	56,	,300	70 000	56,300
Prod - 12,000'of 5-1/2" @ \$ 6.50/ft			78,000	78,000
Tubing $-\frac{12,800' \text{ of } 2-7/8"}{}$ @ \$ 2.70/ft	_		34,600	34,600
Wellhead Equipment	5,	,000	2,500	7,500
Sucker Rods				
Packer & Sleeves			4,000	4,000
Down Hole Pump				
Pumping Unit & Prime Mover	_			
Float & Other Equipment	2,	500	5,000	7,500
Tanks, Flow Lines & Fittings			5,000	5,000
Separator/Heater-Treater				
Gas Lines & Meters			1,000	1,000
Miscellaneous		000	5,000	8,000
Gross Receipts Tax	4,	700	8,100	12,800
Total Tangible Costs:	82,	400	\$143,200	\$225,600
Total Well Costs:	485,	300	<u>\$242,700</u>	<u>\$728,000</u>
IT IS RECOGNIZED THAT THE AMOUNTS HEREIN ARE THIS AUTHORIZATION SHALL EXTEND TO THE ACTUAL OPERATION SPECIFIED, WHETHER MORE OR LESS THAT	COS	STS IN	CURRED IN CON	DUCTING TH

OPERATION SPECIFIED, WHETHER MORE OR LESS	THAN THAT SET OUT HEREIN.
MANZANO OIL CORPORATION	COMPANY
APPROVED Cocum	APPROVED BY:
D.E. Brown TITLE: Vice President, Engineering	BEFORE THE
DATE: December 16, 1996	OIL CONSERVATION DIVISION Santa Fe, New Mexico
	Case No. 11688 Exhibit No. 3
Se	ubmitted by: Manzano Oil Corporation

Hearing Date: <u>January 23, 1997</u>




### BEFORE THE OIL CONSERVATION DIVISION

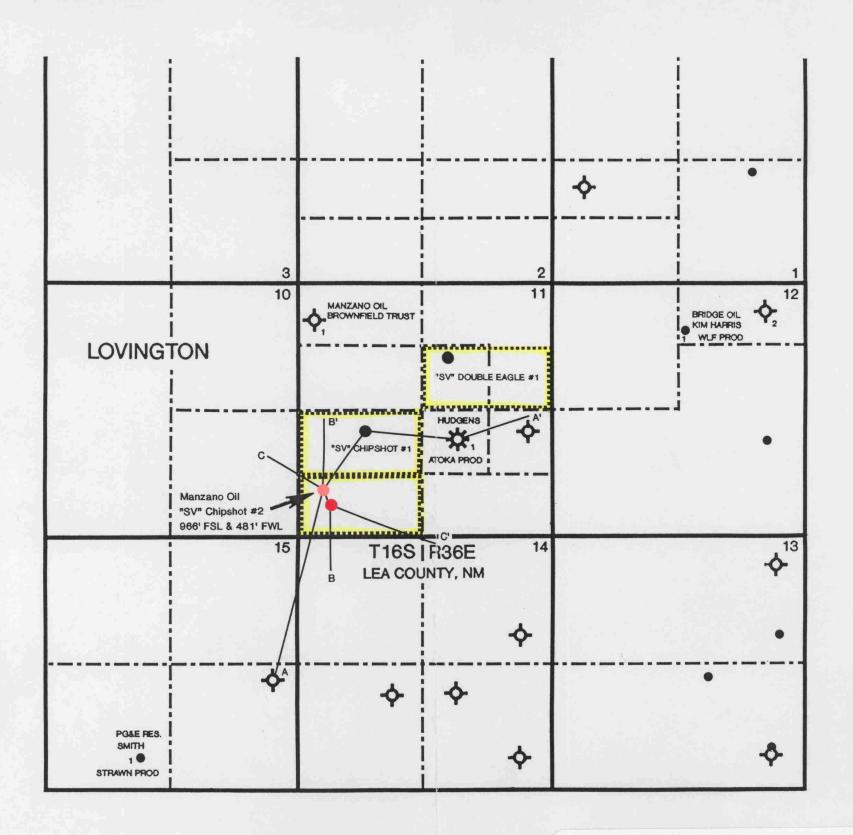
Santa Fe, New Mexico

Case No. <u>11688</u> Exhibit No. <u>7</u>

Submitted by: Manzano Oil Corporation

Hearing Date: January 23, 1997





"SV" CHIPSHOT #2 LOCATION
 REGULAR LOCATION
 80 ACRE PROPATION UNIT

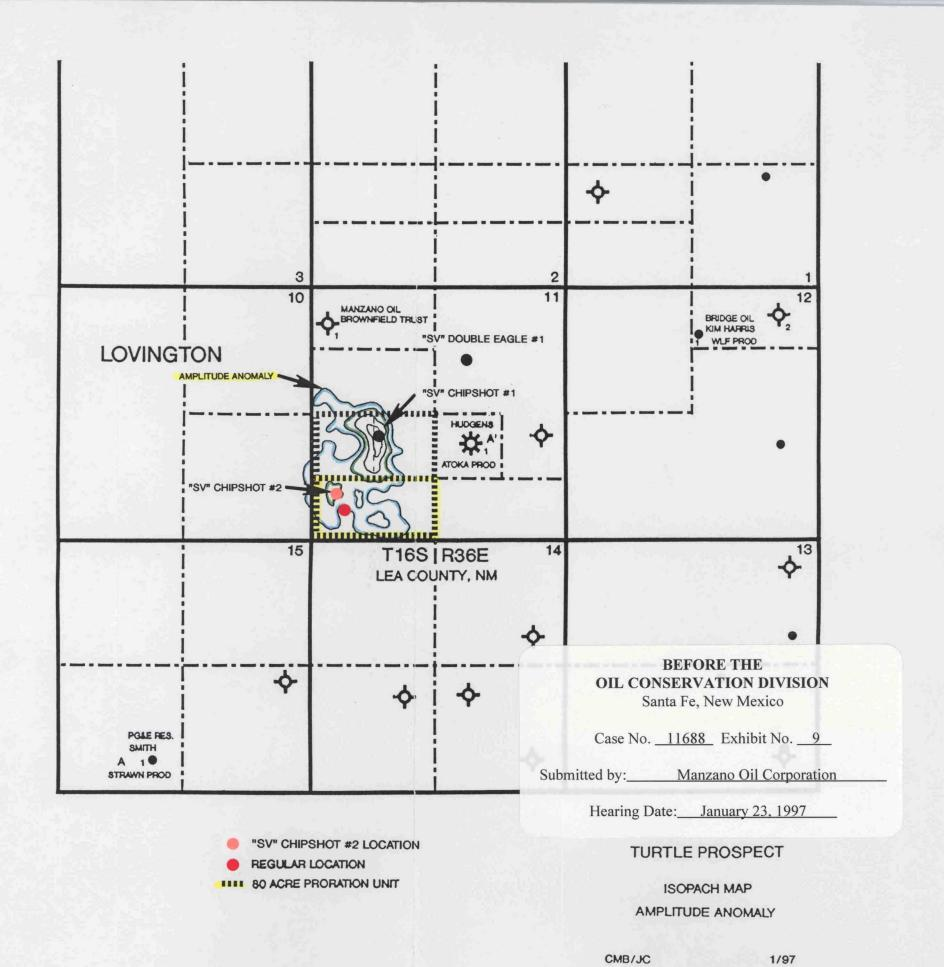
# BEFORE THE OIL CONSERVATION DIVISION

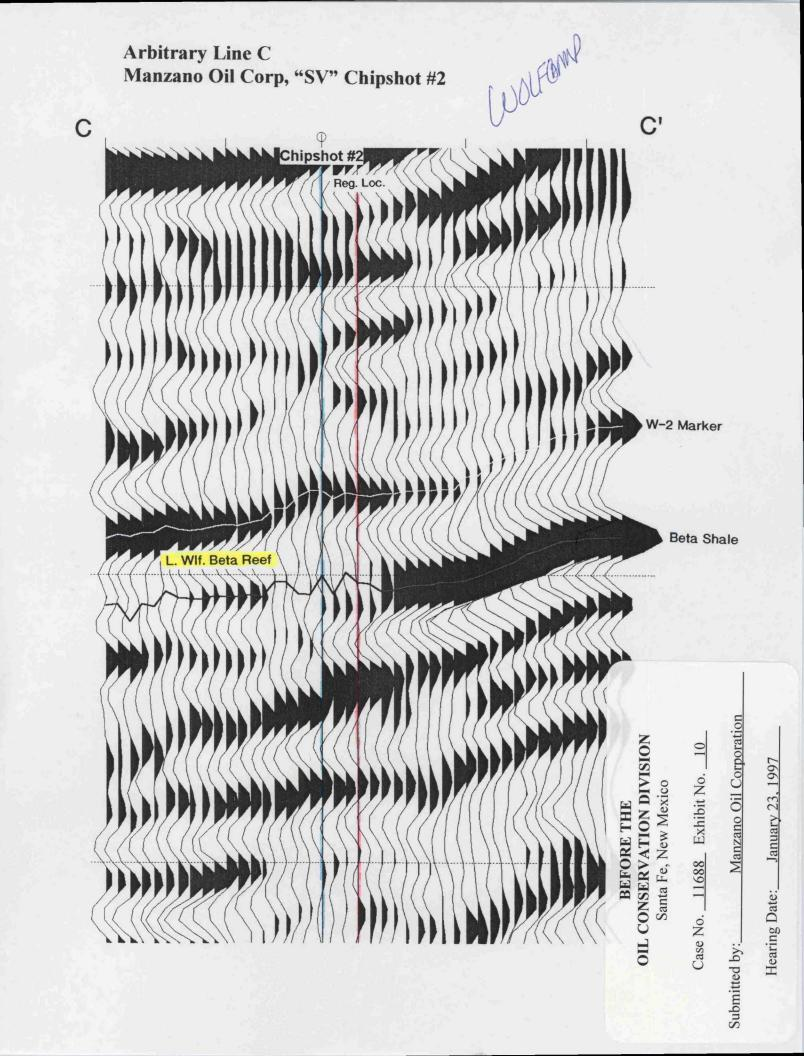
Santa Fe, New Mexico

Case No. <u>11688</u> Exhibit No. <u>6</u>

Submitted by: Manzano Oil Corporation

Hearing Date: January 23, 1997





#### **BEFORE THE**

#### **OIL CONSERVATION DIVISION**

NEW MEXICO DEPARTMENT OF ENERGY, MINERALS AND NATURAL RESOURCES

IN THE MATTER OF THE APPLICATION OF MANZANO OIL CORPORATION FOR COMPULSORY POOLING AND AN UNORTHODOX WELL LOCATION, LEA COUNTY, NEW MEXICO.

CASE NO. 11688

**AFFIDAVIT** 

STATE OF NEW MEXICO	)
	) ss
COUNTY OF SANTA FE	)

William F. Carr, authorized representative of Manzano Oil Corporation, the Applicant herein, being first duly sworn, upon oath, states that in accordance with the notice provisions of Rule 1207 of the New Mexico Oil Conservation Division the Applicant has attempted to find the correct addresses of all interested persons entitled to receive notice of this application and that notice has been given at the addresses shown on Exhibit "A" attached hereto as provided in Rule 1207.

William F. Carr

SUBSCRIBED AND SWORN to before me this ZZM day of January, 1997 by William F. Carr.

Notary Public

My Commission Expires:

#### CAMPBELL, CARR, BERGE & SHERIDAN, P.A.

LAWYERS

MICHAEL B. CAMPBELL WILLIAM F CARR BRADFORD C. SERGE MARK F SHERIOAN MICHAEL H FELDEWERT TANYA M TRUJILLO PAUL R OWEN JACK M. CAMPBELL OF COUNSEL

JEFFERSON PLACE SUITE I - IIO NORTH GUADALUPE

POST OFFICE BOX 2208 SANTA FE. NEW MEXICO 87504-2208

TELEPHONE (505) 988-4421

December 19, 1996 TELECOPIER: (505) 983-6043

**CERTIFIED MAIL** RETURN RECEIPT REQUESTED

TO ALL AFFECTED INTEREST OWNERS:

Re: Application of Manzano Oil Corporation for Compulsory Pooling and an Unorthodox Well Location, Lea County, New Mexico

To Whom it May Concern:

This letter is to advise you that Manzano Oil Corporation has filed the enclosed application with the New Mexico Oil Conservation Division seeking the force pooling of certain mineral interests in and under the S/2 SW/4 of Section 11, Township 16, South, Range 36 East, N.M.P.M., Lea County, New Mexico. Manzano Oil Corporation proposes to dedicate the referenced pooled unit to its "SV" Chipshot Well No. 2, at an unorthodox location 1000 feet from the South line and 467 feet from the West line of said Section 11.

This application has been set for hearing before a Division Examiner on January 9, 1997. You are not required to attend this hearing, but as an owner of an interest that may be subject to pooling, or otherwise affected by this application, you may appear and present testimony. Failure to appear at that time and become a party of record will preclude you from challenging the matter at a later date.

Parties appearing in cases have been requested by the Division (Memorandum 2-90) to file a Prehearing Statement substantially in the form prescribed by the Division. Prehearing statements should be filed by 4:00 o'clock p.m. on the Friday before a scheduled hearing.

Very truly yours,

ATTORNEY FOR MANZANO OIL CORPORATION

WFC:mlh

Enc.

Mr. Ken Barbe cc:

#### **EXHIBIT A**

Two Rivers Oil Company Post Office Box 112 Floreswille, TX 78114

Silvyn Butts Ponder 1008 Burton Hill Rd., Apt. 126 Ft Worth, TX 76114

Freda Crawford 2426 McKee Street Orange, TX 77630

Mr. and Mrs. Walter Shields Post Office Box 334 Daingerfield, TX 75638

Mr. and Mrs. Choice B. Matthews 1000 Remschel Kerrville, TX 78028

Oliver Wayne Butts 610 W. Hubbard Suite 501 Coeur D Alene, Idaho 83814

Eutie Velma Andrew Post Office Box 1143 Karnes City, TX 78118

Alva Hagan 3216 Daniels Street Dallas, TX 75206

L. Wayne Mahan 8400 N. Cactus Hobbs, NM 88241

AFFIDAVIT, Page 2 Mr. and Mrs. Noah Askew General Delivery Lindreth, NM 89029

Mr. James C. Ritchie c/o Rodey, Dickason, Sloan, Akin & Robb, P.A. Post Office Box 1888 Albuquerque, NM 87103

Estate of Mittie Kerr, Deceased Rt. 3, 402 South Main Quitman, TX 75783

Freddy Earl Noack 1308 W. Avenue M Lovington, NM 88260

Estate of James T. Butt, Deceased 880 Tully #21 Houston, TX 77079

Estate of Vernon Rue Evans, Deceased Rt. 1, Box 301 Brenham, TX 77833

Estate of Vance O. Schultz, Deceased Rt. 4 Hogenville, Kentucky 42748

Roylene Klinglesmith 804 Bobwhite Drive Frisco, TX 75034

Dr. Ralph Butts Post Office Drawer 13 Hurst, TX 76053 Mrs. Ruth Schup 7200 Karen Fort Worth, TX 76118

Mildred Arlene Gee 9449 Briar Forest Apt. #3607 Houston, TX 77063

Ruthie Marie Smith Post Office Box 77 Normanna, TX 78142

Claude Alvin Brown, Jr. Post Office Box 77 Normanna, TX 78142

Betty Ann Voss Post Office Box 77 Normanna, TX 78142

Lawrence T. Cox Post Office Box 271 Solomon, AZ 85551

Rue Paula Mitchell Post Office Box 2452 Globe, AZ 85501

Brian Cade Cox Post Office Box 342 Cottonwood, AZ 86326

Duane Leland Cox Post Office Box 342 Cottonwood, AZ 86326 Timothy Lee Cox Post Office Box 342 Cottonwood, AZ 86326

Linda Kay Young 4101 W. Jupiter Tucson, AZ 85741

Opal Poovey 510 Drexel El Dorado, AR 71730

Mr. Robert Neagle 824 W. Jefferson Lovington, NM 88260

Big Three Land Company Post Office Box 732 Lovington, NM 88260

Mr. and Mrs. John Britton Baker 910 N. Dalmont St. Hobbs, NM 88240

Thelma Bartholomew 926 Skymeadow Drive Placentia, CA 92670

E.H. Beardsley, et al.21 Casa Blanca EstatesParadise Valley, AZ 85253

Craig S. Beck, Co-Executor of the Estate of Dorothy L. Beck, Deceased Post Office Box 79 Tahoe Vista, CA 95732

AFFIDAVIT, Page 3 Mr. and Mrs. George W. Braggs Post Office Box 1042 Eunice, NM 88231

Mary A. Butler and Joseph M. Wells 2274 Montemar Avenue Escondido, CA 92027

Peter J. Campana 1900 S. Cirby Way, #66 Roseville, CA 95661

Caprock Pipe & Supply Post Office Box 1535 Lovington, NM 88260

Anthony Ray Cortez 108 Tulsa Hobbs, NM 88240

Shelby Deaderick, et ux. 28462 Acapulco Mission Viejo, CA 92692

Mary K. Dean 8565 Windy Ridge Trail Winters, CA 95694

George E. Donnell, et ux. 28444 Alava Mission Viejo, CA 92692

Betty Evenson, a widow c/o G. Forest Evenson 3119 Swift Circle Clovis, CA 95612

Mr. and Mrs. Ernest Fennell 260-N-650-E Vernal, UT 84078

Rodney Flemmons, et ux. East Star Route, Box 3C Lovington, NM 88260

Helen Denny Fossette 5640 South Bend Street Las Vegas, NV 89122

Walter N.F. Hanson 238 Eagle Lane West Palmdale, CA 93551

Charlene Hopkins, a widow Post Office Box 516 Cloudcroft, NM 88317

Mr. and Mrs. Donald L. Lanford West Star Route, Box 614 Lovington, NM 88260

Ted Littlejohns and Caroline Littlejohns, Trustees 1405 Thunderbird St. Bakersfield, CA 93309

Max Lustig, et al. 3750 Hudson Manor Terrace Bronx, NY 10463

Irene Maertens, et al. 4362 Dean Drive Ventura, CA 93003

AFFIDAVIT, Page 4 Ojavan Investors, Inc. 6253 Hollywood Blvd., #614 Los Angeles, CA 90028

Gerald K. Pardon 4325 Canterbury Rd. Riverside, CA 92504

Derek H. Parker Post Office Box 521 San Bruno, CA 94066

Scott Parker 1001 N. Pecos, #75 Las Vegas, NV 89101

Billy G. Petree, et ux. Post Office Box 356 Hagerman, NM 88232

Mr. and Mrs. Eddie Robinson 14661 Trader's Path Orlando, FL 32837

Michael Thomas Robinson 809 E. 5th Street Roswell, NM 88201

Gary B. Roulston 308 E. Luna Hobbs, NM 88240

Mr. and Mrs. R.R. Roulston 608 E. Luna Hobbs, NM 88240

Genee H. Schubert, Trustee 1100 Rose Lane Hobbs, NM 88240

AFFIDAVIT, Page 5 Mr. and Mrs. Kenneth Shields Post Office Box 1256 Lovington, NM 88260

Mary Lynn Simkins 419 A. East Commonwealth Fullerton, CA 92632

Mr. and Mrs. Meredith Smith Post Office Box 875 Hobbs, NM 88240

Wanda B. Smith Post Office Box 907 Rosamond, CA 93560

Mr. and Mrs. Ebodio Soto 301 E. Jackson Lovington, NM 88260

Bill G. and Jack A. Taylor 1106 N. County Club Carlsbad, NM 88220

Mr. and Mrs. Walter H. Yahn Post Office Box 2979 Crestline, CA 92325

Estate of Mary Jo Dodson 206 Old Eagle Pass Road Carrizzo Springs, TX 78834

Madley Dodson Bailey, a/k/a Madlyn and Madelyn Dodson Bailey, dealing in her S&SP Post Office Box 62 Carrizzo Springs, TX 78834 Elva Moad, a single woman 603 West 9th Street Cisco, TX 76437

River Oaks Trust Company Trustee of the Louise S. Longcope Tr. Post Office Box 13120 Houston, TX 77219

C.S. Longcope, dealing in his sole and separate property 2003 Elizabeth Brownwood, TX 76801

Harry H. Jung and his wife Virginia M. Jung Post Office Box 456 Crosbyton, TX 79322

Nova Jean Marley, dealing in her sole and separate property 211 S. Farmer Crosbyton, TX 79322

Carl A. Schellinger and his wife Gloria Schellinger Post Office Box 447 Roswell, NM 88202-0447

Chesapeake Operating Inc. Post Office Box 54525 Oklahoma City, OK 73154

# BEFORE THE OIL CONSERVATION DIVISION Santa Fe, New Mexico

Case No. 11688 Exhibit No. 5

Submitted by: <u>Manzano Oil Corporation</u>

Hearing Date: January 23, 1997



P.O. Box 2107 Roswell, New Mexico 88202-2107 (505) 623-1996 FAX (505) 625-2620

December 16, 1996

CERTIFIED MAIL RETURN RECEIPT REQUESTED

Estate of Vernon Rue Evans Rt. 1, Box 301 Brenham, TX 77833

Re:

SW/4 Section 11, 16S-36E

"SV" Chipshot #2

Lea County, New Mexico

Turtle Prospect

#### Gentlemen:

We are proposing the drilling of the "SV" Chipshot #2 in the SW/4 of Section 11, T-16-S, R-36-E, Lea County, New Mexico. The legal location for the well is 1000' FSL & 467' FWL and will be drilled to a depth of 12,000' to test the Strawn formation.

You have previously been extended an opportunity to lease your mineral rights by Manzano Oil Corporation and having not reached a lease agreement with you, we now request your participation in the above described well. Your election to participate shall be evidenced by your execution of an AFE and Joint Operating Agreement, naming Manzano as operator, and payment of your proportionate share of the drilling cost.

We would appreciate your notifying us as to your election on or before January 15, 1997 as we anticipate commencing the well in February 1997. Should you respond affirmatively, Manzano will provide a Joint Operating Agreement along with an invoice for your drilling cost.

Thank you for your attention to this matter.

Sincerely, Kenneth Barbe, Jn.

Kenneth Barbe, Jr.

Enc: AFE dated December 16, 1996

BEFORE THE OIL CONSERVATION DIVISION

Santa Fe, New Mexico

Case No. <u>11688</u> Exhibit No. <u>4</u>

Submitted by: Manzano Oil Corporation

Hearing Date: January 23, 1997



P.O. Box 2107 Roswell, New Mexico 88202-2107 (505) 623-1996 FAX (505) 625-2620

December 16, 1996

Oliver Wayne Butts 610 W. Hubbard Suite 501 Coeurd" Alene, ID 83814

Re:

SW/4 Section 11, 16S-36E

"SV" Chipshot #2

Lea County, New Mexico

Turtle Prospect

Dear Mr. Butts:

We are proposing the drilling of the "SV" Chipshot #2 in the SW/4 of Section 11, T-16-S, R-36-E, Lea County, New Mexico. The legal location for the well is 1000' FSL & 467' FWL and will be drilled to a depth of 12,000' to test the Strawn formation.

You have previously been extended an opportunity to lease your mineral rights by Manzano Oil Corporation and having not reached a lease agreement with you, we now request your participation in the above described well. Your election to participate shall be evidenced by your execution of an AFE and Joint Operating Agreement, naming Manzano as operator, and payment of your proportionate share of the drilling cost.

We would appreciate your notifying us as to your election on or before January 15, 1997 as we anticipate commencing the well in February 1997. Should you respond affirmatively, Manzano will provide a Joint Operating Agreement along with an invoice for your drilling cost.

Thank you for your attention to this matter.

Sincerely,

Kenneth Barbe, Jr.

Enc: AFE dated December 16, 1996

Kenneth Barbe, Jrs.



P.O. Box 2107 Roswell, New Mexico 88202-2107 (505) 623-1996 FAX (505) 625-2620

December 16, 1996

Eutie Velma Andrew P. O. Box 1143 Karnes City, TX

Re: SW/4 Section 11, 16S-36E

"SV" Chipshot #2

Lea County, New Mexico

Turtle Prospect

Dear Ms. Andrew:

We are proposing the drilling of the "SV" Chipshot #2 in the SW/4 of Section 11, T-16-S, R-36-E, Lea County, New Mexico. The legal location for the well is 1000' FSL & 467' FWL and will be drilled to a depth of 12,000' to test the Strawn formation.

You have previously been extended an opportunity to lease your mineral rights by Manzano Oil Corporation and having not reached a lease agreement with you, we now request your participation in the above described well. Your election to participate shall be evidenced by your execution of an AFE and Joint Operating Agreement, naming Manzano as operator, and payment of your proportionate share of the drilling cost.

We would appreciate your notifying us as to your election on or before January 15, 1997 as we anticipate commencing the well in February 1997. Should you respond affirmatively, Manzano will provide a Joint Operating Agreement along with an invoice for your drilling cost.

Thank you for your attention to this matter.

Sincerely,

Kenneth Barbe, Jr.

Enc: AFE dated December 16, 1996

Kanneth Barke, Jr.



P.O. Box 2107 Roswell, New Mexico 88202-2107 (505) 623-1996 FAX (505) 625-2620

December 16, 1996

Alva Hagan 3216 Daniels Street Dallas, TX 75206

Re: SW/4 Section 11, 16S-36E

"SV" Chipshot #2

Lea County, New Mexico

**Turtle Prospect** 

Dear Mr. Hagan:

We are proposing the drilling of the "SV" Chipshot #2 in the SW/4 of Section 11, T-16-S, R-36-E, Lea County, New Mexico. The legal location for the well is 1000' FSL & 467' FWL and will be drilled to a depth of 12,000' to test the Strawn formation.

You have previously been extended an opportunity to lease your mineral rights by Manzano Oil Corporation and having not reached a lease agreement with you, we now request your participation in the above described well. Your election to participate shall be evidenced by your execution of an AFE and Joint Operating Agreement, naming Manzano as operator, and payment of your proportionate share of the drilling cost.

We would appreciate your notifying us as to your election on or before January 15, 1997 as we anticipate commencing the well in February 1997. Should you respond affirmatively, Manzano will provide a Joint Operating Agreement along with an invoice for your drilling cost.

Thank you for your attention to this matter.

Sincerely,

Kenneth Barbe, Jr.

Enc: AFE dated December 16, 1996

Kenneth Barbe, An



P.O. Box 2107 Roswell, New Mexico 88202-2107 (505) 623-1996 FAX (505) 625-2620

December 16, 1996

Opal Poovey 510 Drexel El Dorado, AR 71730

Re:

SW/4 Section 11, 16S-36E

"SV" Chipshot #2

Lea County, New Mexico

Turtle Prospect

Dear Ms. Poovey:

We are proposing the drilling of the "SV" Chipshot #2 in the SW/4 of Section 11, T-16-S, R-36-E, Lea County, New Mexico. The legal location for the well is 1000' FSL & 467' FWL and will be drilled to a depth of 12,000' to test the Strawn formation.

You have previously been extended an opportunity to lease your mineral rights by Manzano Oil Corporation and having not reached a lease agreement with you, we now request your participation in the above described well. Your election to participate shall be evidenced by your execution of an AFE and Joint Operating Agreement, naming Manzano as operator, and payment of your proportionate share of the drilling cost.

We would appreciate your notifying us as to your election on or before January 15, 1997 as we anticipate commencing the well in February 1997. Should you respond affirmatively, Manzano will provide a Joint Operating Agreement along with an invoice for your drilling cost.

Thank you for your attention to this matter.

Sincerely,

Kenneth Barbe, Jr.

Enc: AFE dated December 16, 1996

Kenneth Barbe, fr.



P.O. Box 2107 Roswell, New Mexico 88202-2107 (505) 623-1996 FAX (505) 625-2620

December 16, 1996

Estate of James T. Butts 880 Tully #21 Houston, TX 77079

Re: SW/4 Section 11, 16S-36E

"SV" Chipshot #2

Lea County, New Mexico

Turtle Prospect

#### Gentlemen:

We are proposing the drilling of the "SV" Chipshot #2 in the SW/4 of Section 11, T-16-S, R-36-E, Lea County, New Mexico. The legal location for the well is 1000' FSL & 467' FWL and will be drilled to a depth of 12,000' to test the Strawn formation.

You have previously been extended an opportunity to lease your mineral rights by Manzano Oil Corporation and having not reached a lease agreement with you, we now request your participation in the above described well. Your election to participate shall be evidenced by your execution of an AFE and Joint Operating Agreement, naming Manzano as operator, and payment of your proportionate share of the drilling cost.

We would appreciate your notifying us as to your election on or before January 15, 1997 as we anticipate commencing the well in February 1997. Should you respond affirmatively, Manzano will provide a Joint Operating Agreement along with an invoice for your drilling cost.

Thank you for your attention to this matter.

Sincerely,

Kenneth Barbe, Jr.

Enc: AFE dated December 16, 1996

Kenneth Barbe, Jr.



P.O. Box 2107 Roswell, New Mexico 88202-2107 (505) 623-1996 FAX (505) 625-2620

December 16, 1996

Estate of Mittie Kerr Route 3, 402 South Main Quitman, TX 75783

Re:

SW/4 Section 11, 16S-36E

"SV" Chipshot #2

Lea County, New Mexico

**Turtle Prospect** 

#### Gentlemen:

We are proposing the drilling of the "SV" Chipshot #2 in the SW/4 of Section 11, T-16-S, R-36-E, Lea County, New Mexico. The legal location for the well is 1000' FSL & 467' FWL and will be drilled to a depth of 12,000' to test the Strawn formation.

You have previously been extended an opportunity to lease your mineral rights by Manzano Oil Corporation and having not reached a lease agreement with you, we now request your participation in the above described well. Your election to participate shall be evidenced by your execution of an AFE and Joint Operating Agreement, naming Manzano as operator, and payment of your proportionate share of the drilling cost.

We would appreciate your notifying us as to your election on or before January 15, 1997 as we anticipate commencing the well in February 1997. Should you respond affirmatively, Manzano will provide a Joint Operating Agreement along with an invoice for your drilling cost.

Thank you for your attention to this matter.

Sincerely,

Kenneth Barbe, Jr.

Kenneth Barbe, Jr.



P.O. Box 2107 Roswell, New Mexico 88202-2107 (505) 623-1996 FAX (505) 625-2620

December 16, 1996

Estate of Choice B. Matthews 1000 Remschel Kerrville, TX 78028

Re:

SW/4 Section 11, 16S-36E

"SV" Chipshot #2

Lea County, New Mexico

Turtle Prospect

#### Gentlemen:

We are proposing the drilling of the "SV" Chipshot #2 in the SW/4 of Section 11, T-16-S, R-36-E, Lea County, New Mexico. The legal location for the well is 1000' FSL & 467' FWL and will be drilled to a depth of 12,000' to test the Strawn formation.

You have previously been extended an opportunity to lease your mineral rights by Manzano Oil Corporation and having not reached a lease agreement with you, we now request your participation in the above described well. Your election to participate shall be evidenced by your execution of an AFE and Joint Operating Agreement, naming Manzano as operator, and payment of your proportionate share of the drilling cost.

We would appreciate your notifying us as to your election on or before January 15, 1997 as we anticipate commencing the well in February 1997. Should you respond affirmatively, Manzano will provide a Joint Operating Agreement along with an invoice for your drilling cost.

Thank you for your attention to this matter.

Sincerely,

Kenneth Barbe, Jr.

Kenneth Burbe Ja



P.O. Box 2107 Roswell, New Mexico 88202-2107 (505) 623-1996 FAX (505) 625-2620

December 16, 1996

Duella Shields
P. O. Box 334
Daingerfield, TX 75738

Re:

SW/4 Section 11, 16S-36E

"SV" Chipshot #2

Lea County, New Mexico

Turtle Prospect

Dear Ms. Shields:

We are proposing the drilling of the "SV" Chipshot #2 in the SW/4 of Section 11, T-16-S, R-36-E, Lea County, New Mexico. The legal location for the well is 1000' FSL & 467' FWL and will be drilled to a depth of 12,000' to test the Strawn formation.

You have previously been extended an opportunity to lease your mineral rights by Manzano Oil Corporation and having not reached a lease agreement with you, we now request your participation in the above described well. Your election to participate shall be evidenced by your execution of an AFE and Joint Operating Agreement, naming Manzano as operator, and payment of your proportionate share of the drilling cost.

We would appreciate your notifying us as to your election on or before January 15, 1997 as we anticipate commencing the well in February 1997. Should you respond affirmatively, Manzano will provide a Joint Operating Agreement along with an invoice for your drilling cost.

Thank you for your attention to this matter.

Sincerely,

Kenneth Barbe, Jr.

Kenneth Bube, Jr



P.O. Box 2107 Roswell, New Mexico 88202-2107 (505) 623-1996 FAX (505) 625-2620

December 16, 1996

Freda Crawford 2426 McKee Street Orange, TX 77630

Re:

SW/4 Section 11, 16S-36E

"SV" Chipshot #2

Lea County, New Mexico

Turtle Prospect

Dear Ms. Crawford:

We are proposing the drilling of the "SV" Chipshot #2 in the SW/4 of Section 11, T-16-S, R-36-E, Lea County, New Mexico. The legal location for the well is 1000' FSL & 467' FWL and will be drilled to a depth of 12,000' to test the Strawn formation.

You have previously been extended an opportunity to lease your mineral rights by Manzano Oil Corporation and having not reached a lease agreement with you, we now request your participation in the above described well. Your election to participate shall be evidenced by your execution of an AFE and Joint Operating Agreement, naming Manzano as operator, and payment of your proportionate share of the drilling cost.

We would appreciate your notifying us as to your election on or before January 15, 1997 as we anticipate commencing the well in February 1997. Should you respond affirmatively, Manzano will provide a Joint Operating Agreement along with an invoice for your drilling cost.

Thank you for your attention to this matter.

Sincerely,

Kenneth Barbe, Jr.
Kenneth Barbe, Jr.



P.O. Box 2107 Roswell, New Mexico 88202-2107 (505) 623-1996 FAX (505) 625-2620

December 16, 1996

Silvyn Butts Ponder 1008 Burton Hill Rd., Apt. 126 Ft. Worth, TX 76114

Re: SW/4 Section 11, 16S-36E

"SV" Chipshot #2

Lea County, New Mexico

Turtle Prospect

Dear Ms. Ponder:

We are proposing the drilling of the "SV" Chipshot #2 in the SW/4 of Section 11, T-16-S, R-36-E, Lea County, New Mexico. The legal location for the well is 1000' FSL & 467' FWL and will be drilled to a depth of 12,000' to test the Strawn formation.

You have previously been extended an opportunity to lease your mineral rights by Manzano Oil Corporation and having not reached a lease agreement with you, we now request your participation in the above described well. Your election to participate shall be evidenced by your execution of an AFE and Joint Operating Agreement, naming Manzano as operator, and payment of your proportionate share of the drilling cost.

We would appreciate your notifying us as to your election on or before January 15, 1997 as we anticipate commencing the well in February 1997. Should you respond affirmatively, Manzano will provide a Joint Operating Agreement along with an invoice for your drilling cost.

Thank you for your attention to this matter.

Sincerely,

Kenneth Barbe, Jr.

Kinneth Barbe, fr.



P.O. Box 2107 Roswell, New Mexico 88202-2107 (505) 623-1996 FAX (505) 625-2620

December 16, 1996

Rue Paula Mitchell P. O. Box 2452 Globe, AZ 85501

Re: SW/4 Section 11, 16S-36E

"SV" Chipshot #2

Lea County, New Mexico

Turtle Prospect

Dear Ms. Mitchell:

We are proposing the drilling of the "SV" Chipshot #2 in the SW/4 of Section 11, T-16-S, R-36-E, Lea County, New Mexico. The legal location for the well is 1000' FSL & 467' FWL and will be drilled to a depth of 12,000' to test the Strawn formation.

You have previously been extended an opportunity to lease your mineral rights by Manzano Oil Corporation and having not reached a lease agreement with you, we now request your participation in the above described well. Your election to participate shall be evidenced by your execution of an AFE and Joint Operating Agreement, naming Manzano as operator, and payment of your proportionate share of the drilling cost.

We would appreciate your notifying us as to your election on or before January 15, 1997 as we anticipate commencing the well in February 1997. Should you respond affirmatively, Manzano will provide a Joint Operating Agreement along with an invoice for your drilling cost.

Thank you for your attention to this matter.

Sincerely,

Kenneth Bushe, Kenneth Barbe, Jr.



P.O. Box 2107 Roswell, New Mexico 88202-2107 (505) 623-1996 FAX (505) 625-2620

December 16, 1996

L. Wayne Mahan 8400 N. Cactus Hobbs, NM 88241

Re: SW/4 Section 11, 16S-36E

"SV" Chipshot #2

Lea County, New Mexico

Turtle Prospect

Dear Mr. Mahan:

We are proposing the drilling of the "SV" Chipshot #2 in the SW/4 of Section 11, T-16-S, R-36-E, Lea County, New Mexico. The legal location for the well is 1000' FSL & 467' FWL and will be drilled to a depth of 12,000' to test the Strawn formation.

You have previously been extended an opportunity to lease your mineral rights by Manzano Oil Corporation and having not reached a lease agreement with you, we now request your participation in the above described well. Your election to participate shall be evidenced by your execution of an AFE and Joint Operating Agreement, naming Manzano as operator, and payment of your proportionate share of the drilling cost.

We would appreciate your notifying us as to your election on or before January 15, 1997 as we anticipate commencing the well in February 1997. Should you respond affirmatively, Manzano will provide a Joint Operating Agreement along with an invoice for your drilling cost.

Thank you for your attention to this matter.

Sincerely,

Kenneth Barbe, Jr.

Enc: AFE dated December 16, 1996

Kenneth Barbe, Jr.



P.O. Box 2107 Roswell, New Mexico 88202-2107 (505) 623-1996 FAX (505) 625-2620

December 16, 1996

Lawrence T. Cox P. O. Box 271 Solomon, AZ 85551

Re: SW/4 Section 11, 16S-36E

"SV" Chipshot #2

Lea County, New Mexico

Turtle Prospect

Dear Mr. Cox:

We are proposing the drilling of the "SV" Chipshot #2 in the SW/4 of Section 11, T-16-S, R-36-E, Lea County, New Mexico. The legal location for the well is 1000' FSL & 467' FWL and will be drilled to a depth of 12,000' to test the Strawn formation.

You have previously been extended an opportunity to lease your mineral rights by Manzano Oil Corporation and having not reached a lease agreement with you, we now request your participation in the above described well. Your election to participate shall be evidenced by your execution of an AFE and Joint Operating Agreement, naming Manzano as operator, and payment of your proportionate share of the drilling cost.

We would appreciate your notifying us as to your election on or before January 15, 1997 as we anticipate commencing the well in February 1997. Should you respond affirmatively, Manzano will provide a Joint Operating Agreement along with an invoice for your drilling cost.

Thank you for your attention to this matter.

Sincerely.

Kenneth Barbe, Jr.

Enc: AFE dated December 16, 1996

Kenneth Barbe, fr.