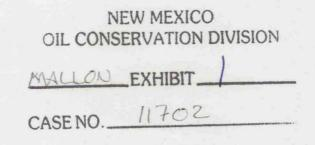


N				Red Outline = Po	
*		Scale 1:1	8545.45		
1	0.1 0.	0.1 0.3	2 0.3 0.4	0.5 miles	

Delaware Basin	- Lea NE
Pooling Acr	
Lea County, Ne	
	1/7/96



and the states as a

Mallon Oil Company

Denver Colorado 🔹 Carispad. New Mexico

December 6, 1996

via Cartified Mail

Ayco Energy, LLC 5524 Bee Cave Road, Suite C-3 Austin, TX 18746

Attn: Jonn Asmun

Re: Mescalero Ridge Unit 30 No. 4 SWNE Section 30, T19S-R34E Lea County, NM

Gentlemen:

Mailon Cill Company hereby proposes the chilling of a 13,300' Morrow Test Weil at the abovecaptioned location. The spacing unit for said Test Weil would be the north half of Section 30. Enclosed is an AFE for your evaluation. Should you wish to participate in said Test Weil, the parties would enter into a mutually acceptable UCA covering the spacing unit. In the event you do not wish to participate in said Test Weil. Mailon respectfully requests a farmout of your leasehold interest under the following terms and conditions.

- Mailon would chill a Test Weil to a total depth of 13,300'.
- Should Mailon complete a productive bill and/or gas well, you would assign Mailon all of your rights, title and interest in the north half of Section 30 from the surface down to 100' below total cepth chiled.
- You would reserve an overriging royality in equal to the difference between twenty-five percent (25%) and current lease burdens.

Mailon desires to soud this well around the first of the year. Your prompt attention to this matter is greatly appreciated.

Sincerely,

Madon Cil Company

Randy Staicup/CPL Vice President, Land

enclosures

NEW MEXICO ONSERVATION DIVISION EXHIBIT_ 11702 CASENO

and the second second

Mallon Oil Company

Deriver: Colorado 🔹 Carisbad, New Mexico

December 6, 1996

via Cartified Mail

Janice Sheiton Crebos 3769 N. Camino Leamana Tucson, AZ 35716

Re: Mescalero Ridge Unit 30 No. 4 SWNE Section 30, T19S-R34E Lea County, NM

Gentlemen:

Mailon Oil Company hereby proposes the drilling of a 13,300' Morrow Test Weil at the abovecaptioned location. The spacing unit for said Test Weil would be the north half of Section 30. Enclosed is an AFE for your evaluation. Should you wish to participate in said Test Weil, the parties would enter into a mutually acceptable UCA covering the spacing unit. In the event you do not wish to participate in said Test. Weil, Mailon respectfully reduests a farmout of your easenoid interest under the following terms and conditions.

- 1. Mailon would chill a Test Weil to a total depth of 13,300'
- Should Mailon complete a productive oil and/or gas well, you would assign Mailon all of your rights, title and interest in the north half of Section 30 from the surface down to 100' below total depth dnilled.
- You would reserve an overheing royality in equal to the difference between twenty-five percent (25%) and current lease burdens.

Mailon desires to soud this well around the first of the year. Your prompt attention to this matter is greatly appreciated.

Sincerely,

Mailon Cil Company

Randy Stalcup/CPL

Vice President, Land

anciosures

وي بالمحمود و المحمد

Mallon Oil Company

Denver Colorado 🔸 Carisbad, New Mexico

December 6, 1996

via Certified Mail

Bankhead Admin/Acctg. Trust 4201 Potomac Dailas, TX 75205

Attn: Grace and Chanes K. Bankhead

Re: Mescalero Ridge Unit 30 No. 4 SWNE Section 30, T19S-R34E Lea County, NM

Gentlemen:

Mailon Oil Company hereby proposes the aniling of a 13,300' Morrow Test Well at the abovecaptioned location. The spacing unit for said Test Well would be the north half of Section 30. Enclosed is an AFE for your evaluation. Should you wish to participate in said Test Well, the parties would enter into a mutually acceptable JCA covering the spacing unit. In the event you do not wish to participate in said Test Well, Mailon respectfully requests a farmout of your easehold interest under the following terms and conditions.

- 1. Mailon would dnil a Test 'Well to a total depth of 13,300'.
- Should Mailon complete a productive oil and/or gas well, you would assign Mailon all of your rights, title and interest in the north half of Section 30 from the surface down to 100' below total cepth drilled.
- You would reserve an overheing royalty in equal to the difference between twenty-five percent (25%) and current lease purdens.

Mailon desires to soud this well around the first of the year. Your promot attention to this matter is greatly appreciated.

Sincerely,

Mailon Cil Company/

Randy Staicup, QPL Vice President, Land

enclosures

Mallon Oil Company

Cenver Colorado 🔸 Carisbad, New Mexico

December 6, 1996

via Cartified Maii

Mr. Robert W. Kent P.C. Box 630741 Houston, TX: 77263-0741

Re: Mescalero Ridge Unit 30 No. 4 SWNE Section 30, T19S-R34E Lea County, NM

Gentlemen:

Mailon Oil Company nerepy proposes the chiling of a 13,300' Morrow Test Weil at the abovecaptioned location. The spacing unit for said Test Weil would be the norm half of Section 30. Enclosed is an AFE for your evaluation. Should you wish to participate in said Test Weil, the parties would enter into a mutually acceptable UCA covering the spacing unit. In the event you do not wish to participate in said Test Weil. Mailon respectfully reduests a farmout of your leasenoid interest under the following terms and conditions.

- 1. Mailon would drill a Test Weil to a total depth of 13,300'
- Should Mailon complete a productive oil and/or gas well, you would assign Mailon all of your rights, title and interest in the north half of Section 30 from the surface down to 100' below total cepth chiled.
- You would reserve an overticing royalty in equal to the difference between twenty-five percent (25%) and durrent lease purcens.

Mailon desires to spud this well around the first of the year. Your promot attention to this matter is greatly appreciated.

Sincerely,

Mailon Cil Company

Randy Staicup/ CPL Vice President: Land

enciosures

an a she tangan gang

Mallon Oil Company

- Denver Colorado 🔸 - Carisbad, New Mexico

December 5, 1996

via Certified Maii

Nortex Corporation 1415 Louisiana St., Suite 3100 Houston, TX 77027-7353

Re: Mescalero Ridge Unit 30 No. 4 SWNE Section 30, T19S-R34E Lea County, NM

Gentlemen:

Mailon Cil Company hereby proposes the chiling of a 13,800' Morrow Test Weil at the abovecaptioned location. The spacing unit for said Test Weil would be the north half of Section 30. Enclosed is an AFE for your evaluation. Should you wish to participate in said Test Weil, the parties would enter into a mutually acceptable UCA covering the spacing unit. In the event you do not wish to participate in said Test Weil, Mailon respectfully requests a farmout of your leasehold interest under the following terms and conditions.

- 1. Mailon would chill a Test Weil to a total depth of 13,300'
- Should Mailon complete a productive oil and/or gas well, you would assign Mailon all of your rights, title and interest in the north half of Section 30 from the surface down to 100' below total depth dnilled.
- You would reserve an overriding royalty in equal to the difference between twenty-five percent. 25% and current lease purcens.

Mailon desires to spud this well around the first of the year. Your prompt attention to this matter is greatly appreciated.

Sincerely,

Mailon Cil Company

Randy Staicup, CPL

Vice President Land

enclosures

an and Repairing Chevra

 $M_{allon} O_{il} C_{ompany}$

Denver Colorado 🔸 Carisbad, New Mexico

December 6, 1996

via Certified Maii

Erignthawk/Burkhard Venture PC Box 79798 Houston, TX 77279-9798

Attn: Jim Carroll

Re: Mescalero Ridge Unit 30 No. 4 SWNE Section 30, T19S-R34E Lea County, NM

Gentlemen:

Mailon Cil Company hereby proposes the drilling of a 13.300' Morrow Test Weil at the abovecaptioned location. The spacing unit for said Test Weil would be the north half of Section 30. Enclosed is an AFE for your evaluation. Should you wish to participate in said Test Weil, the parties would enter into a mutually acceptable JCA covering the spacing unit. In the event you do not wish to participate in said Test Weil, Mailon respectfully reduests a farmout of your leasehold interest under the following terms and conditions.

- 1. Mailon would chill a Test Weil to a total depth of 13,300'
- Should Mailon complete a productive oil and/or gas well, you would assign Mailon all of your rights, title and interest in the north half of Section 30 from the surface down to 100' below total depth drilled.
- You would reserve an overnoing royalty in equal to the difference between twenty-five percent (25%) and current lease burdens.

Mailon desires to spud this well around the first of the year. Your prompt attention to this matter is greatly appreciated.

Sincerely.

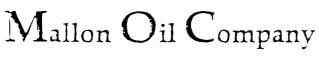
Mailon Cil Company

Randy Staicup, CPL

Vice President, Land

enclosures

a citation Resources subsidiary



Denver/Colorado 🔸 Carisbad/New Mexico

November 20, 1996

Via Certified Mail

Buriington Resources 3300 N. "A" Street, Bldg. 5 Midland, TX 79701-5406

Attn: Leslyn Swierc

Re: Mescalero Ridge Unit 30 No. 4 C NE/4 Section 30-T19S-R34E Lea County, NM

Gentlemen:

Mallon Oil Company hereby proposes the drilling of a 13,800' Morrow Test Well at the above captioned location. The spacing unit for said Test Weil would be the North half of Section 30. Enclosed is an AFE for your evaluation. Should Devon wish to participate in said Test Weil, the parties would enter into a mutually acceptable JOA covering the spacing unit.

In the event Devon does not wish to participate in said Test Well, Mallon respectfully requests a farmout of your leasehold interest covering the spacing unit under the following terms and conditions:

- 1. Mailon would drill a Test Weil to a total depth of 13,800'.
- 2. Should Mallon complete a productive gas well; Devon would assign Mallon all of its right, title and interest in the N/2 of Section 30 from the surface down to 100' below total depth drilled.
- 3. Devon would reserve an overriding royaity equal to the difference between twenty-two percent (22%) and current lease burdens.

Mallon desires to spud this well around the first of February, 1997. Your prompt attention to this matter is greatly appreciated.

Sincerely,

Mallon Oil Company

Randy Stalcup, CPL

Vice President, Land

Enclosure



Denver/Colorado + Carlsbad/New Mexico

a Mallon Resources substations LAND DEPARTMEN

November 20, 199

Via Certified Mail

DEVON ENERGY CORPORATION (NV) 20 North Broadway, Suite 1500 Oklahoma City, OK 73102-8260

Attn: Ken Grav

Re: Mescalero Ridge Unit 30 No. 4 C NE/4 Section 30-T19S-R34E Lea County, NM

Gentlemen:

Mailon Oil Company hereby proposes the drilling of a 13,800' Morrow Test Well at the above captioned location. The spacing unit for said Test Weil would be the North half of Section 30. Enclosed is an AFE for your evaluation. Should Devon wish to participate in said Test Well, the parties would enter into a mutually acceptable JOA covering the spacing unit.

In the event Devon does not wish to participate in said Test Weil, Mailon respectfully requests a farmout of your leasehold interest covering the spacing unit under the following terms and conditions:

- 1. Mailon would drill a Test Well to a total depth of 13,300'
- 2. Should Mallon complete a productive gas well; Devon would assign Mallon all of its right, titl and interest in the N/2 of Section 30 from the surface down to 100' below total depth drilled.
- 3. Devon would reserve an overriding royalty equal to the difference between twenty-two percer (22%) and current lease burdens.

Mailon desires to spud this well around the first of February, 1997. Your prompt attention to this matter greatly appreciated.

Sincerely,

Mallon Oil Company Randy Stalcup, CP Vice President/Land

Enclosure

Drill 13.300' Morrow Test

Weil Name: Mescalero Ridge Unit 30 No. 4 Location: CNE Section 30-719S-R34E Fleid: Quail Ridge County: Lea State: New Mexico Proposed Depth: 13800

Description	Dry Hoie Drilling	Completion & Workover	Total
Intangible Cost:			
Damages, Losses & Legal	12.0001	10	12.0001
Surveys & Archaelogical	1.5001	31	1.5001
Road, Location & Reclamation	15.0001	5.0001	21.0001
Drilling-Footage	295,0001	10	295.000
Drilling-Daywork	25.0001	9,0001	34,0001
Dailing-Tumkey	0	10	01
Completion, Workover & Swap Units	01	12,0001	12,0001
Bits, Coreheads & B.H.A.	:	5001	500
Water & SWD	20.0001	5.0001	25.0001
Mua & Chemicais	50,0001	31	50,0001
Mua Logging	17,5001	10	17,5001
Cpen Hole Logging	30,0001	10	30,0001
Coring, DST & Wireline Tests	5,0001	7,5001	13,500
Cased Hole Logging	10 01	10	01
Cementing & Pumping Services	19,0001	30.0001	49,000
Stimulation		12.0001	12.0001
Equipment Rentais	5.5001	3,0001	3,5001
	1.5001	4.3001	5.5001
Cther Contract Services	12,0001	3.0001	15,0001
Fishing Services & Equipment			
Engineering & Geologic Sup.	27.5001	7.0001	34.5001
Administrative Overnead	10,0001	2,0001	12.000
Company Lapor & Expense		01	01
Contingencies	52,0001	3,0001	30,0001
Total Intangible Cost	3599,500	\$109,000	\$708,500
Tangible Costs:			
Casing-Surface	35.2401	10	35.2401
Casing-intermediate	92,5601	10	92,5601
Casing-Production	<u> </u>	128,3401	128.340
Tubing, Pups & Blast Joints	01	42,6001	42,6001
Weilheads & Equipment	4 0001	17,0001	21.000
Pumping Unit & Prime Mover	1 31		
Sucker Rods & Downnole Pumps	1 21	31	21
Storage Tanks & Fittings)))))))))))))))))))	5.5001	5,5001
Heater Treaters & Separators		20,0001	20.000
Compressor		01	10
Flowlines, Valves & Fittings		2,5001	2.5001
Meters & Runs	01	01	01
Power Lines & Electrical Hookup	10	01	0
Noncontrollable Items	10	3,5001	3,500
Installation	10	10.0001	10,0001
Total Tangible Cost	3131,300	\$229,440	\$361,240
Total Project Cost	\$731,300	\$338,440 \$	1.069,740

BEFORE THE NEW MEXICO OIL CONSERVATION DIVISION

APPLICATION OF MALLON OIL COMPANY FOR COMPULSORY POOLING AND AN UNORTHODOX WELL LOCATION, LEA COUNTY, NEW MEXICO.

Case No. 11,702

AFFIDAVIT REGARDING NOTICE

STATE OF NEW MEXICO COUNTY OF SANTA FE) 55.

Randy Stalcup, being duly sworn upon his oath, deposes and states:

1. I am over the age of 18, and have personal knowledge of the matters stated herein.

2. I am a landman for Applicant.

Applicant has conducted a good faith, diligent effort to 3. find the names and correct addresses of the interest owners entitled to receive notice of the application filed herein.

Notice of the application and hearing date was provided 4. to the interest owners at their correct addresses by certified mail. Copies of the notice letters and certified return receipts are attached hereto as Exhibit A.

5. Applicant has complied with the notice provisions of Division Rule 1207.

Stalfup

SUBSCRIBED AND SWORN TO before me this 94 _____day of January, 1997, by Randy Stalcup.

Notary Public

My Commission Expires:

Oct 28, 1997

OIL CONSERVENT **凶EXHIB**17

ASE NO.

Mallon Oil Company

Denver/Colorado + Carlsbad/New Mexico

December 19, 1996

Via Certified Mail, Return Receipt

Brighthawk/Burkhard Venture P.O. Box 79798 Houston, TX 77279-9798

Attn: Jim Carroll

Re Mescalero Ridge 30 No. 4 N/2 Sec. 30 T19S-R34E Lea County, New Mexico

Dear Sirs:

Enclosed is a copy of application for compulsory pooling filed at the New Mexico Oil Conservation Division by Mallon Oil Company regarding the Mescalero Ridge 30 No. 4 well, located in Section 30, Township 19 South, Range 34 East of Lea County, New Mexico. These matters will be heard at 8:15 a.m. on Thursday, January 9, 1997 at the Division's offices at 2040 South Pacheco Street, Santa Fe, New Mexico 87505. As an interest owner in the wells, you have the right to appear at the hearing and participate in the cases. Failure to appear at the hearing will preclude you from contesting these matters at a later date.

Sincerely,

Mallon Oil Company

Randy Stalcup,/CPL Vice President, Land

enclosure

Receipt for Certified Mail No Insurance Coverage Provided Do not use for International Mail (See Reverse) March 1993 BURK 9798 77279-9788 TV 3800. Postage \$ Certified Fee Form 1.10 Special Delivery Fee ഗ്<u>റ</u>. Restricted Dehvery Fee Return Receipt Showing 1.10 to Whom & Date Delivered Return Receipt Showing to Whom, Date, and Addressee's Address TOTAL Postage Ś & Fees Postmark or Date D. In. AA . - A . A. 2.4



a Mallon Resources subsidiary

$M_{allon} \, O_{il} \, C_{ompany}$

Denver/Colorado 🔸 Carlsbad/New Mexico

December 20, 1996

Via Certified Mail, Return Receipt

Unocal Corp. 1004 N. Big Spring St., #300 Midland, TX 79702

Re Mescalero Ridge 30 No. 4 N/2 Sec. 30 T19S-R34E Lea County, New Mexico

Dear Sirs:

Enclosed is a copy of application for compulsory pooling filed at the New Mexico Oil Conservation Division by Mallon Oil Company regarding the Mescalero Ridge 30 No. 4 well, located in Section 30, Township 19 South, Range 34 East of Lea County, New Mexico. These matters will be heard at 8:15 a.m. on Thursday, January 9, 1997 at the Division's offices at 2040 South Pacheco Street, Santa Fe, New Mexico 87505. As an interest owner in the wells, you have the right to appear at the hearing and participate in the cases. Failure to appear at the hearing will preclude you from contesting these matters at a later date.

Sincerely,

Mallon Oil Company

Randy Stalcup, CPL Vice President, Land

enclosure

Receipt for Certified Mail No Insurance Coverage Provided Do not use for International Mail UNITED STATES (See Reverse) Form 3800, March 1993 Sent to ORN INC CA Big .5 ١Ń 7970 7X MID Postage Ś Certified Fee 1.10 Special Delivery Fee ß Restricted Delivery Fee Beturn Receipt Showing 1. I () to Whom & Date Delivered Return Receipt Showing to Whom Date, and Addressee's Address TOTAL Postage & Fees Postmark or Date PINCE 30 #4 MERA

a Mailon Resources subsidiary

Mallon Oil Company

Denver/Colorado 🔸 Carlsbad/New Mexico

December 20, 1996

Via Certified Mail, Return Receipt

Ted W. McVay 703 E. Clinton Hobbs, NM 88240

Re Mescalero Ridge 30 No. 4 N/2 Sec. 30 T19S-R34E Lea County, New Mexico

Dear Sirs:

Enclosed is a copy of application for compulsory pooling filed at the New Mexico Oil Conservation Division by Mallon Oil Company regarding the Mescalero Ridge 30 No. 4 well, located in Section 30, Township 19 South, Range 34 East of Lea County, New Mexico. These matters will be heard at 8:15 a.m. on Thursday, January 9, 1997 at the Division's offices at 2040 South Pacheco Street, Santa Fe, New Mexico 87505. As an interest owner in the wells, you have the right to appear at the hearing and participate in the cases. Failure to appear at the hearing will preclude you from contesting these matters at a later date.

Sincerely,

Mailon Oil Company

Randy Stalcup, CPL Vice President, Land

enclosure

	Receipt for Certified M No Insurance Co Do not use for In (See Reverse)	verage Provided
883	Sent TED MCL	IAY
March 1993	Street and YO 703 EC	LINTON
	P.C. State and ZIP Code HOBBS NI	n 88240
PS Form 38UU	Postage	\$ 32
n E E	Centred Fee	1.10
ŝ	Special Delivery Fee.	
	Restricted Detwery Fee:	
	Return Receipt Showing to Whom & Date Delivered	J.ID
	Return Receipt Showing to Whom, Date, and Addressee's Address	
	TOTAL Postage & Fees	\$2.52
	Postmark or Date	
	MESC. RIDGE	30 #4

a Mallon Resources subsidiary

$M_{allon} \, O_{il} \, C_{ompany}$

Denver/Colorado + Carlsbad/New Mexico

December 19, 1996

Via Certified Mail, Return Receipt

Mr. Robert W. Kent c/o Nortex Corporation 1415 Louisiana St., Suite 3100 Houston, TX 77027-7353

Re Mescalero Ridge 30 No. 4 N/2 Sec. 30 T19S-R34E Lea County, New Mexico

Dear Sirs:

Enclosed is a copy of application for compulsory pooling filed at the New Mexico Oil Conservation Division by Mallon Oil Company regarding the Mescalero Ridge 30 No. 4 well, located in Section 30, Township 19 South, Range 34 East of Lea County, New Mexico. These matters will be heard at 8:15 a.m. on Thursday, January 9, 1997 at the Division's offices at 2040 South Pacheco Street, Santa Fe, New Mexico 87505. As an interest owner in the wells, you have the right to appear at the hearing and participate in the cases. Failure to appear at the hearing will preclude you from contesting these matters at a later date.

Sincerely,

Mallon Oil Company

Randy Stalcup, CPL Vice President, Land

enclosure

a Mallon Resources subsidiary

$M_{allon} \, O_{il} \, C_{ompany}$

Denver/Colorado + Carlsbad/New Mexico

December 19, 1996

Via Certified Mail, Return Receipt

Nortex Corporation 1415 Louisiana St., Suite 3100 Houston, TX 77027-7353

Attn: Robert W. Kent

Re Mescalero Ridge 30 No. 4 N/2 Sec. 30 T19S-R34E Lea County, New Mexico

Dear Sirs:

Enclosed is a copy of application for compulsory pooling filed at the New Mexico Oil Conservation Division by Mallon Oil Company regarding the Mescalero Ridge 30 No. 4 well, located in Section 30, Township 19 South, Range 34 East of Lea County, New Mexico. These matters will be heard at 8:15 a.m. on Thursday, January 9, 1997 at the Division's offices at 2040 South Pacheco Street, Santa Fe, New Mexico 87505. As an interest owner in the wells, you have the right to appear at the hearing and participate in the cases. Failure to appear at the hearing will preclude you from contesting these matters at a later date.

Sincerely,

Mallon Oil Company

Randy Stalcup, CPL

Vice President, Land

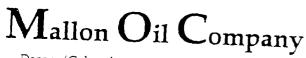
enclosure

Z 379 987 577

	Sent to	(See Reverse)	110 K Cal	X
·	Street and No		UA 57. 73	
		ia ZIP Cuse インパン 7	7027-735	
	OB Postage		\$ 78	
	E Certified Fee		1-10	
	Special Delive	ry Fee		_
	Restricted De	ivery fee		-
	Peturn Receip to Whom & D		1.10	
		it Showing to Whom dressee s Address		
	TOTAL Postac & Fees	je	\$298	
	Postmark or	Date		

.

. -



Denver/Colorado 🔸 Carlsbad/New Mexico

a Mallon Resources subsidiary

December 19, 1996

Via Certified Mail, Return Receipt

Janice Shelton Crebbs 8769 N. Camino Leamaria Tucson, AZ 85716

Re Mescalero Ridge 30 No. 4 N/2 Sec. 30 T19S-R34E Lea County, New Mexico

Dear Sirs:

Enclosed is a copy of application for compulsory pooling filed at the New Mexico Oil Conservation Division by Mallon Oil Company regarding the Mescalero Ridge 30 No. 4 well, located in Section 30, Township 19 South, Range 34 East of Lea County, New Mexico. These matters will be heard at 8:15 a.m. on Thursday, January 9, 1997 at the Division's offices at 2040 South Pacheco Street, Santa Fe, New Mexico 87505. As an interest owner in the wells, you have the right to appear at the hearing and participate in the cases. Failure to appear at the hearing will preclude you from contesting these matters at a later date.


Sincerely,

Mallon Oil Company

Randy Stalcup, CFL Vice President, Land

enclosure

7	375	987	578	
	-			




MEBC RIDGE 30 #4

\$

TOTAL Postage & Fees Postmark or Date

P\$ Form 3800, March 1993



é

1 Mallon Resources subsidiary

$M_{allon} \, O_{il} \, C_{ompany}$

Denver/Colorado 🔸 Carlsbad/New Mexico

December 20, 1996

Via Certified Mail, Return Receipt

Headington Minerals, Inc. 7557 Rambler Road Dallas, TX 75231

Re Mescalero Ridge 30 No. 4 N/2 Sec. 30 T19S-R34E Lea County, New Mexico

Dear Sirs:

Enclosed is a copy of application for compulsory pooling filed at the New Mexico Oil Conservation Division by Mallon Oil Company regarding the Mescalero Ridge 30 No. 4 well, located in Section 30, Township 19 South, Range 34 East of Lea County, New Mexico. These matters will be heard at 8:15 a.m. on Thursday, January 9, 1997 at the Division's offices at 2040 South Pacheco Street, Santa Fe, New Mexico 87505. As an interest owner in the wells, you have the right to appear at the hearing and participate in the cases. Failure to appear at the hearing will preclude you from contesting these matters at a later date.

Sincerely,

Mallon Oil Company

Randy Stalcup/CPL Vice President, Land

enclosure

Z 379 987 595

Sent to HEADING TOM) MUNISP
Street and No 7537 RAMBL	
P.O. State and ZIP Code DALLAS TV	7523 /
Postage	\$ 32
Certified Fee	1.10
Special Delivery Feo	
Restricted Derivery Fee	
Return Receipt Snowing to Whom & Date Delivered	1.10
Return Receipt Showing to Whom, Date, and Addressee's Address	
TOTAL Postage & Fees	\$2.52
Postmark or Date	

DOMESTIC RETURN RECEIPT	PS Form 3811, Mar. 1987 4 U.S.G.P.O. 1987-178-268
	7. Bate of pelivery (1) 12/26 alp,
	A Simplifie - Anont
8. Addressee's Address (ONLY lf requested and fee paid)	5. Signature – Addressee X
Always obtain signature of addressee or agent and DATE DELIVERED.	
Express Mall	DALLAS TX 75-231
ā.	7557 Rambler Rd
Type of Service:	
2 379 987 545	WEATING TAN MINICRAS
4. Article Number	3. Article Addressed to:
. 2. D Restricted Delivery (Extra charge)1	 Show to whom delivered, date, and addressee's address. Bestricted Delivery 1(Extra charge) (Extra charge)
e following services are available. Consult	<u>delivered to and the date of delivery</u> . For additional fees the following services are available. Consult postmaster for fees and check box(es) for additional service(s) requested.
se side. Failure to do this will prevent this will provide you the name of the person	Put your address in the "RETURN TO" Space on the reverse side. Failure to do this will prevent this card from being returned to you. <u>The return receipt fee will provide you the name of the person</u>
rvices are desired, and complete items 3	SENDER: Complete items 1 and 2 when additional services are desired, and complete items 3 and 4.
- -	

a Mallon Resources subsidiary

Mallon Oil Company

Denver/Colorado 🔸 Carlsbad/New Mexico

December 20, 1996

Via Certified Mail, Return Receipt

Bureau of Land Management 1474 Rodeo Road Santa Fe, NM 87505

Re Mescalero Ridge 30 No. 4 N/2 Sec. 30 T19S-R34E Lea County, New Mexico

Dear Sirs:

Enclosed is a copy of application for compulsory pooling filed at the New Mexico Oil Conservation Division by Mallon Oil Company regarding the Mescalero Ridge 30 No. 4 well, located in Section 30, Township 19 South, Range 34 East of Lea County, New Mexico. These matters will be heard at 8:15 a.m. on Thursday, January 9, 1997 at the Division's offices at 2040 South Pacheco Street, Santa Fe, New Mexico 87505. As an interest owner in the wells, you have the right to appear at the hearing and participate in the cases. Failure to appear at the hearing will preclude you from contesting these matters at a later date.

Sincerely,

Mallon Oil Company

Randy Stalcup, ©PL Vice President, Land

enclosure

	Receipt for Certified Mail No Insurance Coverage Provided Do not use for International Mail (See Reverse)			
March 1993	Sent to RLM Street and 1074 Roder 100 State and TP Code Each FE N			
PS Form 3800, March 1993	Postage Centrif ed Fee Spectal Derivery Fee	\$ 32		
Śď	Restricted Delivery Ree Return Receipt Showing to Whom & Date Delivered	1.10		
	Return Receipt Showing to Whom, Date, and Addressee's Address TOTAL Postage & Rees	\$252		
	Postmark or Date MESC-RIDGE	30 #4		

2 379 967 592

7. Date of Delivery 6. Signature - Agent × 3. Article Addressed to: 5. Signature – Addressee S Form 3811, Mar. 1987 Put your address in the "RETURN TO" Space on the reverse side. Failure to do this will prevent this card from being returned to you. <u>The return receipt fee will provide you the name of the berson delivered to and the date of delivery</u>. For additional fees the following services are available. Consult postmaster for feast and check box(tes) for additional service(s) requesting test. 1. □ Show to whom delivered, date, and addressee's address. 2. □ Restricted Delivery f(*Extra charge*) SENDER: Complete Items 1 and 2 when additional services are desired, and complete Items 3 and 4. 1474 RODED ROAD SANTA RE N/N 87505 BUREAU OF LAND MENT Ch mary 2 - 54-1 perc * U.S.G.P.O. 1987-176-268 $\mathbf{\lambda}$ Certified Express Mail 8. Addressee's Address (ONLY if requested and fee paid) or agent and DATE DELIVERED. Always obtain signature of addressee Registered 4. Article Number Type of Service: Z 379 DOMESTIC RETURN RECEIPT 987 592 COD ----.....

And a second sec

/

a Mailon Resources subsidiary

$M_{allon} \, O_{il} \, C_{ompany}$

Denver/Colorado 🔸 Carlsbad/New Mexico

December 20, 1996

Via Certified Mail, Return Receipt

Mr. Ray Westall Box 4 Loco Hills, NM 88255

Re Mescalero Ridge 30 No. 4 N/2 Sec. 30 T19S-R34E Lea County, New Mexico

Dear Sirs:

Enclosed is a copy of application for compulsory pooling filed at the New Mexico Oil Conservation Division by Mallon Oil Company regarding the Mescalero Ridge 30 No. 4 well, located in Section 30, Township 19 South, Range 34 East of Lea County, New Mexico. These matters will be heard at 8:15 a.m. on Thursday, January 9, 1997 at the Division's offices at 2040 South Pacheco Street, Santa Fe, New Mexico 87505. As an interest owner in the wells, you have the right to appear at the hearing and participate in the cases. Failure to appear at the hearing will preclude you from contesting these matters at a later date.

Sincerely,

Mallon Oil Company

Randy Stalcup, CPL Vice President, Land

enclosure

		r
1993	Sent to PAY WES	STALL
), Marcl	P.O., State and ZIP Code LOCO HILLS	NM 88255
PS Form 3800, March 1993	Postage Certified Fee	NM 88255 \$ 32 1.10
PS For	Special Delivery Fed	1.10
	Restricted Delivery Fee	
	Return Receipt Showing to Whom & Date Delivered	1.10
	Return Receipt Showing to Whom, Date, and Addressee's Address	
	TOTAL Postage & Fees	\$252
	Postmark or Date	
	MESC. RIDGE	30 #4

DOMESTIC RETURN RECEIPT	PS Form 3811, Mar. 1987 * U.S.G.P.O. 1987-178-268
	7. Date of Delivery 1 /2-23-46
	6. Signature - Agent X Drus Octobes por
8. Addressee's Address (ONLY if requested and fee paid)	5. Signature – Addressee X
Always obtain signature of addressee or agent and DATE DELIVERED.	
Certified Insured	LODO HILLS NM 88255
Type of Service:	
4. Article Number Z 379 987 601	3. Article Addressed to: $\rho_{AU} = 1/65774 cl$
 A charge of the second s	1. □ Show to whom delivered, dates, and addresses's address. 2. □ F 1. □ Show to whom delivered, dates, and addresses's address. 2. □ F 1/Extra charge)t f(E
se side. Failure to do this will prevent this will provide you the name of the person will provide you the name of the person is following services are available. Consult	Put your address in the "RETURN TO" Space on the reverse side. Failure to do this will prevent this card from being returned to you. The teturn receipt fee will provide you the name of the person delivery. For additional test the following services are available. Consult delivery for face and the date of delivery.
rvices are desired, and complete items 3	SENDER: Complete items 1 and 2 when additional services are desired, and complete items 3 and 4.

ţ

A DESCRIPTION OF A DESCRIPTION OF A

A Mailon Resources subsidiary

Mallon Oil Company

December 20, 1996

Via Certified Mail, Return Receipt

Mitchell Energy Corp. Box 4000 The Woodlands, TX 77380

Re Mescalero Ridge 30 No. 4 N/2 Sec. 30 T19S-R34E Lea County, New Mexico

Dear Sirs:

Enclosed is a copy of application for compulsory pooling filed at the New Mexico Oil Conservation Division by Mallon Oil Company regarding the Mescalero Ridge 30 No. 4 well, located in Section 30, Township 19 South, Range 34 East of Lea County, New Mexico. These matters will be heard at 8:15 a.m. on Thursday, January 9, 1997 at the Division's offices at 2040 South Pacheco Street. Santa Fe, New Mexico 87505. As an interest owner in the wells, you have the right to appear at the hearing and participate in the cases. Failure to appear at the hearing will preclude you from contesting these matters at a later date.

Sincerely,

Mallon Oil Company

Randy Stalcup, CPL Vice President, Land

enclosure

	Receipt for Certified M No Insurance Co Do not use for Ir (See Reverse)	verage Provided
1993		ENERGY CORP
PS Form 3800, March 1993	BOX 4000 P.C. State and ZIP Code WOOD LANDS TY	77380
orm 380	Postage Centified Fee	\$ 32 1.40
PS Fo	Special Delivery Fee	
	Restricted Dalivervilfee	
	Return Receipt Showing to Whom & Date Delivered	1-10
	Return Receipt Snowing to Whom, Date, and Addressee's Address	
	TOTAL Postage & Fees	\$2.52
	Postmark or Date	
	MESC. RIDGE	30 #4

Z 379 987 598

PS Form 3811, Mat. 1987 , O × 3. Article Addressed to: × 5. Signature – Addressee Put your address in the "RETURN TO" Space on the reverse side. Failure to do this will prevent this card from being returned to you. <u>The return receipt fee will provide you the name of the person delivered to and the date of delivery</u>. For additional service(a) requested. The service are available. Consult postmaster for fees and check box(es) for additional service(a) requested. 1. □ Show to whom delivered, date, and addressee's address. 2. □ Restricted Delivery f(*Extra charge*)[†] Signatu SENDER: Complete items 1 and 2 when additional services are desired, and complete items 3 and 4. THE WOODLANDS TR. MITCHELL ENERGY CORP. Agent 3 ſ _ * U.S.G.P.O. 1987-178-268 77380 Registered
 CertIfled
 Express Mail 8. Addressee's Address (ONLY if or agent and DATE DELIVERED. Always obtain signature of addressee <u></u> Type of Service: Article Number requested and fee paid) 2 379 DOMESTIC RÉTURN RECEIPT 286 298

a Mailon Resources subsidiary

$M_{allon} \, O_{il} \, C_{ompany}$

Denver/Colorado + Carlsbad/New Mexico

December 20, 1996

Via Certified Mail, Return Receipt

Laurelind Corporation Box 2143 Roswell, NM 88202

Re Mescalero Ridge 30 No. 4 N/2 Sec. 30 T19S-R34E Lea County, New Mexico

Dear Sirs:

Enclosed is a copy of application for compulsory pooling filed at the New Mexico Oil Conservation Division by Mallon Oil Company regarding the Mescalero Ridge 30 No. 4 well, located in Section 30, Township 19 South, Range 34 East of Lea County, New Mexico. These matters will be heard at 8:15 a.m. on Thursday, January 9, 1997 at the Division's offices at 2040 South Pacheco Street, Santa Fe, New Mexico 87505. As an interest owner in the wells, you have the right to appear at the hearing and participate in the cases. Failure to appear at the hearing will preclude you from contesting these matters at a later date.

Sincerely,

Mallon Oil Company


Randy Stalcup, CPL Vice President, Land

enclosure

Sent to	overage Provided nternational Mail
BOX 2143	
P.O., State and ZIP Code POSCINET & NO	n 88202
Postage	\$ 32
Certifiea Fee	× 1.10
Special Delivery Fee	
Restricted Delivery Fee	
Return Receipt Showing to Whom & Date Derivered	1.10
Return Receipt Showing to Whom, Date, and Addressee's Address	
TOTAL Postage 3 Fees	\$2.52
Postmark or Date	
Postmark or Date	
Postmark or Date MESC. RIDGE	30 +4
	Sent to <u>LAWEELIND</u> Street and No <u>X</u> 2143 P.O., State and ZIP Code <u>ROSCUEEL</u> NN Postage Cartified Fee Restricted Delivery Fee Restricted Delivery Fee Restricted Delivery Fee Restricted Delivery Fee Restricted Delivery Showing to Whom & Date Delivered Return Receipt Showing to Whom, Date, and Addressee's Address

2 379 947 599

. . .



ţ,

Mallon Oil Company

Denver/Colorado 🔸 Carlsbad/New Mexico

a Mallon Resources subsidiary

December 20, 1996

Via Certified Mail, Return Receipt

Yates Energy Corporation 1010 Sunwest Center Roswell, NM 88202

Re Mescalero Ridge 30 No. 4 N/2 Sec. 30 T19S-R34E Lea County, New Mexico

Dear Sirs:

Enclosed is a copy of application for compulsory pooling filed at the New Mexico Oil Conservation Division by Mallon Oil Company regarding the Mescalero Ridge 30 No. 4 well, located in Section 30, Township 19 South, Range 34 East of Lea County, New Mexico. These matters will be heard at 8:15 a.m. on Thursday, January 9, 1997 at the Division's offices at 2040 South Pacheco Street, Santa Fe, New Mexico 87505. As an interest owner in the wells, you have the right to appear at the hearing and participate in the cases. Failure to appear at the hearing will preclude you from contesting these matters at a later date.

Sincerely,

Mallon Oil Company

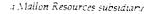
Randy Stalcup, CPL Vice President, Land

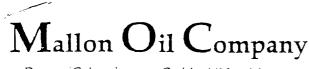
enclosure

PS Form 3800, March 1993	Sanc to VATES ENO Street and to 1010 SUNWES	ERGY CORP T CENTER *88-20-2
m 3800	Postage Certified Fee	\$ 32
PS For	Sdeciai Deliverv Fee	[.]
	Restricted Servery Fee Return Receipt Showing to Whom & Date Delivered	1.10
	Return Receipt Showing to Whom, Date, and Addressee's Address	110
	TOTAL Postage & Fees	\$2.52
	Postmark or Date MESC. RIDGE	

PS Form 3811, Mar. 1987 × 3. Article Addressed to: ≍ Br Signe 5. Signature – Addressee SENDER: Complete Items 1 and 2 when additional services are desired, and complete Items 3 and 4. Put your address in the "RETURN TO" Space on the reverse side. Failure to do this will prevent this card from being returned to you. The return receipt fee will provide you the name of the person delivered to and the date of delivery. For additional fees the following services are available. Consult pottmaster for fees and check box(es) for additional service(s) requested.
1. Show to whom delivered, date, and addressed's address. 2. C Restricted Delivery t(Extra charge)t Date of Deliver 1010 SUNWEST CENTER ROSWELL NM 88202 - ain ATES ENERGY CORP. γ Ment , 23-96 * U.S.G.P.O. 1987-178-268 Type of Service: 8. Addressee's Address (ONLY if requested and fee paid) or agent and DATE DELIVERED. 4. Article Number Always obtain signature of addressee 2 379 987 DOMESTIC RETURN RECEIPT 597 -

عر . 1....





Denver/Colorado + Carlsbad/New Mexico

December 20, 1996

Via Certified Mail, Return Receipt

Heyco Employees Ltd. Box 1933 Roswell, NM 88202

Re Mescalero Ridge 30 No. 4 N/2 Sec. 30 T19S-R34E Lea County, New Mexico

Dear Sirs:

Enclosed is a copy of application for compulsory pooling filed at the New Mexico Oil Conservation Division by Mallon Oil Company regarding the Mescalero Ridge 30 No. 4 well, located in Section 30, Township 19 South, Range 34 East of Lea County, New Mexico. These matters will be heard at 8:15 a.m. on Thursday, January 9, 1997 at the Division's offices at 2040 South Pacheco Street, Santa Fe, New Mexico 87505. As an interest owner in the wells, you have the right to appear at the hearing and participate in the cases. Failure to appear at the hearing will preclude you from contesting these matters at a later date.

Sincerely,

Mallon Oil Company

Randy Stalcup, CPL

Randy Stalcup, CPL Vice President, Land

enclosure

March 1993	See Reverse	Mail Coverage Provided International Mail
PS Form 3800, March 1993	Postage Postage SPIPAL Certified Fee Special Delivery Fee Restricted Delivery Fee	S \$ 1.01 7~10
	Return Receipt Snowing to Whom & Date Delivered Return Receipt Showing to Whom, Date, and Addressee's Address TOTAL Postage & Fees	1.10 \$3.21
	Postmark or Date MESC. RIDGE S	

Z 379 987 594

PS Form 3811, Mar. 1987 ω × 5. Signature – Addressee Date of Delivery Article Addressed to: Signature ---SENDER: Complete Items 1 and 2 and 4. 1EYeo PIRAL, INC. HEVEY ò PLORERS PETRO LILLIM CURP. tuta NER Agent 892 EMPLOYEES MARES 20. NM 1933 * U.S.G.P.O. 1987-178-268 8202 when ₩, additional services Type of Service: 8, Addressetus 4 or agent and Z Always obtain sig requested and Article Number 2379 are desired, and complete items 3 DOMESTIC RETURN RECEIPT 789 Insured COD 199 594 addressee io. ġ

.....

١

ţ

!

`` .

~



a Mallon Resources subsidiary

December 19, 1996

Via Certified Mail, Return Receipt

Bankhead Administration/Acctg. Trust 4201 Potomac Dallas, TX 75205

Attn: John Asmun

Re Mescalero Ridge 30 No. 4 N/2 Sec. 30 T19S-R34E Lea County, New Mexico

Dear Sirs:

Enclosed is a copy of application for compulsory pooling filed at the New Mexico Oil Conservation Division by Mallon Oil Company regarding the Mescalero Ridge 30 No. 4 well, located in Section 30, Township 19 South, Range 34 East of Lea County, New Mexico. These matters will be heard at 8:15 a.m. on Thursday, January 9, 1997 at the Division's offices at 2040 South Pacheco Street, Santa Fe, New Mexico 87505. As an interest owner in the wells, you have the right to appear at the hearing and participate in the cases. Failure to appear at the hearing will preclude you from contesting these matters at a later date.

Sincerely,

Mallon Oil Company

Randy Stalcup, CPL

Vice President, Land

enclosure


2 379 387 576



Receipt for Certified Mail

No Insurance Coverage Provided Do not use for International Mail (See Reverse)

1993	RANKHEAD (J.	ASMUN
PS Form 3800 , March 1993	Street and No PSTOMAC	0
0, M	PO State and 21° Code DALLAS 75	5205
380	Postage	\$
, mo	Certified Fee	1.10
ы S	Special Delivery Fee	N
_	Restricted Derivery Fee	
	Return Receipt Showing to Whom & Date Delivered	1.10
	Return Receipt Showing to Whom, Date, and Addressee's Address	
	TOTAL Postage & Fees	\$
	Postmark or Date	
	MESC. RIDGE	30 **



1

,

a Mallon Resources subsidiary

$M_{allon} \, O_{il} \, C_{ompany}$

Denver/Colorado 🔸 Carlsbad/New Mexico

December 20, 1996

Via Certified Mail, Return Receipt

Beach Exploration, Inc. 800 N. Marienfeld, Suite 200 Midland, TX 79701

Re Mescalero Ridge 30 No. 4 N/2 Sec. 30 T19S-R34E Lea County, New Mexico

Dear Sirs:

Enclosed is a copy of application for compulsory pooling filed at the New Mexico Oil Conservation Division by Mallon Oil Company regarding the Mescalero Ridge 30 No. 4 well, located in Section 30, Township 19 South, Range 34 East of Lea County, New Mexico. These matters will be heard at 8:15 a.m. on Thursday, January 9, 1997 at the Division's offices at 2040 South Pacheco Street, Santa Fe, New Mexico 87505. As an interest owner in the wells, you have the right to appear at the hearing and participate in the cases. Failure to appear at the hearing will preclude you from contesting these matters at a later date.

Sincerely,

Mallon Oil Company Randy Stalcup,/CPL Vice President, Land

enclosure

PS Form 3800, March 1993	Street and NO N MARIE	PL.	20
0, Mai	PO, State and ZIP Code MIDLAND T	x 79701	
380	Postage	\$ <u>32</u>	
orm	Certifiea Fee	·10	
i sa	Special Cenvery Fee		
	Restricted Denvery Fee		
	Return Receipt Showing to Whom & Date Delivered	1.10	
	Return Receipt Showing to Whom, Date, and Addressee's Address		
	TOTAL Postage & Fees	\$2.52	
	Postmark or Date		
	MESC. RIDGE	5 30 #4	

		7. Date of Delivery 12-26-86
	L	× Kinda Walla
	8. Addressee's Address (ONLY if requested and fee paid)	
	Always obtain signature of addressee or agent and DATE DELIVERED.	
	Express Mail	MIDLAND YX 79701
	Certified COD	800 N. MARIENFEZD \$200
	Type of Service:	UEHCH CARUKTION INC.
	2 379 987 546	Providence Transmission
	4. Article Number	3. Article Addressed to:
	ss. 2. C Restricted Delivery †(Extra charge)†	 ☐ Show to whom delivered, date, and addressee's address. ☐ Restricted Delivery ↑(Extra charge)↑ ↑(Extra charge)↑
č t	<u>Will brovide you the name of the bersc</u> the following services are available, Consu (a) radiusted	card ironi being rewrined to you. <u>Ing rewrin region tea will brovide you the name of the berson</u> <u>delivered to and the date of delivery.</u> For additional fees the following services are available, Consult patmaster for fees and there hoxies) for additional service(e) requested
	arse side. Failure to do this will prevent th	Put your address in the "RETURN TO" Space on the reverse side. Failure to do this will prevent this
<u>د</u>	\mathbf{k} of the street of the s	SENDER: Complete items 1 and 2 when additional surfaces are desired, and complete items 3 and 4.

a Mallon Resources subsidiary



Denver/Colorado 🔸 Carlsbad/New Mexico

December 20, 1996

Via Certified Mail, Return Receipt

Chevron USA, Inc. P.O. Box 1635 Houston, TX 77251

Re Mescalero Ridge 30 No. 4 N/2 Sec. 30 T19S-R34E Lea County, New Mexico

Dear Sirs:

Enclosed is a copy of application for compulsory pooling filed at the New Mexico Oil Conservation Division by Mallon Oil Company regarding the Mescalero Ridge 30 No. 4 well, located in Section 30, Township 19 South, Range 34 East of Lea County, New Mexico. These matters will be heard at 8:15 a.m. on Thursday, January 9, 1997 at the Division's offices at 2040 South Pacheco Street, Santa Fe, New Mexico 87505. As an interest owner in the wells, you have the right to appear at the hearing and participate in the cases. Failure to appear at the hearing will preclude you from contesting these matters at a later date.

Sincerely,

Mallon Oil Company

Randy Stalcup/CPL Vice President, Land

enclosure



	Receipt f Certified No Insurance Do not use fo (See Reverse)	Mail Coverage Provide	i i
PS Form 3800, March 1993	Sant to CHEVEON Street and No P. O. Box P. O. State and ZIP Code Postage Certified Fee Sanco Do	USA INC 635 77257 \$ 32 1-10	
Sd	Special Delivery Fee Pestricted Delivery Fee Peturn Receipt Showing to Whom & Date Delivered Return Receipt Showing to Whom, Date, and Addresse's Address	1.70	
	TOTAL Postage & Fees Postmark or Date MESC RIDGE	\$2.52 87 = 4	

3. Article Addressed to: PS Form 3811, Mar. 1987 × 5. Signature - Addressee Put your address in the "RETURN TO" Space on the reverse side. Failure to do this will prevent this card from being returned to you. <u>The return receipt fee will provide you the name of the person delivered to and the date of delivery</u>. For additional service(s) requesting services are available. Consult postmetter for fees and check box(es) for additional service(s) requested.
1. □ Show to whom delivered, date, and addressee's address. 2. □ Restricted Delivery f(*Extra charge*)[†] CHEVRON USA, INC. P.O. BOX 1435 HOUSTON TX 77251 Signa Date of Del(yery SENDER: Complete items 1 and 2 when additional services are desired, and complete items 3 and 4. Ž **DEC 26** į * U.S.G.P.O. 1987-178-268 1 1996 Type of Service: 8. Addressee's Address (ONLY if or agent and DATE DELIVERED. 4. Article Number Always obtain signature of addressee requested and fee paid) Z 379 DOMESTIC RETURN RECEIPT 7 86 583 ļ

. ^

1

a Mailon Resources subsidiary

$M_{allon} \, O_{il} \, C_{ompany}$

Denver/Colorado 🔸 Carlsbad/New Mexico

December 20, 1996

Via Certified Mail, Return Receipt

Devon Energy Corporation 20 N. Broadway, Suite 1500 Oklahoma City, OK 73102-8260

Re Mescalero Ridge 30 No. 4 N/2 Sec. 30 T19S-R34E Lea County, New Mexico

Dear Sirs:

Enclosed is a copy of application for compulsory pooling filed at the New Mexico Oil Conservation Division by Mallon Oil Company regarding the Mescalero Ridge 30 No. 4 well, located in Section 30, Township 19 South, Range 34 East of Lea County, New Mexico. These matters will be heard at 8:15 a.m. on Thursday, January 9, 1997 at the Division's offices at 2040 South Pacheco Street, Santa Fe, New Mexico 87505. As an interest owner in the wells, you have the right to appear at the hearing and participate in the cases. Failure to appear at the hearing will preclude you from contesting these matters of a later date.

Sincerely,

Mallon Oil Company Randy Stalcup, CPL

Vice President, Land

enclosure

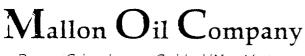
	4 375 <u>587</u>	602
~	(See Reverse)	Mail Coverage Provided
Jarch 199	Street and No 20 N. BEOF	UERGY HUAN #150
FS Form 3800, March 1993	P 0 State and LIP Code Y	\$ 32
LS FOIL	Special Delivery Fee Pestricted Delivery Fee	1.10
	Return Receipt Showing to Whom & Date Delivered Return Receipt Showing to Whom, Date, and Addressee's Address	1.10
Ľ	FOTAL Postage & Fees Postmark or Date	\$ 252
/	MESC. RIDGE	30 #4

PS Form 3811, Mar. 1987 × σ × 5. Signature – Addressee 3. Article Addressed to: 7. Date of Put your address in the "RETURN TO" Space on the reverse side. Failure to do this will prevent this card from being returned to you. <u>The return receipt fee will provide you the name of the person delivered to and the date of delivery</u>. For additional fees the following services are available. Consult postmaster for fees and check box(es) for additional service(s) requested.
1. □ Show to whom delivered, date, and addressee's address. 2. □ Restricted Delivery t(*Extra charge*)[†] Signature – Agent SENDER: Complete items 1 and 2 when additional services are desired, and complete items 3 and 4. 20 N. BRIAD WAY #1500 OKLAHOMA CITY OK DEVON ENERGY CORP. Delivery * U.S.G.P.O. 1987-178-268 Ê 73/02-8260 1 Type of Service: Registered Certified Express Mail $\mathcal{O}($ 8. Addressee's Address (ONLY If requested and fee paid) Always obtain signature of addressee or agent and DATE DELIVERED. 4. Article Number 2379 DOMESTIC RETURN RECEIPT 987 602 COD Insured

-

7

a Mallon Resources subsidiary



December 19, 1996

Via Certified Mail, Return Receipt

Ayco Energy, LLC 5524 Bee Cave Road, Suite D-3 Austin, TX 78746

Attn: John Asmun

Re Mescalero Ridge 30 No. 4 N/2 Sec. 30 T19S-R34E Lea County, New Mexico

Dear Sirs:

Enclosed is a copy of application for compulsory pooling filed at the New Mexico Oil Conservation Division by Mallon Oil Company regarding the Mescalero Ridge 30 No. 4 well, located in Section 30, Township 19 South, Range 34 East of Lea County, New Mexico. These matters will be heard at 8:15 a.m. on Thursday, January 9, 1997 at the Division's offices at 2040 South Pacheco Street, Santa Fe, New Mexico 87505. As an interest owner in the wells, you have the right to appear at the hearing and participate in the cases. Failure to appear at the hearing will preclude you from contesting these matters at a later date.

Sincerely,

Mallon Oil Company

Randy Stalcup, CPL Vice President, Land

enclosure

2 379 967 591

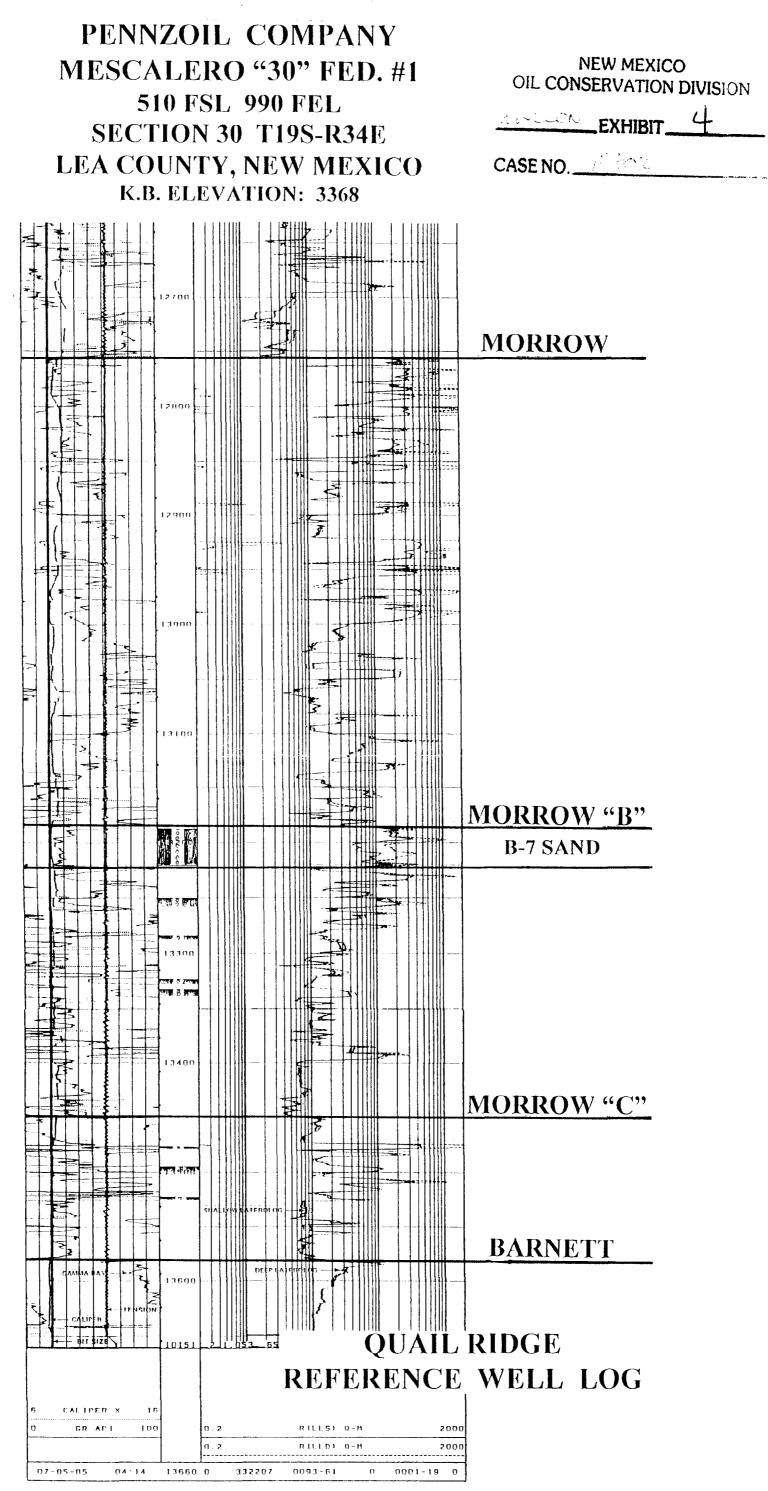


Receipt for **Certified Mail** No Insurance Coverage Provided

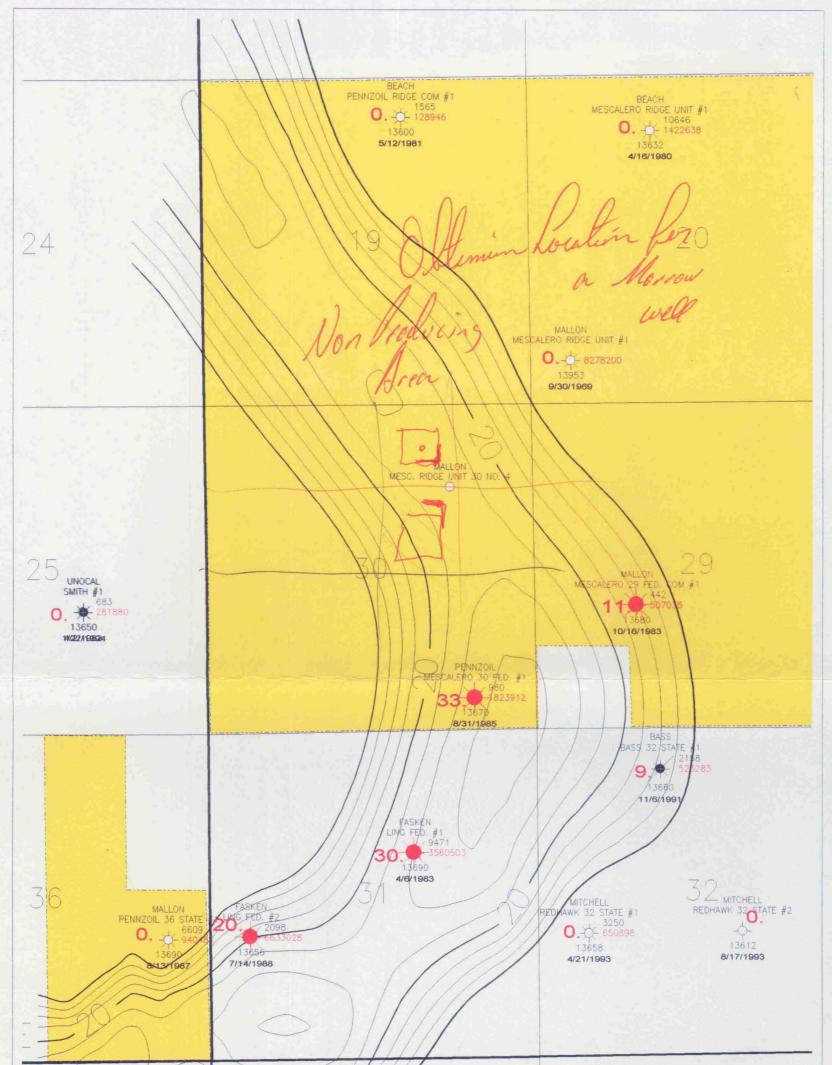
(See Reverse)	_
Ayco ENERGI	4 40
5524 BEECH	WE ROAD
P Carsilenne Z Man	3746
Postage	\$,32
Certhied Fee	1.10
Special Celivery Fee	
Restricted Delivery Fee	
Return Receipt Snowing to Whom & Date Delivered	1.10
Return Receipt Showing to Whom, Date, and Addressee's Address	
TOTAL Postage & Fees	\$
Postmark or Date	
3	
	Server A U CO ENERCEU Stree 55 24 BEE CA P Stage 2003 72 Postage Certified Fee Special Delivery Fee Restricted Delivery Fee Return Receipt Snowing to Whom & Date Delivered Return Receipt Snowing to Whom, Date, and Addressee's Address TOTAL Postage & Fees

PS Form 3811, Mar. 1987 × 5. Signature Addrastee 3. Article Addressed to: 6. Signed × Put your address in the "RETURN TO" Space on the reverse side. Failure to do this will prevent this card from being returned to you. The return receipt fee will provide you the name of the person delivery for fact by the following services are available. Consult postmaster for fees and check box(es) for additional service(s) requested.
1. Stow to whom delivered, date, and addressee's address.
2. □ Restricted Delivery f(Extra charge) Date of Delivery Sulte D-3 5524 BEE CAVE Ro. 405TIN, TX 78746 SENDER: Complete items 1 and 2 when additional services are desired, and complete items 3 and 4. Ayco ENERGY Agent + U.S.G.P.O. 1987-178-26 under STI 4 ALL NO 1996 ېن د م F S 1 W Express Mail ð Type of Service: or agent and DATE DELIVERED. 4. Article Number 2379 9 Always obtain signature of addressee S Addressee's Address (ONLY If 7714 **11** • : DOMESTIC RETURN RECEIPT 789 ----_____. 591

,* *



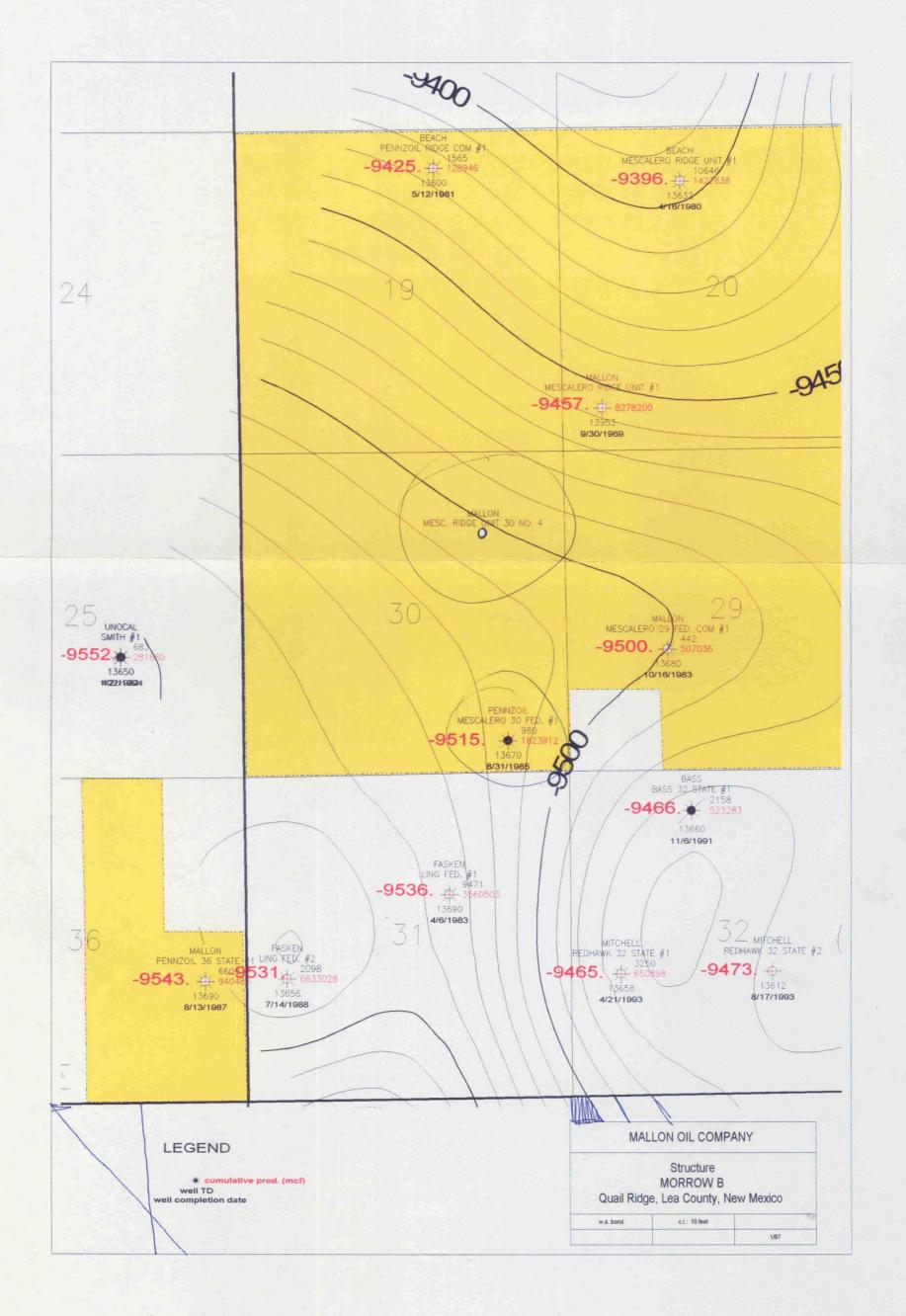
and the second second



	MALLON OIL COMPANY
LEGEND well producing from mapped interval cumulative prod. (mcf) well TD completion date	Isopach GROSS SAND - MORROW B7 CHANNE Quail Ridge, Lea County, New Mexico
	w.a. bond ss <60 API
	c.i.: 5 feel 1/97

NEW MEXICO OIL CONSERVATION DIVISION MALLON EXHIBIT 5 CASE NO. 11702

NEW MEXICO OIL CONSERVATION DIVISION MALLON EXHIBIT 6 CASE NO. 11702



sume for 40, 160, 320

HEYCC - surface to

Malta

Deva Bailongton Nortex

R. Kent

- Boukhear Trest

J. Crebbs

- Brighthouse - Ayco Evergy

40. 62% 37. 1/2 * signed AFE 10.94 - tulked in Muller 1.38 * 0.153* 0.055 0.055* 5.16%

4.22%

BEFORE EXAMINER STOGNER Mallon #7 AC NO. 11702

* Verbally agreed to sign AFE