# STATE OF NEW MEXICO ENERGY, MINERALS, AND NATURAL RESOURCES DEPARTMENT OIL CONSERVATION DIVISION

# IN THE MATTER OF THE APPLICATION OF YATES PETROLEUM CORPORATION FOR A PERMIT TO DRILL, EDDY COUNTY, NEW MEXICO

### **APPLICATION**

COMES NOW Yates Petroleum Corporation, by its attorneys, Losee, Carson, Haas & Carroll, P. A. (Ernest L. Carroll) and makes application for a Permit to Drill in Eddy County, New Mexico, and in support hereof, respectfully states:

1. Applicant is the operator of the Delaware and intermediate formations underlying Section 34, Township 21 South, Range 31 East, N.M.P.M., Unit D, Eddy County, New Mexico, and proposes to drill its Jacque "AQJ" State Well No. 4 at a point located 990' from the north line and 330' from the west line of said Section 34. Applicant seeks to test the Delaware and intermediate formations by drilling its proposed well to a depth of 8,150'.

2. Applicant has submitted its Application for Permit to Drill, Deepen or Plug Back, Form C-101, as required by Rule 102 of the Oil Conservation Division to permit the drilling of said well at the above-mentioned location. Applicant has further complied with Order R-111-P and has sent the required notice of such Application for Permit to Drill, Deepen or Plug Back to each potash operator holding potash leases within a radius of one mile of the proposed well. A copy of Form C-101, Form C-102, and the letter submitted by Yates Petroleum Corporation to the potash lessee are attached hereto as Exhibit 1.

3. Applicant has received written notice from the potash operator to whom notice was given that it objects to the drilling of said well. Attached hereto as Exhibit 2 is said response.

-1-

4. In its objection, Mississippi Potash, Inc. claims that said location is within the quartermile buffer zone of its LMR. All corehole data available indicates that no minable potash exists within Section 34. Order R-111-P(G) defines Life of Mine Reserves as follows:

Life of Mine Reserves means those potash deposits within the potash area reasonably believed by the potash lessee to contain potash ore in sufficient thickness and grade to be minable using current-day mining methods, equipment and technology.

There is no evidence upon which Mississippi Potash, Inc. could conclude that Section 34 contains any potash ore in sufficient thickness and grade to be minable using current-day mining methods, equipment and technology. Designation of an LMR or buffer zone in Section 34 is improper, and cannot be justified. The permitting of such well will not result in the undue waste of potash deposits, or constitute a hazard to or interfere unduly with the mining of potash deposits.

5. Yates has been notified by the Artesia Office of the Oil Conservation Division that its application for permit to drill would not be granted due to Mississippi Potash, Inc.'s opposition thereto. Yates was further instructed that it should file for a hearing with respect to its application.

6. All potash mining activity in the area is located more than one mile from the proposed location.

7. Upon information and belief, the Jacque "AQJ" State Well No. 4 proposed location is separated from areas of actual mining by Mississippi Potash, Inc. by mapped barren areas on the BLM potash resources map (January 1993).

8. Testimony was received in prior OCD Case Nos. 10446, 10447, 10448 and 10449 which established that no minable potash reserves had been found in the area of the proposed location by corehole testing. No new coreholes have been drilled since those hearings were held. Furthermore, recent testimony adduced during the hearing of United States' Department of Interior Office of Hearings and Appeals, Interior Board of Land Appeals, Arlington, VA, Case No. IBLA 92-612, et

-2-

al., held in Albuquerque, New Mexico confirmed that there was no evidence that the area of this location contained minable potash resources and that there was no new evidence available to contradict the evidence previously presented to the OCD in Case Nos. 10446, 10447, 10448 and 10449.

9. Pogo Producing Company has sought permission for and was granted Application to Drill wells on adjoining acreage in Section 33, Township 21 South, Range 31 East, N.M.P.M., Eddy County, New Mexico, and Sections 3 and 4 of Township 22 South, Range 31 East, N.M.P.M., Eddy County, New Mexico. The following six wells have been spudded and completed by Pogo Producing:

Lost Tank 33 #4 (Spud Date 12/06/96)

Lost Tank 33 #6 (Spud Date 02/10/97)

Lost Tank 33 #7 (Spud Date 03/11/97)

Lost Tank 4 #3 (Spud Date 03/29/97)

Lost Tank 3 #1 (Spud Date 04/17/97)

Lost Tank 33 #10 (Spud Date 07/06/97)

Each of these wells is located in the vicinity of the Jacque "AQJ" State Well No. 4 and is located 330' off the section line of Section 34. Each of these wells will drain State of New Mexico acreage leased by Yates Petroleum unless Yates is allowed to drill offset protection wells on its acreage.

10. Upon information and belief, the above referred-to Applications for Permit to Drill were granted by the Bureau of Land Management because such applications would not waste minable potash or unduly interfere with mining operations. The Jacque "AQJ" State Well No. 4 would have no greater impact upon potash resources or mining that these wells previously approved by the BLM, which approval was apparently not objected to by Mississippi Potash, Inc.

11. A standard 40-acre proration unit comprising Unit D of said Section 34 should be dedicated to such well.

- 3 -

12. The approval of this application will afford the applicant the opportunity to produce its just and equitable share of oil, will prevent economic loss caused by the drilling of unnecessary wells, avoid the augmentation of risk arising from the drilling of an excessive number of wells and will otherwise prevent waste and protect correlative rights.

WHEREFORE, Applicant prays as follows:

- A. That this application be set for hearing before an Examiner and that notice of said hearing be given as required by law;
- B. That upon hearing the Division enter its order granting Applicant permission to drill its Jacque "AQJ" State Well No. 4 at a point located 990' from the north line and 330' from the west line of said Section 34, Unit D, Township 21 South, Range 31 East, N.M.P.M., Eddy County, New Mexico, which is reasonably presumed to be productive of oil from the Delaware or intermediate formations;
- C. For such other relief as may be just in the premises.

LOSEE, CARSON, HAAS & CARROLL, P.A.

A. A. Вý

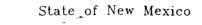
Ernest L. Carroll P.O. Box 1720 Artesia, NM 88211-1720 (505)746-3505

Attorneys for Applicant

District I PO Boz 1980, Hobbs, NM 88241-1980 District II PO Drawer DD, Artesia, NM 88211-0719 District III 1000 Rio Brazos Rd., Aziec, NM 87410 District IV District IV						Resources Department Instructions of Instructions of ION DIVISION 2088 State Lease - 6 6					ructions on bai te District Offi Lease - 6 Copi	
O Bax 2088, San	a Pe, NM I	7504-2088		3						DED REPORT		
APPLICA	FION F	OR PE			L, RE-EN	TER, DEE	PEN, I	PLUGBA	$\frac{ACK, C}{C}$	_	DD A ZON	
			YATES 105 S	EUM CORPOR	PORATION				025575			
		_	Artes	ia, New	Mexico 8	88210				30 - 0		
* Prope	rty Code					ue AQJ Sta	ate			• Well No. 4		
		<u>.</u>	-	· · · ·	<sup>7</sup> Surface	Location					· · · · · · · · · · · · · · · · · · ·	
UL or lot no.	Section	Township	1 7	Lot ldn	Feet from the	North/South B		from the	East/We		County	
D	34	21S	31E	Dette	990'	North		330'	Wes	<u></u>	Eddy	
UL or lot no.	Section	Township	Range	Lot Ida	Hole Locat	North/South L		fom Sur	East/Wi	est line	County	
····		Promo	ect Pool I		<u> </u>	1		4 Pmm	ect Pool 2		1	
	Ŭ	•		Delaware	2							
	Type Code		" Well Typ	e Code	ł	able/Rotary "Lease Type Code "Ground Level E R S 3/158						
	N Itiple		" Proposed	Droch		K S				458 ' " Spud Date		
	0		8150	1 	Dela	ware	Un	Undesignated ASAP				
					ed Casing a							
Hole S 17 1			3/8''		ng weight/foot	Setting De			Eximus TOC Circulate			
<u> </u>	14		<u>5/8</u> ''		32.0#	4500' 2500 sx			Circulate			
	/8''		1/2''	┈┼╌╌╴	& 10#	TD		As warranted			Tie Back	
			·									
Yates Performation Approxim commerci casing. MUD PROCE BOPE PROCE	troleu ns. A ately al, pr Will RAM: GRAM:	m Corpo approxim 4500' o coductio perfora Native BOPE o	proteins pration mately of inte on cas: ate and Mud to will be	f my. Use a porpos 850' sc ermediat ing will d stimul b 850'; e instal	TEN or PLUG BA desidered share if ses to dri be surface te casing l be run a late as ne Brine to lled on th IPPI POTAS	11 and te casing wi will be s nd cement eded for 4500'; Cu e 13 5/8"	st the 11 be et and ed to produc t Brin	Delawa set and cement tie-bac tion. e to TI	nre and l cemer c circu ek to 1	d intent cin ulated the 8	ermediate rculated. d If 5/8"	
<sup>10</sup> I hereby certuly that the information given above is true and complete to the beat of my knowledge and belief. Signature:					L.	OIL CONSERVATION DIVISION						
Printed aume:	<u> </u>	m R. M.	Providence light A. O'lay								·····	
Tide: Regulatory Agent												
Title: Date:						EXHIE	BIT		Expiration	Date:		

DISTRICT II P.O. Drawer DD, Artesia, NM 88210

DISTRICT III 1000 Rio Brazos Rd., Aztec, NM 87410



Energy, Minerals and Natural Resources Department

Form C-102 Revised February 10, 1994 Instruction on back Submit to Appropriate District Office State Lease - 4 Copies Fee Lease - 3 Copies

## OIL CONSERVATION DIVISION P.O. Box 2088

į.

Santa Fe, New Mexico 87504-2088

□ AMENDED REPORT

### WELL LOCATION AND ACREAGE DEDICATION PLAT

API Number	Pool Code	Pool Name		
		Undesig	nated Del <i>a</i> ware	
Property Code	Prop	erty Name	Well Number	
	JACQUE "AQJ	" STATE	4	
OGRID No.	•	ator Name	Elevation	
025575	YATES PETRO	DLEUM CORPORATION	3458	

#### Surface Location

UL or lot No.	Section	Township	Range	Lot Idn	Feet from the	North/South line	Feet from the	East/West line	County
D	34	215	31E		990	NORTH	330	WEST	EDDY

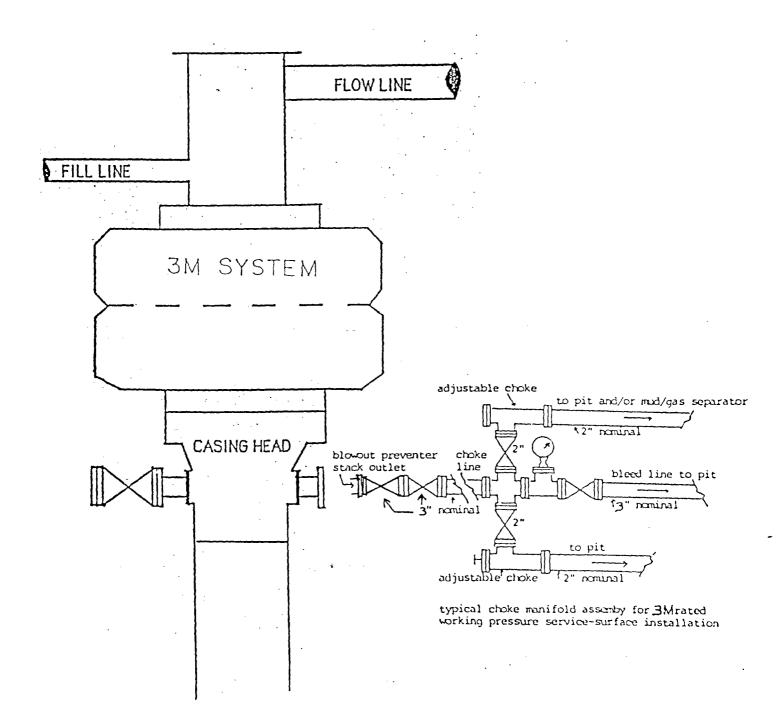
#### Bottom Hole Location If Different From Surface

UL or lot No.	Section	Township	Range	Lot Idn	Feet from the	North/South line	Feet from the	East/West line	County
									ļ
Dedicated Acres	Joint o	r Infill Co	onsolidation (	ode Or	ier No.				· · · · · · · · · · · · · · · · · · ·
_	•ome o		Shipondation						
40									i

#### NO ALLOWABLE WILL BE ASSIGNED TO THIS COMPLETION UNTIL ALL INTERESTS HAVE BEEN CONSOLIDATED OR A NON-STANDARD UNIT HAS BEEN APPROVED BY THE DIVISION

Contraction of the local distance of the loc		······································
		OPERATOR CERTIFICATION
V-4100		I hereby certify the the information
. v-4100 66		contained herein is true and complete to the
6		best of my knowledge and belief.
1 330's		Cliffe R. May
A REAL PROPERTY AND A REAL		Signature
		Clifton R. May
		Printed Name Regulatory Agent
		October 6, 1997
		Date
	<b>6</b>	
		SURVEYOR CERTIFICATION
		I hereby certify that the well location shown
		on this plat was plotted from field notes of
		actual surveys made by me or under my
		supervison, and that the same is true and correct to the best of my belief.
		10/04/97
		Date Survey
L		Signa Signa BCHELL of OA
		Profession and Profession
		× ~ 2)
		3640
		X reactif 1 Shine
		Certificars No. Hebering Anes RLS 3540
		JACOUSTSSIGNADISH #5
L		GENERAL SURVETING COMPANY

YATES PETROLEUM CORPORATION



(

•

MARTIN YATES, III 1912 - 1985 FRANK W. YATES 1936 - 1986



S. P. YATES CHAIRMAN OF THE BOARD JOHN A. YATES PRESIDENT PEYTON YATES EXECUTIVE VICE PRESIDENT RANDY G. PATTERSON SECRETARY DENNIS G. KINSEY TREASURER

105 SOUTH FOURTH STREET ARTESIA, NEW MEXICO 88210 TELEPHONE (505) 748-1471

October 3, 1997

Mississippi Potash P.O. Box 101 Carlsbad, New Mexico 88220

Gentlemen:

Yates Petroleum Corporation is the operator of the State of New Mexico Oil and Gas Lease V-1400. The Jacque "AQJ" State #4 well location is being staked and a permit to drill is being submitted to the State of New Mexico. We plan to drill this well at the following location:

Jacque "AQJ" State #4 990' FNL and 330' FWL Section 34, T21S-R31E Eddy County, New Mexico

This location will be drilled as a Delaware producer and will be low pressure only. No high pressure will be encountered either in the drilling or production of this well.

This well location is one quarter of a mile from the designated LMR and will not create any dangerous conditions or encroach on any potential potash reserves.

We respectfully request that Mississippi Potash waive any objection that Mississippi Potash may have to this location and so indicate by signing and returning one copy of this letter to Yates Petroleum Corporation.

Very truly yours,

YATES PETROLEUM CORPORATION

anon

Randy G. Patterson Land Manager

/cyc Enclosures

We hereby waive any objection to the drilling of this well.

MISSISSIPPI POTASH

By:	
-----	--

Title:\_\_\_\_\_


Date:\_\_\_\_\_



October 10, 1997

Oil Conservation Division 811 S. 1<sup>st</sup> St. Artesia, NM 88210

Attention: Mr. Ray Smith



Re: Jacque "AQJ" State #4 990' FNL and 330' FWL Section 34, T21S-R31E Eddy County, New Mexico

1

Dear Ray:


In accordance with the State of New Mexico, Energy, Minerals and Natural Resources Department Oil Conservation Commission Order R-111-P, Mississippi Potash, Inc. objects to the proposed Jacque "AQJ" State #4 well. This well is located in the quarter mile buffer zone of our LMR.

Sincerely, Till Tarnsworth

Jill Farnsworth Chief Mine Engineer

Cc: Mr. William J. LeMay, Director Oil Conservation Division 2040 South Pacheco Santa Fe, NM 87505

> Mr. Randy G. Patterson Land Manager Yates Petroleum Corporation 105 South Fourth St. Artesia, NM 88210



P.O. Box 101 • 1996 Potash Mines Road • Carlsbad, New Mexico 88220 Phone (505) 887-5591 • FAX (505) 887-0705

Children Arophie