
Hackberry, East; Bone Spring Oil Pool

## TOWNSHIP 19 SOUTH, RANGE 31 EAST, NMPM

Section 27: NW/4



Purpose: One completed oil well capable of producing.

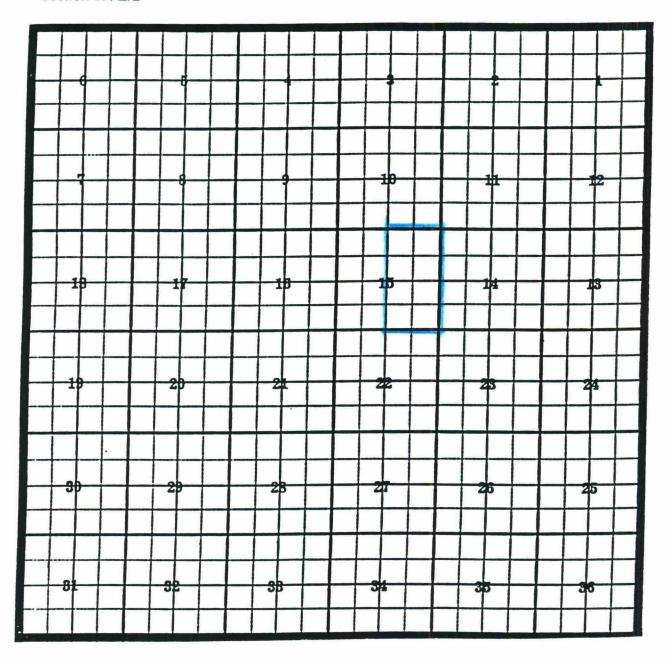
Lynx Petroleum, Federal HJ-27 #1 Location: E-27-19S-31E; NMPM Completed: 12-19-97; Bone Spring

Top of Perforations: 8990'

Proposed pool boundary outlined in blue

## **TOWNSHIP 18 SOUTH, RANGE 28 EAST, NMPM**

Section 15: E/2



Purpose: One completed Gas well capable of producing.

Marathon, W. B. Travis 15 State Com. #1


Location: G-15-18S-28E; NMPM Completed: 10-22-97; Chester Top of Perforations: 11,040'

Proposed pool boundary outlined in blue

McMillan; Cisco Gas Pool

TOWNSHIP 20 SOUTH, RANGE 26 EAST, NMPM

Section 26: E/2



Purpose: One completed gas well capable of producing.

Maralo, D. S. "26" Federal #1 Location: H-26-20S-26E; NMPM

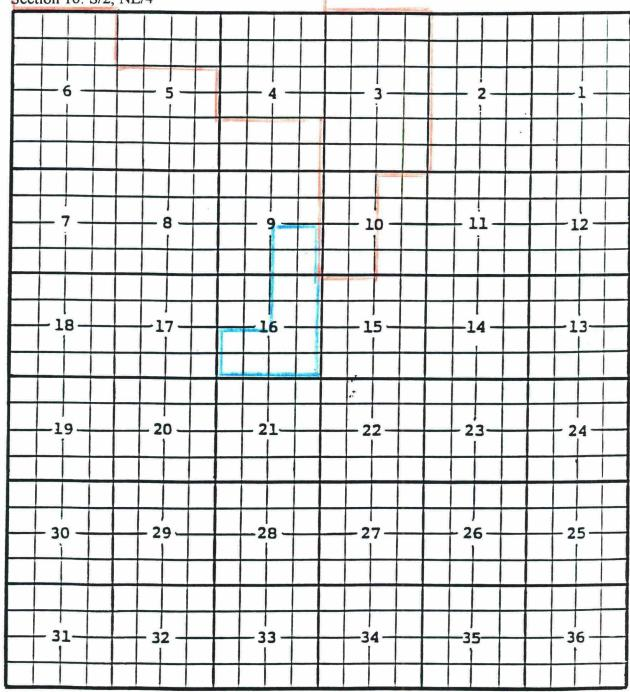
Completed: 5-23-97; Cisco Top of Perforations: 8182'

Proposed pool boundary outlined in blue.

Avalon; Strawn Gas Pool

#### **TOWNSHIP 21 SOUTH, RANGE 26 EAST, NMPM**

Section 9: SE/4 Section 16: S/2, NE/4



Purpose: One completed gas well capable of producing.

Devon, State "BR" Com #1

Location: K-16-21S-26E; NMPM

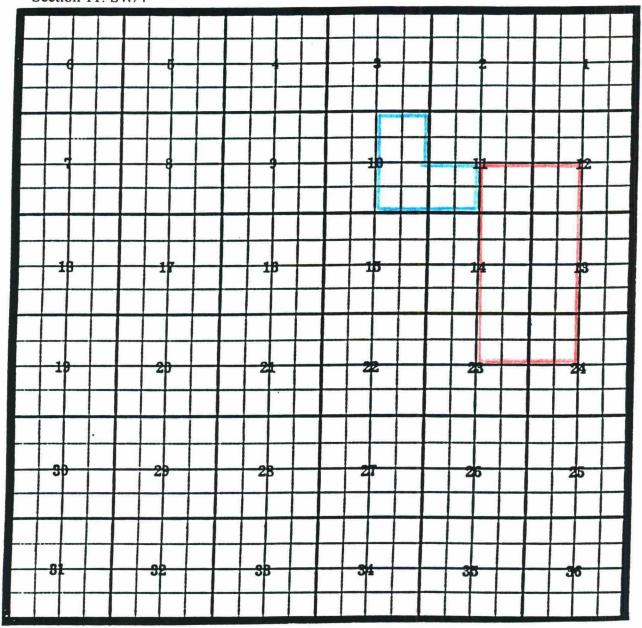
Completed: 7-2-97; Strawn Top of Perforations: 9758'

Proposed pool extension outlined in blue

Black River, Delaware Oil Pool

## **TOWNSHIP 24 SOUTH, RANGE 26 EAST, NMPM**

Section 10: E/2 Section 11: SW/4



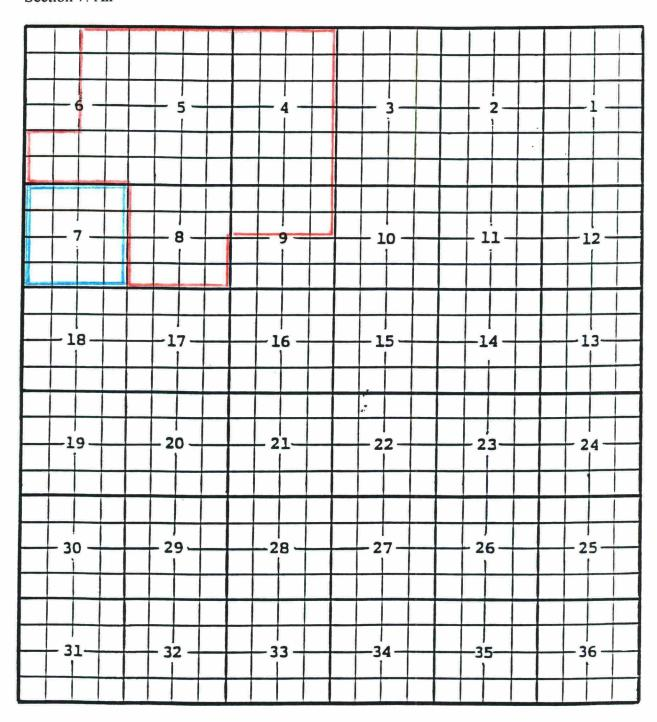
Purpose: One completed oil well capable of producing.

Mallon, Mallon 10 Federal #4 Location: B-10-24S-26E; NMPM Completed: 11-4-97; Delaware Top of Perforations: 4958'

Proposed pool extension outlined in blue

## TOWNSHIP 21 SOUTH, RANGE 24 EAST, NMPM

Section 7: All



Purpose: One completed gas well capable of producing.

Santa Fe Energy, Pontiac "7" State Com #1

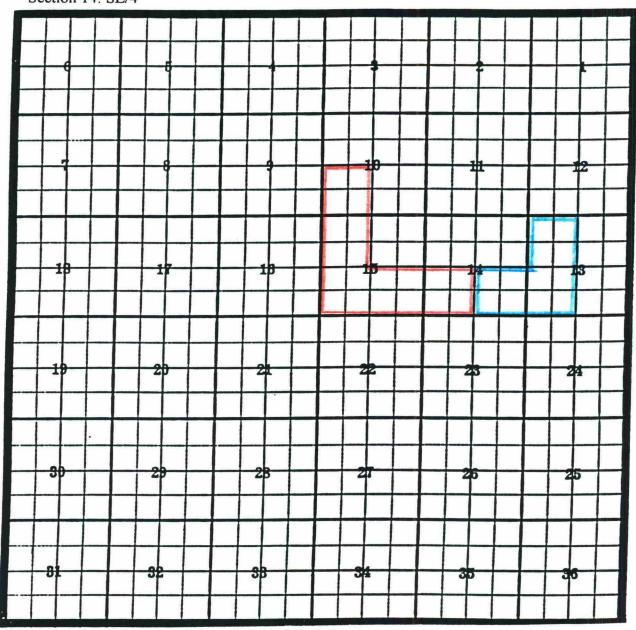
Location: L-7-21S-24E; NMPM Completed: 8-17-97; Morrow Top of Perforations: 9570'

Proposed pool extension outlined in blue

Corral Canyon, West; Delaware Oil Pool

## **TOWNSHIP 25 SOUTH, RANGE 29 EAST, NMPM**

Section 13: W/2 Section 14: SE/4



Purpose: Two completed oil wells capable of producing.

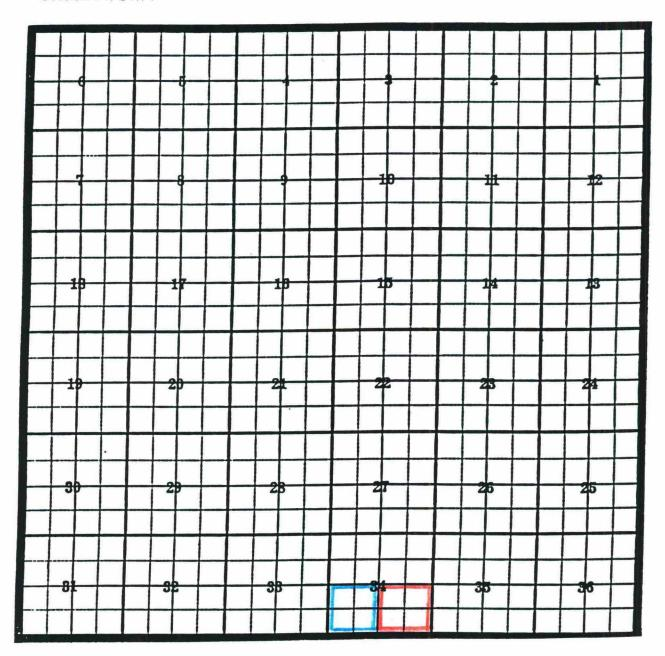
Pogo, Bradly 13 Federal #1; Location: F-13-25S-29E NMPM; Completed: 6-15-97; Top of Perforations 5616' Pogo, Bradly 13 Federal #2; Location: L-13-25S-29E; NMPM; Completed 10-16-97; Top of Perforations 5406' Delaware

Proposed pool extension outlined in blue Pool boundary outlined in red

Indian Basin, South; Yeso Oil Pool

## **TOWNSHIP 22 SOUTH, RANGE 23 EAST, NMPM**

Section 34: SW/4



Purpose: One completed Oil well capable of producing.

Yates, Sacahuiste KE Federal #2 Location: M-34-22S-23E; NMPM

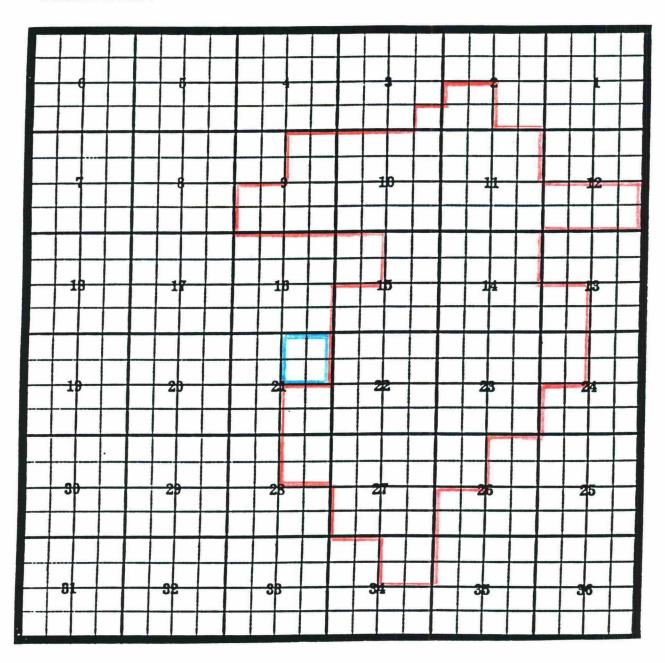
Completed: 11-6-97; Yeso Top of Perforations: 2284'

Proposed pool extension outlined in blue

Loving, East; Brushy Canyon Oil Pool

**TOWNSHIP 23 SOUTH, RANGE 28 EAST, NMPM** 

Section 21: NE/4



Purpose: One completed oil well capable of producing.

BK Exploration, London#1

Location: A-21-23S-28E; NMPM Completed: 11-10-97; Brushy Canyon


Top of Perforations: 6124'

Proposed pool extension outlined in blue

Poker Lake, Southwest; Delaware Oil Pool

**TOWNSHIP 24 SOUTH, RANGE 30 EAST, NMPM** 

Section 36: S/2



Purpose: One completed oil well capable of producing.

Bass Enterprises, Poker Lake Unit #128

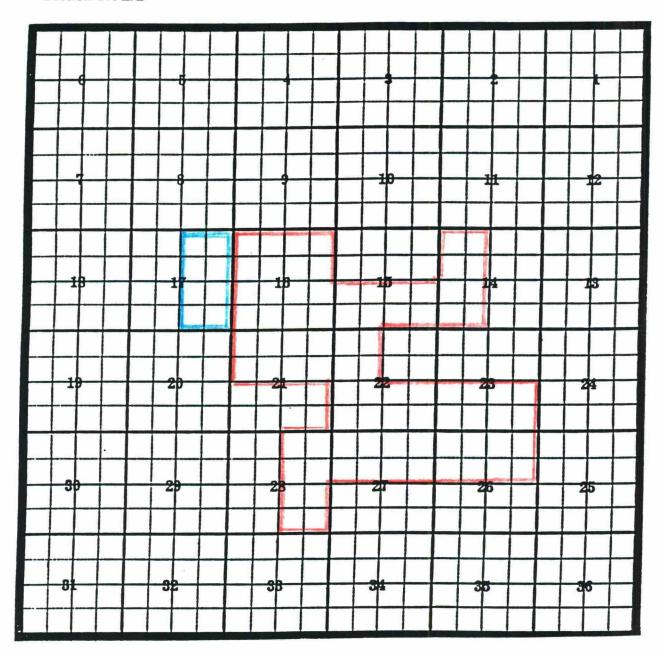
Location: K-36-24S-30E; NMPM Completed: 11-25-97; Delaware Top of Perforations: 6610'

Proposed pool extension outlined in blue

Eddy County, New Mexico Red Lake; Atoka/Morrow Gas Pool

**TOWNSHIP 18 SOUTH, RANGE 27 EAST, NMPM** 

Section 17: E/2



Purpose: One completed gas well capable of producing.

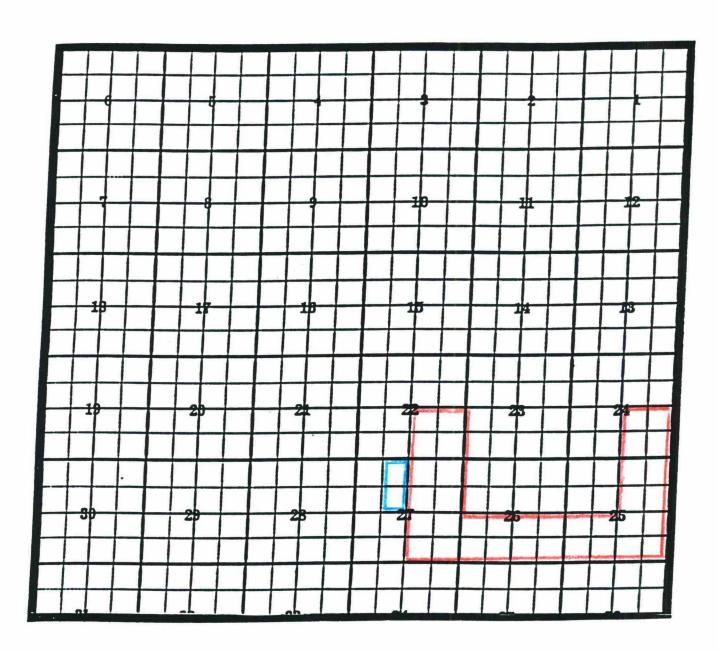
Arco, Hammond 17 Federal Com #1 Location: K-17-18S-27E; NMPM Completed: 5-19-97; Atoka/Morrow

Top of Perforations: 9473'

Proposed pool extension outlined in blue Pool boundary outlined in red

# TOWNSHIP 26 SOUTH, RANGE 30 EAST, NMPM

Section 27: E/2 NW/4



Purpose: Two completed oil wells capable of producing.

J. C. Williamson, Ross Draw Unit #19; Location: C-27-26S-30E NMPM; Cmp.: 10-24-97; Top of Perforations 5876'

J. C. Williamson, Ross Draw Unit #20; Location: F-27-26S-30E NMPM; Cmp.: 11-14-97; Top of Perforations 5868'

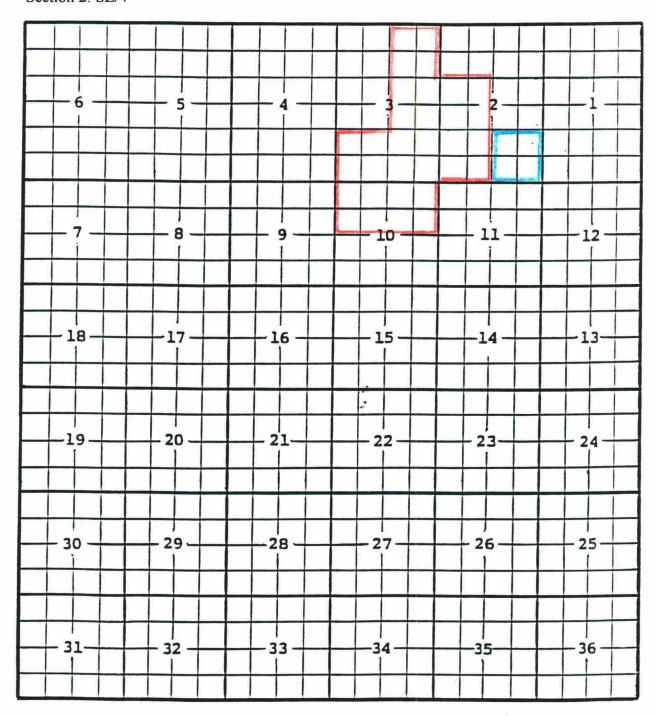
· Delaware

Proposed pool extension outlined in blue Pool boundary outlined in red

Sand Point; Morrow Gas Pool

## **TOWNSHIP 21 SOUTH, RANGE 28 EAST, NMPM**

Section 2: SE/4



Purpose: One completed gas well capable of producing.

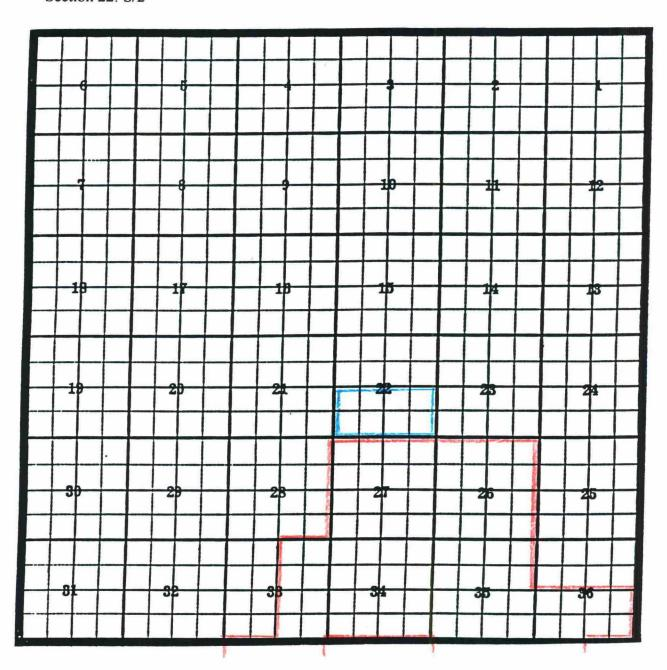
Oxy, Oxy Pronghorn State #1 Location: V-2-21S-28E; NMPM Completed: 11-15-97; Morrow Top of Perforations: 12408'

Proposed pool extension outlined in blue

Shugart; Morrow Gas Pool

TOWNSHIP 18 SOUTH, RANGE 31 EAST, NMPM

Section 22: S/2



Purpose: One completed gas well capable of producing.

UMC, Shugart Federal 22 #1 Location: O-22-18S-31E; NMPM Completed: 9-17-97; Morrow Top of Perforations: 11600'

Proposed pool extension outlined in blue