
County CHAVES POOL ACME

0-5 San Andres



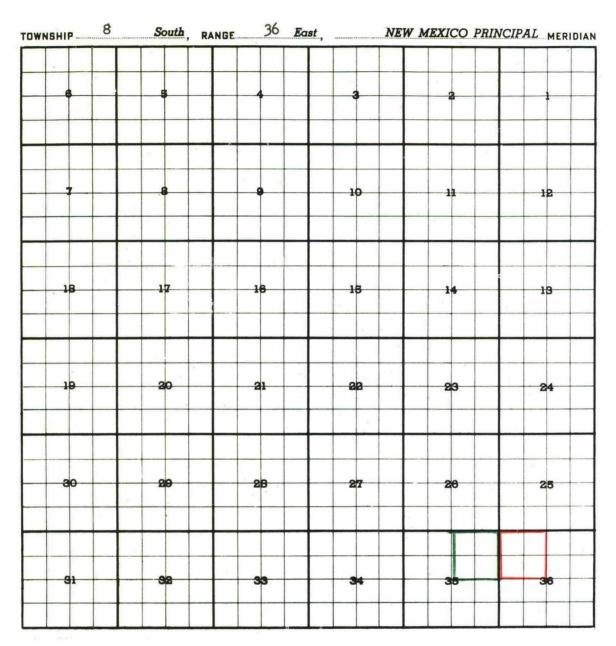
Centiguous to Section 5 of Township 8 South, Range 27.

Purpose:	Two completed oil wells capable of producing.
	War-Tex Exploration Company-Alma Shields #1 in Unit M of Sec. 33-7-27.
	Completed in San Andres 12-2-58. Depth to Casing Shoe 1931.
	War-Tex Exploration Company-Everna Faircloth #1 in Unit 0 of Sec. 32-7-27.
	Completed in San Andres 12-16-58. Depth to Casing Shoe 1908.
Top of poo	ol boundary in Section 5 of Township 8 South, Range 27 East colored in red.
Proposed e	extension colored in green: Section 32: SE/4
	Section 33: SW/4

CASE 1601: (b) EXTENSION OF AN EXISTING OIL POOL

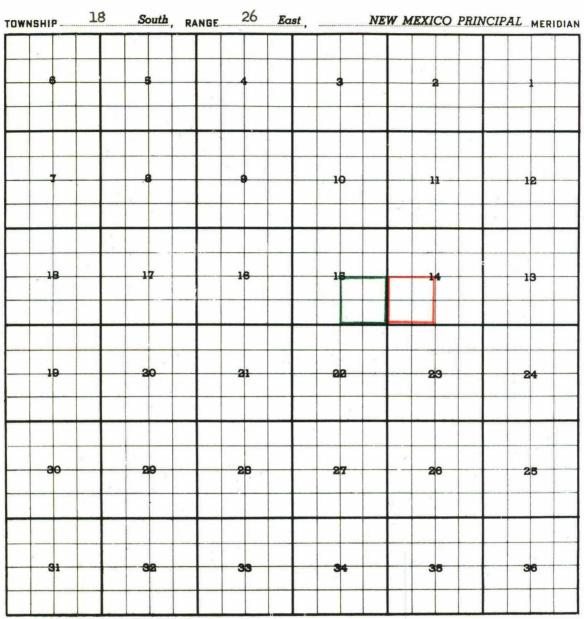
County ROOSEVELT POOL NORTH ALLISON-PENNSYLVANIAN

9-10 Pennsylvanian



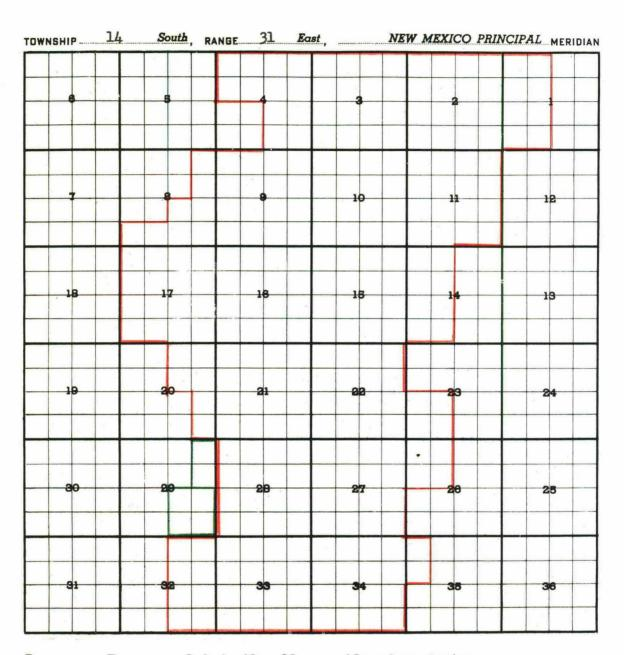
Purpose:	One completed well capable of producing.
	Atlantic Refining CoFederal Yates #1 in Unit H of Sec. 35-8-36
	Completed in Pennsylvanian 12-29-58. Top of perforations 9685.
Pool boun	dary colored in red.
D	extension colored in green. Section 35: NE/4.

County ____ POOL ATOKA-PENNSYLVANIAN GAS



Purpose:	One gas well	l capable	e of pro	ducing.				3	
								ec. 15-18-26 of perferations	89661
Poel bour	dary colored	in red.							
Proposed	extension co	lored in	green.	Section	n 15:	SE/4	1		

County CHAVES POOL CAPROCK-QUEEN

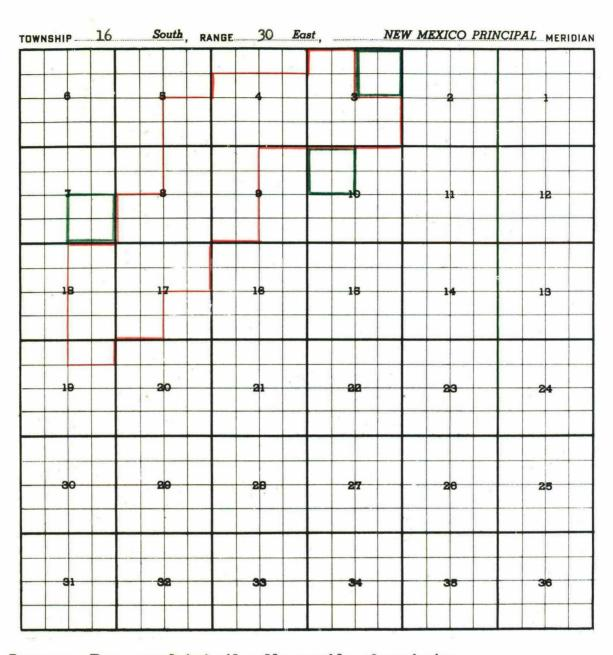


Purpose:	Three completed oil wells capable of producing.
-	Morris R. Antweil-Yates Federal B #1 in Unit H of Sec. 29-14-31.
	Completed in Queen 11-21-58. Top of perforations 2904.
-	Morris R. Antweil-Yates Federal B #2 in Unit A of Sec. 29-14-31.
	Completed in Queen 1-17-59. Top of perforations 2909.51.
JNADVERTISED:	Union Oil Co. of California-H.A. Lindley "B" #1-29 in Unit I, Sec. 29-14-31.
-	Completed in Queen 1-23-59. Top of Perforations 2887.
Poel bound	ary colored in red.

Proposed extensions colored in green. Section 29: E/2 NE/4.

<u>UNADVERTISED</u>: Section 29: SE/4

County____EDDY Pool WEST HENSHAW-GRAYBURG



Purpose: Three completed oil wells capable of producing. Leonard Oil Co.-Federal Hagerty #6 in Unit P of Section 7-16-30 Completed in Premier 12-13-58. Depth to Casing Shoe 2703'. Shell Oil Co.-Little Lucky Lake Unit #3 in Unit J of Sec. 3-16-30 UNADVERTISED: Completed in Grayburg 1-25-59. Top of perforations 2832.

General American Oil Co. of Texas and Malco Refineries. Inc. -Stablein #6 in Unit B of Sec. 10-16-30 UNADVERTISED: Completed in Premier 1-29-59. Depth to Casing Shoe 2905.

Pool boundary colored in red.

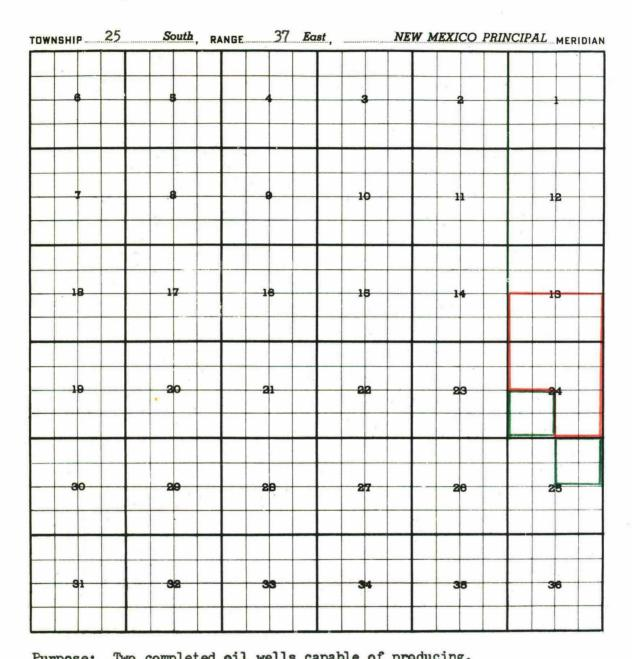
Proposed extensions colored in green. Section 7: SE/4

UNADVERTISED: Section 3: Lot 9-10-15-16.

UNADVERTISED: Section 10: NW/4

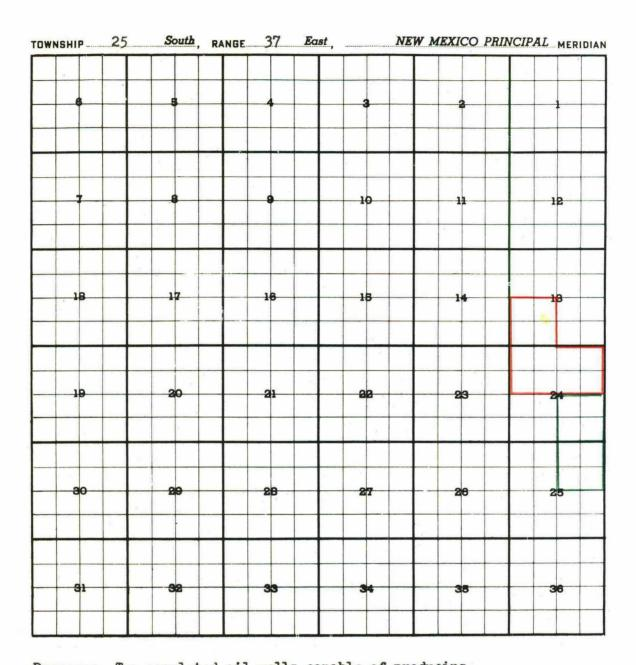
County LEA POOI JUSTIS-ELLENBURGER

8-9 Ellenburger



rurpose:	TWO Completed off wells capable of producing.
	Tidewater Oil Company-A. B. Coates "C" #13 in Unit K of Sec. 24-25-3
	Completed in Ellenburger 5-27-58. Top of perforations 8160. Atlantic Refining Company-State Y #3(LT) in Unit B of Sec. 25-25-37.
	Completed in Ellenburger 12-21-58. Top of perforations 8143.
Pool bour	dary colored in red.
Proposed	extensions colored in green. Section 24: SW/4
	Section 25. NF/L


County_____ LEA POOL_ JUSTIS-MONTOYA



Purpose:	Two completed oil wells capable of producing.
	Atlantic Refining CoState Y #3(UT) in Unit B of Sec. 25-25-37.
	Completed in Monteya 12-21-58. Top of perforations 6821'.
	Tidewater Oil CoA. B. Coates "C" #21 in Unit J of Sec. 24-25-37
	Completed in Menteya 12-15-58. Top of perforations 6884.
Pool boun	dary colored in red.
Proposed	extensions colored in green. Section 24: SE/4
	Section 25: NE/4


County LEA POOL MALJAMAR

0-5 Grayburg-San Andres



Purpose:	One completed oil well capable of producing.	
	Carper Drilling CoCarper State "B" #1 in Unit E of Sec. 2-18-33.	
	Completed in Grayburg-San Andres 12-27-58. Depth to Casing Shoe 44	561.
	ndary colored in red.	
Dramagad	extension colored in green. Section 2: NW/4	

County EDDY POOL RED LAKE-PENNSYLVANIAN (GAS)



Purpose:	One completed gas well capable of producing.
	Humble Oil & Refining Company-Chalk Bluff Draw #3 in Unit H-Sec.8-18-27.
	Completed in Pennsylvanian 7-5-57. Top of perforations 9505.
Pool bour	ndary colored in red.
Proposed	extension colored in green. Section 8: NE/4