STATE OF NEW MEXICO ENERGY AND MINERALS DEPARTMENT OIL CONSERVATION DIVISION

IN THE MATTER OF THE HEARING CALLED BY THE OIL CONSERVATION DIVISION FOR THE PURPOSE OF LOWSIDERING:

CASE NO. 8338 Order No. R-7667

THE APPLICATION OF THE OIL CONSERVATION DIVISION UPON ITS OWN MOTION FOR AN URBER CREATING AND EXTENDING CERTAIN POOLS IN CHAVES, LEA, AND ROOSEVELT COUNTIES, NEW MEXICO.

ORDER OF THE DIVISION

BY THE DIVISION:

This cause came on for hearing at 8 a.m. on September 5, 1934, at Santa Fe, New Mexico, before Examiner Richard L. Stamets.

NCW, on this <u>21st</u> day of September, 1984, the Division Director, having considered the testimony, the record, and the recommendations of the Examiner, and being fully advised in the premises,

FINDS:

- (1) That due public notice having been given as required by law, the Division has jurisdiction of this cause and the subject matter thereof.
- (2) That there is need for the creation of a new pool in Lea County, New Mexico, for the production of oil from the Wolfcamp formation, said pool to bear the designation of Northeast Vacuum-Wolfcamp Pool. The discovery well is the Southern Union Exploration Company Kathy Folk Well No. 1 located in Unit H of Section 32, Township 16 South, Range 35 East, NMPM. It was completed in the Wolfcamp formation on June 9, 1984. The top of the perforations is at 10,826 feet.
- (3) That there is need for certain extensions to the Caprock-Queen Pool and the Siete-San Andres Pool, both in Chaves County, New Mexico, and the Northwest Austin-Mississippian Gas Pool, the Baum-Upper Pennsylvanian Pool, the Casey-Strawn Pool, the Double X-Delaware Pool, the East Grama Ridge-Strawn Gas Pool, the North Lusk-Bone Spring

Pool, the Oil Center-Glorieta Gas Pool, the Pitchfork Ranch-Morrow Gas Pool, the South Fitchfork Ranch-Morrow Gas Pool, the Quail Ridge-Morrow Gas Pool, the Scharb-Wolfcamp Pool, and the Tubb Oil and Gas Pool, all in Lea County, New Mexico, and the South Peterson-Pennsylvanian Associated Pool in Roosevelt County, New Mexico.

IT IS THEREFORE CRDERED:

(a) That a new pool in Lea County, New Mexico, classified as an oil pool for Wolfcamp production is hereby created and designated as the Northeast Vacuum-Wolfcamp Pool, consisting of the following described area:

TOWNSHIP 16 SOUTH, RANGE 35 EAST, NMPM Section 32: NE/4

(b) That the Northwest Austin-Mississippian Gas Pool in Lea County, New Mexico, as heretofore classified, defined, and described, is hereby extended to include therein:

TOWNSHIP 13 SOUTH, RANGE 35 EAST, NMPM Section 26: N/2

(c) That the Baum-Upper Pennsylvanian Pool in Lea County, New Mexico, as heretofore classified, defined, and described, is hereby extended to include therein:

TOWNSHIP 13 SOUTH, RANGE 33 EAST, NMPM Section 33: SW/4

(d) That the Caprock-Queen Pool in Chaves County, New Mexico, as heretofore classified, defined, and described, is hereby extended to include therein:

TOWNSHIP 13 SOUTH, RANGE 31 EAST, NMPM Section 3: N/2

(e) That the Casey-Strawn Pool in Lea County, New Mexico, as heretofore classified, defined, and described, is hereby extended to include therein:

TOWNSHIP 16 SOUTH, RANGE 37 EAST, NMPM Section 27: N/2

(f) That the Double X-Delaware Pool in Lea County, New Mexico, as heretofore classified, defined, and described, is hereby extended to include therein:

TOWNSHIP 24 SOUTH, RANGE 32 EAST, NMPM Section 27: SW/4

-3-Case No. 8338 Order No. R-7667

(g) That the East Grama Ridge-Strawn Gas Pool in Lea County, New Mexico, as heretofore classified, defined, and described, is hereby extended to include therein:

TOWNSHIP 22 SOUTH, RANGE 34 EAST, NUPM

Section 1: E/2 and NW/4

Section 2: N/2

(h) That the North Lusk-Bone Spring Pool in Lea County, New Mexico, as heretofore classified, defined, and described, is hereby extended to include therein:

TOWNSHIP 18 SOUTH, RANGE 32 EAST, NMPM Section 32: SE/4

(i) That the Oil Center-Slorieta Gas Pool in Lea County, New Mexico, as heretofore classified, defined, and described, is hereby extended to include therein:

TOWNSHIP 21 SOUTH, RANGE 36 EAST, NMPM Section 2: SW/4 and Lots 11, 12, 13, and 14

(j) That the South Peterson-Pennsylvanian Associated Pool in Roosevelt County, New Mexico, as heretofore classified, defined, and described, is hereby extended to include therein:

TOWNSHIP 5 SOUTH, RANGE 32 EAST, NMPM Section 36: SW/4

(k) That the Pitchfork Ranch-Morrow Gas Pool in Lea County, New Mexico, as heretofore classified, defined, and described, is hereby extended to include therein:

TOWNSHIP 24 SOUTH, RANGE 34 EAST, NMPM Section 31: E/2

(1) That the South Pitchfork Ranch-Morrow Gas Pool in Lea County, New Mexico, as heretofore classified, defined, and described, is hereby extended to include therein:

TOWNSHIP 25 SOUTH, RANGE 34 EAST, NMPM

Section 8: S/2

Section 16: NW/4 and E/2

(m) That the Quail Ridge-Morrow Gas Pool in Lea County, New Mexico, as heretofore classified, defined, and described,

-4-Case No. 8338 Order No. R-7667

is hereby extended to include therein:

TOWNSHIP 19 SOUTH, RANGE 34 EAST, NMPM Section 29: SW/4

(n) That the Scharb-Wolfcamp Pool in Lea County, New Marrico, as heretofore classified, defined, and described, is hereby extended to include therein:

TOWNSHIP 19 SOUTH, RANGE 35 EAST, NMPM Section 9: SE/4

(o) That the Siete-San Andres Pool in Chaves County, New Mexico, as heretofore classified, defined, and described, is hereby extended to include therein:

TOWNSHIP 8 SOUTH, RANGE 31 EAST, NMPM

Section 19: NE/4 Section 20: NW/4

(p) That the Tubb Oil and Gas Pool in Lea County, New Mexico, as heretofore classified, defined, and described, is hereby extended to include therein:

TOWNSHIP 22 SOUTH, RANGE 38 EAST, NMPM

Section 20: SE/4 Section 21: W/2

IT IS FURTHER ORDERED:

(1) That, pursuant to Section 70-2-18, NMSA 1978, contained in Chapter 271, Laws of 1969, any well, which by virtue of any of the above pool extensions, is subject to pool rules providing for spacing or proration units larger than the one which is presently dedicated thereto, shall have 60 days from the effective date of this order in which to file new Forms C-102 dedicating a standard unit for the pool to said well, or to obtain a non-standard unit approved by the Division. Pending such compliance, the well shall receive a maximum allowable in the same proportion to a standard allowable for the pool that the acreage dedicated to the well bears to a standard unit for the pool. Failure to file Form C-102 dedicating a standard unit to the well or to obtain a non-standard unit approved by the Division within said 60-day period shall subject the well to cancellation of allowable.

-5-Case No. 8338 Order No. R-7667

(2) That the effective date of this order and all creations and extensions included herein shall be October 1, 1984.

DONE at Santa Fe, New Mexico, on the day and year hereinabove designated.

STATE OF NEW MEXICO
OIL CONSERVATION DAVISION

R. L. STAMETS Acting Director CASE NO. 8338 (a) CREATION OF A NEW OIL POOL

LEA NORTHEAST VACUUM -- WOLFCAMP COUNTY POOL TOWNSHIP 16 South RANGE 35 East NMPM 8 -10 -- 11 --12--16 --15--14 --13--18--17 -- 20 -- 21-.23--19-22-24--27--28 -- 26 --25-- 30 -29 -- 31-33 -34-35-36 -PURPOSE: One completed oil well capable of producing. Discovery well: Southern Union Exploration Co. Kathy Folk #1-H in Sec. 32, T16 South, Range 35 East, Completed June 9, 1984, in the Wolfcamp formation. Top perf 10,826 feet. Proposed pool boundary outlined in red. Section 32: NE/4

LEA NORTHWEST AUSTIN-MISSISSIPPIAN GAS COUNTY POOL RANGE 35 East 13 South TOWNSHIP NMPM 5 6 . 8 --11-10 -12-17 --16 --15-14--13--18-23-19-20 -21-22 -24-30 -29 -- 28 -27-26 -25 -36 -35 -31-32 -33 -- 34 -PURPOSE: One completed gas well capable of producing. Harvey E. Yates Company Duncan Unit #2-F in Section 26, T13S, R35E, completed April 9, 1981, in the Mississippian formation. Top perf 13,462 feet. Pool boundary outlined in red. Proposed pool extension outlined in green. SECTION 26: N/2

LEA BAUM-UPPER PENNSYLVANIAN COUNTY POOL 13 South 33 East TOWNSHIP RANGE NMPM 5 4 3-6 8 10 --11--12-18 17 --16 -15 -14 --13--19-- 20 -21-22 --23-24--30 -29 -28 -27-26-25-34-- 35 -31-33 -36 -PURPOSE: One completed oil well capable of producing. Cabot Petroleum Corporation New Mexico P State #2-N in Sec 33, T13S, R33E, completed July 23, 1984, in the Permo Penn formation. Top perf 9727 feet. Pool boundary outlined in red. Proposed pool extension outlined in green. SECTION 33: SW/4

CHAVES CAPROCK-QUEEN COUNTY POOL 13 South 31 East TOWNSHIP RANGE NMPM 6 5 -8 -11-10 12. -18-17 --16 -15 14 -13-20 -19. 21-22. 23-24-29-28 -27. 26-25 -30 -31-32 . 33 -34-35 -36 -Prupose: One completed oil well capable of producing. MR Oil Company TAO Federal #1-B in Sec 3, Tl3S, R31E, completed 6/9/84 in the Queen formation. Top perf 2983 feet. Pool boundary outlined in red. Proposed pool extension outlined in green. SECTION 3: N/2

CASE NO. 8338 (e) EXTENSION OF AN EXISTING OIL POOL

COUNTY LEA

POOL CASEY-STRAWN

TOWNSHIP	16 South	RANGE 37	East	NMPM	
6	5	4	3-	2	1
7	8	9	10 -		12
18	17	16	15-	-14	13
19	20	21-	22-	23	24
30	29	28	27-	-26	25
31-	32	33	34	-35-	36

PURPOSE: One completed oil well capable of producing.

Yates Petroleum Corp. Shipp ZI #1-C in Sec 27, T16S, R37E, completed

July 8, 1984, in the Strawn formation. Top perf 11,414 feet.

Pool boundary	outlined in red.		
Proposed pool	extension outline	d in green.	SECTION 27: N/2
oposed poor	CACCHISTON OUCTTING	d III green.	32011011 27: 11/2

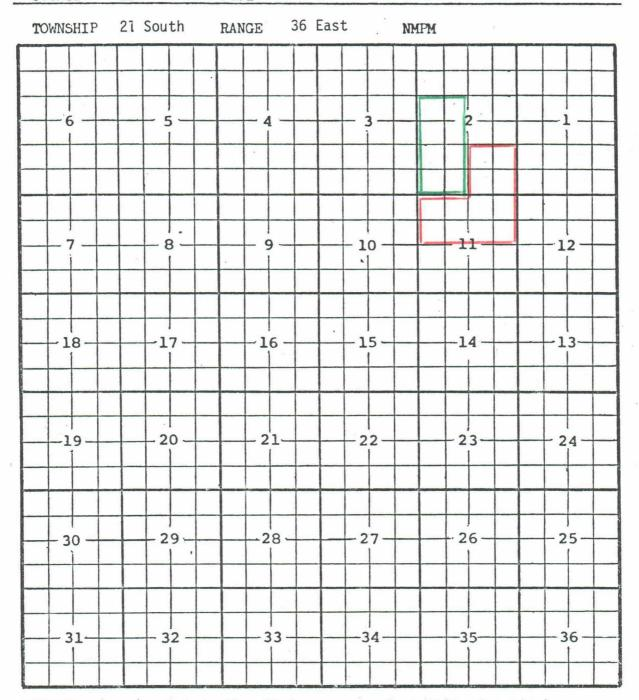
LEA DOUBLE X DELAWARE POOL COUNTY TOWNSHIP 24 South 32 East RANGE NMPM 5 6 10 -11 12 -16 18 -17 -- 15 -14 21-20 -19 24-28 -26-25 -30 -29-31-32 33 -34 -35 36 -PURPOSE: One completed oil well capable of producing. Jubilee Energy Corporation Exxon A Federal #4-N in Sec 27, T24S, R32E, completed May 31, 1984, in the Delaware formation. Top perf 4835 feet. Pool boundary outlined in red. Proposed pool extension outlined in green. SECTION 27: SW/4

LEA EAST GRAMA RIDGE-STRAWN GAS COUNTY POOL 22 South 34 East TOWNSHIP RANGE NMPM 6 10 --11-17 -16 -15 -18 -20 -21-22-19-23-24-27-29 -28 -26-25-30 -34 -31-32 -33 -35 -36 -PURPOSE: One completed gas well capable of producing. Getty Oil Company San Simon 1 State Com #1-H in Sec 1, T22S, R34E, completed June 25, 1984, in the Strawn formation. Pool boundary outlined in red. Proposed pool extension outlined in green. SECTION 1: E/2 and NW/4 SECTION 2: N/2

CASE NO. 8338 (h) EXTENSION OF AN EXISTING OIL POOL NORTH LUSK-BONE SPRING COUNTY POOL 18 South RANGE 32 East TOWNSHIP NMPM 2-3. 10 --11-15-14-18 -16 --13-20 --21-19-- 22 -23-29 -28 -27-26-25 -30 -31-32 33 -34-35 -36 -PURPOSE: One completed oil well capable of producing. Amoco Production Company State HU #1-J in Sec 32, T18S, R32E, completed May 27, 1984, in the Bone Spring formation. Top perf 9370 feet. Pool boundary outlined in red. Proposed pool extension outlined in green. SECTION 32: SE/4

CASE NO. 8338 (i) EXTENSION OF AN EXISTING GAS POOL

COUNTY LEA POOL OIL CENTER-GLORIETA GAS



PURPOSE: One completed oil well in a gas pool capable of producing.

Gulf Oil Corp. J. F. Janda (NCT-D) #4-M in Sec 2, T21S, R36E, completed

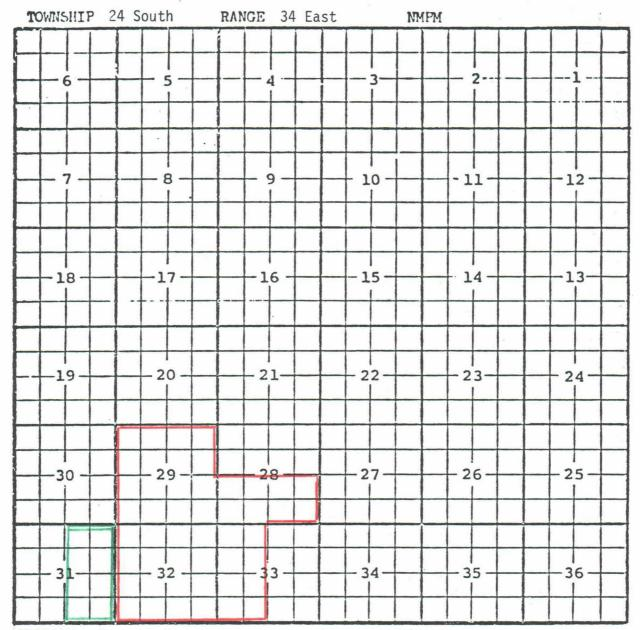
June 26, 1984, in the Glorieta formation. Top perf 5252 feet.

Pool boundar	ry outlined	in red.		9.									
Proposed poo	ol extension	outlined	in	green.	SECTION	2:	SW/4	&	Lots	11,12,1	3,	&	14
A-10-1-1-1-1-1-1-1-1-1-1-1-1-1-1-1-1-1-1													
										_			

ROOSEVELT SOUTH PETERSON-PENNSYLVANIAN ASSOCIATED COUNTY POOL 5 South 32 East TOWNSHIP RANGE NMPM 2-5 6 10 --11 -12 17 --16 -15 -14 -13-18 20 -21-19 22 -23 24-29 -28 -27-26--30 -25-31-32 33 -34-35 PURPOSE: One completed oil well capable of producing. Yates Petroleum Corporation Lambirth YB State #1-K in Sec 36, T5S, R32E, completed July 13, 1984, in the Penn formation. Pool boundary outlined in red. Proposed pool extension outlined in green. SECTION 36: SW/4

201	23 1 CTTL	LFA
6 . 6 31	MITY	IFA

POOL PITCHFORK RANCH-MORROW GAS



PURPOSE: One completed gas well capable of producing.

HNG Oil Company Dillon 31 #1-I in Sec. 31, T24S, R34E, completed July 2, 1984, in the Morrow formation. Top perf 15,087 feet.

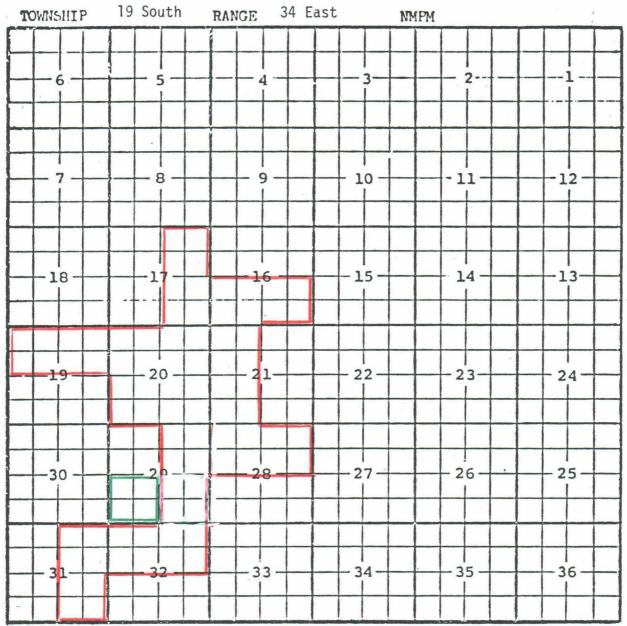
Proposed pool extension outlined in green. SECTION 31: E/2	
•	

LEA SOUTH PITCHFORK RANCH-MORROW GAS COUNTY POOL 25 South 34 East TOWNSHIP RANGE **NMPM** 2 --10 --11-12-15 -14 -13-18 -16 . 19-20 -21-22 -23-24-26-29-28 -27-25 -30 -32 33 -34-35 -36 -31-Two completed gas wells capable of producing. MYCO Industries, Inc. Longway Draw Federal Com #1-J in Sec. 8, T25S, R34E, completed July 3, 1984, in the Morrow formation. Top perf 15047 feet. The Stone Petroleum Corp. Javalina Basin Unit #2-G in Sec 16, T25S, R34E, completed March 22, 1984, in the Morrow foramtion. Top perf 15076 feet. Pool boundary outlined in red. Proposed pool extension outlined in green. SECTION 8: S/2 SECTION 16: NW/4 & E/2

CASE NO. 8338 (m) EXTENSION OF AN EXISTING GAS POOL

COUNTY LEA

POOL QUAIL RIDGE-MORROW GAS



PURPOSE: Take in a portion of the dedicated acreage for a well that is capable of producing.

Pennzoil Company Mescalero 29 Federal Com #1-K in Sec 29, T19S, R34E, completed October 12, 1983, in the Morrow formation. Top perf is 13,505 feet.

CASE NO. 8338 (n) EXTENSION OF AN EXISTING OIL POOL LEA SCHARB-WOLFCAMP COUNTY POOL 19 South RANGE 35 East TOWNSHIP NMPM 6 10 -- 11 --12--13--18-17 . -16 -15-19-- 20 -21-22-23-24--30 -- 29 -- 28 -27-26-25 -32 -33 -35 -31-- 34 -36 -PURPOSE: One completed oil well capable of producing. Amoco Production Comapny Elkan #5-J in Sec 9, T19S, R35E, completed 11/23/83 in the Wolfcamp formation. Top perf 10,616 feet. Pool boundary outlined in red. Proposed pool extension outlined in green. SECTION 9: SE/4

Pool boundary outlined in red.

Proposed pool extension outlined in green. SECTION 9: SE/4

CHAVES SIETE-SAN ANDRES COUNTY POOL TOWNSHIP 8 South 31 East RANGE NMPM 5 -6--11-8 -10 --12-- 15 -14 --13--16 -18 21-22-23-24-29 27-- 26 -25 -30 -28 32 --33-35 -36-- 31-34-PURPOSE: One completed oil well capable of producing. C. E. LaRue & B.N. Muncy, Jr. Gulf Kimmons #2-A in Sec 19, T8S, R31F, completed June 29, 1984, in the San Andres formation. Top perf is 3400 ft. Pool boundary outlined in red. Proposed pool extension outlined in green. SECTION 19: NE/4 SECTION 20: NW/4

LEA TUBB OIL & GAS COUNTY POOL TOWNSHIP 22 South 38 East RANGE NMPM 5 10 --11--12-- 15 -14 -13--18--17 -19-20 - 22 -23-24-30 -- 29 -28 -27-26-25 --34-- 31-- 32 -3|3 -35 -36 -PURPOSE: One completed oil well capable of producing. Texaco Inc. A.H. Blinebry Fed NCT-1 #32-P in Sec 20, T22S, R38E, completed May 10, 1984, in the Tubb formation. Top perf 6356 feet. Pool boundary outlined in red. Proposed pool extension outlined in green. SECTION 20: SE/4 SECTION 21: W/2

STATE OF NEW MEXICO ENERGY AND MINERALS DEPARTMENT OIL CONSERVATION DIVISION



IN THE MATTEF OF THE HEARING CALLED BY THE OIL CONSERVATION DIVISION FOR THE PURPOSE OF CONSIDERING:

CASE NO.	8338	
ORDER NO.	R-7667	_

THE APPLICATION OF THE OIL CONSERVATION DIVISION UPON ITS OWN MOTION FOR AN ORDER CREATING AND EXTENDING CERTAIN POOLS IN CHAVES, LEA, AND ROOSEVELT COUNTIES, NEW MEXICO.

ORDER OF THE DIVISION

BY THE DIVISION

This cause came on for hearing at 8:00 a.m. September 5, 1984, at Santa Fe, New Mexico, before Examiner Richard L. Stamets.

NOW, on the _____ day of September, 1984, the Division Director having considered the testimony, the record, the recommendations of the Examiner, and being fully advised in the premises,

FINDS:

- (1) That due public notice having been given as required by law, the Division has jurisdiction of this cause and subject matter thereof.
- (2) That there is need for the creation of a new pool in Lea County, New Mexico, for the production of oil from the Wolfcamp formation. Said pool to bear the designation of Northeast Vacuum-Wolfcamp Pool. The discovery well is the Southern Union Exploration Company Kathy Folk Well No. 1 located in Unit H of Section 32, Township 16 South, Range 35 East, NMPM. It was completed June 9, 1984, in the Wolfcamp formation. The top of the perforations is at 10,826 feet.
- (3) That there is need for certain extensions to the Caprock-Queen Pool and the Siete-Sai Andres Pool, both in Chaves Coutny, New Mexico, and the Northwest Austin-Mississippian Gas Pool, the Baum-Upper Pennsylvanian Pool, the Casey-Strawn Pool, the Double X Delaware Pool, the East Grama Ridge-Strawn Gas Pool, the North Lusk-Bone Spring Pool, the Oil Center-Glorieta Gas Pool, the Pitchfork Ranch-Morrow Gas Pool, the South Pitchfork Ranch-Morrow Gas Pool, the Scharb-Wolfcamp Pool, and the Tubb Oil and Gas Pool, all in Lea County, New Mexico, and the South Peterson-Pennsylvanian Associated Pool in Roosevelt County, New Mexico.

IT IS THEREFORE ORDERED:

(a) That a new pool in Lea County, New Mexico, classified as an oil pool for Wolfcamp production is hereby created and designated as the Northeast Vacuum-Wolfcamp Pool, consisting of the following described area:

TOWNSHIP 16 SOUTH, RANGE 35 EAST, NMPM Section 32: NE/4

(b) That the Northwest Austin-Mississippian Gas Pool in Lea County, New Mexico, as heretofore classified, defined, and described, is hereby extended to include therein:

TOWNSHIP 13 SOUTH, RANGE 35 EAST, NMPM Section 26: N/2

(c) That the Baum-Upper Pennsylvanian Pool in Lea County, New Mexico, as heretofore classified, defined, and described, is hereby extended to include therein:

TOWNSHIP 13 SOUTH, RANGE 33 EAST, NMPM Section 33: SW/4

(d) That the Caprock-Queen Pool in Chaves County, New Mexico, as heretofore classified, defined, and described, is hereby extended to include therein:

TOWNSHIP 13 SOUTH, RANGE 31 EAST, NMPM Section 3: N/2

(e) That the Casey-Strawn Pool in Lea County, New Mexico, as heretofore classified, defined, and described, is hereby extended to include therein:

TOWNSHIP 16 SOUTH, RANGE 37 EAST, NMPM Section 27: N/2

(f) That the Double X Delaware Pool in Lea County, New Mexico, as heretofore classified, defined, and described, is hereby extended to include therein:

TOWNSHIP 24 SOUTH, RANGE 32 EAST, NMPM Section 27: SW/4

(g) That the East Grama Ridge-Strawn Gas Pool in Lea County, New Mexico, as heretofore classified, defined, and described, is hereby extended to include therein:

TOWNSHIP 22 SOUTH, RANGE 34 EAST, NMPM Section 1: E/2 and NW/4 Section 2: N/2

(h) That the North Lusk-Bone Spring Pool in Lea County, New Mexico, as here-tofore classified, defined, and described, is hereby extended to include therein:

TOWNSHIP 18 SOUTH, RANGE 32 EAST, NMPM Section 32: SE/4

(i) That the Oil Center Glorieta Gas Pool in Lea County, New Mexico, as heretofore classified, defined, and described, is hereby extended to include therein:

TOWNSHIP 21 SOUTH, RANGE 36 EAST, NMPM Section 2: SW/4 and Lots 11, 12, 13, and 14

(j) That the South Peterson-Pennsylvanian Associated Pool in Roosevelt County, New Mexico, as heretofore classified, defined, and described, is hereby extended to include therein:

TOWNSHIP 5 SOUTH, RANGE 32 EAST, NMPM Section 36: SW/4

(k) That the Pitchfork Ranch-Morrow Gas Pool in Lea County, New Mexico, as heretofore classified, defined, and described, is hereby extended to include therein:

TOWNSHIP 24 SOUTH, RANGE 34 EAST, NMPM Section 31: E/2

(1) That the South Pitchfork Ranch-Morrow Gas Pool in Lea County, New Mexico, as heretofore classified, defined, and described, is hereby extended to include therein:

TOWNSHIP 25 SOUTH, RANGE 34 EAST, NMPM Section 8: S/2 Section 16: NW/4 and E/2

(m) That the Quail Ridge-Morrow Gas Pool in Lea County, New Mexico, as heretofore classified, defined, and described, is hereby extended to include therein:

TOWNSHIP 19 SOUTH, RANGE 34 EAST, NMPM Section 29: SW/4

(n) That the Scharb-Wolfcamp Pool in Lea County, New Mexico, as heretofore classified, defined, and described, is hereby extended to include therein:

TOWNSHIP 19 SOUTH, RANGE 35 EAST, NMPM Section 9: SE/4

(o) That the Siete-San Andres Pool in Chaves County, New Mexico, as heretofore classified, defined, and described, is hereby extended to include therein:

TOWNSHIP 8 SOUTH, RANGE 31 EAST, NMPM Section 19: NE/4 Section 20: NW/4

(p) That the Tubb Oil and Gas Pool in Lea County, New Mexico, as heretofore classified, defined, and described, is hereby extended to include therein:

TOWNSHIP 22 SOUTH, RANGE 38 EAST, NMPM Section 20: SE/4
Section 21: W/2

IT IS FURTHER ORDERED:

(1) That pursuant to Section 70-2-18, NMSA 1978, contained in Chapter 271, Laws of 1969, any well which by virtue of any of the above pool extensions, is subject to pool rules providing for spacing or proration units larger than the one which is presently dedicated thereto, shall have 60 days from the effective date of this order in which to file new Forms C-102 dedicating a standard unit for the pool to said well, or to obtain a non-standard unit approved by the Division. Pending such compliance, the well shall receive a maximum allowable in the same proportion to a standard allowable for the pool that the acreage dedicated to the well bears to a standard unit for the pool. Failure to file Form C-102 dedicating a standard unit to the well or to obtain a non-standard unit approved by the Division within said 60-day period shall subject the well to cancellation of the allowable.

-4-		
CASE	NO.	8338
ORDER	r no	

(2) That the effective date of this order and all creations and extensions included therein shall be October 1, 1984.

DONE at Santa Fe, New Mexico, on the day and year hereinabove designated.

STATE OF NEW MEXICO
OIL CONSERVATION DIVISION

JOE D. RAMEY DIRECTOR

SEAL