


Amoco Production Company



W. J. Holcomb District Manager

February 12, 1985

Mr. Gilbert Quintana New Mexico Oil Conservation Division P. O. Box 2088 Santa Fe, NM 87501

File: DDL-189-400.1

Application for Unorthodox Location Gallegos Canyon Unit No. 191E Basin Dakota and Cha Cha Gallup Ext. Fields San Juan County, New Mexico

Care 8540

Amoco Production Company hereby requests approval of an unorthodox well location for the Gallegos Canyon Unit No. 191E. The proposed location is 1460' FNL x 1460' FEL of Section 32, T28N, R12W, San Juan County, New Mexico.

This well was staked in the location indicated above in order to place the well in an orthodox window for the Basin Dakota Formation. After the permit to drill was approved, it was decided to dual complete the well in the Cha Gallup Formation as well.

There are no offset lease holders of Cha Cha Gallup Extension wells as indicated on the attached nine-section plat.

Sincerely,

2. Halcont

KRJ/ct

Attachments

cc: Mr. Ernie Bush New Mexico Oil Conservation Division 1000 Rio Brazos Road Aztec, NM 87410

			NSERVA	TIONUT	<u>v 15tO</u>	<u>v</u>	
ETATE OF INEW MEXICO P. O. UON 2000 Y NO MINERALS UCPARIMENT SANTA FE. NEW MEXICO 87501 CUSE 8540 Actiling 10							
AND MINERALS	UCPARIMENT				17501	CU	
			Lease	ee houndoiles e	2 17.0 30011		
HOCO PRODUCTION COMPANY			1-	EGOS CANTON			Well No. 191E
	ection	Township	Rang		County		
·	32	28N	1	L2W	San	Juan	
ial Footage Locatio						D	
60 i nd Lovel Elev;		orth Ine	and 1460) [++	from the	East	line dicated Acreager
50	Producing For Dakot	<u> </u>		sin Dakota/	Cha Cha		320/80 Actes
	·····	ted to the subjec					
interest and . If more than	royalty). one lease of di		is dedicated			-	reof (both as to working Il owners been consoli-
this form if a No allowable	"no," list the o ecessary.) will be assigned	d to the well unti	lescriptions	which have a	ctually be	ted (by comm	ed. (Use reverse side of unitization, unitization, pproved by the Commis-
				1			CERTIFICATION
			1160	40 to pr	melon	I hareby car related hareb bast of my h Origina B. J	tify that the information com- n is the ond complete to the Sighed By D. Shaw
						B. D. Sh	aw
			810	1460,		Position Adm. Sup	ervisor
			DEC	EIVE		Company Amoco Pr	oduction Co.
		••••		-51994		Date 9-28-84	
	31° p° 31°		JREAU OF LA	ND (MARAGEN	ΛΕΝΤ REA	shown on thi notes of oct under my su	ntify that the well location is plat was plotted from field inal surveys made by me or pervision, and that the some correct to the best of my nd bollef.
و الوی الع ال	 		0			Date Surveyed June 29 Registered Pro	1984
	 		 				Brenner Kerr Jr.

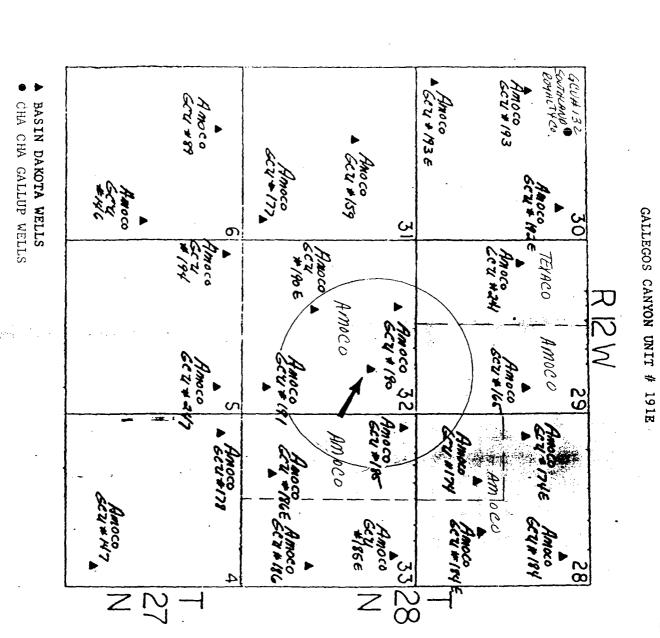
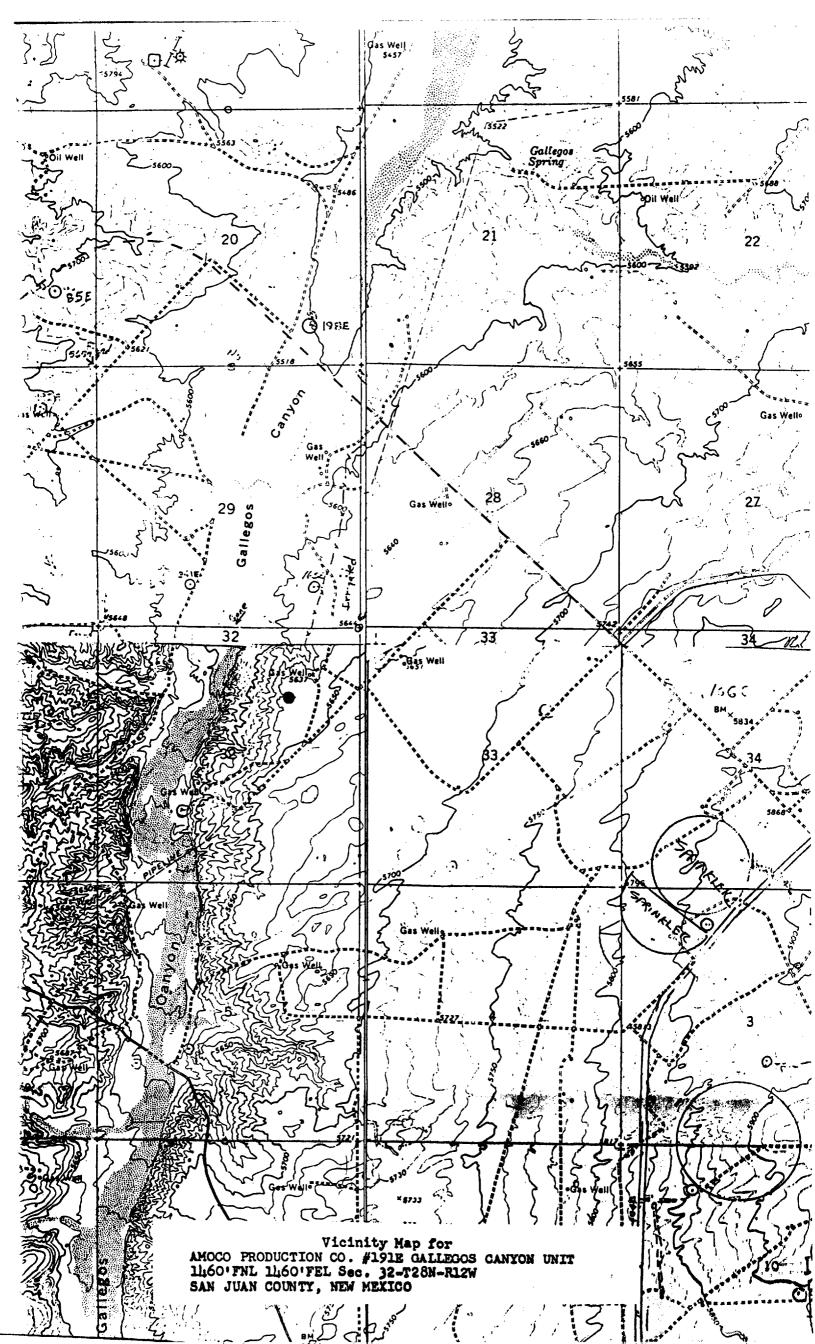


EXHIBIT C



STATE OF NEW MEXICO



ENERGY AND MINERALS DEPARTMENT OIL CONSERVATION DIVISION AZTEC DISTRICT OFFICE

1000 RIO BRAZOS ROAD AZTEC, NEW MEXICO 87410 (505) 334-6178 -

i

......

OIL CONSERVATION DIVISION BOX 2088 SANTA FE, NEW MEXICO 87501						
DATE 3-1-85						
RE: Proposed MC Proposed DHC Proposed NSL Proposed SWD Proposed WFX Proposed PMX	L. L.SLOW					
Gentlemen:						
I have examined the application dated $2-14-85$						
for the Amoce G.C.L', #191E Operator Lease and Well No.	G-32-28N-12W Unit, S-T-R					
and my recommendations are as follows:						
· /						
Yours truly,	,,,,,,,,,,,,,,,,,,,,,,,,,,,,,,,,,,,,,,					

2 Burk