Examiner_	*
Case No	8670
EXHIBIT NO). <u>1</u>

NEW POOLS

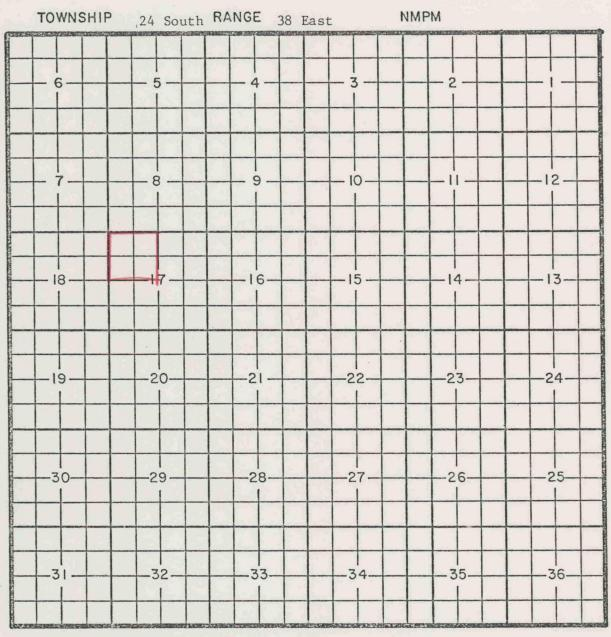
It is recommended that a new oil pool be created and designated
as the NORTHEAST EIDSON MISSISSIPPIAN Pool.
Vertical limits to be the MISSISSIPPIAN formation and the
horizontal limits should be as follows: As shown in Paragraph (a) Exhibit I
Discovery well was Mesa Petroleum Company Townsend State Com Well #1
located in Unit J Section 3 Township 16 Range 35 and was completed on
. Top of perforations is at 12,208 feet.
It is recommended that a new oil pool be created and designated
as the EAST FOWLER ELLENBURGER Pool.
Vertical limits to be the <u>ELLENBURGER</u> formation and the
horizontal limits should be as follows: As shown in Paragraph (b) Exhibit I
Discovery well was Amoco Production Co. State MP Well #1
located in Unit D Section 17 Township 24 Range 38 and was completed on
It is recommended that a new <u>oil</u> pool be created and designated
as the SOUTHEAST KNOWLES WOLFCAMP Pool.
Vertical limits to be the WOLFCAMP formation and the
horizontal limits should be as follows: As shown in Paragraph (c) Exhibit I
Discovery well was ARCO Oil & Gas Company Emma Lawrence Well #1
located in Unit I Section 23 Township 17 Range 38 and was completed on
5/15/85 • Top of perforations is at 9,722 feet.

NEW POOLS

It is recommended that a new Gas pool be created and designated
as the SNR-MORROW GAS Pool.
Vertical limits to be the MORROW formation and the
horizontal limits should be as follows: As shown in Paragraph (d) Exhibit I
Discovery well was Spence Energy Company State 14 Well #1
located in Unit M Section 14 Township 9 Range 32 and was completed on
4/28/85 . Top of perforations is at 10,030 feet.
It is recommended that a new pool be created and designated
as thePool.
Vertical limits to be the formation and the
horizontal limits should be as follows:
Discovery well was
located in Unit Section Township Range and was completed on
Top of perforations is at feet.
It is recommended that a new pool be created and designated
as thePool.
Vertical limits to be the formation and the
horizontal limits should be as follows:
Discovery well was
located in Unit Section Township Range and was completed on
. Top of perforations is at feet.

CREATION OF A NEW OIL POOL

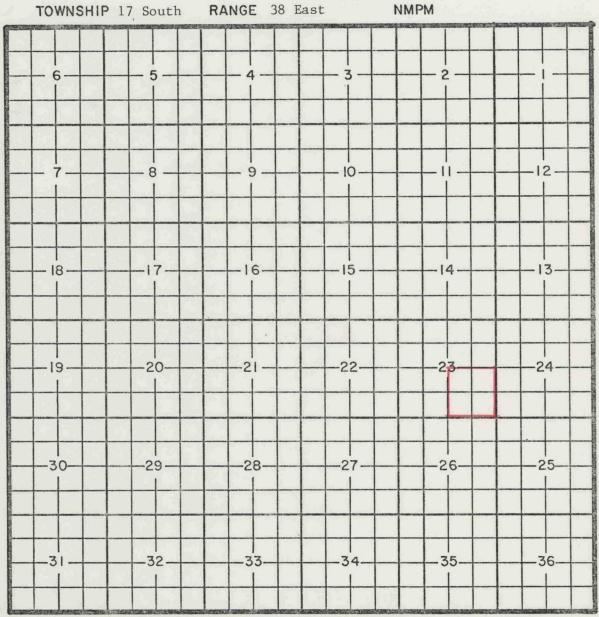
COUNTY POOL NORTHEAST EIDSON-MISSISSIPPIAN LEA NMPM TOWNSHIP RANGE 16 South 35 East 2 -6 5 -- 11 -8 - 10 -12 -15--14--13--18--17 --16 -- 20 --21-23-22-24--19-26-29 --28 -27 -25-- 30 -- 31-- 32 -33 -34--35-36 -PURPOSE: One complete oil well capable of producing. DISCOVERY WELL: Mesa Petroleum Co., Townsend State Com #1-J in Sec. 3. T16S, R35E, completed 4/17/85 in the Mississippian formation. Top Perf. 12,208 Feet. Proposed pool boundary outlined in red. Section 3: Lots 9, 10, 15, & 16



PURPOSE: One complete oil well capanble of producing

PURPOSE: One complete oil well capable of producing.
DISCOVERY WELL: Amoco Production Co. State MP #1-D in Sec. 17, T24S, R38H
completed 3/13/85 in the Ellenburger formation. Top Perf. 11,640 Feet.
Proposed pool boundary outlined in red. Section 17: NW/4

CASE NO. 0070 (C) CREATION OF A NEW OIL POOL



PURPOSE: One completed oil well capable of producing.

DISCOVERY WELL: ARCO Oil & Gas Company Emma Lawrence #1-I in Sec. 23,

T17S. R38E, completed 5/15/85 in the Wolfcamp formation. Top Perf. 9722 Ft.

Proposed pool boundary outlined in red. Section 23: SE/4

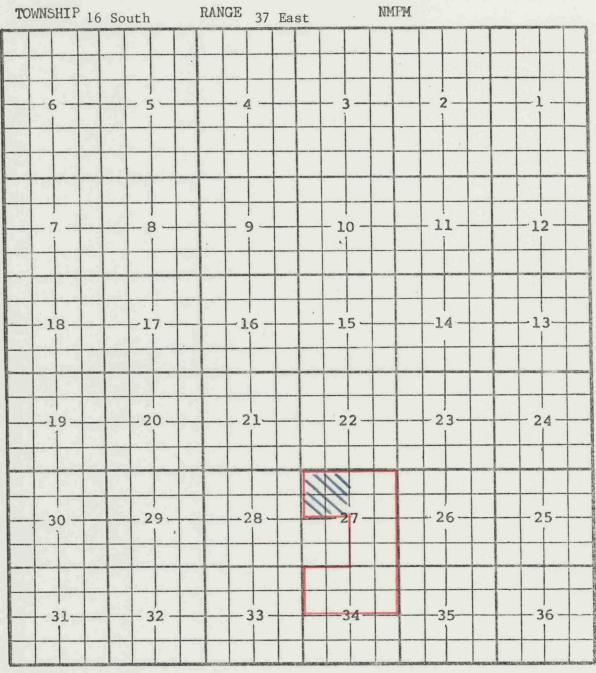
CASE NO. 8670 (d) CREATION OF A NEW GAS POOL

POOL SRR-MORROW GAS POOL COUNTY LEA

TOWNSHIP	9 South	RANGE 32 Ea	st N	MPM	
6	5	4-	3	2	
7	- 8	9	10		12-
- 18	17-	-16	15	-14-	-13-
-19	20-	21		23	-24-
30-	29	-28-	27	26-	25
-31	-32	33	-34-	-35	36

PURPOSE: One complete gas well capable of producing

PURPOSE: One complete gas well capable of producing.
DISCOVERY WELL: Spence Energy Company State 14 #1-M in Sec. 14, T9S,R32
completed 4/28/85 in the Morrow formation. Top Perf. 10,030 Feet
Proposed pool boundary outlined in red. Section 14: W/2



PURPOSE: Delete NW/4 from Casey Strawn Pool and extend deleted acreage to the Northeast Lovington Pennsylvanian Pool due to Recompletion of Yates Petroleum Corp., Shipp ZI #1-C in Sec. 26, T16S, R37E, in the Upper Penn formation.

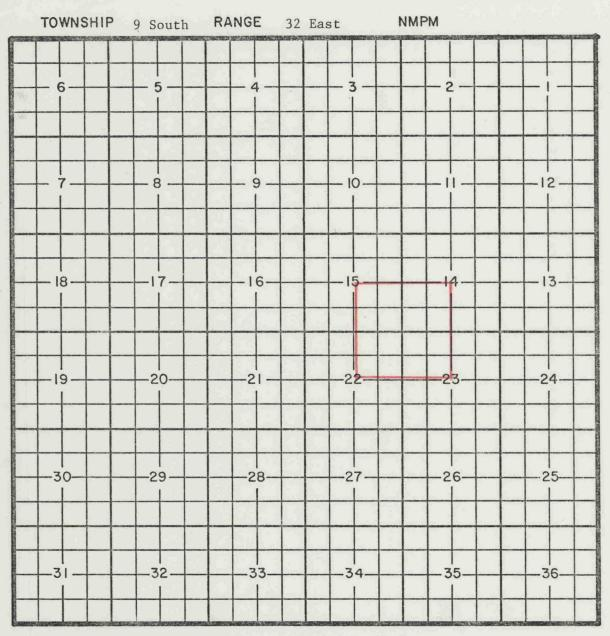
Section 27: NW/4	
	Section 27: NW/4

Case No.8670 (f) CONTRACTION OF VERTICAL LIMITS OF AN EXISTING OIL POOL & REDESIGNATION OF POOL

COUNTY LEA

POOL

SRR-PENNSYLVANIAN --redesignate to: SRR-UPPER PENNSYLVANIAN



PURPOSE: Delete the Morrow formation from pool in order to separate gas producing zones from oil producing zones and redesignate pool as the SRR-Upper Pennsylvanian Pool.

Pool boundary outlined in red.	Section 14:	SW/4
	Section 15:	SE/4
	Section 22:	NE/4
	Section 23:	NW/4

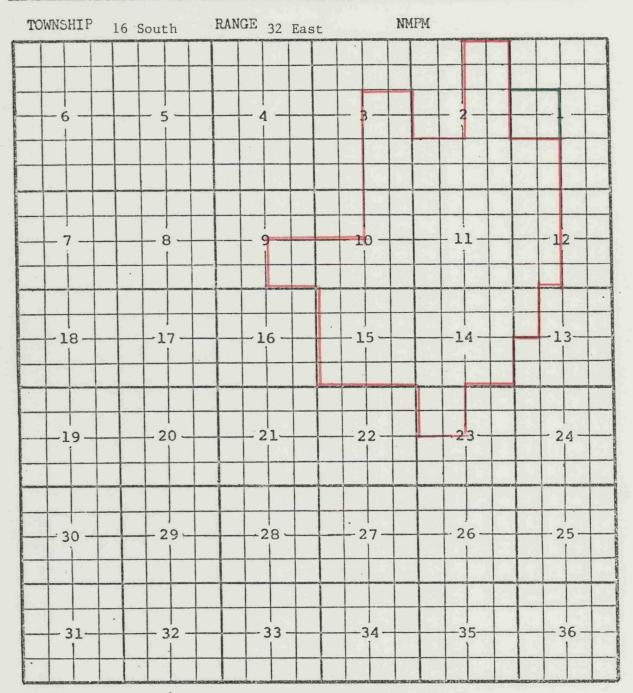
CASE NO. 80/0 (g) EXTENSION OF AN EXISTING OIL POOL

COUNTY POOL NORTH ANDERSON RANCH-CISCO CANYON TOWNSHIP 16 South NMPM RANGE 32 East 6 - 11 -10 -8 12--16 --18--17--15--14--13--20 -21-22--23-24--19-26-25-- 30 -29 --28 --27-- 32 -33 --34--35-36 -- 31-PURPOSE: One complete oil well capable of producing. Sun Exploration & Production Co. State Land 76 #5-J in Sec. 2,T16S,R32E, completed 5/25/85 in the Canyon formation. Top Perf. 10,484 Feet. Pool boundary outlined in red. Proposed extension outlined in green. Section 2: Lots 9, 10, 15, and 16

CASE NO. 8670 (h) EXTENSION OF AN EXISTING OIL POOL

COUNTY LEA

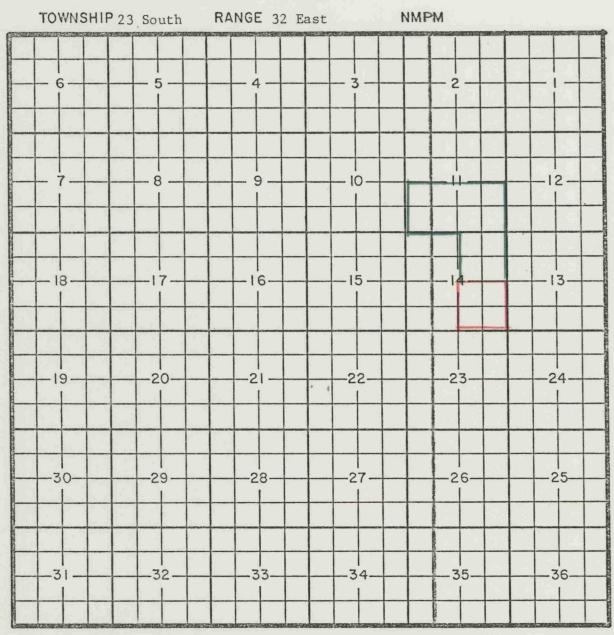
POOL NORTH ANDERSON RANCH-WOLFCAMP



PURPOSE: One completed oil well capable of producing

Gulf Oil Corporation Lea "CL' State (NCT-B) #1-L in Sec. 1,T16S,R32E, completed 4/10/85 in the Wolfcamp formation. Top Perf 9527 Feet.

Pool boundary	outlined :	in red.		E-Table				******			
Proposed pool	extension	outlined	in	green.	Section	1:	Lots	11,	12,	13,	1
				1							
				T.o.et							
		111		4: 12							

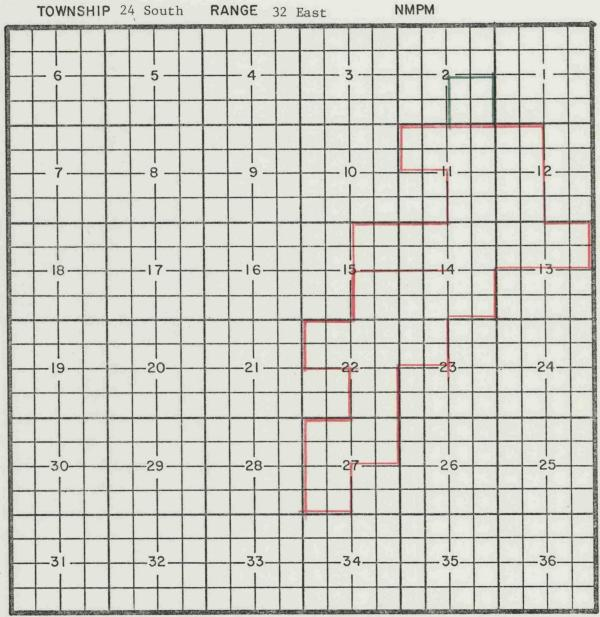


PURPOSE: One completed oil well capable of producing.

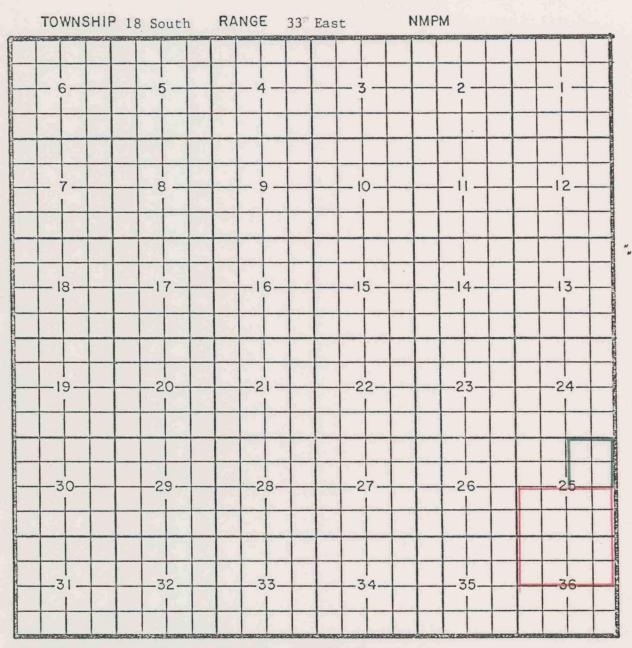
Gulf Oil Corporation Triste Draw Federal #1-N in Sec. 11, T23S, R32E, completed 5/10/85 in the Bone Spring formation. Top Perf. 11,261 Feet.

Proposed extension outline in gre	een. Section 11: S/2
	Section 14: NE/4

AND TO THE RESIDENCE OF AN EXISTING OIL POOL



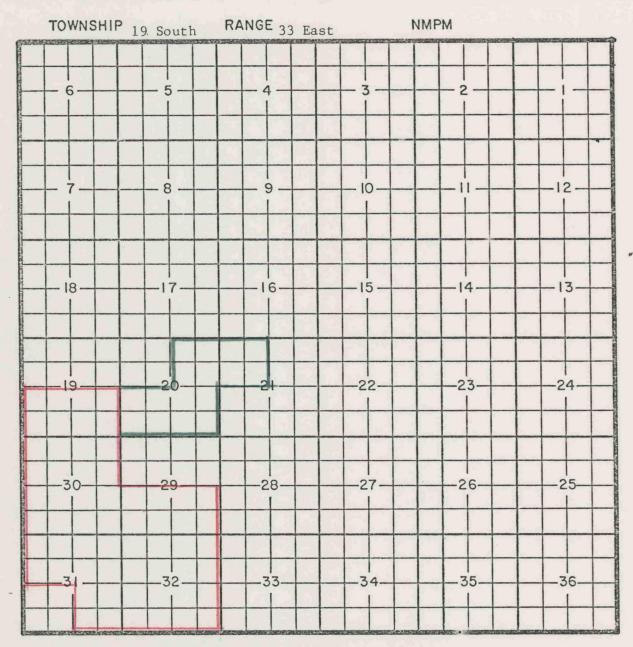
PURPOSE: One completed oil well capable of producing.
Exxon Corporation New Mexico EH State #1-P in Sec. 2, T 24S, R 32E,
completed 4/11/85 in the Delaware formation. Top Perf. 4962 Feet.
Pool boundary outlined in red.
Proposed extension outlined in green. Section 2; SE/4



PURPOSE: One completed oil well capable of producing.

Manzano Oil Corporation Edith Federal #2-G in Sec. 25, T18S, R33E, completed 4/10/85 in the Bone Spring formation. Top Perf. 9452 Feet.

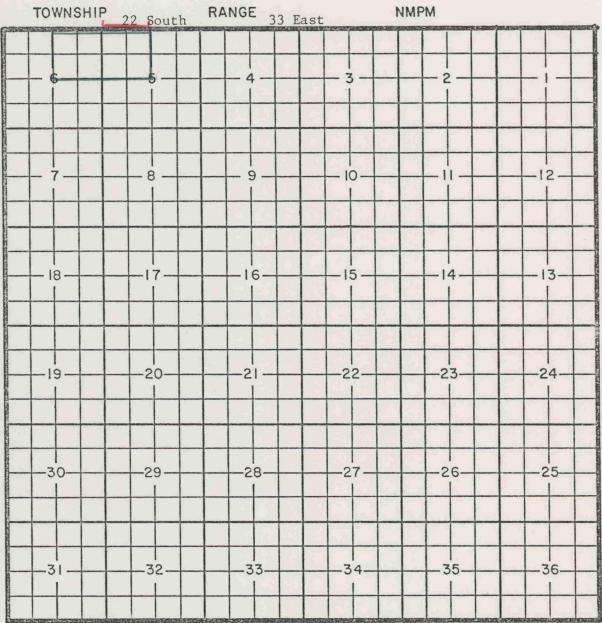
	sed extension outlined	in green.	Section 25: NE/4	
		0-		



PURPOSE: One completed gas well capable of producing.

Sun Exploration & Production Co. Sun Bright Federal #1-C in Sec. 21,T19S, R33E, completed 5/30/85 in the Morrow formation. Top Perf. 13,492 Feet.

Proposed extension outlined in green.	Section 20: S/2 NE/4
	Section 21: NW/4



PURPOSE: One completed oil well capable of producing.

Teh Superior Oil Company San Simon State Com #1-G in Sec. 6, T22S, R33E completed 11/3/85 in the Bone Spring formation. Top Perf. 9423

Pool boundary outlined in red.

Proposed extension outlined in green. Section 5: NW/4

Section 6: NE/4

CASE NO. 6079 (II) EXTENSION OF AN EXISTING OIL POOL

COUNTY LEA POOL NORTHEAST LOVINGTON-PENNSYLVANIAN

RANGE 37 East NMPM TOWNSHIP 16 South 2 6 - 11 -10 --12-15-14--13--18-17 -16 -20 -21-23-24--19-29. 26 -25-28 30 - 31-32 --33 --34-35-36 -

PURPOSE: One completed oil well capable of producing.

Yates Petroleum Corporation Freeman ACF #1-M in Sec. 22, T16S, R 37E, completed 5/23/85 in the Penn formation. Top Perf. 11,038 Feet.

Pool boundary outlined in red.

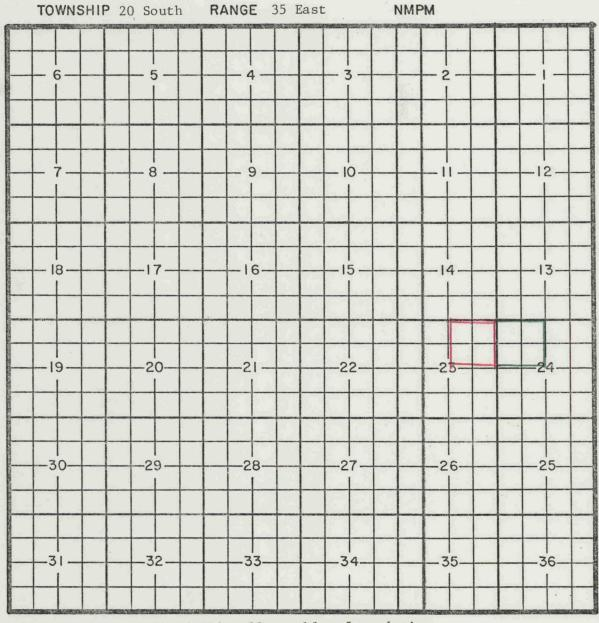
Proposed extension outlined in green. Section 22: SW/4

Section 27: NW/4

CASE NO. 8070 (0) EXTENSION OF AN EXISTING OIL POOL

COUNTY LEA

POOL WEST OSUDO-WOLFCAMP



PURPOSE: One completed oil well capable of producing.

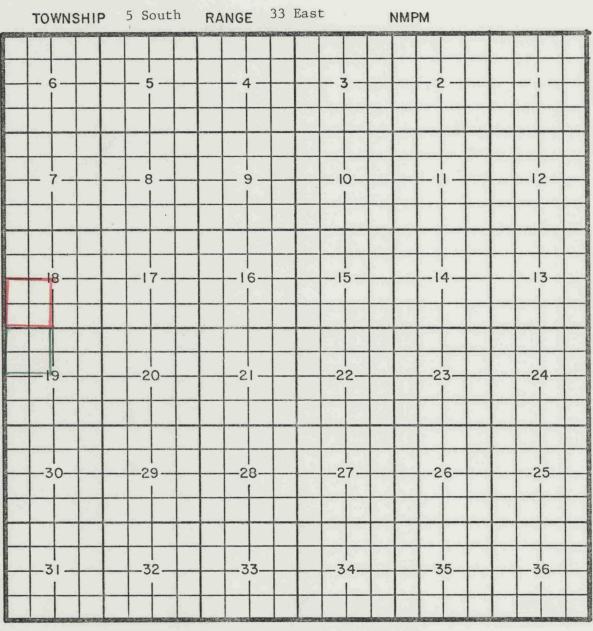
Amoco Production Company Heller Co. Trust Com "A" #1-E in Sec. 24, T20S,

R 35E. completed 5/29/85 in the Wolfcamp formation. Top Perf. 11,326 Ft.

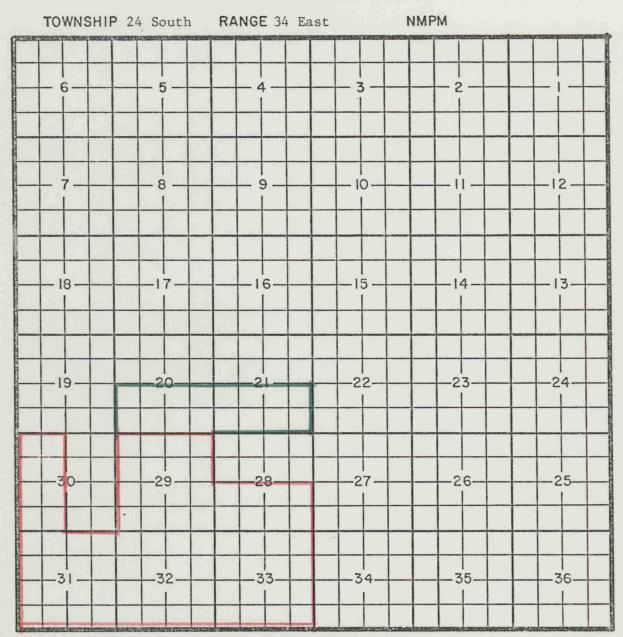
Proposed extension outlined in green. Section 24	: NW/4
	Mic Divine at Sufficient Control of the Control of

CASE NO. 8670 (p) EXTENSION OF AN EXISTING OIL POOL

COUNTY Roosevelt POOL PETERSON-FUSSELMAN



PURPOSE: One completed oil well capable of producing.
Amoco Production Company Wilbanks #1-C in Sec. 19, T5S, R33E, completed
5/10/85 in the Fusselman formation. Top Perf. 7814 Feet.
Pool boundary outlined in red.
Proposed extension outlined in green. Section: 19 NW/4

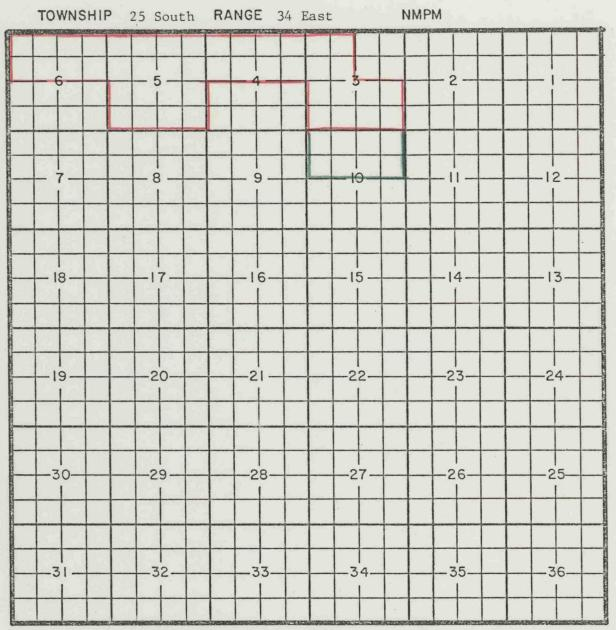


PURPOSE: Three completed gas wells capable of producing.

Southland Royalty Company Vaca Ridge "20" Fed. #1-0 in Sec. 20,T24S,R34E, completed 3/30/84 in the Morrow fromation. Top Perf. 14,386 Feet.

Southland Royalty Company Vaca Ridge "21" Fed Com #1-0 in Sec. 21,T24S,R34E, completed 5/24/84 in the Morrow formation. Top Perf. 14.457 Feet.

Pool boundary outlined in red.	A CONTRACTOR OF THE PARTY OF TH
Proposed extension outlined in green.	Section 20: S/2
	Section 21: S/2



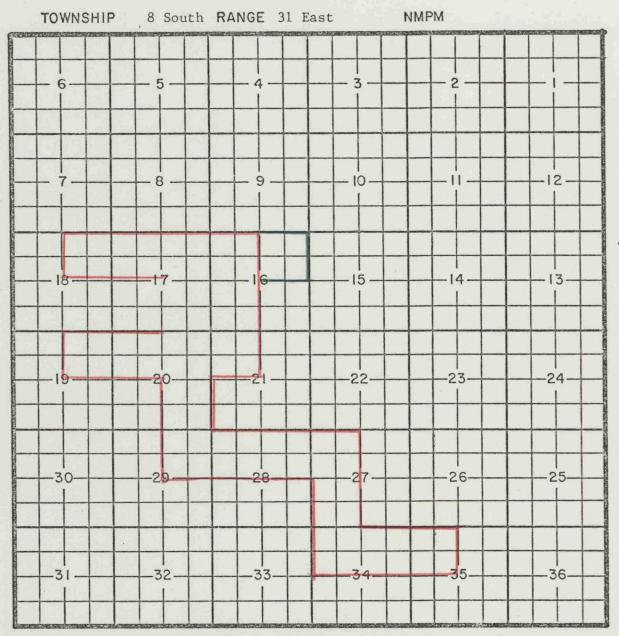
HNG Oil Company Chaparral 10 #1-B in Sec. 10, T25S, R34E, completed

4/23/85 in the Morrow formation. Top Perf 14,905 Feet.

Section 10: N/2	
· · · · · · · · · · · · · · · · · · ·	
	Section 10: N/2

COUNTY CHAVES

POOL SIETE-SAN ANDRES



PURPOSE: Two completed oil wells capable of producing.

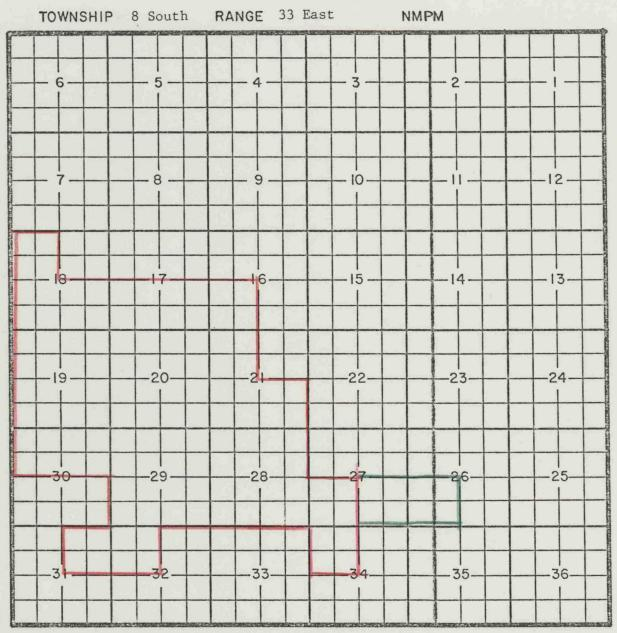
Yates Petroleum Corporation Braham ACC State #1-B in Sec. 16, T8S, R31E, completed 5/1/85 in the San Andres formation. Top Perf. 3768 Feet.

Sun Exploration & Production Company New Mexico "BA" State #3-G, in Sec.16

T8S, R31E, completed 4/25/85 in the San Andres formation. Top Perf. 3753 Ft.

				100
Pool	boundary	outlined	in	red.

Proposed extension outlined in green. Section 16: NE/4

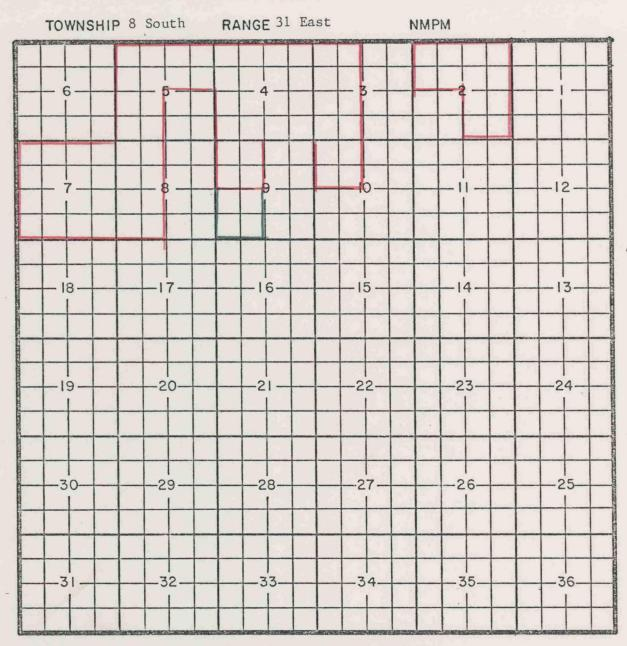


PURPOSE: One completed oil well capable of producing

Yates Petroleum Corporation Big Sky "	ABY" State	#1-M,	in Sec.	26,T8S,R331
iates retroteum corporation 228 only				
completed 5/11/85 in the Penn formation	n. Top Pe	erf. 92	84 Feet.	
Pool boundary outlined in red.				
Proposed extension outlined in green.	Section :	26: SW/	4	4 =
	Section	27: SE/	4	

COUNTY CHAVES

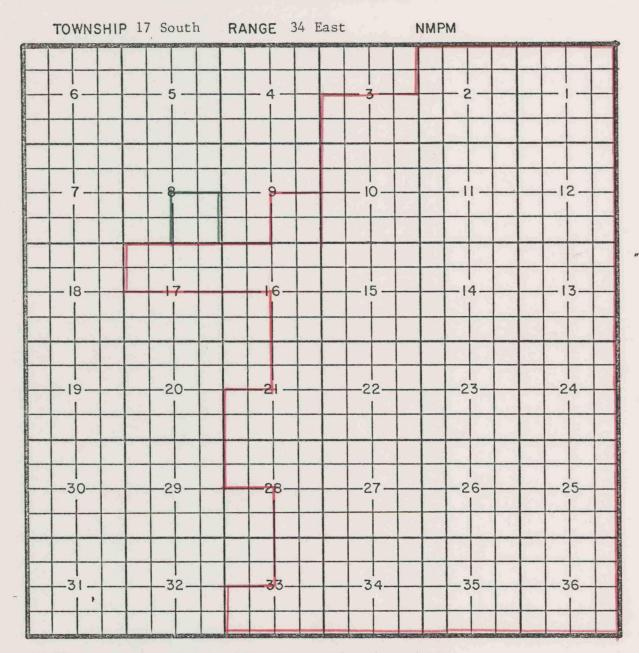
POOL TOM-TOM SAN ANDRES



PURPOSE: One completed oil well capable of producing.

Murphy Operating	Corporation	Ingram Federal	#19-M in Sec.	9, T8S, R31 E,
completed 4/23/85				

ool boundary out	lined in re	ed.			
Proposed extension	on outlined	in green.	Section 9:	SW/4	



PURPOSE: One completed oil well capable of producing.

Southern Union Exploration Company Gallagher 8 State #3-0, in Sec.8,T17S,

R34E, completed 5/28/85 in the Abo formation. Top Perf. 8846 Feet.

Pool boundary outlined in red.	
	2 2 2 2 2 2 2 2 2 2 2 2 2 2 2 2 2 2 2 2
Proposed extension outlined in green.	Section 8: SE/4