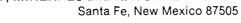
State of New Mexico ENERGY, MINERALS and NATURAL RESOURCES DEPARTMENT





BRUCE KINGGOVERNOR

ANITA LOCKWOOD CABINET SECRETARY MATTHEW BACA DEPUTY SECRETARY

December 23, 1991

TANSEY, ROSEBROUGH, GERDING & STORTHER
Attorneys at Law
P. O. Box 1020
Farmington, New Mexico 87499

RE: CASE NO. 10413

ORDER NO. R-4343-A

Dear Sir:

Enclosed herewith are two copies of the above-referenced Division order recently entered in the subject case.

Sincerely,

Florene Davidson OC Staff Specialist

FD/sl

cc: Aztec OCD Office

House Davidson

BLM Farmington Office

VILLAGRA BUILDING - 408 Galisteo

Forestry and Resources Conservation Division P.O. Box 1948 87504-1948 827-5830

Park and Recreation Division P.O. Box 1147 87504-1147 827-7465 2040 South Pacheco

Office of the Secretary 827-5950

Administrative Services 827-5925

Energy Conservation & Management 827-5900 Mining and Minerals LAND OFFICE BUILDING - 310 Old Santa Fe Trail

Oil Conservation Division P.O. Box 2088 87504-2088 827-5800

MERRION OIL & GAS CORPORATION

610 REILLY AVE. • P. O. Box 840

FARMINGTON, NEW MEXICO 87499

CIE CONSER. - N DIVISION
REP- 200

'91 DE 172 HM 8 40

December 9, 1991

Mr. Mike Stogner New Mexico Oil Conservation Division P. O. Box 2088 Santa Fe, New Mexico 87503

RE: Affidavit of Notification Snake Eyes Dakota "D" Pool Rule Changes Case No. 10413 Order No. R-4343

Dear Mr. Stogner:

As requested by the examiners at the hearing for the above pool rule changes, attached are the following:

- 1) Affidavit of notification of offset operators.
- 2) Affidavit of notification of governmental agencies.
- 3) Notice that Yates Petroleum waives objection to the rule changes.
- 4) Green copy of return receipt for Ronadero Company, Inc. (I personally received verbal notification from Mr. Ronadero that Ronadero Company, Inc., has no objections to the rule changes.)

Please let me know if you need anything else.

Sincerely,

George F. Sharpe Petroleum Engineer

CC: Field File

AFFIDAVIT

Revision of Pool Rules Snake Eyes Dakota "D" Pool Order No. R-4343 San Juan County, New Mexico

I hereby certify that the following offset owners/operators have received a copy by certified mail of our application for rule changes in the Snake Eyes Dakota "D" Pool.

> Ronadero Company, Inc. P. O. Box 2520 Casper, Wyoming 82602

Yates Petroleum Company 105 South 4th Street Artesia, New Mexico 88210

San Juan County State of New Mexico

Esther J. Greyeyes

December 9, 1991

My Commission Expires: August 7, 1994

AFFIDAVIT

Revision of Pool Rules Snake Eyes Dakota "D" Pool Order No. R-4343 San Juan County, New Mexico

I hereby certify that the following governmental agencies have received a copy of our application for rule changes in the Snake Eyes Dakota "D" Pool.

Bureau of Land Management 1235 La Plata Highway Farmington, New Mexico 87401

New Mexico Oil Conservation Division 1000 Rio Brazos Road Aztec, New Mexico 87410

San Juan County State of New Mexico

Esther J. Greyeyes December 9, 1991

My Commission Expires: August 7, 1994

New Mexico Oil Conservation Division Page Three October 21, 1991

WAIVER

YATES PETROLEUM hereby waives objection to Merrion Oil & Gas Corporation's application for rule changes in the Snake Eyes Dakota "D" Pool.

By:

Attorney-in-Fact

Date:

November 6, 1991

CC:

BLM-Farmington, NM

NMOCD-Aztec, NM

Well File

SENDER: Complete items 1 and/or 2 for additional services. Complete items 3, and 4a & b. Print your name and address on the reverse of this that we can return this card to you. Attach this form to the front of the mailpiece, or or back if space does not permit. Write "Return Receipt Requested" on the mailpiece the article number.	n the e next to	I also wish to receive the following services (for an extra fee): 1. Addressee's Address 2. Restricted Delivery Consult postmaster for fee.
3. Article Addressed to: Ronadero Company, Inc. P. O. Box 2520 Casper, Wyoming 82602 307-235-2724	P 3 4b. Serv ☐ Regis ☐ Certif	fied COD
5. Signature (Addlessee) 6. Signature (Agent) PS Form 3811, October 1990 #U.S. GPO: 1990—2734	and f	essee's Address (Only if requested fee is paid) OMESTIC RETURN RECEIPT

OIL CONSERV , N DIVISION

New Mexico Oil Conservation Division '91 NO 121 AM 8 54

October 21, 1991

WAIVER

RONADERO COMPANY, INC., hereby waives objection to Merrion Oil & Gas Corporation's application for rule changes in the Snake Eyes Dakota "D" Pool.

Date: //-/8-9/

cc:

BLM-Farmington, NM

NMOCD-Aztec, NM

Well File

New Mexico Oil Conservation Division Page Two October 21, 1991

Attached for your review are the following:

- A plat showing the Pool boundaries, the location of the three wells, and the offset owners/operators;
- 2) Affidavit of notification of offset owners/operators.

A copy of this application is being submitted to all offset owners/operators by certified mail with a request that they furnish your Santa Fe office with a Waiver of Objection.

If you have questions, please call me at 1-327-9801.

Sincerely.

George F. Sharpe

Engineer

CC: Field File

NMOCD-Aztec, NM BLM-Farmington, NM Yates Petroleum

√ Ronadero Company, Inc.
SSD/JGM/LDE/MKM/PH

MERRION OIL & GAS CORPORATION

610 REILLY AVE. • P O. Box 840
FARMINGTON, NEW MEXICO 87499

October 22, 1991

CERTIFIED MAIL P 337 986 540

Mr. Mike Stogner
New Mexico Oil Conservation Division
P. O. Box 2088
Santa Fe, New Mexico 87503

RE: Request for Revision of Pool Rules Snake Eyes - Dakota "D" Gas Pool Order No. R-4343

Dear Mr. Stogner:

We request changes in the spacing requirements for the Snake Eyes - Dakota "D" pool. Please put us on the next available hearing docket to present our recommendations.

Two wells are currently completed on non-standard locations on 320 acre proration units in Section 20, T21N, R8W (Snake Eyes #2 and Santa Fe 20-4). We have a third well in Section 20 (the Santa Fe 20-3) that is a shut-in, uneconomic Entrada producer. We would like to change the spacing to 160 acres so that we may recomplete that well in the Dakota formation. Because Section 20 is all one lease, all three wells have the same working interest owners and royalty owners. Therefore, additional producing wells will benefit everyone involved.

At the hearing, we will show that the two existing Dakota wells cannot efficiently drain all of Section 20. In addition, we will show that the Santa Fe 20-3 is in an excellent location geologically to help drain the NE quarter of the section.

To allow us to recomplete the Santa Fe 20-3, we need Rule No. 2 of Order R-4343 to be changed to allow for development on 160 acre spacing. In addition, Rule No. 4 needs to be changed to allow for each well to be located no closer than 330 feet from the outer boundary or any quarter/quarter section so that all three locations become standard locations. If there are objections to changing Rule No. 4, we ask that all three locations be approved as non-standard locations on their respective 160 acre proration units.

MERRION OIL & GAS CORPORNICONSERV N DIVISION

610 REILLY AVE. . P. O. Box 840

RECE VED

FARMINGTON, NEW MEXICO 87499 \$1 DET 19 AM 9 27

CERTIFIED MAIL P 337 986 545

December 17, 1991

Santa Fe Energy 550 West Texas, Suite 1330 Midland, Texas 79701

RE: Rule Changes

Snake Eyes Dakota "D" Pool

Gentlemen:

The New Mexico Oil Conservation Division has asked us to send a waiver to all royalty owners in the Snake Eyes Dakota "D" Pool concerning a rule change. Attached is the application for the rule changes. The case was heard on December 5, 1991.

Please return the waiver to the NMOCD, P.O. Box 2088, Santa Fe, New Mexico 87503, as soon as possible.

Sincerely

George F. Sharpe Petroleum Engineer

/eg

CC: Field File √NMOCD-Santa Fe,NM

George Sharpe

Santa Fe Energy Page Two December 17, 1991

WAIVER

	poration		s object: le change			
ву:		 	 Date		 	

CC: Well File

MERRION OIL & GAS CORPORATION

510 REILLY AVE. . P. O. BOX 840
FARMINGTON, NEW MEXICO 87499

October 22, 1991

CERTIFIED MAIL P 337 986 540

Mr. Mike Stogner
New Mexico Oil Conservation Division
P. O. Box 2088
Santa Fe. New Mexico 87503

RE: Request for Revision of Pool Rules Snake Eyes - Dakota "D" Gas Pool Order No. R-4343

Dear Mr. Stogner:

We request changes in the spacing requirements for the Snake Eyes - Dakota "D" pool. Please put us on the next available hearing docket to present our recommendations.

Two wells are currently completed on non-standard locations on 320 acre proration units in Section 20, T21N, R8W (Snake Eyes #2 and Santa Fe 20-4). We have a third well in Section 20 (the Santa Fe 20-3) that is a shut-in, uneconomic Entrada producer. We would like to change the spacing to 160 acres so that we may recomplete that well in the Dakota formation. Because Section 20 is all one lease, all three wells have the same working interest owners and royalty owners. Therefore, additional producing wells will benefit everyone involved.

At the hearing, we will show that the two existing Dakota wells cannot efficiently drain all of Section 20. In addition, we will show that the Santa Fe 20-3 is in an excellent location geologically to help drain the NE quarter of the section.

To allow us to recomplete the Santa Fe 20-3, we need Rule No. 2 of Order R-4343 to be changed to allow for development on 160 acre spacing. In addition, Rule No. 4 needs to be changed to allow for each well to be located no closer than 330 feet from the outer boundary or any quarter/quarter section so that all three locations become standard locations. If there are objections to changing Rule No. 4, we ask that all three locations be approved as non-standard locations on their respective 160 acre proration units.

New Mexico Oil Conservation Division Page Two October 21, 1991

Attached for your review are the following:

- A plat showing the Pool boundaries, the location of the three wells, and the offset owners/operators;
- 2) Affidavit of notification of offset owners/operators.

A copy of this application is being submitted to all offset owners/operators by certified mail with a request that they furnish your Santa Fe office with a Waiver of Objection.

If you have questions, please call me at 1-327-9801.

Sincerely /

George F. Sharpe

Engineer

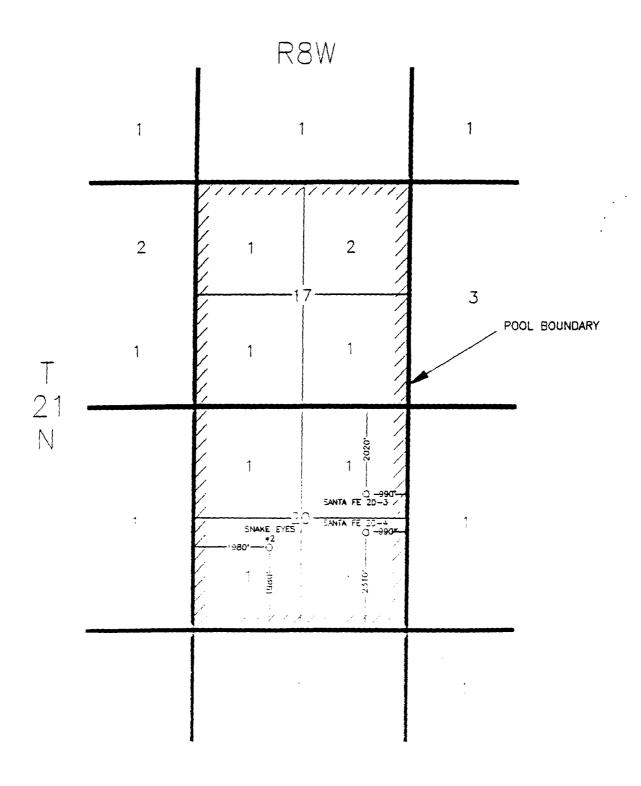
cc: Field File

NMOCD-Aztec, NM BLM-Farmington,NM Yates Petroleum

Ronadero Company, Inc. SSD/JGM/LDE/MKM/PH

MIRRION OIL & GAS CORP.

APPLICATION FOR 160 ACRE SPACING AND REVISED STANDARD LOCATION FOOTAGES SNAKE EYES DAKOTA D POOL



MERRICH DIL GEGAS, DORRE PODE EN 140 FARMINGTON, DAM. 57499 2. FOMAJERO DOMPANA (1821, SET HE RE LOG, POSWELL NAM. 38301

HOLD ATES PETPOLEUM (1000-105-1000-45TH-107-0-4PTES/ALMIM, 882f0

3. Article Addressed to: Santa Fe Energy 550 West Texas, Suite 133	4a. Article Number P 337 986 545 0 4b. Service Type
550 West Texas, Suite 133 Midland, Texas 79701	☐ Registered ☐ Insured ☐ COD
	7. Date of Delivery
5. Signature (Addressee)	8. Addressee's Address (Only if requested and fee is paid)

Thank you for using Return Receipt Service.

		PS Form 3800,	Jun	e 1985		-		U.	S.G.P.O	. 1989-	234-55	S .
۹ ₈ د All	CERTIFIED CLEATIFIED	Posimark or Dale 12/17/9 Snake Eyes Dakota "D" Pool	101AL Postage and Fees	to whom and Date Delivered Return Receipt showing to whom. Date, and Address of Delivery	Restricted Delivery Fee Return Receipt showing	Special Delivery Fee	Certified Fee	Postage	P.O. State and ZIP Code Midland, Texas	550 W. Texas, Ste	Sent to Santa Fe Energy	RECEIPT FOR CERTIFIED NO INSURANCE COVERAGE PROVIDED NOT FOR INTERNATIONAL MAIL (See Reverse)
5 4 5	o the right	91 a	(5.2.)	7,(0)			3		79701	e 1330		D MAIL

OIL CONSERT A DIVISION MERRION OIL & GAS CORPORATION RE. FD

FARMINGTON, NEW MEXICO 87499

'91 007 23 AM 8 43

October 22, 1991

Case 10413

330 motor

CERTIFIED MAIL P 337 986 540

Mr. Mike Stogner New Mexico Oil Conservation Division P. O. Box 2088 Santa Fe, New Mexico 87503

RE: Request for Revision of Pool Rules Snake Eyes - Dakota "D" Gas Pool Order No. R-4343

Dear Mr. Stogner:

We request changes in the spacing requirements for the Snake Eyes -Dakota "D" pool. Please put us on the next available hearing docket to present our recommendations.

Two wells are currently completed on non-standard locations on 320 acre proration units in Section 20, T21N, R8W (Snake Eyes #2 and Santa Fe 20-4). We have a third well in Section 20 (the Santa Fe 20-3) that is a shut-in, uneconomic Entrada producer. We would like to change the spacing to 160 acres so that we may recomplete that well in the Dakota formation. Because Section 20 is all one lease, all three wells have the same working interest owners and royalty owners. Therefore, additional producing wells will benefit everyone involved.

At the hearing, we will show that the two existing Dakota wells cannot efficiently drain all of Section 20. In addition, we will show that the Santa Fe 20-3 is in an excellent location geologically to help drain the NE quarter of the section.

To allow us to recomplete the Santa Fe 20-3, we need Rule No. 2 of Order R-4343 to be changed to allow for development on 160 acre spacing. In addition, Rule No. 4 needs to be changed to allow for each well to be located no closer than 330 feet from the outer boundary or any quarter/quarter section so that all three locations become standard locations. If there are objections to changing Rule No. 4, we ask that all three locations be approved as non-standard locations on their respective 160 acre proration units.

New Mexico Oil Conservation Division Page Two October 21, 1991

Attached for your review are the following:

- A plat showing the Pool boundaries, the location of the three wells, and the offset owners/operators;
- 2) Affidavit of notification of offset owners/operators.

A copy of this application is being submitted to all offset owners/operators by certified mail with a request that they furnish your Santa Fe office with a Waiver of Objection.

If you have questions, please call me at 1-327-9801.

Sincerely,/

George F. Sharpe

Engineer

CC: Field File

NMOCD-Aztec, NM BLM-Farmington,NM Yates Petroleum

Ronadero Company, Inc. SSD/JGM/LDE/MKM/PH

New Mexico Oil Conservation Division Page Three October 21, 1991

Well File

WAIVER

	DERO COMPANY, INC., here oration's application for Pool.			
ву:		 Date:	 	 · · · · · · · · · · · · · · · · · · ·
cc:	BLM-Farmington,NM NMOCD-Aztec,NM			

New Mexico Oil Conservation Division Page Three October 21, 1991

WAIVER

	S PETROLEUM hereby bration's application Pool.			
ву: _		 Date: _	 	
cc:	BLM-Farmington,NM NMOCD-Aztec,NM Well File			

Revision of Pool Rules Snake Eyes Dakota "D" Pool Order No. R-4343 San Juan County, New Mexico

I hereby certify that the following offset owners/operators have been notified by certified mail of our application for rule changes in the Snake Eyes Dakota "D" Pool.

Ronadero Company, Inc. 527 Petroleum Building Roswell, New Mexico 88201

Yates Petroleum Company 105 South 4th Street Artesia, New Mexico 88210

San Juan County State of New Mexico

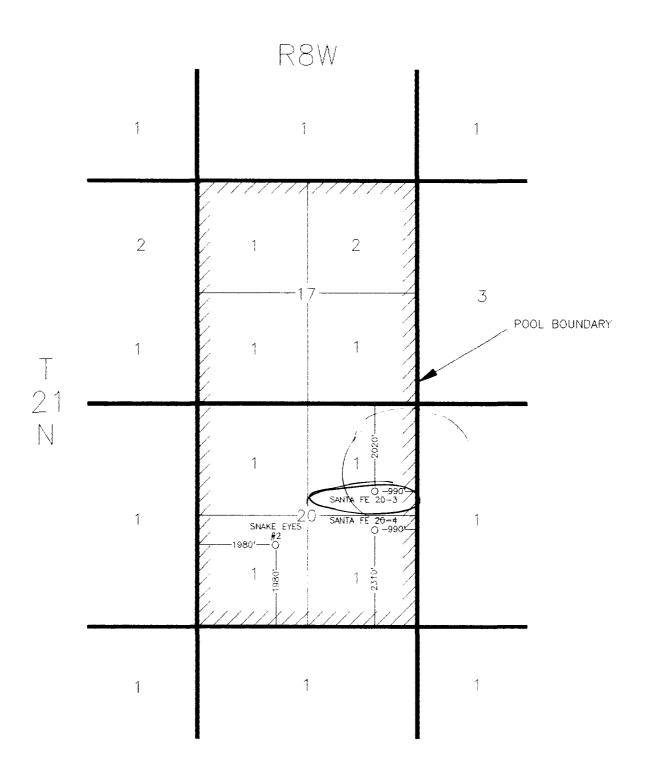
Esther J. Greyeyes

October 22, 1991

My Commission expires: August 7, 1994

MERRION OIL & GAS CORP.

APPLICATION FOR 160 ACRE SPACING AND REVISED STANDARD LOCATION FOOTAGES SNAKE EYES DAKOTA D POOL



- 1.) MERRION OIL & GAS, CORP., P.O. BOX 840, FARMINGTON, N.M. 87499
- 2.) RONADERO COMPANY, INC., 527 PETROLEUM BLDG, ROSWELL N.M. 88201
- 3.) YATES PETROLEUM, CO., 105 S. 45TH ST., ARTESIA, N.M. 88210

RECEIPT FOR CERTIFIED MAIL

NO INSURANCE COVERAGE PROVIDED NOT FOR INTERNATIONAL MAIL (See Reverse)

io i	(See Neverse)	
234-55	Sent to Yates Petroleum Com	pany
. 1989	Street and No. 105 South 4th Stree	t
U.S.G.P.O. 1989-234-555	PO. State and ZIP Code Artesia, NM 88210	
n.	Postage	\$,52
	Certified Fee	1,00
	Special Delivery Fee	
	Restricted Delivery Fee	
١,0	Return Receipt showing to whom and Date Delivered	
198	Return Receipt showing to whom, Date, and Address of Delivery	1,00
Jen.	TOTAL Postage and Fees	s 2.52
PS Form 3800, June 1985	Postmark or Date 10/22/91 Request for Revisio Rules - Order # R43 S.E. Dakota "D" Poo	n of Pool
PS		
	Fold at line over top of envelope of the return address	to the right
	CERTIFIE	D
	P 337 986 5	42
	MAIL	

	•
	_
221	ס
•	•
,,,,	side
115	
=	•
T.	*
= 1	97
-31	_
_	20
_	=
7	-
ADDRESS	reverse
- 1	=
-	_
	•
-	~
_	_
Z	ŧ
-,	
	5
a al	=
¥	v
•	
	╼
_	=
=	w
پ	-
0	•
TO A	-
_	•
_	ompleted
<u> </u>	_
_	=
	o

• Complete items 1 and/or 2 for additional services. • Complete items 3, and 4a & b. • Print your name and address on the reverse of this fithat we can return this card to you. • Attach this form to the front of the mailpiece, or on back if space does not permit. • Write "Return Receipt Requested" on the mailpiece the article number. 3. Article Addressed to: Yates Petroleum Company 105 South 4th Street Artesia, NM 88210	form so feethe next to C.	337 986 542 ce Type
·	Certified Express 7. Date of	ed COD s Mail Return Receipt for Merchandise
5. Signature (Addressee)		ssee's Address (Only if requested e is paid)
6. Signature (Agent)		

DOMESTIC RETURN RECEIPT

Thank you for using Return Receipt Service.

RECEIPT FOR CERTIFIED MAIL
NO INSURANCE COVERAGE PROVIDED
NOT FOR INTERNATIONAL MAIL

	(See Reverse)		
ୃ U.S.G.P.O. 1989-234-555	Sent to Ronadero Company,	Inc.	
. 1989	Street and No. 527 Petroleum Bldg		
S.G.P.O	P.O. State and ZIP Code Roswell, NM 88201		
ି	Postage	s .52	
	Certified Fee	1.00	
	Special Delivery Fee		
	Restricted Delivery Fee		
10	Return Receipt showing to whom and Date Delivered		
e 198	Return Receipt showing to whom, Date, and Address of Delivery	1.00	
Jun,	TOTAL Postage and Fees	s 2.52	
m 3800	Postmark or Date 10/22/91 Request for Revisi		Ĺ
PS Form 3800, June 1985	Rules - Order #R43	1	
	Find at fine over top of envelope of the return address.	for the hant	
	CERTIFIE	D	

P 337 986 541

MAIL

Sign	SENDER: • Complete items 1 and/o o dditices • Complete items 3, and 4a a b • Print your name and address on the reverse of this that we can return this card to you: • Attach this form to the front of the mailpiece, or o back if space does not permit. • Write "Return Receipt Requested" on the mailpiece.	in the 2. Restricted Delivery
s your <u>RETURN ADDRESS</u> npleted on the reverse sid	3. Article Addressed to: Ronadero Company, Inc. 527 Petroleum Building Roswell, New Mexico 88201	Consult postmaster for fee.
ls com	5. Signature (Addressee)	Addressee's Address (Only if requested and fee is paid)
	6. Signature (Agent)	

SNAKE EYES-DAKOTA "D" GAS POOL San Juan County, New Mexico

Order No. R-4343, Adopting Operating Rules for the Snake Eyes-Dakota "D" Gas Pool, San Juan County, New Mexico, July 19, 1972.

Application of Tenneco Oil Company for Pool Contraction Redefinition of a Pool and Special Pool Rules, San Juan County, New Mexico.

CASE NO. 4743 Order No. R-4343

ORDER OF THE COMMISSION

BY THE COMMISSION: This cause came on for hearing at 9 a.m. on June 28, 1972, at Santa Fe, New Mexico, before Examiner Elvis A. Utz.

NOW, on this 19th day of July, 1972, the Commission, a quorum being present, having considered the testimony, the record, and the recommendations of the Examiner, and being fully advised in the premises,

FINDS

- (1) That due public notice having been given as required by law, the Commission has jurisdiction of this cause and the subject matter thereof.
- (2) That the applicant, Tenneco Oil Company, seeks the creation of a new gas pool for Dakota "D" zone production in San Juan County, New Mexico, and the promulgation of special rules and regulations governing said pool, including a provision for 320-acre spacing and proration units.
- (3) That the Tenneco Oil Company Snake Eyes Well No. 1, located in Unit C of Section 20, Township 21 North, Range 8 West, NMPM, San Juan County, New Mexico, having its top perforations at 4606 feet, has discovered a separate common source of supply which should be designated the Snake Eyes-Dakota "D" Gas Pool; that the vertical limits of said pool should be the Dakota "D" formation and that the horizontal limits of said pool should be Sections 17 and 20.
- (4) That in order to prevent the economic loss caused by the drilling of unnecessary wells, to avoid the augmentation of risk arising from the drilling of an excessive number of wells, to prevent reduced recovery which might result from the drilling of too few wells, and to otherwise prevent waste and protect correlative rights, special rules and regulations providing for 320-acre spacing unit should be promulgated for the Snake Eyes-Dakota "D" Gas Pool.
- (5) That the special rules and regulations should provide for limited well locations in order to assure orderly development of the pool and protect correlative rights.
- (6) That the horizontal limits of the Basin-Dakota Pool should be contracted by deleting therefrom all of Sections 17 and 20, Township 21 North, Range 8 West, NMPM, San Juan County, New Mexico.

IT IS THEREFORE ORDERED:

(1) That the horizontal limits of the Basin-Dakota Pool are hereby contracted by the deletion therefrom of the following described area:

SAN JUAN COUNTY, NEW MEXICO TOWNSHIP 21 NORTH, RANGE 8 WEST, NMPM Section 17: All Section 20: All

(2) That a new pool in San Juan County, New Mexico, classified as a gas pool for Dakota "D" zone production, is hereby created and designated the Snake Eyes-Dakota "D" Gas Pool, with vertical limits comprising the Dakota "D" zone and horizontal limits comprising the following-described area:

SAN JUAN COUNTY, NEW MEXICO TOWNSHIP 21 NORTH, RANGE 8 WEST, NMPM Section 17: All Section 20: All

(3) That Special Rules and Regulations for the Snake Eyes-Dakota "D" Gas Pool, San Juan County, New Mexico, are hereby promulgated as follows:

SPECIAL RULES AND REGULATIONS FOR THE SNAKE EYES-DAKOTA "D" GAS POOL

- RULE 1. Each well completed or recompleted in the Snake Eyes-Dakota "D" Gas Pool or in the Dakota formation within one mile thereof, and not nearer to or within the limits of another designated Dakota gas pool, shall be spaced, drilled, operated, and produced in accordance with the Special Rules and Regulations hereinafter set forth.
- RULE 2. Each well shall be located on a standard unit consisting of approximately 320 acres which shall comprise any two contiguous quarter sections of a single governmental section, being a legal subdivision (half section) of the United States Public Land Surveys. For purposes of these rules, a unit consisting of between 316 and 324 contiguous surface acres shall be considered a standard unit.
- RULE 3. The Secretary-Director of the Commission may grant an exception to the requirements of Rule 2 without notice and hearing when an application has been filed for a non-standard unit and the unorthodox size or shape of the unit is necessitated by a variation in the legal subdivision of the United States Public Land Surveys, or the following facts exist and the following provisions are complied with:
- (a) The non-standard unit consists of quarter-quarter sections or lots that are contiguous by a common bordering side.
- (b) The non-standard unit lies wholly within a governmental section and contains less acreage than a standard unit.
- (c) The applicant presents written consent in the form of waivers from all offset operators and from all operators owning interests in the section in which the non-standard unit is situated and which acreage is not included in said non-standard unit.

(SNAKE EYES-DAKOTA "D" GAS POOL - Cont'd.)

- (d) In lieu of Paragraph (c) of this rule, the applicant may furnish proof of the fact that all of the aforesaid operators were notified by registered or certified mail of his intent to form such non-standard unit. The Secretary-Director may approve the application if no such operator has entered an objection to the formation of such non-standard unit within 30 days after the Secretary-Director has received the application.
- RULE 4. Each well shall be located no closer than 990 feet to the outer boundary of the dedicated tract nor closer than 330 feet to any quarter-quarter section or subdivision inner boundary.
- RULE 5. The Secretary-Director may grant an exception to the requirements of Rule 4 without notice and hearing when an application has been filed for an unorthodox location necessitated by topographical conditions or the recompletion of a well previously drilled to another horizon. All operators offsetting the proposed location shall be notified of the application by registered or certified mail, and the application shall state that such notice has been furnished. The Secretary-Director may approve the application upon receipt of written waivers from all operators offsetting the proposed location or if no objection to the unorthodox location has been entered within 20 days after the Secretary-Director has received the application.

IT IS FURTHER ORDERED:

- (1) That the locations of all wells presently drilling to or completed in the Snake Eyes-Dakota "D" Gas Pool or in the Dakota "D" zone within one mile thereof are hereby approved; that the operator of any well having an unorthodox location shall notify the Aztec District Office of the Commission in writing of the name and location of the well on or before August 1, 1972.
- (2) That, pursuant to Paragraph A. of Section 65-3-14.5, NMSA 1953, contained in Chapter 271, Laws of 1969, existing wells in the Snake Eyes-Dakota "D" Gas Pool shall have dedicated thereto 320 acres in accordance with the foregoing pool rules; or, pursuant to Paragraph C. of said Section 65-3-14.5, existing wells may have non-standard spacing or proration units established by the Commission and dedicated thereto.

Failure to file new Forms C-102 with the Commission dedicating 320 acres to a well or to obtain a non-standard unit approved by the Commission within 60 days from the date of this order shall subject the well to cancellation of allowable.

(3) That jurisdiction of this cause is retained for the entry of such further orders as the Commission may deem necessary.

DONE at Santa Fe, New Mexico, on the day and year hereinabove designated.

MANY GATES-ABO POOL Chaves County, New Mexico

Order No. R-4375, Adopting Temporary Operating Rules for the Many Gates-Abo Pool, Chaves County, New Mexico, August 30, 1972.

Order No. R-4375-A, August 24, 1973, makes permanent the rules adopted in Order No. R-4375.

Application of Humble Oil & Refining Company for Special Pool Rules, Chaves County, New Mexico.

CASE NO. 4789 Order No. R-4375

ORDER OF THE COMMISSION

BY THE COMMISSION: This cause came on for hearing at 9 a.m. on August 9, 1972, at Santa Fe, New Mexico, before Examiner Elvis A. Utz.

NOW, on this 28th day of August, 1972, the Commission, a quorum being present, having considered the testimony, the record, and the recommendations of the Examiner, and being fully advised in the premises,

FINDS:

- (1) That due public notice having been given as required by law, the Commission has jurisdiction of this cause and the subject matter thereof.
- (2) That the applicant, Humble Oil & Refining Company, seeks the promulgation of special rules and regulations for the Many Gates-Abo Pool, Chaves County, New Mexico, including a provision for 80-acre spacing and proration units, and wells to be located in the approximate center of the NE/4 or SW/4 of each quarter section.
- (3) That in order to prevent the economic loss caused by the drilling of unnecessary wells, to avoid the augmentation of risk arising from the drilling of an excessive number of wells, to prevent reduced recovery which might result from the drilling of too few wells, and to otherwise prevent waste and protect correlative rights, temporary special rules and regulations providing for 80-acre spacing units should be promulgated for the Many Gates-Abo Pool.
- (4) That the temporary special rules and regulations should provide for limited well locations in order to assure orderly development of the pool and protect correlative rights.
- (5) That the temporary special rules and regulations should be established for a one-year period in order to allow the operators in the subject pool to gather reservoir information to establish the area that can be efficiently and economically drained and developed by one well.
- (6) That this case should be reopened at an examiner hearing in August, 1973, at which time the operators in the subject pool should be prepared to appear and show cause why the Many Gates-Abo Pool should not be developed on 40-acre spacing units.

POOL Snake Fyes -	Dakota "D"
RANGE 8 West	NMPM
4 - 3-	2
9 10	11 - 12 -
16 - 15 -	14
21 22	23 24 24
28 27	26
33 34-	35 36
7 \$ 20 (R. 4343, 7-19-	12)
	•
	9 10