

GENERAL CORRESPONDENCE

YEAR(S): 1996 - 1988





OIL CONSERVATION DIVISION 2040 South Pacheco Street Santa Fe, New Mexico 87505 (505) 827-7131

December 12, 1996

CERTIFIED MAIL RETURN RECEIPT NO. P-288-258-698

Ms. Leigh E. Gooding Williams Field Services P.O. Box 58900, M.S. 2G1 Salt Lake City, Utah 84158-0900

RE: Minor Modification One Time Soil Remediation Williams Gas Processing-Blanco GW-045, Kutz Plant San Juan County, NM

Dear Ms. Gooding:

The New Mexico Oil Conservation Division (OCD) has received the WFS letter dated November 26, 1996 for the Kutz Gas Plant located in SW/4 of Section 12, NW/4 of Section 13, Township 28 North, Range 11 West, NMPM, San Juan County, New Mexico. The WFS request is considered a minor modification to the above referenced discharge plan and public notice will not be issued. The minor modification will consist of the following as proposed by Williams Gas Processing-Blanco with the Revision dated November 26, 1996, and discussed with the OCD on December 10, 1996:

- 1. A one time approval to remediate 200 cubic yards of RCRA Subtitle C exempt contaminated soil as certified by WFS in the letter dated November 26, 1996.
- 2. Upon completion of the soil remedial activities WFS will submit a "Closure Report" to the OCD Santa Fe office for approval, with a copy sent to the Aztec OCD District Office. The "Closure Report" will include the following information:
 - A. A composite soil sample analysis using the appropriate EPA SW-846 method(s) for the following:
 - (1.) Benzene mg/Kg (Not to exceed 10 mg/Kg)
 - (2.) Total BTEX mg/Kg (Not to exceed 50 mg/Kg)
 - (3.) TPH mg/Kg (Not to exceed 100 mg/Kg)

Ms. Leigh E. Gooding WFS-Soil Rem. Kutz Plant GW-045 December 12, 1996 Page No. 2

- B. The treatment zone soil at a depth of 3 feet below the remediated soil for WQCC constituents of concern as outlined in WQCC 3103 using the appropriate EPA SW-846 methods.
- C. The background soil condition at 3 feet below ground, outside and up gradient from the remediation area for the same constituents and method(s) as the treatment zone soil.
- D. WFS must show based on 2 (B.) and 2 (C.), and other appropriate technical reasoning that groundwater will not be impacted by the use of the cell.

Based on the information submitted in the November 26, 1996 letter from WFS and the requirements of this letter, the requested minor modification is hereby approved.

The Application for modification was submitted pursuant to Water Quality Control Commission (WQCC) Regulation 3107.C and is approved pursuant to WQCC Regulation 3109.

Please note that "When a plan has been approved, discharges must be consistent with the terms and conditions of the plan". Pursuant to Section 3107.C WFS is required to notify the Director of any facility expansion, production increase or process modification that would result in a significant modification in the discharge of potential ground water contaminants.

Note, that OCD approval does not relieve WFS of liability should WFS operation's result in contamination of surface waters, ground waters or the environment. OCD approval also does not relieve WFS from responsibility to comply/report with other federal, state, and local rules and regulations that may apply.

Sincerely,

Conn

Roger C. Anderson Bureau Chief Environmental Bureau - OCD

RCA/pws

xc: Mr. Denny Foust - Aztec OCD Mr. Don Ellsworth - USBLM

P 268 258 298	US Postal Service ຊີເອລູຣູຄູ່ກູງ ໃດທີ່ Certifified Maail No Insurance Coverage Provided: ກາດ ການເຂດ for International Mail (<i>See reverse</i>)	NPS- Geeding	A Number	an Office, State, & ZIP Code W-UYS	Stage &	Certified Fee	Special Delivery Fea	Restricted Delivery Fea	Return Receipt Shorving to Whom & Date Delivered	Ratum Receipt Strovaring to Whom, Date, a Addressea's Address	roTAL Postage & Fees 왕	Postmark or Date			
u.	US Pos Reco	N.	Street Street	Pref of	Postage	Certifie	Specia	1		سي خال	,000 ToT	_	mo4 2	d	



MEMORANDUM OF MEETING OR CONVERSATION

12-10-96 Time Date Telephone Personal Originating Party Other Parties Pat Sanchez -000 -WPSLeish Gerdinar (Returned my Call Subject Soil 6W-145 Rem. Kntz Plant Miner Med. Discussion Asked Leish : F this time Mas onl a remedia fim 50. it the wanted Mart IV t6 they ntinuous Permit USP ShI Said ì f n time. 61 Conclusions or Agreements the and time Raspi m and the Nov. Subnitted m 996 him torma N am can "mymer Remodia Hum as Sai 4 Distribution File Signed his le

P.O. Box 58900 Salt Lake City, Utah 84158-0900

November 26, 1996

Mr. Patricio Sanchez New Mexico Oil Conservation Division 2040 South Pacheco Santa Fe, New Mexico 87505 BEOEN/ED

ONE OF THE WILLIAMS COMPANIES. INC

DEC 03 1996

Environmonta: Bureau Ci! Conservation Division

RE: Discharge Plan Revision Kutz Plant GW-45

SA GE

Dear Mr. Sanchez:

Enclosed, please find the Discharge Plan Revision for Williams Gas Processing-Blanco's Kutz Plant located in Bloomfield, New Mexico.

WILLIAMS FA

·河 8 52

Sivern

If you have any questions or need additional information, please do not hesitate to contact me at (801) 584-6543.

Sincerely,

Leigh E. Gooding / Sr. Environmental Specialist

cc: Mr. Denny Foust

WILLIAMS GAS PROCESSING-BLANCO KUTZ GAS PROCESSING PLANT DISCHARGE PLAN REVISION November 1996

I. BACKGROUND INFORMATION

On April 14, 1993, Sunterra Gas Processing Company submitted an application for the renewal of the plant's discharge plan (GW-45) to the New Mexico Oil Conservation Division (OCD). The Kutz Plant is located at 190 County Road 4980 in Bloomfield, San Juan County, New Mexico. The plan addresses how spills, leaks, and other accidental discharges to the surface will be managed. The plan (GW-45) was subsequently approved by OCD. Williams Field Services Company purchased the facility in June 1995 and agreed to abide by the provisions of the Discharge Plan. The operating company which actually owns and operates the facility is Williams Gas Processing-Blanco (WGP-Blanco). According to the terms of the Discharge Plan, WGP-Blanco is required to notify the Director of the OCD of any facility expansion, production increase, or process modification that would result in any change in the discharge of water quality or volume. This revision addresses the addition of a landfarm for contaminated soils at the Kutz Plant.

II PROPOSED MODIFICATIONS

WGP-Blanco has utilized a soil shredder at the Kutz Plant to segregate sand and silt from approximately 600 tons of gravel. The gravel pile accumulated over the last few years as a result of spills and releases of amine and condensate, and deminimus quantities of glycol and lube oil. Facility personnel routinely removed the impacted gravel and stockpiled the material in the boneyard area. The shredding process resulted in the separation of approximately 200 cubic yards of soil and 200 cubic yards of gravel.

The plant intends to reuse the gravel around the newly installed flare. The soil has been placed in "wind rows" to effectively landfarm the material and facilitate contaminant degradation. WGP-Blanco has collected baseline soil samples from the landfarm and will measure the effectiveness of the landfarm by periodic monitoring. An earthen berm has been placed around the land-farmed material to ensure offsite migration does not occur. WGP-Blanco maintains that the material is oil and gas exempt waste as the term is defined in Section 3001(b)(2)(A) of the Resource Conservation and Recovery Act (RCRA).

III SUMMARY

No new liquid wastes will be generated by the proposed modification at this facility. All liquid wastes will be handled in accordance with the OCD-approved Discharge Plan (GW-45) and this revision.

IV AFFIRMATION

I hereby certify that I am familiar with the information contained in and submitted with this revision and that such information is true, accurate, and complete to the best of my knowledge and belief.

Leigh E. Gooding

11/26/96

Senior Environmental Specialist

Pat Sanchez

From:Denny FoustSent:Friday, November 22, 1996 3:48 PMTo:Pat SanchezSubject:WFS KUTZ PLANT LANDFARMING CONTAMINATED SOILImportance:High

NOVEMBER 22, 1996

MET WITH DAVE SANDERS PLANT MANAGER TO VIEW THE CONTAMINATED MATERIALS. THE MATERIALS ARE THE RESULT OF ABOUT SIX YEARS WORTH OF MINOR SPILLS, MAINTENANCE AND CONSTRUCTION WITHIN THE PLANT. THE MATERIAL WAS STOCKPILED SOUTH OF THE PLANT AND WEST OF THE EVAPORATION POND. THE MATERIAL HAS RECENTLY BEEN SCREENED WITH THE GRAVEL TO BE RE-USED AS ROAD BASE ON THE PERMITTED FACILITY. ABOUT 200 YARDS OF MINIMALLY CONTAMINATED SOILS REMAIN TO BE REMEDIATED. WFS IS ALSO CONTINUING A LONG STANDING PRACTICE OF THIN SPREADING WASHED IRON SPONGE IN THIS AREA. THE IRON SPONGE IS QUICKLY SPREAD AND COVERED WITH DIRT TO PREVENT COMBUSTION.

DENNY FOUST



MEMORANDUM OF MEETING OR CONVERSATION

Date 11-25-96 Time 10:00 AM Telephone Personal Originating Party Other Parties Pat Sanchez - OCD Mr. Mark Harven from last week (Returned My Call Subject Dated Sai Rem. Letter anina - 11 Gen bч W-645 KNT AT Discussion Mr. turvey plant EXPLAINE Kut mil 2/1 165 voncl 'nρ Drodusa the, hmitted 95 nel 51 Mr. a ban 461264 Knov D an g Mail nim also Nor conils firm 466 04 Schump OU Farm Lowidelings Land N à C n,91 Velommend he NSI de lines 011 fication: his -Medi hmit Conclusions or Agreements Material review the net above Harve ~11~ Men Submi a 1.61 ind discharg Distribution File, Denny Foust Signed

Roger Anderson pat Sanchez

OIL COM. DIV.

DIST, 3

· · · · · · · · · · · ·

.

WILLIAMS FIELD SERVICES THE MELIANS COMPANIES REC: JED

TSG NO 12 GP 8 52

ž

Å

DEVEN

NOV 1 3 1996

November 1, 1996

P.O. Box 58900

Salt Lake City, UT 84158-0900 (801) 584-7033 FAX: (801) 584-6483

ONE OF THE WILLIAMS COMPANIES &

Environmental Bureau **Oil Conservation Division**

Mr. Don Ellsworth US Bureau of Land Management 1235 La Plata Highway Farmington, NM 87401

RE: REMEDIATION OF SOILS AT THE KUTZ PLANT

Dear Mr. Ellsworth:

Pursuant to our telephone conversation on the subject, Williams Field Services (WFS) hereby requests authorization to remediate soils removed from the WFS Kutz Plant near Bloomfield, NM.

The soil is derived from the segregation of gravel rock and gravel "fines". Approximately 600 tons of gravel was recently screened to physically separate rock from the sand and silt associated with it. The result was the separation of approximately 200 cubic yards of soil and approximately 200 cubic yards of gravel.

WFS intends to reuse the gravel within the plant as needed and place the "soil" in wind rows to effectively landfarm the material and facilitate contaminant degradation. The contamination consists of low concentrations of condensate and amine, and diminimus amounts of glycol and lube oil.

WFS maintains the material is oil and gas "exempt" waste as the term is defined in section 3001 (b)(2)(A) of the Resource Conservation and Recovery Act (RCRA). For your reference, I have included a copy of the USEPA's clarification on the subject as found in the Federal Register.

WFS plans to document baseline concentrations of contaminants and measure land farm effectiveness by periodic monitoring (as necessary) to determine when the soil is below threshold levels and effectively "clean".

November 1, 1996 / D. Ellsworth, USBLM page 2

The material placed in the land farm shall be surrounded by a clean earthen berm to ensure offsite migration does not occur.

If you have any questions or need further explanation on this topic please call me at 801-584-6361.

Sincerely,

Mark Harvey Environmental Services

enc

pc: Leigh Gooding - WFS / SLC
 Dave Sanders - WFS / Kutz
 Denny Foust - NMOCD / Aztec



NEW MEXICO ENERGY, MINERALS & NATURAL RESOURCES DEPARTMENT

August 19, 1996

CERTIFIED MAIL RETURN RECEIPT NO. P-594-835-302

Ms. Leigh E. Gooding Williams Field Services P.O. Box 58900, M.S. 2G1 Salt Lake City, Utah 84158-0900

RE: Minor Modification Williams Gas Processing-Blanco GW-045, Kutz Plant San Juan County, NM

Ρ	594	835	302
---	-----	-----	-----

	JS Postal Service	-	
[Receipt for Ceri	lified Mail	
f	No Insurance Coverage	Provided.	
ļ	Do not use for Internation	nal Mail <i>(See reverse)</i>	
	Sent toms. Leigh	Guilling	
	Street & Number (Mod Filention)	
	Past Office, State, & ZIP Cod	y,ht 1	
	Postage	\$	
	Certified Fee		
	Special Delivery Fee		
	Restricted Delivery Fee		
199	Return Receipt Showing to Whom & Date Delivered		
PS Form 3800, April 1995	Return Receipt Showing to Whom, Date, & Addressee's Address		
800	TOTAL Postage & Fees	\$	
เล	Postmark or Date		
E			
Ш. СО			
č			

Dear Ms. Gooding:

The New Mexico Oil Conservation Division (OCD) has received the WFS letter dated July 1, 1996 and Revision dated August 1, 1996 for the Kutz Gas Plant located in SW/4 of Section 12, NW/4 of Section 13, Township 28 North, Range 11 West, NMPM, San Juan County, New Mexico. The WFS request is considered a minor modification to the above referenced discharge plan and public notice will not be issued. The minor modification will consist of the following as outlined by Williams Gas Processing-Blanco with the Revision dated August 1, 1996:

- 1. The addition of a three phase separator to recover vapors prior to discharge of waste effluent to the API separator.
- 2. The replacement of the water bath flare with a self-supporting standard flare stack.

Based on the information outlined above, the requested minor modification is hereby approved.

The Application for modification was submitted pursuant to Water Quality Control Commission (WQCC) Regulation 3107.C and is approved pursuant to WQCC Regulation 3109.

Please note that "When a plan has been approved, discharges must be consistent with the terms and conditions of the plan". Pursuant to Section 3107.C WFS is required to notify the Director of any facility expansion, production increase or process modification that would result in a significant modification in the discharge of potential ground water contaminants.

Ms. Leigh E. Gooding WFS Kutz Plant GW-045 August 19, 1996 Page No. 2

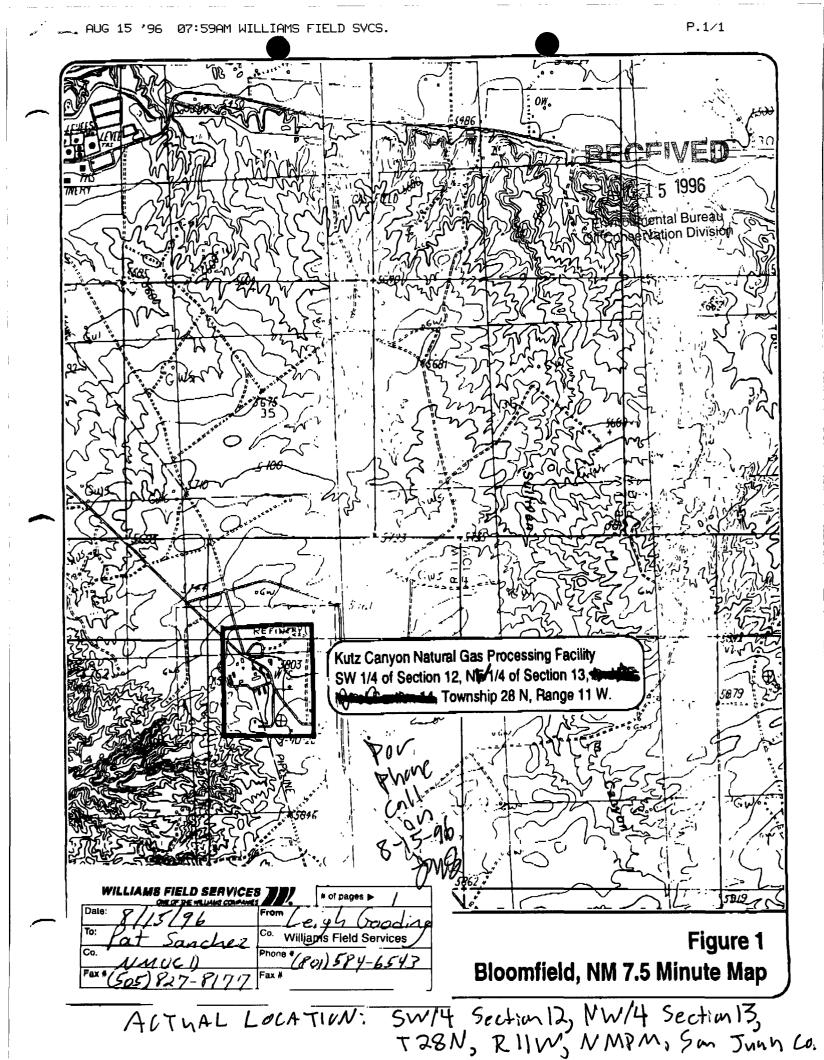
Note, that OCD approval does not relieve WFS of liability should WFS operation's result in contamination of surface waters, ground waters or the environment.

Sincerely,

Roger C. Anderson Environmental Bureau Chief

RCA/pws

XC: Mr. Denny Foust - Environmental Geologist



DIRECTION OF KUTZ 2 OPEN SANITARY W NON CONTAC GENERATOR, CONTACT W FLARES SUNTERRA GAS PROCESSING COMPANY **EXHIBIT 3** NISERVAL MISSION BEFORE SANTA F PROPOSED PROCESS CHANGES DWG. NO. WASTE FLOW DIAGRAM Individed poundments langer NU 10/198 NW1/4 of there z is -93 KUTZ PLANT 12/4/87 portion of 12/9/87 LOCATION: A Sec. 13 & a p REV. DATE 11/12/87 Alcazar APPROX. SCALE: 1"=50' DATE: August 25, 1987 Called Ms. Leigh Gooding on 8-14-96 - to Clarify Location. Rose UED 2 2 1007 PREPARED BY: BΥ: MODIFIED



P.O. Box 58900 Salt Lake City, UT 84158-0900 (801) 584-7033 FAX: (801) 584-6483

July 1 1996

Mr. Roger Anderson New Mexico Oil Conservation Division 2040 South Pacheco Santa Fe, New Mexico 87504

Re: Discharge Plan Revision for Kutz Gas Processing Plant Located in San Juan County, New Mexico (GW-45).

Dear Mr. Anderson:

Attached, please find two copies of the Discharge Plan Revision for Williams Gas Processing-Blanco's Kutz Plant located in Bloomfield, New Mexico. This revision addresses the modification of the flare and wastewater system at the plant.

If you have any questions or require additional information, please do not hesitate to contact me at (801) 584-6543.

Sincerely,

Leigh E. Gooding / Sr. Environmental Specialist

attachment

3

cc: Mr. Denny Foust, NMOCD District III Office (letter and attachment)

PECEIVED

· 5

AUG 05 1996

Environmental Bureau Oil Conservation Division



AUG 05 1996

Environmental Bureau Oil Conservation Division

WILLIAMS GAS PROCESSING-BLANCO KUTZ GAS PROCESSING PLANT DISCHARGE PLAN REVISION August 1996

I. BACKGROUND INFORMATION

On April 14, 1993, Sunterra Gas Processing Company submitted an application for the renewal of the plant's discharge plan (GW-45) to the New Mexico Oil Conservation Division (OCD). The Kutz Plant is located at 190 County Road 4980 in Bloomfield, San Juan County, New Mexico. The plan addresses how spills, leaks, and other accidental discharges to the surface will be managed. The plan (GW-45) was subsequently approved by OCD. Williams Field Services Company purchased the facility in June 1995 and agreed to abide by the provisions of the Discharge Plan. The operating company which actually owns and operates the facility is Williams Gas Processing-Blanco (WGP-Blanco). According to the terms of the Discharge Plan, WGP-Blanco is required to notify the Director of the OCD of any facility expansion, production increase, or process modification that would result in any change in the discharge of water quality or volume. This revision addresses proposed modifications at the Kutz Plant.

II PROPOSED MODIFICATIONS

WGP-Blanco proposes to install a three-phase separator which will recover hydrocarbon vapors and liquids prior to entering the API separator. The recovered vapors will be recycled back to the plant inlet. The liquids will be pumped to the existing 20,000-gallon above-ground condensate tank. In addition, an oil/water filter will be installed after the API separator to further remove oil from water prior to discharge to the wastewater evaporation pond. Recovered oil will be pumped to the existing used oil above-ground storage tank.

The existing water bath flare will be replaced with a 50' tall, self-supporting standard flare stack. The existing 2,000-gal above-ground storage tank which holds liquids from the flare separator will be replaced with a 210-barrel (8,820-gal) tank. No new liquid wastes are expected to be generated by the proposed modifications.

III SUMMARY

No new liquid wastes will be generated by the proposed modification at this facility. All liquid wastes will be handled in accordance with the OCD-approved Discharge Plan (GW-45) and this revision.

IV AFFIRMATION

I hereby certify that I am familiar with the information contained in and submitted with this revision and that such information is true, accurate, and complete to the best of my knowledge and belief.

8-1-96

Terry G. Spradlin

Manager, Environment, Health & Safety



ONE OF THE WILLIAMS COMPANIES

OIL CONSERVATION DIVISION RECEIVED

P.O. Box 58900 Salt Lake City, UT 84158-0900 (801) 584-7033 FAX: (801) 584-6483

'95 JUN 6 AM 8 52

May 31, 1995

Mr. Roger Anderson New Mexico Oil Conservation Division 2040 South Pacheco Santa Fe, New Mexico 87504

Dear Mr. Anderson:

This letter is to notify you that the ownership of the following Sunterra Gas Processing Co. and Gas Company of New Mexico Facilities will be transferred to Williams Field Services (WFS) on or before July 1, 1995:

- 1. Avalon Natural Gasoline Plant (GW-24);
- 2. Five Points Compressor Station (GW-78);
- Wild Horse Compressor Station (GW-79);
- Indian Hills Purification Plant GW-42);
- Crouch Mesa Compressor Station GW-129);
- 6. Kutz Canyon Processing Plant (GW-45); and
- 7. Lybrook Processing Plant (GW-47).

WFS has received copies of the discharge plans for the above referenced facilities. WFS has reviewed the plans and agrees to abide by the provisions and requirements of each plan.

The following changes apply to all seven (7) discharge plans.

Legally Responsible Party: Williams Field Services P.O. Box 58900, M.S. 2G1 Salt Lake City, Utah 84158-0900 (801) 584-6543

Contact Person: Ms. Leigh E. Gooding, Environmental Specialist Phone and Address, Same as Above

If you have any questions or require additional information, please do not hesitate to contact me at (801) 584-6543.

Sincerely,

Kim unto

Rob M. Hawksworth Director, Shared Services

cc: Denny Foust, OCD District III Office

295 Chipeta Way, Salt Lake City, UT 84158

State of New Mexico **Energy and Minerals Department**

ĊN

OIL(**NSERVATION DIVISION** P.O. Box 2088 Santa Fe, New Mexico (87504 RV - ON DIVIS

Name of Operator				Address			93 DE :	<u>2 AM</u>
	Gas Proce	antas Co	mnany		1-9 <u>69</u> Blo	omfield	. NM 874	413
Report of	Fire	Break	Spill X	Leak	Blow		Other*	
Type of Facility	Drig Well	Prod Well	Tank Btty	Pipe Line	Gaso Pint X	Oil Rfy	Other	
Name of Facility Kutz Plant	<i>"</i> """""""""""""""""""""""""""""""""""	<u>ц —</u>		. <u>1</u>	L			
Location of Facilit		uarter Sectio	on or Footage	Description)	Sec. S13	Two 28N	Rqe 11W	County SJ
Distance and Dire 3 Miles	ction From No South of	Bloomfie	or Prominent eld	Landmark				
Date and Hour of 11-22-9	Occurrence 93 2:130 p	m		Date and H 11-22-93	our of Discov 2:30	iery Dm		
Was Immediate No	tice Given?	Yes No X	Not Required	lfY es, To W Mike Sm				
By Whom Russell Cr	esto		· · · · · · · · · · · · · · · · · · ·	Date and He 11-22		pm		
Type of Fluid Lost				Quantity			1e	80
Water/Gaso	line mix	•		of Loss 10	08 gals ^{BV}	V Recov	vered	BW
Did Any Fluids Re	ech a waterco	ourse? Ye	s No Qua	ntity				
	•	Removaled A						
Describe Cause of See Atta	Problem and achment cted and Cle fected is	anup Action in a cor	ction Taken** Taken** hcrete ber	medaarea	approxima ill be re	ately 20 emoved.	Øx20*.	
Describe Cause of See Atta Describe Area Affe The area af Area direct	Problem and achment cted and Cle fected is ly beneat	anup Action in a cor h tank #1	ction Taken** Taken** hcrete ber	medaarea	Other	ately 20 emoved.	Øx20 [≉] .	
Describe Area Affe The area af	Problem and achment cted and Cle fected is ly beneat Farming	anup Action in a cor h tank #3 Gra	Taken** Icrete ber 3 gravel a	rmeda zrea and soil w	ill be ro	ately 20 emoved.		ow

bescribe Cause of Problem and Remedial Action Taken

Operator was instructed to drain water from tank #3. The drain valve is a 1" gate valve with a hose attached and goes into a drain. The valve was plugged and would not drain. Operator removed valve, to install a new valve. The plug came free allowing a free flow of water and gasoline into a drain and concrete burned area containing gravel and sand. All of the contaminated soil will be removed and disposed of in an approved landfill. All Federal, State and Local Regulations will be met.

UNTERRA GAS PROCESSING COMPANY P.O. BOX 1869 · BLOOMFIELD, NM 87413

POIL CONSER. JN DIVISION RECEIVED 193 AUG 13 AM 8 44

7

July 30, 1993

Energy, Minerals and Natural Resources Dept. Oil Conservation Div. PO Box 2088 Santa Fe, NM 87504

Re: Discharge Plan GW-45 Kutz Canyon Gas Plant San Juan County, NM

Discharge Plan Renewal GW-45 as per letter of approval, dated, June 28, 1993. Filing Fee \$50.00 and flat fee of \$1,667.50 a total of \$1,717.50 for Sunterra Gas Processing Co., Kutz Canyon Gas Plant located in the SW/4 of Section 12, NE/4 Section 13, and SW/4 of Section 14, Township 28 North, Range 11 West, NMPM, San Juan County, New Mexico

Sincerely,

David W. Sanders Plant Manager

RECEIVED

ALIC 0 6 1003

Accounts Payable Dept.

ACKNOWLEDGEMENT OF RECEIPT OF CHECK/CASH

X)

I hereby acknowledge receipt of check No. 211496 dated $8/9/93$,
or cash received on $\frac{8/33/93}{1000000000000000000000000000000000000$
from Sunteria Gas Processing Company
Eor Kutz Canyon Gus Plant GW-45
(Facility Nema) / (DP Ne.) Submitted by: Date:
Submitted to ASD by: Kathy now Date: 8/33/93
Received in ASD by: KOSE Whence Date: 8/23/92
Filing Fee \times New Facility Renewal \times
Modification Other
Organization Code 52107 Applicable Fy 94
To be deposited in the Water Quality Management Fund.
Full Payment <u>X</u> or Annual Increment Vs flat fee 1667.50
500 filing 50.00
SUNTERRA GAS PROCESSING CO. GENERAL FUND ACCOUNT P.O. BOX 1869 BLOOMFIELD, NM 87413 211496 <u>93-477</u>
CHECK NO. DATE AMOUNT
211496 08/09/93 \$*****1,717.50 NOT VALID AFTER SIXTY DAYS
PAY ENERGY, MINERAL & NATURAL TO THE RESOURCES DEPT./DCD DIVISION ORDER P.D. BOX 2088 OF SANTA FE NM 87504-



UNITED STATES DEPARTMENT OF THE INTERIOR FISH AND WILDLIFE SERVICE

Ecological Services Suite D, 3530 Pan American Highway, NE Albuquerque, New Mexico 87107 OIL CONSERVE SUN DIVISION RECEVED

'93 JUN 17 AM 9 01

June 16, 1993

Mr. William J. LeMay, Director
New Mexico Energy, Minerals, and Natural Resources Department
Oil Conservation Division
P.O. Box 2088
Santa Fe, New Mexico 87504-2088

Dear Mr. LeMay:

This responds to the notice of publication received by the U.S. Fish and Wildlife Service (Service) on May 17, 1993, regarding effects of Oil Conservation Division discharge permit No. 1552 on fish, shellfish, and wildlife resources in New Mexico.

The Sunterra Gas Processing Company has submitted a discharge plan renewal application for the Kutz Canyon Gas Plant located in SW/4 Section 12, NE/4 Section 13, SE/4 Section 14, T28N, R11W, NMPM, San Juan County, New Mexico. The renewal application requests that 4,200 gallons of process waste water be permitted for disposal in a double lined evaporation pond equipped for leak detection. The Service is concerned that open ponds could prove an attractive nuisance to migratory birds. The Service recommends that Sunterra Company take the necessary steps to ensure that migratory birds can not gain access to process waste water in the evaporation pond. Such steps could include screening or netting the pond to physically exclude migratory birds from the pond.

The Sunterra Company should also be advised that if toxic substances in their process waste water evaporation pond adversely affect migratory birds, they may be held liable under the enforcement provisions of the Migratory Bird Treaty Act (MBTA). The MBTA makes it unlawful for anyone at anytime or in any manner to pursue, hunt, take, capture, kill, transport or possess any migratory birds unless authorized by a permit issued by the Department of the Interior. Illegal take has been interpreted by the courts to include, among other things, accidental poisoning or accumulation of harmful levels of contaminants by migratory birds, even if the contamination event was accidental or the perpetrator was unaware of the fact that his/her actions (or failure to take action) could ultimately prove harmful to migratory birds. The strict liability enforcement provisions of the MBTA precludes the necessity of proving intent and permits criminal prosecution of persons, associations, partnerships, or corporations which inadvertently or intentionally "kill or illegally take" one or more migratory birds.

^{*} Mr. William J. LeMay, Director

In regards to the Transwestern Pipeline Company modification of a previously approved discharge plan for its Eunice Compressor Station in Lea County, New Mexico, the Service has determined there are no wetlands or other environmentally sensitive habitats, plants, or animals that will be adversely affected by the proposed permit modification. The modification consists of the addition of a soils landfarm for remediation of "non-hazardous oil contaminated soils." The Service advises that management practices be implemented on the soils landfarm that will avoid spills, leaks and other accidental discharges to the surface. The Service further recommends that the landfarm be managed to discourage plant growth that may prove an attractive nuisance to migratory birds and/or other wildlife.

If you have any questions concerning our comments, please contact Joy Winckel or Mary Orms at (505) 883-7877.

Sincerely,

fer Fowler-Prop Field Supervisor

cc:

Director, New Mexico Department of Game and Fish, Santa Fe, New Mexico Regional Administrator, U.S. Environmental Protection Agency, Dallas, Texas

AFFIDAVIT OF PUBLICATION

STATE OF NEW MEXICO, County of San Juan:

KIT OWENS being duly sworn, says: "That he is the ADVERTISING DIRECTOR • of The Farmington Daily Times, a daily newspaper of general circulation published in English in Farmington , said county and state, and that the hereto attached LEGAL NOTICE

was published in a regular and entire issue of the said Farmington Daily Times, a daily newspaper duly qualified for the purpose within the meaning of Chapter 167 of the 1937 Session Laws of the State of New Mexico for ONE consecutive (days) (////) on the same day as follows:

First Publication FRIDAY, MAY 21, 1993

Second Publication_____

Third Publication_____

Fourth Publication

and the cost of publication was \$ 49.65

Aug 25,1993 Kit Owens personally On appeared before me, whom I know personally to be the person who signed the above document.

min Beer

Notary Public, San Juan County, New Mexico

No. 31739

COPY OF PUBLICATI

NOTICE OF PUBLICATION STATE OF NEW MEXICO ENERGY, MINERALS AND NATURAL RESOURC OIL CONSERVATION DIVISION

Notice is hereby given that pursuant to the New Me Commission Regulations, the following discharge plan submitted to the Director of the Oil Conservation Division, P.O. Box 2088, Santa Fe, New Mexico 87504-2088, Telept

> (GW-4S) - Sunterra Gas Processing Company Environmental Engineer, P.O. Box 26400, Alb 87125, has submitted a discharge plan renew Kutz Canyon Gas Plant located in SW/4 Section SE/4 Section 14, Township 28 North, Range 1 County, New Mexico. Approximately 4,200 ga waste water will be disposed of in an OCD ap evaporation pond with leak detection. The to concentrations of the waste water is approxim per liter (mg/l). Groundwater most likely to be discharge at the surface is shallow perched v concentrations 8,000 to 18,000 mg/l. Deeper depth of about 200 feet with estimated TDS c 2,000 and 4,000 mg/l.

(GW-113) - Transwestern Pipeline Co., Larry Environmentalist, P.O. Box 1717, Roswell, N. has submitted an application for modificatio approved discharge plan for its Eunice Com NW/4 Section 27, Township 22 South, Range County, New Mexico. The modification conssoils landfarm for remediation of non-hazarc soils. The landfarm will be underlain by impe bermed to prevent runoff of contaminants. (be affected by any accidental spill is at a dej feet with a total dissolved solids concentrati The modification addresses how spills, leak discharges to the surface will be managed.

Any interested person may obtain further informatio Division and may submit written comments to the Dire-Division at the address given above. The discharge plan ϵ the above address between 8:00 a.m. and 5:00 p.m., M ruling on any proposed discharge plan or its modificat Conservation Division shall allow at least thirty (30) days of this notice during which comments may be submitted may be requested by any interested person. Request for the reasons why a hearing shall be held. A hearing determines that there is significant public interest.

If no hearing is held, the Director will approve or disa information available. If a public hearing is held, the D based on the information in the plan and information pres GIVEN under the Seal of New Mexico Oil Conservat

New Mexico, on this 10th day of May, 1993.

STATE OF NEW MEXICO

OIL CONSERVATION DIVISION WILLIAM J. LEMAY, Director

Legal No. 31739 published in the Farmington De Mexico on Friday, May 21, 1993.

My Comm expires: Unit

Affidavit of Publication

STATE OF NEW MEXICO

COUNTY OF LEA

JOyce Clemens being first duly sworn on oath Adv. Director deposes and says that he is of THE LOVINGTON DAILY LEADER, a daily newspaper of general paid circulation published in the English language at Lovington, Lea County, New Mexico; that said newspaper has been so published in such county continuously and uninterruptedly for a period in excess of Twenty-six (26) consecutive weeks next prior to the first publication of the notice hereto attached as hereinafter shown; and that said newspaper is in all things

) ss.

)

duly qualified to publish legal notices within the meaning of Chapter 167 of the 1937 Session Laws of the State of New Mexico.

That the notice which is hereto attached, entitled Notice Of Publication

and the in the in the internet and
County, Mexico, was published in a regular and
entire issue of THE LOVINGTON DAILY LEADER and
not in any supplement thereof, oheexeach week of the
same aay of the treek, to (1) day
consecutive weeks, beginning with the issue of

May 19 -----

and ending with the issue of May 19 93

And that the cost of publishing said notice is the 36.99 sum of \$.....

which sum has been (Paid)	(ASSESSER) as Con	urt Costs
Subscribed and sworn to	before me this	25th
day ofMay	·	19 ⁹³
mas to		ún)
Notary Public	c, Lea County, Ne	w Mexico
My Commission Expires	Sept. 28	94 19

LEGAL NOTICE NOTICE OF PUBLICATION STATE OF NEW MEXICO ENERGY, MINERALS AND NATURAL RESOURCES DEPARTMENT OIL CONSERVATION DIVISION

Notice is hereby given that, Pipeline Co., Larry Campbell, pursuant to the New Mexico Water Quality Control Commission Regulations, the following discharge plan applications have been submitted to the Director of the Oil Conservation Division, State Land Office Building, P.O. Box 2088, Santa Fe, New Mexico 87504-2088, Telephone (505)827-5800. (GW-45) - Sunterra Gas Processing Company, Erick Seelinger, Environmental Engineer, P.O. Box 26400, Albuquerque, New Mexico 87125, has submitted a discharge plan renewal application for their Kutz Canyon Gas Plant located in SW/4 Section 12, NE/4 Section 13, SE/4 Section 14, Township 28 North, Range 11 West. NMPM, San Juan County, New Mexico. Approximately 4,200 gallons of process waste water will be disposed of in an OCD approved double lined evaporation pond with leak detection. The total dissolved solids (TDS) concentrations of the waste water is approximately 1,500 milligrams per liter (mg/l).

93

Groundwater most likely to be affected by any discharge at the surface is shallow perched water with TDS concentrations 8,000 to 18,000 mg/l. Deeper ground water is at a depth of about 200 feet with estimated TDS concentrations between 2,000 and 4,000 mg/l.

(GW-113) - Transwestern Compliance Environmentalist, P.O. Box 1717, Roswell, New Mexico 88202-1717, has submitted an application for modification of its previously approved discharge plan for its Eunice Compressor Station located in NW/4 Section 27, Township 22 South, Range 37 East, NMPM, Lea County, New Mexico. The modification consists of the addition of a soils landfarm for remediation of non-hazardous oil contaminated soils. The landfarm will information available. If a pubbe undertain by impermeable lic hearing is held, the Direcplastic and bermed to pre- tor will approve the plan based vent runoff of contaminants. on the information in the plan Groundwater most likely to and information presented at be affected by an accidental the hearing. spill is at a depth of approxi- GIVEN under the Seal of New mately 50 feet with a total Mexico Oil Conservation dissolved solids concentra- Commission at Santa Fe, tion of about 1,500 mg/l. The New Mexico, on this 10th day modification addresses how of May, 1993. spills, leaks, and other acci- STATE OF NEW MEXICO dental discharges to the sur- OIL CONSERVATION face will be managed. Any interested person may Director

obtain further information from (SEAL) the Oil Conservation Division Published in the Lovington and may submit written com- Daily Leader May 19, 1993.

ments to the Director of the **Oil Conservation Division at** the address given above. The discharge plan application may be viewed at the above address between 8:00 a.m. and 5:00 p.m., Monday thru Friday. Prior to ruling on any proposed discharge plan or its modification, the Director An Internation Division Conservation Division shall allow at least thirty

(30) days after the date of publication of this notice during which comments may be submitted to him and public hearing may be requested by any interested person. Request for public hearing shall set forth the reasons why a hearing shall be held. A hearing will be held if the director determines that there is significant public interest.

If no hearing is held, the Director will approve or disapprove the plan based on the 1.000 DIVISION WILLIAM J. LEMAY,

NOTICE OF PLANDARDAN STATE OF NEW MEDICO ENERGY, MINERALS & NATURAL RESOURCES DEPARTMENT ON CONSERVATION DIVISION

Hotobe is hereby given that purcuasts to the New Marko Water Cuality Control Commission Regulations, the following discharge plans applications have been automitted to the Director of the Oil Conservation Division, State Land Office Building. PO Box 2008, Santa Fe, New Mexico 87504-2088, telephone (505) 827-6900; (GW-45) - Sunterna Cas Broassant

iny, Engin Erick Se 26400, Albud 87125, hes s Albuquerque, New has submitted a di P.O. plan renewal application Kutz Canyon Gas Plant SW/4 Section 12, NE/4 S SE/4 Section tion 14, nge 11 We To Re t. MM County, New Me r will be d an OCD approved double ond with i n p The total dis (TD8) concentrations of th te approxim i per liter (mg/1). Gi likely to be affect irgo at the surface is ad water with TDS co - 41 62 tions 8,000 to 18,000 mg/L Deep ground water is at a depth of abox 200 feet with estimated TDS cor 200 6 trations between 2,000

4,000 mg/l. (GW-113) - Transwe Co., Larry Campbell, Compliance Environmentalist, P.O. Box 1717, Roswell, New Mexico 88202-1717, has submitted an application for modification of its previously previously ed diech inge plan Isor Stat Eunice Compressor cated in NW/4 Sector ion io. ship 22, Range 37 East, NMPM, Las County, New Maxico. The mod on consists of the addit a solis landform for remediation of s-hazardous oil contaminate is. The landform will be unde some inclusion will be under-iain by impermeable plastic and semed to prevent runoff of con-aminanta. Ground most likely to the affected by any accidental spills to affected by any accidental spills of depth of approximately 50 feet (th a total dissolved solids con-entration of ahout 1 The on of about 1,500 mg/L The Accide different alcs, and other to the surface will he

Wy interested person may obtain her information from the Oil Conration Division and may submit an comments to the Director of Oil Conservation Division at the ess given above. The discharge application may be viewed at the a address between 8:00 a.m. 500 p.m., Monday thru Friday.

to ruing on any projosed arge plan of its modification, the tor of the Oil Conservation DMshall allow at least thirty (30) after the date of publication of notice during which comments be submitted to him and public ing may be requested by any sted person. Request for public of shall set forth the reasons a hisaring shall be held. A g will be hald if the director infrarest

5 hearing is held, the Director, contracting and the plan on the information available. If on the information available, if is held, the Director prove the plan hearing is held, the Director attorn in the plan and informaseented at the hearing. The Seal of the Manual Alexandrian and the hearing is held.

Conservation Commission at •. New Maxico, on this 10th May, 1993 STATE OF NEW MEDICO

CONSERVATION DIVISION a/William J. Lokay Director May 22, 1983

Dianne Berglund being duly sworn declares and says that she is National Advertising Sales Supervisor of The Albuquerque Journal, and that this newspaper is duly qualified to publish legal notices or advertisements within the meaning of Section 3, Chapter 167, Session Laws of 1937, and that payment therefore has been made or assessed as court costs; that the notice, copy of which is hereto attached, was published in said paper in the regular daily edition, times, the first publication being on the 22 day for 1993, and the subsequent consecutive publications of May. Berstund 1993 on DEFICIAL SEAL Sworn and subscribed to before me, a notary Public in and for the County of Bernalillo and State of New 154 VADE day of , <u>Nac</u> 1993. Mexico, this 20 ۳c 0 27.22 ACTARY -USUCHYEW MEXICO NOTARY BOND FILED WITH SECRETARY JE STATES PRICE My Commission Expires Statement to come at end of month.

SS

C 8/184

CLA-22-A (R-1/93) ACCOUNT NUMBER____

STATE OF NEW MEXICO

NOTICE OF PUBLICATION

STATE OF NEW MEXICO ENERGY, MINERALS AND NATURAL RESOURCES DEPARTMENT OIL CONSERVATION DIVISION

Notice is hereby given that pursuant to the New Mexico Water Quality Control Commission Regulations, the following discharge plan applications have been submitted to the Director of the Oil Conservation Division, State Land Office Building, P.O. Box 2088, Santa Fe, New Mexico 87504-2088, Telephone (505) 827-5800:

(GW-45) - Sunterra Gas Processing Company, Erick Seelinger, Environmental Engineer, P.O. Box 26400, Albuquerque, New Mexico 87125, has submitted a discharge plan renewal application for their Kutz Canyon Gas Plant located in SW/4 Section 12, NE/4 Section 13, SE/4 Section 14, Township 28 North, Range 11 West, NMPM, San Juan County, New Mexico. Approximately 4,200 gallons of process waste water will be disposed of in an OCD approved double lined evaporation pond with leak detection. The total dissolved solids (TDS) concentrations of the waste water is approximately 1,500 milligrams per liter (mg/l). Groundwater most likely to be affected by any discharge at the surface is shallow perched water with TDS concentrations 8,000 to 18,000 mg/l. Deeper ground water is at a depth of about 200 feet with estimated TDS concentrations between 2,000 and 4,000 mg/l.

(GW-113) - Transwestern Pipeline Co., Larry Campbell, Compliance Environmentalist, P.O. Box 1717, Roswell, New Mexico 88202-1717, has submitted an application for modification of its previously approved discharge plan for its Eunice Compressor Station located in NW/4 Section 27, Township 22 South, Range 37 East, NMPM, Lea County, New Mexico. The modification consists of the addition of a soils landfarm for remediation of non-hazardous oil contaminated soils. The landfarm will be underlain by impermeable plastic and bermed to prevent runoff of contaminants. Groundwater most likely to be affected by any accidental spill is at a depth of approximately 50 feet with a total dissolved solids concentration of about 1,500 mg/l. The modification addresses how spills, leaks, and other accidental discharges to the surface will be managed.

Any interested person may obtain further information from the Oil Conservation Division and may submit written comments to the Director of the Oil Conservation Division at the address given above. The discharge plan application may be viewed at the above address between 8:00 a.m. and 5:00 p.m., Monday thru Friday. Prior to ruling on any proposed discharge plan or its modification, the Director of the Oil Conservation Division shall allow at least thirty (30) days after the date of publication of this notice during which comments may be submitted to him and public hearing may be requested by any interested person. Request for public hearing shall set forth the reasons why a hearing shall be held. A hearing will be held if the director determines that there is significant public interest.

If no hearing is held, the Director will approve or disapprove the plan based on the information available. If a public hearing is held, the Director will approve the plan based on the information in the plan and information presented at the hearing.

GIVEN under the Seal of New Mexico Oil Conservation Commission at Santa Fe, New Mexico, on this 10th day of May, 1993.

STATE OF NEW MEXICO OIL CONSERVATION DIVISION

WILLIAM J. LEMAY, Director

SEAL

Public Service Company of New Mexico

April 14, 1993

193 MAY 3 AM 9 16

Mr. Roger C. Anderson Environmental Bureau Chief State of New Mexico Energy, Minerals and Natural Resources Department Oil Conservation Division P.O. Box 2088 Santa Fe, New Mexico 87504

RE: Discharge Plan GW-45 Renewal Kutz Canyon Gas Plant San Juan County, New Mexico

Dear Mr. Anderson:

This letter and attachments constitute an application for renewal of Discharge Plan GW-45, for the Kutz Canyon Gas Processing Plant, approved April 18, 1988. Please refer to that plan for information regarding plant description and processes, effluent disposal, and site characteristics.

The original plan discussed proposed process changes which have been implemented since the plan was approved. These changes include the following:

- Ponds 1 and 2 have been closed, and the lined evaporation pond discussed in the original discharge plan has been put into operation. Pond 3 now collects storm water from the plant. Details regarding both these issues are included in the original discharge plan.
- All wastewater from the floor drains and discharges from the sink drain and the processing plant are routed through the underground piping system to the oil and water separator. Oil is removed, and water from the separator is discharged

to the lined evaporation pond. Cooling tower blowdown water is routed directly to the evaporation pond, and does not pass through the separator. The molecular sieve dehydration unit, which formerly discharged directly into Pond 1, now discharges approximately 700 gallons per day of water directly into the evaporation pond.

- A recent inspection of the facility and review of the original discharge plan indicated that a more detailed description of the discharge sources present at the plant could be prepared. There has been no change in the types or volumes of discharges as reported in the original plan; however, we are preparing to conduct an inventory of each point of discharge into the collection system to enhance the effectiveness of our environmental management process. We will forward a copy of the inventory to OCD upon completion.
- Oil from used oil filters is not specifically addressed in the original discharge plan. Oil filters are currently placed on a metal grid inside a large metal tank pending removal from the site, allowing oil to drain from the filters into the bottom of the tank. Used oil is collected from the bottom of this tank and placed into an above-ground storage tank along with other used engine oils to await removal and disposal.

Current guidelines for discharge plan preparation require information not contained in the original plan. We have provided the appropriate information in the attached summary of information for the Kutz Canyon Gas Plant. Other than the items listed above, no changes have been implemented at the plant which would affect the scope of the original discharge plan.

Thank you for your time. Should you have any questions or require further information, please do not hesitate to contact me at 848-2659.

Sincerely Seelinger

Environmental Engineer

General Information for Discharge Plan Renewal Kutz Canyon Gas Plant San Juan County, New Mexico

Name and Address of Landowner:

Sunterra Gas Processing Company P.O. Box 1869 Bloomfield, New Mexico 87413

Description of solid and liquid waste transfer, storage and procedures: Solid waste is removed from the site and transported to the county landfill. Many of the oily rags produced at the facility are recycled. Used oil filters and absorbent socks are placed on a grate in a metal tank to allow oil to drain from them prior to transport to the county landfill. Used oil is removed from the site by Waste Management, Inc. Spent solvents from the two parts washers in the auto shop are removed from the site by Safety-Kleen, Inc.; no other hazardous waste is produced at the site. Scrap metal is stored in a holding area pending removal and off-site disposal. Empty drums from the processing plant are stored in a holding area at the location of the old cooling tower. Liquid effluent from the processing plant is routed through an oil and water separator to the evaporation pond.

STATE OF NEW MEXICO



1

ENERGY, MINERALS AND NATURAL RESOURCES DEPARTMENT

OIL CONSERVATION DIVISION

GARREY CARRUTHERS

POST OFFICE BOX 2088 STATE LAND OFFICE BUILDING SANTA FE, NEW MEXICO 87504 (505) 827-5800

November 19, 1990

CERTIFIED MAIL -RETURN RECEIPT NO. P-327-378-305

Mr. J. D. Barnett Sunterra Gas Processing Company P. O. Box 1869 Bloomfield, New Mexico 87413

RE: Discharge Plan GW-45 Modification Kutz Canyon Gas Plant San Juan County, New Mexico

Dear Mr. Barnett:

The Oil Conservation Division (OCD) has received your request, dated November 8, 1990, to modify the above referenced previously approved discharge plan. The modification consists of the installation of an oil-water separator in the waste stream between the plant floor drains and Pond 1 and the disposal of the non-hazardous sediments from the separator at an OCD approved disposal facility.

The requested modification dated November 8, 1990 of the previously approved ground water discharge plan, GW-45, for the Sunterra Gas Processing Company Kutz Canyon Gas Plant located in the SW/4 Section 12, NE/4 Section 13, SE/4 Section 14, Township 28 North, Range 11 West, NMPM, San Juan County, New Mexico is hereby approved. The discharge plan (GW-45) was approved April 18, 1988. The modification does not significantly alter the discharge streams, therefore, public notice was not issued.

The application for modification was submitted pursuant to WQCC Regulation 3-107.C and is approved pursuant to WQCC Regulation 3-109. Please be advised that the approval of this modification does not relieve you of liability should your operation result in actual pollution of surface or ground waters or the environment which may be actionable under other laws and/or regulations. Mr. J. D. Barnett November 19, 1990 Page -2-

There will be no routine monitoring or reporting requirements other than those mentioned in the plan and modification.

Please note that Section 3-104 of the regulations requires that "When a plan has been approved, discharges must be consistent with the terms and conditions of the plan." Pursuant to Section 3-107.C you are required to notify the Director of any facility expansion, production increase or process modification that would result in any significant modification in the discharge of water contaminants.

Sincerely, William J. LeMaw Director

WJL.RCA.sl

cc: OCD Aztec Office

OIL COMSER ON DIVISION REFE VED

November 8, 1990

ييسه وأسمج

'90 NOU 16 AM 9 03

New Mexico Oil Conservation Division PO Box 2088 Santa Fe, NM 87504-2088 Att'n Roger Anderson

Dear Mr. Anderson,

As you have discussed in recent telephone conversations with Gas Company of New Mexico's Division Engineering, Sunterra Gas Processing Company (Sunterra) seeks a modification to the discharge plan for the Kutz Canyon Gas Plant, GW-45. The modification we seek consists of two parts.

1. OIL-WATER SEPARATOR We have installed an oil-water separator in the waste water stream between the plant floor drains and Pond 1. This separator was described in Sunterra's 1987 Discharge Plan GW-45, as a planned process change. To our knowledge, all of the sources are petroleum production related, and are exempt from regulation under RCRA. This letter is to inform you of this change, and to request that our discharge plan be modified accordingly.

2. DISPOSAL OF SEDIMENTS We seek permission to dispose of non-hazardous sediments from this oil-water separator. This material is described in detail in this letter. We seek to dispose of this material on a periodic basis, as needed to maintain proper operation of our separator.

OIL-WATER SEPARATOR

The installation of this oil-water separator was a planned process change, described in the discharge plan, and is intended to reduce the quantity of oil entering the evaporation pond.

As described in the discharge plan, liquids entering the plant floor drains are directed to Pond 1. These floor drains are situated to collect compressor wash-down water from both Kutz #1 and Kutz #2 processing plants. This wash down water can contain lubrication oils and greases from the plant compressors.

In addition to the wash down water, the drain water from the sink in the Kutz #2 control room discharges into this system. Effluent from this source consists of sanitary waste water.

The oil-water separator, described in the discharge plan as a planned process change, is intended to intercept oil in the waste water from these sources. The oil is skimmed from the separator and recycled, and the waste water effluent from the separator is directed to the evaporation pond.

DISPOSAL OF SEDIMENTS

During normal plant operations, solid material, such as soil finds its way into the waste water stream from the plant floor drains. This material accumulates in the oil-water separator, described above. When a sufficient volume of this material accumulates in the separator, it must be removed, as it can interfere with the proper operation of the separator.

As you recommended, GCNM sampled and analyzed this material for specific metals, using the TCLP procedure for the 8 toxic metals; and for a range of organic compounds, using EPA Method 8010. The results of these analyses are attached. As you can see, the subject material does not appear to contain significant quantities of any of the analytes, and appears to be non-hazardous based on these analyses.

We propose to dispose of this material by land application at an OCD-approved facility. We intend to use Envirotech, Inc., of Farmington for disposal. It is our understanding that Envirotech has received OCD approval for disposal of this type of waste.

Please modify Waste Water Discharge Plan GW-45, Sunterra Gas Processing Company Kutz Canyon Gas Plant, in accordance with the above two requested changes.

Please contact me at 632-4115 if I can be of further assistance.

Sincerely, J. D. Barnett

cc: Paula McAfee



TO: Environmental Services 1626 Propps, NE Albuquerque, NM 87112 ATTN: R.C. Cudney DATE: 17 September 1990 WORK ORDER NO: 3545

0.01 mg/L

RECEIVED: 27 August 1990 @ 3:10 PM SAMPLE SITE: Gas Co. of New Mexico SAMPLE ID: 8/22/90, Sludge from bottom oil/water Separator(Boneyard)

ANALYTE	ANALYTICAL RESULTS	NOMINAL DETECTION LIMIT
TCLP:		
Arsenic	0.050 mg/L	0.010 mg/L
Barium	<0.5 mg/L	0.5 mg/L
Cadmium	<0.003 mg/L	0.003 mg/L
Chromium	0.27 mg/L	0.02 mg/L
Lead	<0.10 mg/L	0.10 mg/L
Mercury	<0.001 mg/L	0.001 mg/L
Selenium	<0.005 mg/L	0.005 mg/L
	-	

0.02 mg/L

QUALITY CONTROL DATA:

Silver

ANALYTE	KNOWN VALUE	FOUND VALUE
Arsenic Barium Cadmium Chromium Lead Mercury Selenium Silver	0.050 mg/L 1.2 mg/L 0.100 mg/L 0.10 mg/L 0.10 mg/L 0.0030 mg/L 0.050 mg/L	0.054 mg/L 1.2 mg/L 0.101 mg/L 0.11 mg/L 0.011 mg/L 0.0030 mg/L 0.049 mg/L
DITAGE	0.01 mg/L	0.01 mg/L

An invoice for services will follow. Thank you for contacting Assaigai Laboratories.

Sincerely,

Thomas Bye Laboratory Director 7300 Jefferson, N.E. • Albuquerque, New Mexico 87109 • (505) 345-8964



TO: Environmental Service 1626 Propps NE Albuquerque, NM 87112 ATTN: R.C. Cudney

DATE: 27 September 1990 WORK ORDER NO: 5737

RECEIVED: 11 September 1990 @ 5:00 PM SAMPLE SITE: GCNM Kutz Sludge EPA METHOD: # 8010

EFA MEINOD: # 8010		NOMINAL
ANALYTES	ANALYTICAL RESULTS	DETECTION LIMIT
Bromoform	<0.1 ug/g	0.1 ug/g
Bromodichloromethane	<0.1 ug/g	0.1 ug/g
Bromomethane	<0.1 ug/g	0.1 ug/g
Carbon Tetrachloride	<0.1 ug/g	0.1 ug/g
Chlorobenzene	<0.1 ug/g	0.1 ug/g
Chloroethane	<0.1 ug/g	0.1 ug/g
2-Chloroethylvinyl ether		0.1 ug/g
Chloroform	<0.1 ug/g	0.1 ug/g
Chloromethane	<0.1 ug/g	0.1 ug/g
Dibromochloromethane	<0.1 ug/g	0.1 ug/g
1,2-Dichlorobenzene	<0.1 ug/g	0.1 ug/g
1,3-Dichlorobenzene	<0.1 ug/g	0.1 ug/g
1,4-Dichlorobenzene	<0.1 ug/g	0.1 ug/g
Dichlorodifluoromethane	<0.1 ug/g	0.1 ug/g
1,1-Dichloroethane	<0.1 ug/g	0.1 ug/g
1,2-Dichloroethane	<0.1 ug/g	0.1 ug/g
1,1-Dichloroethane	<0.1 ug/g	0.1 ug/g
Trans-1,2-dichloroethene	<0.1 ug/g	0.1 ug/g
Dichloromethane	<0.1 ug/g	0.1 ug/g
1,2-Dichloropropane	<0.1 ug/g	0.1 ug/g
Cis-1,3-dichloropropene	<0.1 ug/g	0.1 ug/g
Trans-1,3-dichloropropen		0.1 ug/g
1,1,2,2-Tetrachloroethan		0.1 ug/g
Tetrachloroethene	<0.1 ug/g	0.1 ug/g
1,1,1-Trichloroethane	<0.1 ug/g	0.1 ug/g
1,1,2-Trichloroethane	<0.1 ug/g	0.1 ug/g
Trichloroethene	<0.1 ug/g	0.1 ug/g
Trichlorofluoromethane	<0.1 ug/g	0.1 ug/g
Vinyl chloride	<0.1 ug/g	0.1 ug/g
Benzene	<0.1 ug/g	0.1 ug/g
Toluene	<0.1 ug/g	0.1 ug/g
Ethylbenzene	<0.1 ug/g	0.1 ug/g

An invoice for services will follow. Thank you for contacting Assaigai Laboratories.

Thank you,

Thomas/Dye Laboratory Director

7300 Jefferson, N.E. • Albuquerque, New Mexico 87109 • (505) 345-8964

STATE OF NEW MEXICO

ENERGY, MINERALS AND NATURAL RESOURCES DEPARTMENT

OIL CONSERVATION DIVISION

UG FRFF =



ANITA LOCKWOOD CABINET SECRETARY January 27, 1993

POST OFFICE BOX 2088 STATE LAND OFFICE BUILDING SANTA FE, NEW MEXICO 87504 (505) 827-5800

<u>CERTIFIED MAIL</u> <u>RETURN RECEIPT NO.P-111-334-301</u>

Mr. J.D. Barnett Sunterra Gas Processing Company P. O. Box 1869 Bloomfield, New Mexico 87413

RE: Discharge Plan GW-45 Renewal Kutz Canyon Gas Plant San Juan County, New Mexico

Dear Mr. Barnett:

On April 18, 1988, the groundwater discharge plan, GW-45 for the Kutz Canyon Gas Plant located in the SW/4 of Section 12, NE/4 Section 13, SE/4 Section 14, Township 28 North, Range 11 West, NMPM, San Juan County, New Mexico, was approved by the Director of the Oil Conservation Division (OCD). This discharge plan was required and submitted pursuant to Water Quality Control Commission (WQCC) regulations and was approved for a period of five years. The approval will expire on April 15, 1993.

If your facility continues to have potential or actual effluent or leachate discharges and you wish to continue operations, you must renew your discharge plan. The OCD is reviewing discharge plan submittals and renewals carefully and the review time can extend for several months. Please indicate whether you have made, or intend to make, any changes in your discharge system, and if so, please include these modifications in your application for renewal.



Mr. Donald Payne January 27, 1993 Page 2

Note that the completed and signed application form must be submitted with your discharge plan renewal request.

If you no longer have any actual or potential discharges please notify this office. If you have any questions, please do not hesitate to contact Chris Eustice at (505) 827-5824.

Sincerely,

Inden -09 er

Roger C. Anderson Environmental Bureau Chief

RCA.cee xc: Denny Foust, OCD Aztec Office

State of New Me Energy and Minerals Department

.

OIL CONSERVETION DIVISION P.O. 2088 Santa Fe, New Mexico 87504

and the second second second

													PErt	UN D Ved	
Name of Operato	r				Addres	<u></u>								e ven	
SUNTE		BAS P	10mm	FCCINA	P.0		, 10	10	RIA		1E190	AUC	sol	om d)
Bepori of	Fire	Break	NUCI	Spill		eak	10	Blow		Oth		MOM	20	AM S	1 22
SPILL		Dioun		X		Jun		DION	Jul						
Type of Facility	Drig Well	Prod We		ank Btty	Plpe L	100	Gaa	D PInt	Oil Rf	<u> </u>	Other*	<i></i>			•
BASO PINT				ank buy				<		У	Other				والمترجع والمرجع
		J			1		/	<u>\</u>	1		1				
Name of Facility	DIANT	·		sin a	1.10	20		<i>c</i>							•
<u>KUTZ-II</u>	PLANT		ΤΕΧ	<u>KA (</u>	<u>gas</u>	<u> KC</u>				······					
Location of Facili	ty (Quarter/C	insulet 26	cuon, o	r rootage	Descrip	nion)		Sec.	Twp	•	Rge.	Cou	nty		
				, 								_ <u></u> .			
Distance and Dire	_				-										
d'a MILI		UTLEA	ST	OF	3100M				<u>N. M.</u>		······				
Date and Hour of								Discov							
8-12-90		00 AM				12-			:00	<u>A_M</u>					
Was Immediate N	otice Given?	Yes N	o No	t Required											
•					PAUL	A	KAC F	KEE	<u>(les</u>	.2	DAYE	BOYL	ek		
By Whom					Date a	and Ho	our			/		-			
DAVID S	ANDER	٢			PAUL	AN	1 ACPA	EE	8-14-90	2 [BOYER	8-2	20-90		
Type of Fluid Los	st	50/UT 10.	N ·	70 % HAT	Quant	tity		B	O Vo	lume			BO		
DIETLANOLA	AMINE		3	070 DEA	of Los	a	12111	B	W Re	cover	ed		BW		
(DEA)					'		314	GALL	ans	Ð	- GAI	LONS	'		
Did Any Fluids R	each a Water	course?	Yes	No Qua	intity		<u></u>								
NO	•			~	Ġ)									
If Yes, Describe F	Sully **		·												
	uny														
		d Remod	ial Acti		•										
Describe Cause	of Problem ar					01	URIN	vg f	LAN I	T O	PERA	TICAL	82		
Describe Cause (DEA FILT)	of Problem ar	ING C	OVER	PRESS	uke.O								82		
Describe Cause o DEA FILT UPSET CI	of Problem ar ER HOUS AUSING	FILTE	OVER	PRESS	uke.O								ø 2		
Describe Cause o DEA FILT LPSET CI GURRONDING	of Problem ar ER Hous AUSING G GROU	FILTE NO.	OVER R L	PRESS.	uke.O								\$2		- -
Describe Cause o DEA FILT LPSET CI GURRONDIN Describe Area Al	of Problem ar ER HOUS AUSING G GROUM	FILTE ND.	OVER R L	PRESS 10 TO aken''	UREO FAI	1L 	SPI	2 <i>21</i> N.	& D	EA	ONTO	2	\$2	•	
Describe Cause (DEA FILT) LPSET CI GUR RON D IN Describe Area Al GRAVEL A	of Problem ar ER Hous AUSING G GROU Hected and C D I OF	FILTE FILTE ND. leanup Ac DIRT D	OVER R L tion Te HAS	PRESS 10 TO aken" REMORE	ULEO FAI	1L DM	SPI SPI	1.L.I.N. 	& D s.e.,	EA ARE	ONTO A AN) 	ø		
Describe Cause (DEA FILT) LPSET CI GUR RON D IN Describe Area Al GRAVEL A	of Problem ar ER Hous AUSING G GROU Hected and C D I OF	FILTE FILTE ND. leanup Ac DIRT D	OVER R L tion Te HAS	PRESS 10 TO aken" REMORE	ULEO FAI	1L DM	SPI SPI	1.L.I.N. 	& D s.e.,	EA ARE	ONTO A AN) 	82		
Describe Cause of DEA FILT, LASET CA GURRONDING Describe Area Al GRAVEL AM DEPOSITED	of Problem ar ER HOUS AUSING G GROU Hected and C D I OF IN PLA	ING FILTE NO. leanup Ac DIRT D NT J.	CITION TE CAS	PRESS 10 TO aken AEMORE YARD	ULEO FAI O FRI NEXT	12 2011 - TO	SPI. SPI. I.K.	ILIN ALLA DON S	E D E E , Po NG	EA ARE	ONTO A AN) 	82		· ·
Describe Cause of DEA FILT, LASET CA GURRONDING Describe Area Al GRAVEL AM DEPOSITED	of Problem ar ER HOUS AUSING G GROU Hected and C D I OF IN PLA	ING FILTE NO. leanup Ac DIRT D NT J.	CITION TE CAS	PRESS 10 TO aken AEMORE YARD	ULEO FAI O FRI NEXT	12 2011 - TO	SPI. SPI. I.K.	ILIN ALLA DON S	E D E E , Po NG	EA ARE	ONTO A AN) 	82		· · ·
Describe Cause o DEA FILT LASET CI GUR RON D IN Describe Area Al GRAVEL AM	of Problem ar ER HOUS AUSING G GROU Hected and C D I OF IN PLA	ING FILTE NO. leanup Ac DIRT D NT J.	CITION TE CAS	PRESS 10 TO aken AEMORE YARD	ULEO FAI O FRI NEXT	12 2011 - TO	5P/1 5P/1 5P/1 5P/1 5P/1 5P/1 5P/1 5P/1	ALIN ALLAC	E D BNG REA:	EA ARE	ONTO A AN) 	82		· · ·
Describe Cause G DEA FILT SUR ROND IN Describe Area Al GRAVEL A DEPOSITED FRESL DIRT Description of A	of Problem ar ER HOUS AUSING G GROU Hected and C D I OF IN PLA TO GROU Farmin	ING C FILTE NO. leanup Ac OIRT D NT J EL WA	CTION TE CTION TE CTAS CLAR S GREZ	PRESS ID TO aken ^{**} <i>AEMORE</i> <i>YAR D</i> <i>PREAD</i> ing	UKEO FAI OFRI NEXT Urbar	DH DH TO PROC	SP/ SP/ IA CES	141N 144A 20N S S A ther [*] <i>KEN</i>	E D BE , BNG REA. 10TE	EA HRE E	ONTO A AN DISPOS	₽ ₽₽ ₽₽ ₽₽ ₽₽ ₽₽	82		
Describe Cause C DEA FILT CLASET CA GUR ROND IN Describe Area Al GRAVEL A DEFOSITED FRESE DIRT Description of A	of Problem ar ER HOUS AUSING G GROU Hected and C D I OF IN PLA TO GROU Farmin	ING C FILTE NO. leanup Ac OIRT D NT J EL WA	CITION TE CAS	PRESS ID TO aken ^{**} <i>AEMORE</i> <i>YAR D</i> <i>PREAD</i> ing	UKEO FAI OFRI NEXT Urbar	12 2011 - TO	5P/1 5P/1 5P/1 5P/1 5P/1 5P/1 5P/1 5P/1	141N 144A 20N S S A ther [*] <i>KEN</i>	E D BE , BNG REA. 10TE	EA ARE	ONTO A AN DISPOS) 	82		
Describe Cause of DEA FILT SURSET CA GURRONDING Describe Area AI GRAVEL A DEPOSITED FRESL DIRT Description of A Surface Condition	of Problem ar <i>ER</i> Hous <i>AUSING</i> <i>G GROM</i> ffected and C <i>D I OF</i> <i>IN PLA</i> <i>T G GRAM</i> <i>rea</i> Farmin ons Sandy	ING C FILTE NO. Ieanup Ac OIRT D NT J EL WA NG San	DVER CR L Ction Te PAS CVAR Graz Graz dy Loa	PRESS ID TO aken ^{**} <i>NEMORE</i> <i>YAR D</i> <i>PREAD</i> ing m Clay	VEXT IN Ro	DM TO PROC n xxky	SPI SPI SPI JA CES: OT	ILLA ON S S A ther KEN et	E D BE , BNG REA. 10TE	EA HRE E	ONTO A AN DISPOS	₽ ₽₽ ₽₽ ₽₽ ₽₽ ₽₽	82		· ·
Describe Cause of DEA FILT CARSET CA DESCRIBE AREA AN DESCRIBE AREA DEFESTIEN FRESK DIRT Description of A Surface Condition	of Problem ar <i>ER</i> Hous <i>AUSING</i> <i>G GROM</i> ffected and C <i>D I OF</i> <i>IN PLA</i> <i>T G GRAM</i> <i>rea</i> Farmin ons Sandy	ING C FILTE NO. Ieanup Ac OIRT D NT J EL WA NG San	DVER CR L Ction Te PAS CVAR Graz Graz dy Loa	PRESS ID TO aken ^{**} <i>NEMORE</i> <i>YAR D</i> <i>PREAD</i> ing m Clay	VEXT IN Ro	DM TO PROC n xxky	SPI SPI SPI JA CES: OT	ILLA ON S S A ther KEN et	E D BE , BNG REA. 10TE	EA HRE E	ONTO A AN DISPOS	₽ ₽₽ ₽₽ ₽₽ ₽₽ ₽₽	82		· · ·
Describe Cause C DEA FILT CASET CA GUR RONDING Describe Area A GRAVEL A DE/OSITED FRESL DIRT Description of A Surface Condition Describe General	of Problem ar <i>ER</i> Hous <i>AUSING</i> <i>G G Rold</i> <i>G Rold</i> <i>Rold</i> <i>G Rold</i> <i>G Rold</i> <i>Rold</i> <i>G Rold</i> <i>Rold</i> <i>Rold</i> <i>Rold</i> <i>Rold</i> <i>Rold</i> <i>Rold</i> <i>Rold</i> <i>Rold</i> <i>Rold</i> <i>Rold</i> <i>Rold</i> <i>Rold</i> <i>Rold</i> <i>Rold</i> <i>Rold</i> <i>Rold</i> <i>Rold</i> <i>Rold</i> <i>Rold</i> <i>Rold</i> <i>Rold</i> <i>Rold</i> <i>Rold</i> <i>Rold</i> <i>Rold</i> <i>Rold</i> <i>Rold</i> <i>Rold</i> <i>Rold</i> <i>Rold</i> <i>Rold</i> <i>Rold</i> <i>Rold</i> <i>Rold</i> <i>Rold</i> <i>Rold</i> <i>Rold</i> <i>Rold</i> <i>Rold</i> <i>Rold</i> <i>Rold</i> <i>Rold</i> <i>Rold</i> <i>Rold</i> <i>Rold</i> <i>Rold</i> <i>Rold</i> <i>Rold</i> <i>Rold</i> <i>Rold</i> <i>Rold</i> <i>Rold</i> <i>Rold</i> <i>Rold</i> <i>Rold</i> <i>Rold</i> <i>Rold</i> <i>Rold</i> <i>Rold</i> <i>Rold</i> <i>Rold</i> <i>Rold</i> <i>Rold</i> <i>Rold</i> <i>Rold</i> <i>Rold</i> <i>Rold</i> <i>Rold</i> <i>Rold</i> <i>Rold</i> <i>Rold</i> <i>Rold</i> <i>Rold</i> <i>Rold</i> <i>Rold</i> <i>Rold</i> <i>Rold</i> <i>Rold</i> <i>Rold</i> <i>Rold</i> <i>Rold</i> <i>Rold</i> <i>Rold</i> <i>Rold</i> <i>Rold</i> <i>Rold</i> <i>Rold</i> <i>Rold</i> <i>Rold</i> <i>Rold</i> <i>Rold</i> <i>Rold</i> <i>Rold</i> <i>Rold</i> <i>Rold</i> <i>Rold</i> <i>Rold</i> <i>Rold</i> <i>Rold</i> <i>Rold</i> <i>Rold</i> <i>Rold</i> <i>Rold</i> <i>Rold</i> <i>Rold</i> <i>Rold</i> <i>Rold</i>	ING I FILTE NO. leanup Ac OIRT D VT J EL WA Ig Prevailing	CHER CLION TR CHAS CLAR GREZ dy Loa	PRESS ID TO aken** <i>NEMORE</i> <i>YAR D</i> <i>PREAD</i> ing m Clay Derature, F	PALEO FAI O FAI VEXT Urbar Ro Trecipitat	<i>DM</i> <i>TO</i> <i>PROC</i> n xcky	<i>SP1.</i> <i>SP</i> <i>IR</i> <i>CE.S.</i> Ot Wt	ILLA ON S S A ther KEN et	E D SE PSNG REA: NOTE	EA HRE E	ONTO A AN DISPOS	₽ ₽₽ ₽₽ ₽₽ ₽₽ ₽₽	Ø 2		
Describe Cause of DEA FILT CLASET CL DESCRIBE AREA AND DESCRIBE AREA AND DEASITED FRESK DIRT Description of A Surface Condition	of Problem ar <i>ER</i> Hous <i>AUSING</i> <i>G G Rold</i> <i>G Rold</i> <i>Rold</i> <i>G Rold</i> <i>G Rold</i> <i>Rold</i> <i>G Rold</i> <i>Rold</i> <i>Rold</i> <i>Rold</i> <i>Rold</i> <i>Rold</i> <i>Rold</i> <i>Rold</i> <i>Rold</i> <i>Rold</i> <i>Rold</i> <i>Rold</i> <i>Rold</i> <i>Rold</i> <i>Rold</i> <i>Rold</i> <i>Rold</i> <i>Rold</i> <i>Rold</i> <i>Rold</i> <i>Rold</i> <i>Rold</i> <i>Rold</i> <i>Rold</i> <i>Rold</i> <i>Rold</i> <i>Rold</i> <i>Rold</i> <i>Rold</i> <i>Rold</i> <i>Rold</i> <i>Rold</i> <i>Rold</i> <i>Rold</i> <i>Rold</i> <i>Rold</i> <i>Rold</i> <i>Rold</i> <i>Rold</i> <i>Rold</i> <i>Rold</i> <i>Rold</i> <i>Rold</i> <i>Rold</i> <i>Rold</i> <i>Rold</i> <i>Rold</i> <i>Rold</i> <i>Rold</i> <i>Rold</i> <i>Rold</i> <i>Rold</i> <i>Rold</i> <i>Rold</i> <i>Rold</i> <i>Rold</i> <i>Rold</i> <i>Rold</i> <i>Rold</i> <i>Rold</i> <i>Rold</i> <i>Rold</i> <i>Rold</i> <i>Rold</i> <i>Rold</i> <i>Rold</i> <i>Rold</i> <i>Rold</i> <i>Rold</i> <i>Rold</i> <i>Rold</i> <i>Rold</i> <i>Rold</i> <i>Rold</i> <i>Rold</i> <i>Rold</i> <i>Rold</i> <i>Rold</i> <i>Rold</i> <i>Rold</i> <i>Rold</i> <i>Rold</i> <i>Rold</i> <i>Rold</i> <i>Rold</i> <i>Rold</i> <i>Rold</i> <i>Rold</i> <i>Rold</i> <i>Rold</i> <i>Rold</i> <i>Rold</i> <i>Rold</i> <i>Rold</i> <i>Rold</i> <i>Rold</i> <i>Rold</i> <i>Rold</i> <i>Rold</i> <i>Rold</i> <i>Rold</i> <i>Rold</i> <i>Rold</i> <i>Rold</i> <i>Rold</i> <i>Rold</i> <i>Rold</i> <i>Rold</i>	ING I FILTE NO. leanup Ac OIRT D VT J EL WA Ig Prevailing	CHER CLION TR CHAS CLAR GREZ dy Loa	PRESS ID TO aken** <i>NEMORE</i> <i>YAR D</i> <i>PREAD</i> ing m Clay Derature, F	PALEO FAI O FAI VEXT Urbar Ro Trecipitat	<i>DM</i> <i>TO</i> <i>PROC</i> n xcky	<i>SP1.</i> <i>SP</i> <i>IR</i> <i>CE.S.</i> Ot Wt	ILLA ON S S A ther KEN et	E D SE PSNG REA: NOTE	EA HRE E	ONTO A AN DISPOS	₽ ₽₽ ₽₽ ₽₽ ₽₽ ₽₽	82		
Describe Cause of DEA FILT CASET CA GUR RONDING Describe Area Al GRAVEL AM DE/OSITED FRESE DIRT Description of A Surface Condition Describe General	of Problem ar <i>ER</i> Hous <i>AUSING</i> <i>G G Rold</i> <i>G Rold</i> <i>Rold</i> <i>G Rold</i> <i>G Rold</i> <i>Rold</i> <i>G Rold</i> <i>Rold</i> <i>Rold</i> <i>Rold</i> <i>Rold</i> <i>Rold</i> <i>Rold</i> <i>Rold</i> <i>Rold</i> <i>Rold</i> <i>Rold</i> <i>Rold</i> <i>Rold</i> <i>Rold</i> <i>Rold</i> <i>Rold</i> <i>Rold</i> <i>Rold</i> <i>Rold</i> <i>Rold</i> <i>Rold</i> <i>Rold</i> <i>Rold</i> <i>Rold</i> <i>Rold</i> <i>Rold</i> <i>Rold</i> <i>Rold</i> <i>Rold</i> <i>Rold</i> <i>Rold</i> <i>Rold</i> <i>Rold</i> <i>Rold</i> <i>Rold</i> <i>Rold</i> <i>Rold</i> <i>Rold</i> <i>Rold</i> <i>Rold</i> <i>Rold</i> <i>Rold</i> <i>Rold</i> <i>Rold</i> <i>Rold</i> <i>Rold</i> <i>Rold</i> <i>Rold</i> <i>Rold</i> <i>Rold</i> <i>Rold</i> <i>Rold</i> <i>Rold</i> <i>Rold</i> <i>Rold</i> <i>Rold</i> <i>Rold</i> <i>Rold</i> <i>Rold</i> <i>Rold</i> <i>Rold</i> <i>Rold</i> <i>Rold</i> <i>Rold</i> <i>Rold</i> <i>Rold</i> <i>Rold</i> <i>Rold</i> <i>Rold</i> <i>Rold</i> <i>Rold</i> <i>Rold</i> <i>Rold</i> <i>Rold</i> <i>Rold</i> <i>Rold</i> <i>Rold</i> <i>Rold</i> <i>Rold</i> <i>Rold</i> <i>Rold</i> <i>Rold</i> <i>Rold</i> <i>Rold</i> <i>Rold</i> <i>Rold</i> <i>Rold</i> <i>Rold</i> <i>Rold</i> <i>Rold</i> <i>Rold</i> <i>Rold</i> <i>Rold</i> <i>Rold</i> <i>Rold</i> <i>Rold</i> <i>Rold</i> <i>Rold</i> <i>Rold</i> <i>Rold</i> <i>Rold</i> <i>Rold</i> <i>Rold</i> <i>Rold</i> <i>Rold</i> <i>Rold</i> <i>Rold</i> <i>Rold</i>	ING I FILTE NO. leanup Ac OIRT D VT J EL WA Ig Prevailing	CHER CLION TR CHAS CLAR GREZ dy Loa	PRESS ID TO aken** <i>NEMORE</i> <i>YAR D</i> <i>PREAD</i> ing m Clay Derature, F	VEXT IN Ro	<i>DM</i> <i>TO</i> <i>PROC</i> n xcky	<i>SP1.</i> <i>SP</i> <i>IR</i> <i>CE.S.</i> Ot Wt	ILLA ON S S A ther KEN et	E D SE PSNG REA: NOTE	EA HRE E	ONTO A AN DISPOS	₽ ₽₽ ₽₽ ₽₽ ₽₽ ₽₽	82		
Describe Cause C DEA FILT CASET CA GUR ROND IN Describe Area A GRAVEL A DE/OSITED FRESL DIRT Description of A Surface Condition Describe General	of Problem ar <i>ER</i> Hous <i>AUSING</i> <i>G G Rold</i> <i>G Rold</i> <i>Rold</i> <i>G Rold</i> <i>G Rold</i> <i>Rold</i> <i>G Rold</i> <i>Rold</i> <i>Rold</i> <i>Rold</i> <i>Rold</i> <i>Rold</i> <i>Rold</i> <i>Rold</i> <i>Rold</i> <i>Rold</i> <i>Rold</i> <i>Rold</i> <i>Rold</i> <i>Rold</i> <i>Rold</i> <i>Rold</i> <i>Rold</i> <i>Rold</i> <i>Rold</i> <i>Rold</i> <i>Rold</i> <i>Rold</i> <i>Rold</i> <i>Rold</i> <i>Rold</i> <i>Rold</i> <i>Rold</i> <i>Rold</i> <i>Rold</i> <i>Rold</i> <i>Rold</i> <i>Rold</i> <i>Rold</i> <i>Rold</i> <i>Rold</i> <i>Rold</i> <i>Rold</i> <i>Rold</i> <i>Rold</i> <i>Rold</i> <i>Rold</i> <i>Rold</i> <i>Rold</i> <i>Rold</i> <i>Rold</i> <i>Rold</i> <i>Rold</i> <i>Rold</i> <i>Rold</i> <i>Rold</i> <i>Rold</i> <i>Rold</i> <i>Rold</i> <i>Rold</i> <i>Rold</i> <i>Rold</i> <i>Rold</i> <i>Rold</i> <i>Rold</i> <i>Rold</i> <i>Rold</i> <i>Rold</i> <i>Rold</i> <i>Rold</i> <i>Rold</i> <i>Rold</i> <i>Rold</i> <i>Rold</i> <i>Rold</i> <i>Rold</i> <i>Rold</i> <i>Rold</i> <i>Rold</i> <i>Rold</i> <i>Rold</i> <i>Rold</i> <i>Rold</i> <i>Rold</i> <i>Rold</i> <i>Rold</i> <i>Rold</i> <i>Rold</i> <i>Rold</i> <i>Rold</i> <i>Rold</i> <i>Rold</i> <i>Rold</i> <i>Rold</i> <i>Rold</i> <i>Rold</i> <i>Rold</i> <i>Rold</i> <i>Rold</i> <i>Rold</i> <i>Rold</i> <i>Rold</i> <i>Rold</i> <i>Rold</i> <i>Rold</i> <i>Rold</i> <i>Rold</i> <i>Rold</i> <i>Rold</i> <i>Rold</i> <i>Rold</i> <i>Rold</i> <i>Rold</i> <i>Rold</i>	ING I FILTE NO. leanup Ac OIRT D VT J EL WA Ig Prevailing	CHER CLION TR CHAS CLAR GREZ dy Loa	PRESS ID TO aken** <i>NEMORE</i> <i>YAR D</i> <i>PREAD</i> ing m Clay Derature, F	PALEO FAI O FAI VEXT Urbar Ro Trecipitat	<i>DM</i> <i>TO</i> <i>PROC</i> n xcky	<i>SP1.</i> <i>SP</i> <i>IR</i> <i>CE.S.</i> Ot Wt	ILLA ON S S A ther KEN et	E D SE PSNG REA: NOTE	EA HRE E	ONTO A AN DISPOS	₽ ₽₽ ₽₽ ₽₽ ₽₽ ₽₽	82		
Describe Cause of DEA FILT CASET CA GUR ROND IN Describe Area A GRAVEL A DEPOSITED FRESA DIR Description of A Surface Condition Describe General ZERO PRE	of Problem an ER Hous AUSING G $GROMFor Correct of the the the the the the the the the the$	FILTE FILTE NO. leanup Ac DIRT J. NT J. EL WA ng San Prevailing N 8	Crition Te Crition Te CrAS CrAS CrAS Graz dy Loa Graz dy Loa	PRESS ID TO aken AEMORE YAR D PREAD ing m Clay Derature, P	VED FAI FAI OFR NEXT Urbar Ro Precipitat	72 70 <u>PROC</u> n xcky tion, E	SPI SR IR OT UN Etc.) **	141N 144A ON S S Ather ^e REA	в () З.Е., Вло КЕА: ОТЕ О	PEA ARE PE	ONTO A AN DISPOS	D AL , inow	82		
Describe Cause of DEA FILT CASET CA GUR ROND IN Describe Area A GRAVEL A DEPOSITED FRESA DIR Description of A Surface Condition Describe General ZERO PRE	of Problem an ER Hous AUSING G $GROMFor Correct of the the the the the the the the the the$	FILTE FILTE NO. leanup Ac DIRT J. NT J. EL WA ng San Prevailing N 8	Crition Te Crition Te CrAS CrAS CrAS Graz dy Loa Graz dy Loa	PRESS ID TO aken AEMORE YAR D PREAD ing m Clay Derature, P	VED FAI FAI OFR NEXT Urbar Ro Precipitat	72 70 <u>PROC</u> n xcky tion, E	SPI SR IR OT UN Etc.) **	141N 144A ON S S Ather ^e REA	в () З.Е., Вло КЕА: ОТЕ О	PEA ARE PE	ONTO A AN DISPOS	D AL , inow	82		
Describe Cause C DEA FILT CASET CA GUR ROND IN Describe Area A GRAVEL A DE/OSITED FRESL DIRT Description of A Surface Condition Describe General	of Problem an ER Hous AUSING G $GROMFor Correct of the the the the the the the the the the$	FILTE FILTE NO. leanup Ac DIRT J. NT J. EL WA ng San Prevailing N 8	Crition Te Crition Te CrAS CrAS CrAS Graz dy Loa Graz dy Loa	PRESS ID TO aken AEMORE YAR D PREAD ing m Clay Derature, P	VED FAI FAI OFR NEXT Urbar Ro Precipitat	72 70 <u>PROC</u> n xcky tion, E	SPI SR IR OT UN Etc.) **	141N 144A ON S S Ather ^e REA	в () З.Е., Вло КЕА: ОТЕ О	PEA ARE PE	ONTO A AN DISPOS	D AL , inow	82		
Describe Cause of DEA FILT CASET CA GUR ROND IN Describe Area Al GRAVEL AM DE/OSITED FRESA DIR Description of A Surface Condition Describe Genera ZERO PRE	of Problem ar ER Hous AuSINA G $GROMFor Correct and Correct SINPLAT \in GRAMT \in GRAMT \in CIPITATIONThat the Info$	ING I FILTE NO. leanup Ac OIRT D VT J EL WA Ig Y San Prevailing N San Prevailing N San Prevailing	Crition Ta Crition Ta CrAS CAR CrAS CRAS C	PRESS ID TO aken AEMORE YAR D PREAD ing m Clay Derature, P C s True and	PALEO FAL FAL FAL FAL VEXT Urbar Fo Precipitat	<i>PROC</i> <i>PROC</i> <i>n</i> tion, E <i>s</i> ete to	SPI SPI SPI SPI SPI SPI SPI SPI SPI SPI	est of N	в () <i>E E ,</i> <i>RE A</i> . 107 <i>E</i> О	ARE ARE	ON TO A AN DIS POS	D AL , inow	82		
Describe Cause of DEA FILT CASET CA GUR ROND IN Describe Area Al GRAVEL AM DE/OSITED FRESA DIR Description of A Surface Condition Describe Genera ZERO PRE	of Problem an ER Hous AUSING G $GROMFor Correct of the the the the the the the the the the$	ING I FILTE NO. leanup Ac OIRT D VT J EL WA Ig Y San Prevailing N San Prevailing N San Prevailing	Crition Ta Crition Ta CrAS CAR CrAS CRAS C	PRESS ID TO aken AEMORE YAR D PREAD ing m Clay Derature, P C s True and	VED FAI FAI OFR NEXT Urbar Ro Precipitat	<i>D</i> <i>D</i> <i>D</i> <i>D</i> <i>D</i> <i>D</i> <i>D</i> <i>D</i> <i>D</i> <i>D</i>	SPI SPI SPI JAC CESC OT OT TRA	CLIN CLIN CLIN CON 5 S A ther KEN et est of h	в () <i>E E ,</i> <i>RE A</i> . 107 <i>E</i> О	ARE ARE	ON TO A AN DIS POS	D AL , inow	82		

.....

Sunterra GAS PROCESSING COMPANY P.O. BOX 1869 BLOOMFIELD, NM 87413 (505) 632-8033

OIL CONSERVATION DIVISION RECEIVED

Sector Bar

'89 DEC 6 AM 8 25

December 4, 1989

Mr. Roger Anderson Dil Conservation Division Energy, Minerals and Natural Resources Department P.D. Box 2088 Santa Fe, NM 87501

Re: Wastewater Pond Closure Plan, Kutz Plants Ponds #1 & #2

Dear Mr. Anderson:

This letter is to inform you of the closing of both ponds at the Kutz Plants site. Both ponds were closed in accordance with O.C.D. guidelines as indicated in the Kutz Plant Liquid Discharge Plan.

Pond #2 was closed December 1, 1989 and Pond #1 was closed September 1, 1989. We look forward to your inspection at your convenience. We also would like to thank you for your assistance in making Sunterra an environmentally safe site.

Sincerely,

J.D. Barnett Plant Manager

JDB:j

cc: G. Crawford

STATE OF NEW MEXICO



ENERGY, MINERALS AND NATURAL RESOURCES DEPARTMENT

OIL CONSERVATION DIVISION

GARREY CARRUTHERS GOVERNOR

POST OFFICE BOX 2088 STATE LAND OFFICE BUILDING SANTA FE, NEW MEXICO 87504 (505) 827-5800

September 26, 1989

CERTIFIED MAIL RETURN RECEIPT NO. P-106-675-121

Mr. Glenn Crawford SUNTERRA GAS PROCESSING CO. P. O. Box 1869 Bloomfield, New Mexico 87413

RE: Closure Plan Evaporation Pond #2 Kutz Gas Plant

Dear Mr. Crawford:

The Oil Conservation Division (OCD) has received your letter dated September 8, 1989, containing the EP Toxicity results from samples obtained at the bottom of pond #2 at the Kutz Gas Plant. The analyses were required in the OCD letter of May 15, 1989, and before final pond closure could be approved.

The results for selected parameters were all below the maximum allowable limits, therefore the closure of Pond #2 is approved by the method in your March 23, 1989 proposed closure plan. Notification of the OCD is required when closure is complete.

If you have any questions, please do not hesitate to call me at (505) 827-5884.

Sincerely,

Loge


Rogér C. Anderson Environmental Engineer

RCA/sl

cc: OCD Aztec Öffice

Sunterra GAS PROCESSING COMPANY P.O. BOX 1869 BLOOMFIELD, NM 87413 (505) 632-8033

September 8, 1989



Mr. Roger Anderson Oil Conservation Division Energy, Minerals and Natural Resources Department P.O. Box 2088 Santa Fe N.M. 87501

Re: Kutz Plant-EP Toxicity Results Pond #2

Dear Mr. Anderson:

Enclosed are the results of five samples run on the soil in the bottom of Pond #2 at the Kutz Plants for specified Metals and PCB'S in accordance with EPA SW 846.

Once you have had a chance to review them please call. I am also enclosing the name and number of my immediate superior.

Sincerely,

Glenn Crawford, Operations Supervisor Sunterra Gas Processing Co.

(505) 632-8033 Ext. 36 Zen Cu or

David Sanders, Operations Manager (505) 632-8033 Ext.40

and & Sanders

🗠 Inter Mountain Laboratories, Inc.

CLIENT: Sunterra DATE REPORTED: 08/29/89 DATE RECEIVED: 08/08/89 LAB NO: F1934 DATE COLLECTED: 08/08/89 EP Tox Leachate: Trace metals (Dissolved Concentration), mg/l Barium..... <0.5 Cadmium.... 0.002 Silver.... <0.01 Trace metals (Total Concentration), mg/l Analysis Requested: Pesticides/PCBs in soil. Parameter Concentration Units _____ ____ Arochlor 1016 ND (30) ug/kg Arochlor 1221 ND (30)ug/kg ND (30)Arochlor 1232 ug/kg Arochlor 1242 ND (30)ug/kg Arochlor 1248 ND (30) ug/kg Arochior 1254 ND (30) ug/kg Arochlor 1260 ND (30) ug/kg Method: 8080 Organochlorine Pesticides and PCBs, SW-846, USEPA (1982). (Detection limit in parenthesis.) ND - Parameter not detected at the stated detection limit. Note: Increased detection limits reflect matrix interference. C. Neal Schaeffer Senior Chemist SAMPLE #1 POND 2 INLET

🗠 Inter Mountain Laboratories, Inc.

DATE REPORTED: CLIENT: Sunterra 08/29/89 DATE RECEIVED: 08/08/89 LAB NO: F1735 DATE COLLECTED: 08/08/89 EP Tox Leachate: Trace metals (Dissolved Concentration), mg/1 Arsenic..... 0.010 Lead..... <0.02 Barium.... 0.9 Cadmium.... 0.002 Silver.... <0.01 Selenium..... <0.005 Trace metals (Total Concentration), mg/! Analysis Requested: Pesticides/PCBs in soil. Parameter Concentration Units _ __ __ __ __ __ __ ____ _ _ _ _ _ _ _ _ _ _ _ _ Arochlor 1016 ND (30) ug/kg Arochlor 1221 ND (30)ug/kg Arochlor 1232 ND (30) ug/kg Arochlor 1242 ND (30)ug/kg Arochlor 1248 ND (30) ug/kg Arochlor 1254 ND (30) ug/kg Arochlor 1260 ND (30) ug/kg Method: 8080 Organochlorine Pesticides and PCBs, SW-846, USEPA (1982). (Detection limit in parenthesis.) ND - Parameter not detected at the stated detection limit. Note: Increased detection limits reflect matrix interference. C. Neal Schaeffer Senior Chemist SAMPLE #2 100' DUE SOUTH OF NORTH BERM

CLIENT: Sunterra DATE REPORTED: D8/29/89 DATE RECEIVED: 08/08/89 DATE COLLECTED: 08/08/89 LAB NO: F1936 EP Tox Leachate: Trace metals (Dissolved Concentration), mg/l Lead.... <0.02 Barium.... <0.5 Silver.... <0.01 Trace metals (Total Concentration), mg/l Analysis Requested: Pesticides/PCBs in soil. Parameter Concentration Units _____ -----Arochlor 1016 ND (30) ug/kg Arochlor 1221 ND (30) ug/kg Arochlor 1232 (JC) (ND ug/kg Arochlor 1242 ND (30) ug/kg Arochlor 1248 ND (30) ug/kg Arochlor 1254 ND (30) ug/kg ND (30) Arochlor 1260 ug/kg Method: 8080 Organochlurine Pesticides and PCBs, SW-846, USEPA (1982). (Detection limit in parenthesis.) ND - Parameter not detected at the stated detection limit. Note: Increased detection limits reflect matrix interference. C. Neal Schaefter Senior Chemist SAMPLE #3 100' DUE WEST OF EAST BERM

Inter Mountain Laboratories, Inc.

🗠 Inter Mountain Laboratories, Inc.

CLIENT:	Sunterra	DATE REPORTED:	08/29/89
LAB NO:	F1937	DATE RECEIVED: DATE COLLECTED:	08/08/89 08/08/89
EP Tox L	eachate: Trace metals (Dissolved Co Arsenic <0.005 Barium 2.8 Cadmium 0.005 Trace metals (Total Concen Chromium 0.23	Lead Mercury. Silver Selenium tration), mg/l	
Analysis	Requested: Pesticides/PCB Parameter	s in soi!. Concentration	Units
	Arochlor 1016 Arochlor 1221 Arochlor 1232 Arochlor 1242 Arochlor 1248 Arochlor 1254 Arochlor 1260 Method:	ND (30) ND (30) ND (30) ND (30) ND (30) ND (30) ND (30) ND (30)	ug/kg ug/kg ug/kg ug/kg ug/kg ug/kg
	8080 Organochlorine Pes USEPA (1982). (Detection limit in parent		SW-846,
	ND - Parameter not detecte		tection limit.
	Note: Increased detection	limits reflect ma C. Neal Schaeffer Senior Chemist	trix interference.
	SAMPLE #4 POND DEEPEST POINT		

≫·Inter•Mountain Laboratories, Inc.

CLIENT:	Sunterra	DATE REPORTED:	08/29/89
LAB NO:	F1938	DATE RECEIVED: DATE COLLECTED:	08/08/89 08/08/89
EP Tox L	eachate: Trace metals (Dissolved Co Arsenic	Lead Mercury. Silver Selenium tration), mg/l	0.03
Analysis	Requested: Pesticides/PCB Parameter	s in soil. Concentration	Units
	Arochior 1016 Arochior 1221 Arochior 1232 Arochior 1242 Arochior 1248 Arochior 1254 Arochior 1260 Method: 8080 Organochiorine Pes USEPA (1982). (Detection limit in parent ND - Parameter not detecte Note: Increased detection	ND (30) ND (30) ND (30) ND (30) ND (30) ND (30) ND (30) ticides and PCBs, hesis.) d at the stated de	ug/kg ug/kg ug/kg ug/kg ug/kg ug/kg ug/kg SW-846,
	SAMPLE #5 50' FROM SOUTH BERM	C. Neal Schaeffer Senior Chemist (OVERFLOW)	-

Anterra Gas PROCESSING COMPANY BLOOMFIELD, NM 87413 • (505) 632-8033 P.O. BOX 1869

June 26, 1989

Mr. William J. LeMay, Director Oil Conservation Division Energy, Minerals and Natural Resources Department P.O. Box 2088 Santa Fe NM, 87501

Re: Kutz Plant-Evaporation Pond In Service

Dear Mr. LeMay:

The double lined pond, approved by your office, has been placed in service at our Kutz Plant. The pond was placed in service on June 19, 1989.

Pond 1 has been closed and backfilled. Minor regrade work needs to be completed after Pond 2 has been closed. We are waiting until Pond 2 has dried sufficiently enough that soil samples can be taken. The results will be forwarded to your office and approval by your office obtained before backfilling and closure of Pond 2 is completed.

If further information is required, please advise.

Sincerely,

∜ohn Renner Executive Vice President

LEUSUVED

JUN 28 1989

OIL CONSERVATION DIV. SANTA FE STATE OF NEW MEXICO



ENERGY, MINERALS AND NATURAL RESOURCES DEPARTMENT

OIL CONSERVATION DIVISION

GARREY CARRUTHERS GOVERNOR POST OFFICE BOX 2088 STATE LAND OFFICE BUILDING SANTA FE, NEW MEXICO 87504 (505) 827-5800

June 12, 1989

CERTIFIED MAIL RETURN RECEIPT NO. P-106-675-167

Mr. Gary Jordan SUNTERRA GAS PROCESSING COMPANY P. O. Box 1869 Bloomfield, New Mexico 87413

RE: Evaporation Pond Design Discharge Plan GW-45 Kutz Plant

Dear Mr. Jordan:

The Oil Conservation Division (OCD) has received your proposal dated June 7, 1989 for the design change for the new evaporation pond at the Kutz Plant. Based on the drawings and information submitted the design is sufficient to protect ground water and the environment and is approved for installation.

Please be advised that this approval does not relieve you of liability should your operation result in actual pollution of the environment which may be actionable under other laws and/or regulations.

If you have any questions, please do not hesitate to call me at (505) 827-5884.

Sincerely,

Koger

Roger C. Anderson Environmental Engineer

RCA/sl

cc: OCD Aztec Office

unterra Gas processing company P.O. BOX 1869 • BLOOMFIELD, NM 87413 • (505) 632-8033

June 7, 1989

Mr. William J. LeMay, Director Oil Conservation Division Energy, Minerals and Natural Resources Department P.O. Box 2088 Santa Fe NM, 87501

Re: Kutz Plant-Evaporation Pond Design Changes

Dear Mr. LeMay:

Enclosed are two copies of proposed changes to the design of the new evaporation pond at the Kutz Plant. The major changes are that the gravel drain between the two liners has been replaced with a geotextile fabric which will be able to transmit approximately 150 gallons per minute of water under a hydrostatic head, on the top liner, of ten feet of water. Also a trench is proposed in the bottom of the new pond which will serve as the leak detection system.

Also enclosed are samples of the top XR-5 liner with specifications, the bottom PVC liner, the geotextile to be used between the liners and its specifications.

If further information is required, please advise.

Sincerel ordan

RECEIVED

JUN - 8 1989

OIL CONSERVATION DIV. SANTA FE



ENERGY, MINERALS AND NATURAL RESOURCES DEPARTMENT

OIL CONSERVATION DIVISION



GARREY CARRUTHERS

POST OFFICE BOX 2089 STATE LAND OFFICE BUILDING SANTA FE. NEW MEXICO 87504 (505) 827-5800

May 15, 1989

CERTIFIED MAIL RETURN RECEIPT NO. P-106 675 052

Mr. Ron Grossarth, Vice President SUNTERRA GAS PROCESSING COMPANY P. O. Box 1869 Bloomfield, New Mexico 87413

RE: Wastewater Pond Closure Plan, Kutz Gas Plant

Dear Mr. Grossarth:

The Oil Conservation Division (OCD) has received the EP toxicity results for Pond #1 that were requested in the OCD letter of April 24, 1989. The analysis was required before final pond closure could be approved.

The analytical results for selected parameters were all below the maximum allowable limits, therefore the closure of pond #1 is approved by the method stated in your March 23, 1989 proposed closure plan. Notification of the OCD is required when the closure is complete. This approval is for the closure of pond #1 only. Prior to closure of Pond #2 the sludges and/or soils in the bottom of the pond must be sampled in the same way as Pond #1. The results shall be submitted to the OCD for evaluation before Pond #2 closure can be approved.

If you have any questions, please do not hesitate to call me at (505) 827-5884.

Sincerely,

Rogér C. Anderson Environmental Engineer

RCA/sl

cc: OCD Aztec Office Gary Jordan - Sunbelt Mining - Albquerque

unterra Gas PROCESSING COMPANY P.O. BOX 1869 • BLOOMFIELD, NM 87413 • (505) 632-8033

May 10, 1989

Mr. Roger Anderson Oil Conservation Division Energy, Minerals and Natural Resources Department P.O. Box 2088 Santa Fe NM, 87501

Re: Kutz Plant-EP Toxicity Results Pond #1

Dear Mr. Anderson:

Enclosed are the results of five samples run on the soils in the bottom of Pond #1 at the Kutz Plant for PCB's. The samples were taken by IML Laboratories and analyzed by them in accordance with EPA SW 846. The analyses were performed at your request in a letter dated April 24, 1989.

Once you have had a chance to review the attached please call.

Sincerely Jordan



Client:

1 . š

ļ

2506 West Main Street Farmington, New Mexico 87401 Tel. (505) 326-4737

Report Date: 05/04/89

Sample ID:Site #1Date Sampled:04/26/89Laboratory Numper:F1332Date Received:04/26/89Analysis Requested:DC3'sDate Extracted:04/28/89Sample Matrix:SoilDate Analyzed:05/02/89Preservative:CoolCondition:Det.

Sunterra Gas Co.

Parameter	Concentration	Limit	Units
PCB-1016	ND	50.0	ug/kg
PCB-1221	ND	50.0	ug/kg
PCB-1232	. ND	50.0	ug/kg
PCB-1242	ND	50.0	ug/kg
PCB-1248	ND	50.0	ug/kg
PCB-1254	ND	50.0	ug/kg
PCB-1260	ND	50.0	ug/kg

Extraction: Method 3050, Sonication Extraction. Analysis: Method 608, Organochlorine Pesticides and PCBs, Methods for Organic Chemical Analysis of Municipal and Industrial Wastewater, USEPA, (Oct. 1984).

ND - Parameter not detected at the stated detection limit.

Comments:

Jack M./ Morgan Senior Organic Chemist

MAY 9 1989

i.



Report Date: 05/04/89

Client: Sunterra Gas Co.

Site #2 Date Sampled: 04/26/89 Sample ID: Laboratory Number: E1333 Date Received: 04/26/89 Date Extracted:04/22/89 Analysis Requested: PC3's Sample Matrix: Soil Date Analyzed: 05/02/89 Preservative: Cool Condition: Good Det.

Parameter	Concentration	Limit	Units
PCB-1016	ND	50.0	ug/kg
PCB-1221	ND	50.0	ug/kg
PCB-1232	ND	50.0	ug/kg
PCB-1242	ND	50.0	ug/kg
PCB-1248	ND	50.0	ug/kg
PCB-1254	ND	50.0	ug/kg
PCB-1260	ND	50.0	ug/kg

Extraction: Method 3050, Sonication Extraction. Analysis: Method 608, Organochlorine Pesticides and PCBs, Methods for Organic Chemical Analysis of Municipal and Industrial Wastewater, USEPA, (Oct. 1984).

ND - Parameter not detected at the stated detection limit.

Comments:

Zack M. Morgan Senior Organic Chemist



Report Date: 05/04/89

Client: Sunterra Gas Co. Sample ID: Date Sampled: 04/26/89 Site #3 Laboratory Number: F1334 Date Received: 04/26/89 Analysis Requested: PCB's Date Extracted:04/28/89 Sample Matrix: Date Analyzed: 05/02/89 Soil Preservative: Cool Condition: Good Det.

Parameter	Concentration	Limit	Units
PCB-1016	ND	50.0	ug/kg
PCB-1221	ND	50.0	ug/kg
PCB-1232	ND	50.0	ug/kg
PCB-1242	ND	50.0	ug/kg
PCB-1248	ND	50.0	ug/kg
PCB-1254	ND	50.0	ug/kg
PCB-1260	ND	50.0	ug/kg

Extraction: Method 3050, Sonication Extraction. Analysis: Method 608, Organochlorine Pesticides and PCBs, Methods for Organic Chemical Analysis of Municipal and Industrial Wastewater, USEPA, (Oct. 1984).

ND - Parameter not detected at the stated detection limit.

Comments:

Jack M. Morgan Senior Organic Chemist



Report Date: 05/04/89

Client: Sunterra Gas Co. Sample ID: Site #4 Date Sampled: 04/26/89 Laboratory Number: F1335 Date Received: 04/26/89 Analysis Requested: PCB's Date Extracted:04/28/89 Sample Matrix: Soil Date Analyzed: 05/02/89 Preservative: Cool Condition: Good Det.

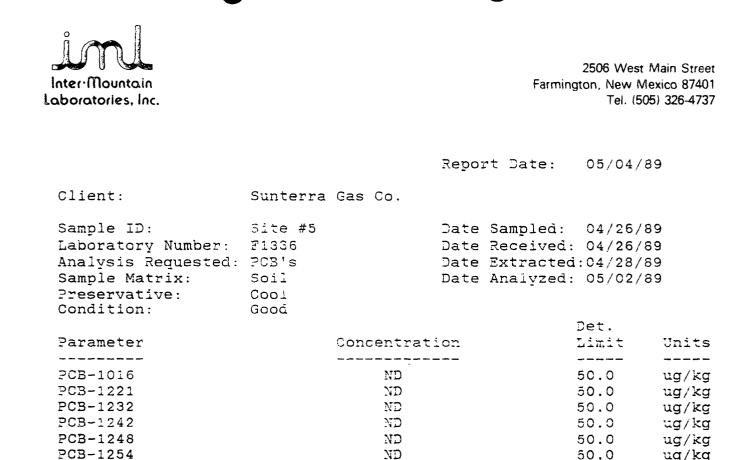
Parameter	Concentration	Limit	Units
PCB-1016	ND	50.0	ug/kg
PCB-1221	ND	50.0	ug/kg
PCB-1232	ND	50.0	ug/kg
PCB-1242	ND	50.0	ug/kg
PCB-1248	ND	50.0	ug/kg
PCB-1254	ND	50.0	ug/kg
PCB-1260	ND	50.0	ug/kg

Extraction: Method 3050, Sonication Extraction. Analysis: Method 608, Organochlorine Pesticides and PCBs, Methods for Organic Chemical Analysis of Municipal and Industrial Wastewater, USEPA, (Oct. 1984).

ND - Parameter not detected at the stated detection limit.

Comments:

Jack M. Morgan Senior Organic Chemist



Extraction: Method 3050, Sonication Extraction. Method 608, Organochlorine Pesticides and PCBs, Methods for Analysis: Organic Chemical Analysis of Municipal and Industrial Wastewater, USEPA, (Oct. 1984).

ND

ND

50.0

50.0

ug/kg

ug/kg

ND - Parameter not detected at the stated detection limit.

Comments:

PCB-1260

~ · ; à

Jack M/ Morgan Senior Organic Chemist

Inter Mountain Laboratories, Inc.

:,

2506 West Main Street Farmington, New Mexico 87401 Tel. (505) 326-4737

Glenn Crawford Sunterra Gas Processing Company Bloomfield, NM 87413

May 10, 1989

Dear Glenn:

Enclosed please find the results of the EP Leachate Arsenic analysis we perfomed on the two soil samples we collected May 4, 1989. Please notice the revised "Maximum Allowable Limit" for arsenic; the limit is 5.0 mg/1, not 1.0 as was previously reported. Please let us know if we can be of further service.

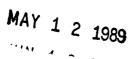
Sincerely, vil n. K.

April V. Gil Senior Geologist

Enclosures



SANTA FE





SUNTERRA GAS PROCESSING COMPANY County Road 4980 #191 Bloomfield, NM 87413

Analysis: EP Toxicity Inorganics

May 10, 1989

Sample Identification: #1;150' SSW of Existing pond, 1' down Laboratory Number: F-1352

Date Received: 05/04/1989 Date Sampled: 05/04/1989

PARAMETER	RESULT (mg/1)	MAXIMUM ALLOWABLE LIMIT	METHOD
Arsenic	1.51	5.0	6010
Barium	NA		
Cadmium	NA		
Chromium	NA		
Lead	NA		
Mercury	NA		
Selenium	NA		
Silver	NA		

NA - not analyzed.

Extraction Method: Method 1310, "Extraction Procedure Toxicity Test Method and Structural Integrity Test." Reference: SW 846, USEPA, (1986).

Approved by:

April V. Gil Senior Geologist



1

2506 West Main Street Farmington, New Mexico 87401 Tel. (505) 326-4737

SUNTERRA GAS PROCESSING COMPANY County Road 4980 #191 Bloomfield, NM 87413

Analysis: EP Toxicity Inorganics

Sample Identification: #1; 200' NW of Salvage yard, 1' down Laboratory Number: F-1351

 Date Received:
 05/04/1989

 Date Sampled:
 05/04/1989

		MAXIMUM	
PARAMETER	RESULT	ALLOWABLE	METHOD
	(mg/1)	LEVEL	
Arsenic	0.79	5.0	6010
Barium	NA		
Cadmium	NA		
Chromium	NA		
Lead	NA		
Mercury	NA		
Selenium	NA		
Silver	NA		

NA - not analyzed.

Extraction method: Method 1310, "Extraction Procedure Toxicity Test Method and Structural Integrity Test." Reference: SW 846, USEPA, (1986).

Approved by:

April V. Gil Senior Geologist



May 3, 1989

Mr. Roger Anderson Oil Conservation Division Energy, Minerals and Natural Resources Department P.O. Box 2088 Santa Fe NM, 87501

Re: Kutz Plant-EP Toxicity Results Pond #1

Dear Mr. Anderson:

Enclosed are the results of five samples run on the soils in the bottom of Pond #1 at the Kutz Plant. The samples were taken by IML Laboratories and analyzed by them in accordance with EPA SW 846. The analyses were performed at your request in a letter dated April 24, 1989. The laboratory had equipment malfunction and the results of the PCB tests have not been completed. Once the results of the PCB test are obtained, they will be forwarded to you.

Once you have had a chance to review the attached please call.

Sincerely Íordan





SUNTERRA GAS PROCESSING County Road 4980 #191 Bloomfield, NM 87413

Analysis: EP Toxicity Inorganics

Sample Identification: #1, Inlet pipe Laboratory Number: F1332

 Date Received:
 04/26/1989

 Date Sampled:
 04/26/1989

 Date Reported:
 05/01/1989

		ALLOWABLE	
PARAMETER	RESULT (mg/l)	LEVEL	METHOD
Arsenic	1.26	10 \$,D	6010
Barium	1.3	100.0	6010
Cadmium	<0.02	1.0	6010
Chromium	0.04	5.0	6010
Lead	0.07	5.0	6010
Mercury	NA	0.2	6010
Selenium	NA	1.0	6010
Silver	NA	5.0	6010

MAXIMUM

NA - not analyzed.

Extraction method: Method 1310, "Extraction Procedure Toxicity Test Method and Structural Integrity Test."

Reference: SW 846, USEPA, (1986).

Approved by:

April V. Gil Senior Geologist



SUNTERRA GAS PROCESSING County Road 4980 #191 Bloomfield, NM 87413

Analysis: EP Toxicity Inorganics

Sample Identification: #2, Pond bank Laboratory Number: F1333

 Date Received:
 04/26/1989

 Date Sampled:
 04/26/1989

 Date Reported:
 05/01/1989

		MAXIMUM Allowable	
PARAMETER	RESULT (mg/1)	LEVEL	METHOD
Arsenic	1.82	1.0 5.D	6010
Barium	0.7	100.0	6010
Cadmium	<0.02	1.0	6010
Chromium	0.02	5.0	6010
Lead	0.14	5.0	6010
Mercury	NA	0.2	6010
Selenium	NA	1.0	6010
Silver	NA	5.0	6010

NA - not analyzed.

Extraction Method: 1310, "Extraction Procedure Toxicity Test Method Test and Structural Integrity Test."

Reference: SW-846, USEPA, (1986). (1986).

Approved by:

April V. Gil Senior Geologist



SUNTERRA GAS PROCESSING County Road 4980 #191 Bloomfield, NM 87413

Analysis: EP Toxicity Inorganics

Sample Identification: #3, West pond bank Laboratory Number: F1334

Date Received: 04/26/1989 Date Sampled: 04/26/1989 Date Reported: 05/01/1989

PARAMETER	RESULT	ALLOWABLE LEVEL	METHOD
	(mg/1)		
Arsenic	0.80	5.0	6010
Barium	1.6	100.0	6010
Cadmium	<0.02	1.0	6010
Chromium	<0.02	5.0	6010
Lead	0.05	5.0	6010
Mercury	NA	0.2	6010
Selenium	NA	1.0	6010
Silver	NA	5.0	6010

MAXIMUM

NA - not analyzed.

Extraction Method: 1310, "Extraction Procedure Toxicity Test Method and Structural Integrity Test."

Reference: SW 846, USEPA, (1986).

Approved by:

April V. Gil Senior Geologist



SUNTERRA GAS PROCESSING County Road 4980 #191 Bloomfield, NM 87413

Analysis: EP Toxicity Inorganics

Sample Identification: #4, Deep pond Laboratory Number: F1335

 Date Received:
 04/26/1989

 Date Sampled:
 04/26/1989

 Date Reported:
 05/01/1989

		MAXIMUM ALLOWABLE	
PARAMETER	RESULT (mg/l)	LEVEL	METHOD
Arsenic	2.24	1 -0 5.0	6010
Barium	0.8	100.0	6010
Cadmium	<0.02	1.0	6010
Chromium	0.09	5.0	6010
Lead	0.19	5.0	6010
Mercury	NA	0.2	6010
Selenium	NA	1.0	6010
Silver	NA	5.0	6010

NA - not analyzed.

Extraction Method: 1310, "Extraction Procedure Toxicity Test Method Structural Integrity Test."

Reference: SW 846, USEPA, (1986).

Approved by:

April V. Gil Senior Geologist



SUNTERRA GAS PROCESSING County Road 4980 #191 Bloomfield, NM 87413

Analysis: EP Toxicity Inorganics

Sample Identification: #5, Old outlet Laboratory Number: F1336

 Date Received:
 04/26/1989

 Date Sampled:
 04/26/1989

 Date Reported:
 05/01/1989

	MAXIMUM	
RESULT (mg/l)	LEVEL	METHOD
2.10	±== 5.0	6010
1.0	100.0	6010
<0.02	1.0	6010
0.02	5.0	6010
0.17	5.0	6010
NA	0.2	6010
NA	1.0	6010
NA	5.0	6010
	(mg/l) 2.10 1.0 <0.02 0.02 0.17 NA NA	ALLOWABLE RESULT (mg/l) 2.10 1.0 1.0 100.0 <0.02 1.0 0.02 5.0 0.17 5.0 NA 0.2 NA 1.0

1 / X 17 T X / T X / T X /

NA - not analyzed.

Extraction method: 1310, "Extraction Procedure Toxicity Test Method and Structural Integrity Test."

Approved by:

Reference: SW-846, USEPA (1986).

April V. Gil Senior Geologist

STATE OF NEW MEXICO



ENERGY, MINERALS AND NATURAL RESOURCES DEPARTMENT

OIL CONSERVATION DIVISION

GARREY CARRUTHERS GOVERNOR

POST OFFICE 80X 2088 STATE LAND OFFICE BUILDING SANTA FE, NEW MEXICO 87504 (505) 827-5800

April 24, 1989

CERTIFIED MAIL RETURN RECEIPT NO. P-106 675 524

Mr. Ron Grossarth, Vice President SUNTERRA GAS PROCESSING COMPANY P. O. Box 1869 Bloomfield, New Mexico 87413

RE: Wastewater Pond Closure Plan Kutz Gas Plant

Dear Mr. Grossarth:

The Oil Conservation Division (OCD) has received your proposed plan, dated March 23, 1989, for the permanent closure of wastewater ponds 1 and 2 located at your Kutz Gas Processing Plant.

The physical aspects of the closure plan are approvable as submitted however, before any closure activities can begin samples of the sludge and/or soils in the bottom of the ponds must be analyzed. Each pond to be closed shall be sampled using a simple random sampling procedure as explained in EPA SW 846 Test Methods for Evaluating Solid Wastes, Volume II, Part III Chapter 9.1.1.3.1. The samples shall be analyzed for E.P. Toxicity for Lead, Chromium, Arsenic, Barium, Cadmium and PCB's. The results of the analysis shall be submitted to the OCD for evaluation before your plan can be approved.

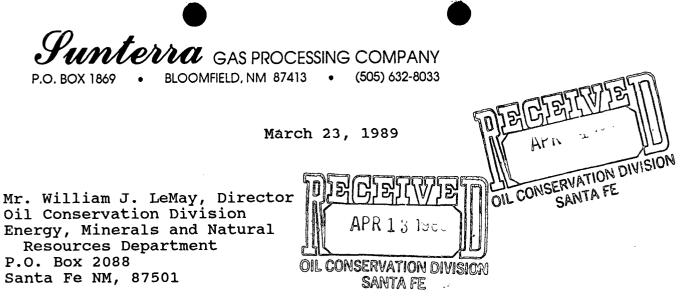
If you have any questions, please do not hesitate to call me at (505) 827-5884.

Sincerely,

Roger C. Anderson Environmental Engineer

RCA/sl

cc: OCD Aztec Office



Re: Kutz Plant-Closure Plan For Waste Water Ponds 1 and 2

Dear Mr. LeMay:

~

Enclosed is the Closure Plan to permanently take out of service ponds 1 and 2 at our Kutz Plant. This plan is being submitted in response to our commitment to you by letter dated April 7, 1988.

If further information is required, please advise.

Sincerely

Ron Grossarth Vice President and General Manager

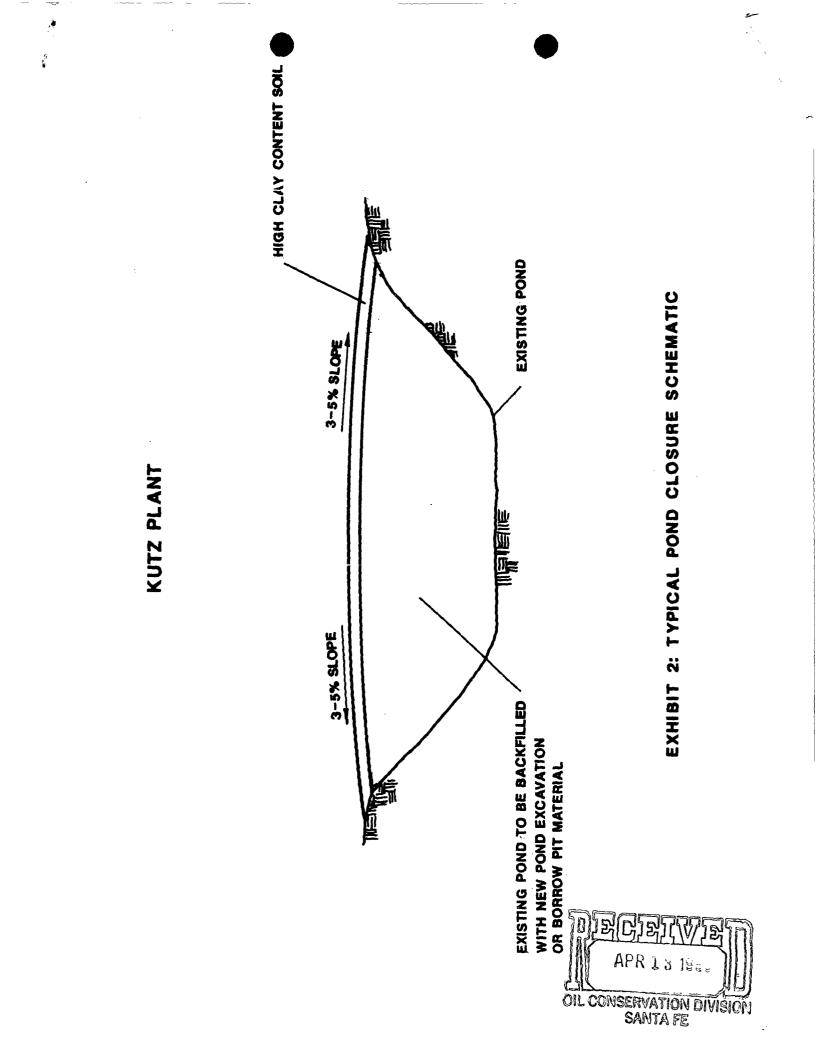
<u>SUNTERRA GAS PROCESSING COMPANY</u> <u>KUTZ PLANT</u> <u>CLOSURE PLAN FOR WASTE WATER PONDS 1 AND 2</u>

Sunterra plans to permanently close two waste water ponds (ponds 1 and 2) at the Kutz Plant site. The function of these ponds will be replaced by the installation of a single double-lined pond to be constructed at the plant site.

The location of the new pond and ponds 1 and 2 is shown on Exhibit 1. Material excavated for the new pond will be used as backfill for ponds 1 and 2. As material is excavated it will be segregated so that the high clay content soils can be used as a cap on ponds 1 and 2 to reduce infiltration by rainfall through the backfilled material. The backfilled ponds will be domed so that rainfall on the ponds will runoff and not be allowed to stand upon the backfilled area. A schematic of the final closed ponds is shown on Exhibit 2.

There may be a need for addition material to backfill the ponds depending upon the volume removed to install the new evaporation pond. A borrow area for this material, should it be needed, is shown on Exhibit 1. Any high clay content soils encountered in the borrow area will be segregated and used as the cap on the closed ponds.

In order to begin the backfill operation, the ponds must be dry enough to support heavy equipment running over them. Sunterra beleives that pond 1 can be dry by mid year (1989). Pond 2 will have to remain in service until the new evaporation pond is completed and put in service. Therefore, pond 2 will not be ready for backfill until October 1989. The complete closure will be done by November 1, 1989.





STATE OF NEW MEXICO



ENERGY, MINERALS AND NATURAL RESOURCES DEPARTMENT

OIL CONSERVATION DIVISION

GARREY CARRUTHERS GOVERNOR POST OFFICE BOX 2088 STATE LAND OFFICE BUILDING SANTA FE, NEW MEXICO 87504 (505) 827-5800

Full

November 17, 1988

CERTIFIED MAIL RETURN RECEIPT REQUESTED

Mr. Gary Jordan SUNTERRA GAS PROCESSING COMPANY P. O. Box 1869 Bloomfield, New Mexico 87413

RE: Discharge Plan GW-45 Kutz Canyon Gas Plant

Dear Mr. Jordan:

The Oil Conservation Division (OCD) has received your request, dated November 4, 1988, to change the design of the flare pond that was approved with the above referenced discharge plan. You propose to install a double-bottomed tank with leak detection in lieu of the synthetically lined leak detection system.

Pursuant to Water Quality Control Commission Regulation 3-109.F. the proposed modification to the previously approved discharge plan is hereby approved with the following condition.

1. The sides of the tank remain visable to allow sight detection of any leaks.

The requested modification to your discharge plan is not classified as a significant modification, therefore, public notice is not required,

Please be advised that the approval of this modification does not relieve you of liability should your operation result in actual pollution of surface or ground waters which may be actionable under other laws and/or regulations.

There will be no routine monitoring or reporting requirements other than those mentioned in the plan.

Please note that Section 3-104 of the regulations requires that "When a plan has been approved, discharges must be consistent with the terms and conditions of the plan." Pursuant to Sections 3-107.C. you are required to notify the director of any facility Mr. Gary Jordan November 17, 1988 ---Pagw -2-

4

expansion, production increase, or process modification that would result in any significant modification in the discharge of water contaminants.

4)

Sincerely,

William J. LeMay

}

Director J

WJL:RA:sl

cc: OCD - Aztec



November 4, 1988

Mr. Roger C. Anderson Environmental Engineer Oil Conservation Division Energy, Minerals and Natural Resources Department P.O. Box 2088 Santa Fe, NM 87504

Re: Kutz Canyon Gas Plant Waste Discharge Plan GW-45

Dear Mr. Anderson:

As discussed by telephone today, Sunterra wishes to change its design of the flare pond at the Kutz Plant. Instead of a synthetically lined leak detection system as shown in our submittal to you dated March 9, 1988, Sunterra would like to install a double-bottomed tank as shown in the attached exhibit.

I would appreciate your review of our proposal and, if you are in agreement, then Exhibit 12 in our submittal dated March 9, 1988 should be replaced with the attachment.

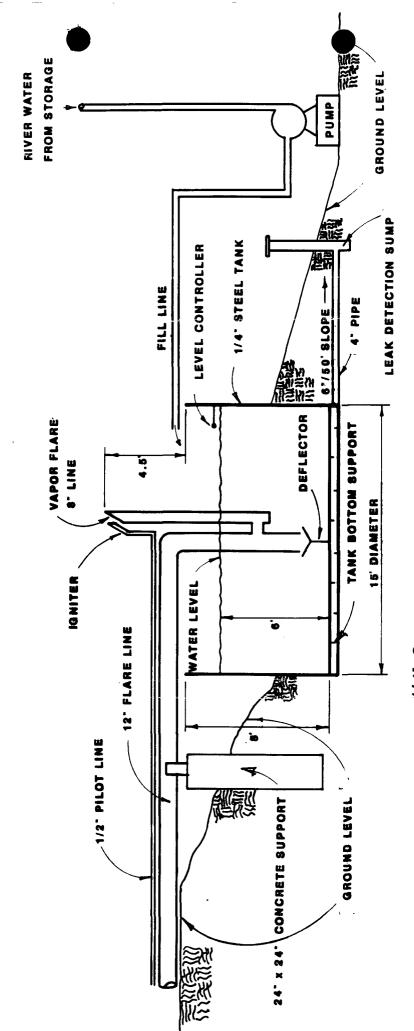
If further information is required, please advise.

Sincerely ordan

GJ/ko Attachment

EXHIBIT 12 KUTZ PLANT FLARE POND DESIGN

۳,



114" Steel Tank w/ Double Bottom Reinforced Top_ Coal Tar Epoxy Finish



STATE OF NEW MEXICO



ENERGY, MINERALS AND NATURAL RESOURCES DEPARTMENT

OIL CONSERVATION DIVISION

GARREY CARRUTHERS GOVERNOR

POST OFFICE BOX 2088 STATE LAND OFFICE BUILDING SANTA FE, NEW MEXICO 87504 (505) 827-5800

April 18, 1988

CERTIFIED MAIL RETURN RECEIPT REQUESTED

Mr. John Renner, General Manager Sunterra Gas Processing Company P. O. Box 1869 Bloomfield, New Mexico 87413

RE: Discharge Plan GW-45 Kutz Canyon Gas Plant San Juan County, New Mexico

Dear Mr. Renner:

The ground water discharge plan (GW-45) for the Sunterra Kutz Canyon Gas Plant located in the SW/4 of Section 12, NE/4 Section 13, SE/4 Section 14, Township 28 North, Range 11 West, NMPM, San Juan County, New Mexico, is hereby approved.

The approved discharge plan consists of the plan dated December 21, 1987 and materials dated March 9, 1988 and April 7, 1988 submitted as supplements to the discharge plan.

The discharge plan was submitted pursuant to Section 3-106 of the N.M Water Quality Control Commission Regulations. It is approved pursuant to Section 3-109.F., which provides for the possible future amendments of the plan. Please be advised that the approval of this plan does not relieve you of liability should your operation result in actual pollution of surface or ground waters which may be actionable under other laws and/or regulations.

There will be no routine monitoring or reporting requirements other than those contained in the plan.

Please note that Section 3-104 of the regulations requires that "when a plan has been approved, discharges must be consistent with the terms and conditions of the plan." Pursuant to Section 3-107.C., you are required to notify the Director of the OCD of any facility expansion, production increase, or process modification that would result in any significant change in discharge water quality of volume.

Pursuant to Section 3-109.G.4., this plan approval is for a period of five (5) years. This approval will expire April 15, 1993 and you should submit an application for renewal in ample time before that date.


Mr. John Renner April 18, 1988 Page 2

On behalf of the staff of the Oil Conservation Division, I wish to thank you and your staff for your cooperation during this discharge plan review.

Sincerely, William J. LeMay() Director

WJL:RA:sl

cc: OCD - Aztec Gary Jordan, Sunbelt Mining



Mr. Roger C. Anderson Environmental Engineer Oil Conservation Division Energy, Minerals and Natural Resources Department P.O. Box 2088 Santa Fe, NM 87504

Re: Kutz Canyon Gas Plant Waste Discharge Plan GW-45

Dear Mr. Anderson:

Your telephone conversation with Gary Jordan on April 7, 1988, indicated a need for Sunterra to commit to dates when planned changes are made at the Kutz Plant in conformance with our proposed discharge plan. The following time frames and additional request for information follows.

- o All proposed in-plant changes which consist of berming of pumps, oil storage areas and placement of wastewater collection boxes will be completed by December 31, 1988.
- o The proposed double lined pond and flare pond will be installed by July 1, 1989.
- o All underground wastewater lines will be tested for integrity by the in-service date of the new pond, i.e., July 1, 1989.
- o A closure plan, for existing ponds #1 and #2, will be submitted prior to the in-service date of the new pond.
- o After fire fighting sessions, where naphtha is used as fuel, a sample of the water in the fire fighting pit will be analyzed for V.O.C.

Also included as Exhibit 12 is a new design for the flare pond. The leak detection system for this new design will be routinely monitored and if any leaks are detected, we will sample the liquid detected in the sump and follow the same contingency plan as previously outlined in our March 9, 1988 submittal for the double lined pond.

I hope that these responses meet with your approval. If further information is required, please advise.

Sincerely,

Vice President and General Manager

spansa as

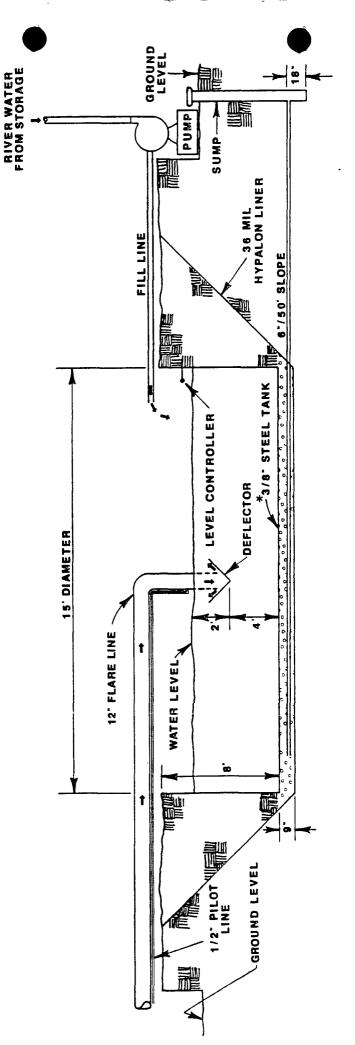
JR/scg Enclosure



~ · ·

KUTZ PLANT FLARE POND DESIGN

NOT TO SCALE



*3/8 THICK STEEL TANK IN 36 MIL HYPALON LINER WITH 4 PERFORATED P.V.C. DRAIN PIPE FOR LEAK DETECTION.