1R - 222-0

APPROVALS

YEAR(S):

CLOSED

Price, Wayne

From:

Price, Wayne

Sent:

Friday, November 16, 2001 3:26 PM

To:

'riceswd@leaco.net', 'whearth@iamerica.net'

Cc:

Sheeley, Paul; Johnson, Larry

Subject:

SWD P-25 Facility

Contacts:

Carolyn Doran Haynes


Dear Ms. Haynes:

The OCD is in receipt of the Pit Remediation and Closure Report dated January 27, 2000 for the subject facility and hereby approves of the closure report.

Please be advised that NMOCD approval of this closure plan does not relieve <u>Rice Operating Company</u> of responsibility should their closure activities have failed to adequately investigate and remediate contamination that pose a threat to ground water, surface water, human health or the environment. In addition, NMOCD approval does not relieve <u>Rice Operating Company</u> of responsibility for compliance with any other federal, state, or local laws and/or regulations.

RICE Operating Company

122 West Taylor • Hobbs, New Mexico 88240 Phone: (505)393-9174 • Fax: (505) 397-1471



CERTIFIED MAIL
RETURN RECEIPT NO. Z 577 009 528

January 27, 2000

Mr. Wayne Price State of NM Energy and Minerals Dept. Oil Conservation Division 2040 South Pacheco Street Santa Fe, NM 87505

Re: PIT REMEDIATION AND CLOSURE REPORT Emergency Overflow Pit (Permit No. H-61) Below-Ground Redwood Tank Excavation SWD P-25 Facility SE/4, Unit Letter P, Sec. 25, T18S, R37E Lea County, NM

Dear Mr. Price:

Rice Operating Company (ROC) sincerely appreciates NMOCD consideration and response concerning the closure of the emergency overflow pit and the below-ground redwood tanks that were located at the P-25 Salt Water Disposal Facility.

ROC contracted with Whole Earth Environmental of Houston, TX, to manage the environmental closure activities at the P-25 SWD Facility. A full description of the activities and laboratory results is included in this closure package. Ms. Donna Williams, of the OCD Hobbs District Office visited the site during excavation activity. Mr. Gary Wink, also of the OCD Hobbs District Office visited the site to witness the final sample procurement.

The final excavation of the tank sites and the pit resulted in TPH and BTEX levels at bottoms and on sides that are below the recommended guidelines for vadose zone impact when groundwater is less than 50' below surface.

ROC has chosen to abandon the use of this site as a disposal facility rather than replace the tanks. The SWD Well P-25 is still a viable, active well and will be held in reserve for sale or possible future use. If or when deemed necessary, ROC is prepared to conduct appropriate measures to

ROC P25 Closure Report January 27, 2000

plug and abandon the well bore. The 3-acre lease with the NM State land Office is valid for this site until September 2000.

The source of contamination is removed, the impacted soil has been excavated and removed to a permitted, commercial facility, and natural attenuation will be relied upon to remediate any hydrocarbons remaining in the vadose zone over the foreseeable future.

At this time, ROC applies for closure at this facility and submits the Pit Remediation and Closure Final Report for the P-25 SWD Facility. As always, Rice Operating Company will appreciate timely consideration in this matter.

If you have any questions, please call.

Carolyn Doran Haynes

Carolyn Doran Haynes

Operations Engineer

Enclosures: Pit Remediation and Closure Report P-25 Facility

State land Office Lease Copy Pit Inventory Permit H-61

Pit Inventory Forms

Generic Closure Work Plan for Existing Pits and Below-Grade Redwood Tanks

Photos of Site and Excavations
Maps and Analytical Data
Disposed Manifests

Disposal Manifests

Cc: KH, LBG, file,

Donna Williams OCD Hobbs District 1625 N. French Drive Hobbs, NM 88240

RICE Operating

P-25 Station Remediation Project Closure Report



Whole Earth Environmental 19606 San Gabriel Houston, Tx. 77084

RECEIVED

JAN 3 1 2000

Environmental Bureau
Oil Conservation Division



Executive Summary

Location

The site is situated approximately 1.5 miles northwest of Hwy. 208 west of Hobbs, New Mexico. The legal descriptions and geocoordinates are described on the attached plat map.

Site History

The site was used as a temporary storage station for four water disposal lines feeding a brine disposal system. The storage equipment has been made redundant by changes within the disposal system.

The main physical features at the site are one 28' diameter and one 15' diameter storage tank, a wellhead, an 8' diameter fiberglass chemical storage tank and an emergency overflow pit.

Land Use

The site is on New Mexico State Lands. The primary land use is oil and gas production. The topography is unremarkable.

Distance to Surface and Ground Water

There are no windmills, water pumps or surface waters within one mile of the facility. The vertical distance to groundwater is estimated to be between 44-55.

Remediation Detail

Approximately 2,500 cubic yards of contaminated soil was excavated and transported to J&L Landfarms in Monument, New Mexico. The side-walls and bottom of each excavated area were tested for the presence of TPH, BTEX and chlorides under the supervision of Mr. Gary Wink of the Hobbs, New Mexico office of the OCD. Soil samples were collected in accordance with WEQP-77 (enclosed). All tested

concentrations were within the OCD guidelines. The site was backfilled with fresh topsoils transported from the J&L Landfarm and graded to replicate the original site topography.

District I

1625 N. French Drive, Hobbs, NM 88240

District II

811 South First, Artesia, NM 88210

District III

1000 Rio Brazos, Aztec, NM 87410

District IV

2040 South Pacheco, Santa Fe, NM 87505

State of New Mexico Energy, Minerals & Natural Resources Department OIL CONSERVATION DIVISION 2040 South Pacheco Santa Fe, NM 87505

Submit 1 copy to Appropriate District Office and 1 copy to Santa Fe Office

PIT REMEDIATION AND CLOSURE REPORT

	·		
Operator: RICE OPERATING COMPANY Telephone: 505-393-91			
Address: 122 West Taylor, Hobbs, NM 88240			
Facility or: SWD P-25			
Well Name			
Location: Unit or Qtr/Qtr Sec SE/4 SE/4 Sec 25	T 18S R 37E County Lea		
Pit type: Emergency Overflow Pit Permit # H-61; 2-I	Below-Grade Redwood Tanks (not permitted)		
Land Type: BLM State X Fe			
Land Type. DENT State A	C		
Pit Location Pit Dimensions: length 44'	width 27' depth 3.5'		
(Attach diagram) Reference: wellhead yes	other		
	oit is 35' East and then 62' North of Wellhead P-25		
Direction from reference:Degrees	s East North of		
	West South		
Depth to Ground Water	Less than 50 feet (20 points)		
(Vertical distance from	50 feet to 99 feet (10 points)		
contaminants to seasonal	Greater than 100 feet (0 points) 20		
high water elevation of			
ground water)	•		
Wellhead Protection Area	Yes (20 points)		
(Less than 200 feet from a private	No (0 points) 0		
domestic water source, or, less than			
1000 feet from all other water sources)			
Distance to Surface Water:	Less than 200 feet (20 points)		
(Horizontal distance to perennial	200 feet to 1000 feet (10 points)		
lakes, ponds, rivers, streams, creeks, irrigation canals and ditches)	Greater than 1000 feet (0 points) 0		
	RANKING SCORE (TOTAL POINTS): 20		

Date Remediation Started: January 4, 2000 Date Completed: January 15, 2000	
Remediation Method: Excavation Yes Approx. cubic yards 2400 (Check all appropriate	
sections) Landfarmed No In-situ Bioremediation	
OtherExcavated material delivered to commercial landfarm.	
All remaining in place hydrocarbons: natural attenuation	
Remediation Location: Onsite Offsite J&L Landfarm, near Monument, NM (ie.: landfarmed onsite, name and location of offsite facility)	
General Description of Remedial Action: Cleaned and dismantled below-grade redwood tanks and concrete bases	
Excavated and disposed of highly impacted soil at the redwood sites and the overflow pit site.	
Excavation continued until bottoms and sidewalls of sites measured > 100ppm THP. Excavation was then	
backfilled with clean fill soil, surface was graded and re-seeded with natural-type vegetation.	
Test results and color photo reproductions are included in this closure package.	
Ground Water Encountered: No X Depth	
Final Pit Sample location See attached diagram. All analytical reports, CoC, etc., are	
Closure Sampling (if multiple samples, included in the accompanying closure package submitted with this report.	
attach sample results and diagram of sample Sample depth	
locations and depths) Sample date all: 1-12-00; final 15B: 1-14-00 Sample time	
Sample Results	
Benzene (ppm) all <0.100mg/kg	
Total BTEX (ppm) all <1.000 mg/kg; high of <0.687mg/kg (site 15S)	
Field headspace (ppm)	
TPH all <100mg/kg; high of <81mg.kg (final of site 15B)	
Ground Water Sample: Yes No XX (If yes, attach sample results)	
I HEREBY CERTIFY THAT THE INFORMATION ABOVE IS TRUE AND COMPLETE TO THE BEST OF MY KNOWLEDGE AND BELIEF.	
DATE January 27, 2000 PRINTED NAME CAROLYN DORAN HAYNES	
SIGNATURE Cholin Duran Haynes TITLE OPERATIONS ENGINEER	1

Submit 4 Copies to Appropraite District Office

State of New Mexico Livergy, Minerals and Natural Resources Departs. .. it

Form C-134 Aug. 1, 1989

DISTRICT P.O. Box 1980, Hobbs, NM 88241-1980

OIL CONSERVATION DIVISION

P.O. Box 2088

DISTRICT II P.O. Drawer DD, Artesia, NM 88211-0719 Santa Fe, New Mexico 87504-2088

Permit No. (For Division Use Only)

1000 Rio Brazos Rd., Aztec, NM 87410

APPLICATION FOR EXCEPTION TO DIVISION ORDER R-8952 FOR PROTECTION OF MIGRATORY BIRDS Rule 8(b), Rule 105(b), Rule 312(h), Rule 313, or Rule 711(I) Operator Name: Rice Engineering Corporation Operator Address: 122 W. Taylor, Hobbs, New Mexico 88240 Lease or Facility Name SWD Well P-25 Location Size of pit or tank: 44'x27'x3½' deep. approx. 700 bbls. Operator requests exception from the requirement to screen, net or cover the pit or tank at the above-described facility. The pit or tank is not hazardous to migratory waterfowl. Describe completely the reason pit is non-hazardous. X The pit is used only in emergencies such as major well remedial work. Normally kept empty. 1) If any oil or hydrocarbons should reach this facility give method and time required for removal: Method: Vacuum truck Within 24 hrs. of discovery 2) If any oil or hydrocarbons reach the above-described facility the operator is required to notify the appropriate District Office of the OCD with 24 hours. Operator proposes the following alternate protective measures:____ CERTIFICATION BY OPERATOR: I hereby certify that the information given above is true and complete to the best of my knowledge and belief. 2 Title Division Manager Date July 25, 1990 Signature 4 Printed Name S. A. Haktanir _Telephone No. ____393-9174 FOR OIL CONSERVATION DIVISION USE Approved by_____ Date Facility Inspected spected by_ Date_____

Pistrict I - (505) 393-6161 P. O. Bex 1980 Hobbs, NM 88241-1980 District III - (505) 748-1283 811 S. First Artenia, NM 88210 District III - (505) 334-6178 1000 Rio Beszon Road Aztec, NM 87410

District IV - (505) \$27-7131

New Mexico Energy Minerals and Natural Resources Department Oil Conservation Division 2040 South Pacheco Street Santa Fe, New Mexico 87505 (505) 827-7131

Originated 6/27/97

Submut Original Plus I Copy to Santa Fe

	PIT INVENTORY FORM
Operator:	RICE OPERATING COMPANY
Address:	122 WEST TAYLOR
	HOBBS, NEW MEXICO 88240
Phone Number	(505) 393-9174
Previous Opera	ator(s): Hobbs Salt Water Disposal System
• •	nitted: Yes 🗌 No 🔼
Unit Letter: P	Section: 25 Township: 18S Range: 37E
County:	Lea County
	Rice Operating Company Salt Water Disposal P-25 Well
Number of wel	Is to the pit: Truck Terminal (Varies)
	the pit operated by one operator 🔲 or multiple operators 🕅
Total daily volu	ume (in barrels) to the pit:
Pit Type: 1-	Below ground redwood terminal tank
(Emergency, Produ	ction, Workover, Reserve/Drilling(greater than 6 months old).Flare, Blowdown, Seperator, Dehydrator, /Tank Bottoms, Compressor, Pigging, Washdown, or other)
What types of s	wastes are accepted in the pit (Exempt, Non-exempt, Both, None): Exempt(production water)
Pit age (years):	20
Is the pit lined	☑ or unlined □
Type of liner (N	lone, Synthetic, Clay): Redwood tank resting on concrete pad
	n present: Yes☑ No□ Observation boxes around tanks
is the pit netted	d: Yes ☑ No ☐ Covered with redwood top
Pit dimensions (LxWxD): 28'dia X 8'Ht
CERTIFICATIO	on a second seco
nereby certify (that the information submitted is true and correct to the best of my knowledge and belief.
	ger Hall Operations Engineer
ignature:	Phon Hall Date 10/31/97
-	

Pistrict I - (505) 393-6161 P. O. Box 1980 Hobbs. NM 88241-1980 District II - (505) 748-1283 811 S. First Artesia, NM 88210 District III - (505) 334-6178 1000 Rio Brazos Road

Aztec, NM 87410 District [V - (505) 827-7131

New Mexico Energy Minerals and Natural Resources Department Oil Conservation Division 2040 South Pacheco Street Santa Fe. New Mexico 87505 (505) 827-7131

PIT INVENTORY FORM

Originated 6/27/97

Submit Original Plus 1 Copy to Santa Fe


Operator:	Rice Operating Company					
Address:	122 West Taylor					
Address:	Hobbs, New Mexico 88240					
Phone Number:	(505) 393-9174					
Previous Operator(s):	Hobbs Salt Water Disposal System					
Is the pit permitted: Yes	[™] No□					
Unit Letter: P Section:	25 Township: 18 South Range: 37 East					
County: Lea Cou	•					
ocation Name: Salt	Water Disposal Well P-25					
Number of wells to the pi	t: 1					
	erated by one operator 🖾 or multiple operators 🗌					
•	τels) to the pit:None					
Pit Type:Emergency						
	ver. Reserve/Drilling(greater than 6 months old). Flare, Blowdown, Seperator, Dehydrator, as, Compressor, Pigging, Washdown, or other)					
What types of wastes are a	exempted in the pit (Exempt, Non-exempt, Both, None): Exempt (produced water)					
it age (years): 35 y						
s the pit lined or unli	ned [Ar					
ype of liner (None, Synth	netic, Clay) : None					
s leak detection present:	Yes No 🔀					
the pit netted: Yes 🔲 1	No ∰					
it dimensions (LxWxD): _	44'X27'X3½'					
ERTIFICATION						
hereby certify that the inf	ormation submitted is true and correct to the best of my knowledge and belief.					
Roger Hal						
Pyran						

NEW MEXICO ENERGY, MINERALS & NATURAL RESOURCES DEPARTMENT

OIL CONSERVATION DIVISION 2040 South Pacheco Street Santa Fe, New Mexico 87505 (505).827-7131

June 1, 1999

CERTIFIED MAIL RETURN RECEIPT NO. Z 357 870 131



Carolyn Doran Haynes Rice Operating Company 122 West Taylor Hobbs, NM 88240

Re: Closure Work Plan for Existing Pits and Below-Grade Redwood Tanks (Generic Closure Work Plan) for Rice Operating Company's saltwater disposal system facilities.

Dear Ms. Haynes:

The New Mexico Oil Conservation Division (NMOCD) has reviewed Rice Operating Company's (ROC) closure work plans dated March 22, 1999 and revisions to the plans dated April 23, 1999 for the saltwater disposal system facilities. The NMOCD Hereby approves the plans subject to the following conditions:

- 1. ROC shall complete all monitor well(s) as follows:
 - a. At least 15 feet of well screen shall be placed across the water table interface with 5 feet of the well screen above the water table and 10 feet of the well screen below the water table.
 - b. An appropriately sized gravel pack shall be set in the annulus around the well screen from the bottom of the hole to 2-3 feet above the top of the well screen.
 - c. A 2-3 foot bentonite plug shall be placed above the gravel pack.
 - d. The remainder of the hole shall be grouted to the surface with cement containing 3-5% bentonite.
 - e. A concrete pad shall be placed at the surface around the well. The well shall be installed with a suitable protective locking device.
 - f. The well(s) shall be developed after construction using EPA approved procedures.

- 2. No less than 48 hours after the well(s) are developed, ground water from all monitor well(s) shall be purged, sampled and analyzed for concentrations of benzene, toluene, ethyl benzene, xylene, polycyclic aromatic hydrocarbons (PAH's), total dissolved solids (T.S.) and New Mexico Water Quality Control Commission (WQCC) metals and major cations and anions using EPA approved methods and quality assurance/quality control (QA/QC) procedures.
- 3. ROC shall notify OCD pursuant to Rule 116 upon discovery of groundwater contamination.
- 4. All final soil samples submitted for laboratory analyses shall be sampled for BTEX (8021), TPH (418.1 or 8015 GRO & DRO) and Chlorides.
- 5. ROC will notify the OCD Santa Fe office and the OCD District office at least 48 hours in advance of all scheduled activities such that the OCD has the opportunity to witness the events and/or split samples during OCD's normal business hours.
- 6. ROC is required to sample and provide to NMOCD the analytical test results for each side wall and bottom of any excavated areas. The samples taken shall be tested for BTEX (8021), TPH and Chlorides. Composite samples will be allowed if there are no obvious hot spots. TPH methods can be EPA 418.1, or 8015 if both GRO and DRO are ran. All sampling and testing shall be pursuant to approved EPA methods and procedures.
- 7. All wastes generated during the investigation shall be disposed of at an OCD approved site.
- 8. ROC shall submit a report of the investigations to the OCD Santa Fe Office with a copy provided to the OCD Hobbs District Office. ROC must receive NMOCD approval before commencing backfilling, liner or new equipment installations. The report shall include the following:
 - a. A description of all investigations, remediation and monitoring activities which have occurred including conclusions, recommendations, risk assessments and request for implementation of any future work and/or closure.
 - b. A geologic/lithologic log and well completion diagram for all soil borings and/or monitor well(s).
 - c. Vertical and horizontal Isopleth maps for remaining contaminants of concern which were observed during the investigations.

Ms: Haynes June 1, 1999 Page 3

- e. Summary tables of all soil and/or ground water quality sampling results and copies of all laboratory analytical data sheets and associated QA/QC data collected.
- f. The quantity and disposition of all wastes generated.

Please be advised that NMOCD approval of this plan does not relieve ROC of liability should their investigations and/or operations fail to adequately investigate and/or remediate contamination that poses a threat to ground water, surface water, human health or the environment. In addition, NMOCD approval does not relieve ROC of responsibility for compliance with any other federal, state, or local laws and/or regulations.

If you require any further information or assistance please do not hesitate to write or call me at (505-827-7155).

Sincerely Yours,

Wayne Price-Pet. Engr. Spec.

Environmental Bureau

cc: OCD Hobbs Office

RICE Operating Company

122 West Taylor • Hobbs, NM 88240 Phone: (505) 393-9174 • Fax: (505) 397-1471

April 23, 1999

Mr. Wayne Price NM Energy, Minerals and Natural Resources Department Oil Conservation Division, Environmental Bureau 2040 S. Pacheco Santa Fe, NM 87505

Re: Revision of Closure Work Plan for Existing Pits and Below-Grade Redwood Tanks

Mr. Price:

Enclosed are the revised Closure Plans for Below Grade Redwood Tanks and for Permitted Emergency Pits. The revisions concern changes in items #3B, #8 and #10 for the Below Grade Redwood tanks and items #4B, #6 and #8 for the Permitted Emergency Pits, as directed by our telephone conversation of April 22, 1999, and your subsequent e-mail.

It is important to reiterate that all activities pertaining to closure of emergency pits and replacement of the redwood tanks will be conducted pursuant to NMOCD guidelines. All site assessments, work plans, time schedules, sample and test plans, impacted soil removal, replacement tankage and facilities, etc., will be specifically fitted to the particular site applying for closure but will generally follow these generic plans. NMOCD will be notified in advance of significant occasions and will be consulted throughout the closure process for concurrence of plan alterations, assessment and analytical interpretations, etc.

Also enclosed are preliminary generic drafts of the open, below-ground-level replacement tank facility that you requested. The elevation of the collection vessel is vital to the system's gravity-flow capability, and in most cases, the replacement tank facility must remain at the same lower-than-surface elevation as the redwood tanks. Each site will be assessed for elevation limitations and the replacement facility will be designed accordingly. Rice Operating Company proposes to contain new tanks and piping within a concrete, sealed and frequently inspected (for integrity) vault-like enclosure, thus insuring future impact minimization to the environment and the public.

Thank you,

Carolyn Doran Haynes

Carray Doran Haynes

Operations Engineer

Enclosures

Cc KH; JC; file; Ms. Donna Williams, OCD District I, Hobbs, NM

RICE Operating Company

122 West Taylor • Hobbs, NM 88240 Phone: (505) 393-9174 • Fax: (505) 397-1471

March 22, 1999

Mr. Wayne Price NM Energy, Minerals and Natural Resources Department Oil Conservation Division, Environmental Bureau 2040 S. Pacheco Santa Fe, NM 87505

Re: Closure Work Plan for Existing Pits and Below-Grade Redwood Tanks

Mr. Price:

Enclosed are copies of emergency pit permits and below grade redwood tank installations for our operations in Lea County, New Mexico, that were previously submitted to NMOCD in October, 1997. This documentation serves as a list of facilities operated by Rice Operating Company (ROC) that contain or have contained pits or below grade tanks.

Closure plans for two locations, F-29 and H-35, are in process with the OCD now. The generic "Closure Plan for Below Grade Redwood Tanks" detailed below will accommodate the systematic closure of existing ROC operated below-grade redwood tanks. The existing emergency pits will be closed pursuant to the generic "Closure Plan for Permitted Emergency Pits", also detailed below. It is expected that at facilities containing both, the below-grade redwood tank (s) and the emergency pit will be closed at the same time, but under separate closure plans and closure reports.

Rice Operating Company is the service provider (operator) for these salt-water disposal systems in SE NM. Rice Operating has no ownership of any of the pipelines, wells, or facilities. Each system is owned by a consortium of oil producers and they are called "System Partners," and the System Partners provide all operating capital on a percentage ownership/usage basis. Each location will independently require System Partner AFE approval and advance billing for the closure funds. Only after funds are received can closure work begin.

Thank you,

Carolyn Doran Haynes Operations Engineer COPY

Cc KH; JC; file; Ms. Donna Williams, OCD District I, Hobbs, NM



Closure Plan for Below Grade Redwood Tank

- 1. Submit C-103 form to NMOCD along with the site-specific location, site assessment, work plan, time schedule, sampling and testing plan, etc., all pursuant to NMOCD guidelines.
- 2. Procure soil samples from 3' below bottom of tanks (9-11' below grade) at tank sides.
 - A. If soil samples are < 100ppm TPH and < 250ppm Chlorides, proceed to Step 4.
 - B. If soil samples are > 100ppm THP or > 250ppm Chlorides, proceed to Step 3.
- 3. Delineate any portion of tank site that is > 100ppm TPH or > 250ppm Chlorides with a backhoe or soil boring machine, obtaining samples for field and lab analysis at 5' intervals.
 - A. When field analysis of bored-sample determines < 100ppm TPH and < 250ppm Cl, boring will be suspended pending laboratory analysis confirmation. Proceed to Step 4.
 - B. If these parameter levels are not identified, then boring and sampling will continue to ground water. Upon reaching groundwater, the borehole will be cased and developed. Ground water samples will be procured and tested for major cations and anions, TDS and BETX levels. If ground water is found to exceed the WQCC standards, NMOCD will be notified immediately and the closure plan will move into Rule 19 procedures.
- 4. Write AFE to System Partners as directed by results of delineation of redwood tank site and of emergency pit (if both are at facility). Await approval and funding for site closing.
- 5. Move onto SWD facility site with temporary tank system. Re-route fluid flow from below grade redwood tanks into the temporary tank system. Plumb to SWD well.
- 6. Empty and clean redwood tanks, properly disposing of any BS & W. Excavate sides of redwood tanks to allow for working space to manipulate tank support banding. Remove redwood tanks reserving boards for proper disposal.
- 7. Excavate ramp into redwood tank hole. Remove and properly dispose of concrete base.
- 8. Remove impacted soil (as practical) to eliminate hot spots; dispose per NMOCD guidelines.
- 9. Procure random 5-point composite bottom sample from 3'below tank bottom and random 4-point composite side sample for lab TPH, Benzene, and BTEX testing.
 - A. If <100ppm TPH; BTEX, Benzene <10ppm; <250ppm Chlorides; proceed to Step 11.
 - B. If >100ppm TPH; BTEX, Benzene >10ppm; >250ppm Chlorides; in the vadose zone but not reaching groundwater, proceed to Step 10.
- 10. Evaluate site for risk assessment: propose to excavate hole bottom and sides as practical to minimize risk; install 40-mil polyethylene liner on sanded bottom, graded to direct moisture accumulation away from the impacted area; cover and compact bottom with 2' sand fill.
- 11. Apply to NMOCD for closure of redwood tank site per NMOCD guidelines and site results.
- 12. After approval is received, proceed with installation of new fiberglass or steel tanks and appropriate plumbing changes within engineered secondary containment system.



Closure Plan for Permitted Emergency Pits

- 1. Submit C-103 form to NMOCD along with the site-specific location, site assessment, work plan, time schedule, sampling and testing plan, etc., all pursuant to NMOCD guidelines.
- 2. Remove and properly dispose of visibly contaminated soil pursuant to NMOCD guidelines.
- 3. Procure soil samples from surface and 3' below excavation bottom and excavation sides.
 - A. If soil samples are < 100ppm TPH and < 250ppm Chlorides, proceed to Step 6.
 - B. If soil samples are > 100ppm THP or > 250ppm Chlorides, proceed to Step 4.
- 4. Delineate any portion of excavation that is > 100ppm TPH or > 250ppm Chlorides with a backhoe or soil boring machine, obtaining samples for field and lab analysis at 5' intervals.
 - A. When field analysis of bored-sample determines < 100ppm TPH and < 250ppm Cl, boring will be suspended pending laboratory analysis confirmation. Proceed to Step 5.
 - B. If these parameter levels are not identified, then boring and sampling will continue to ground water. Upon reaching groundwater, the borehole will be cased and developed. Ground water samples will be procured and tested for Chloride and BETX levels. Ground water samples will be procured and tested for major cations and anions, TDS and BETX levels. If ground water is found to exceed the WQCC standards, NMOCD will be notified immediately and the closure plan will move into Rule 19 procedures.
- 5. Write AFE to System Partners as directed by results of delineation of redwood tank site and of emergency pit (if both are at facility). Await approval and funding for site closing
- 6. Remove impacted soil (as practical) to eliminate hot spots; dispose per NMOCD guidelines.
- 7. Procure random 5-point composite bottom sample and random 4-point composite side sample for laboratory TPH, Benzene, and BTEX testing.
 - A. If <100ppm TPH; BTEX, Benzene <10ppm; <250ppm Chlorides; proceed to Step 9.
 - B. If >100ppm TPH; BTEX, Benzene >10ppm; >250ppm Chlorides; in the vadose zone but not reaching groundwater, proceed to Step 8.
- 8. Evaluate site for risk assessment. Excavate bottom and sides to a depth and width that is deemed practical by soil analytical results. Install a 40-mil polyethylene liner on bottom, graded to provide water run-off away from the contamination left in place below the liner; cover and compact over the liner with 1-2' of sand fill.
- 9. Apply to NMOCD for closure of permitted emergency pit site per NMOCD guidelines and site results.
- 10. After approval is received, proceed with backfill and grading of pit site with clean soil and/or appropriately blended soil compatible with the on-site soil.

NEW MEXICO ONE CALL SYSTEM, INC ONE CALL FORM

Contact Person Same / Regie	Phone: (505) 393-9174
Town Hobs	·
Address:	
Range: 37 Township: 8	Section: 25 Quarter: SE
Work Done By Whole Earth	For: RICE OP.
Type of Excavation: Environmental Remediation	Nature of Work: Environmental
Due Date: 1-4-2000 Time: 8	For 5 Working Days
Remarks: Carlstad (twy West of It Jun North on dut road (about I mile wish	between Davis Tool - M. Vay Dlast Stop light) Drilling
go approx 1.1 mile N. Exce side of Road - area is	- surrounded by temp . fene
Grid Spot entere fine Code:	Request Number:
paraho 748 3311	line locale regest #

haraho 748 3311 Rice 6 PM - 397-5541 Zia - 392-4277

NEW MEXICO STATE LAND OFFICE

SALT WATER DISPOSAL EASEMENT

SALT WATER DISPOSAL

EASEMENT NO. SWD-041

THIS AGREEMENT, dated this 25th day of September, 1998, made and entered into between the State of New Mexico, acting by and through the undersigned, its Commissioner of Public Lands, hereinafter called the grantor, and Rice Operating Company, 122 West Taylor, Hobbs, New Mexico, 88240, hereinafter called the grantee,

WITNESSETH:

That, whereas, the said grantee has filed in the Land Office an application for salt water disposal easement and has tendered the sum of \$600.00, together with the sum of \$30.00 application fee;

NOW, THEREFORE, in consideration of the foregoing tender, receipt of which is acknowledged, and the covenants herein, grantor does grant to the grantee a salt water disposal easement for the sole and only purpose of underground disposal of salt water produced in connection with oil and gas operations, together with the right to make such reasonable use of the land as may be necessary to dispose of said salt water. Said easement shall cover the following described lands:

INSTITUTION	SECTION	TOWNSHIP	RANGE	SUBDIVISION	ACRES
D.D. & B.	25	18S	37E	Portion Within	3.00
				SEWSEW	

TO HAVE AND TO HOLD said lands and privileges hereunder for a term of $\underline{\text{Two}}$ years from the date first above written, subject to all terms and conditions hereinafter set forth:

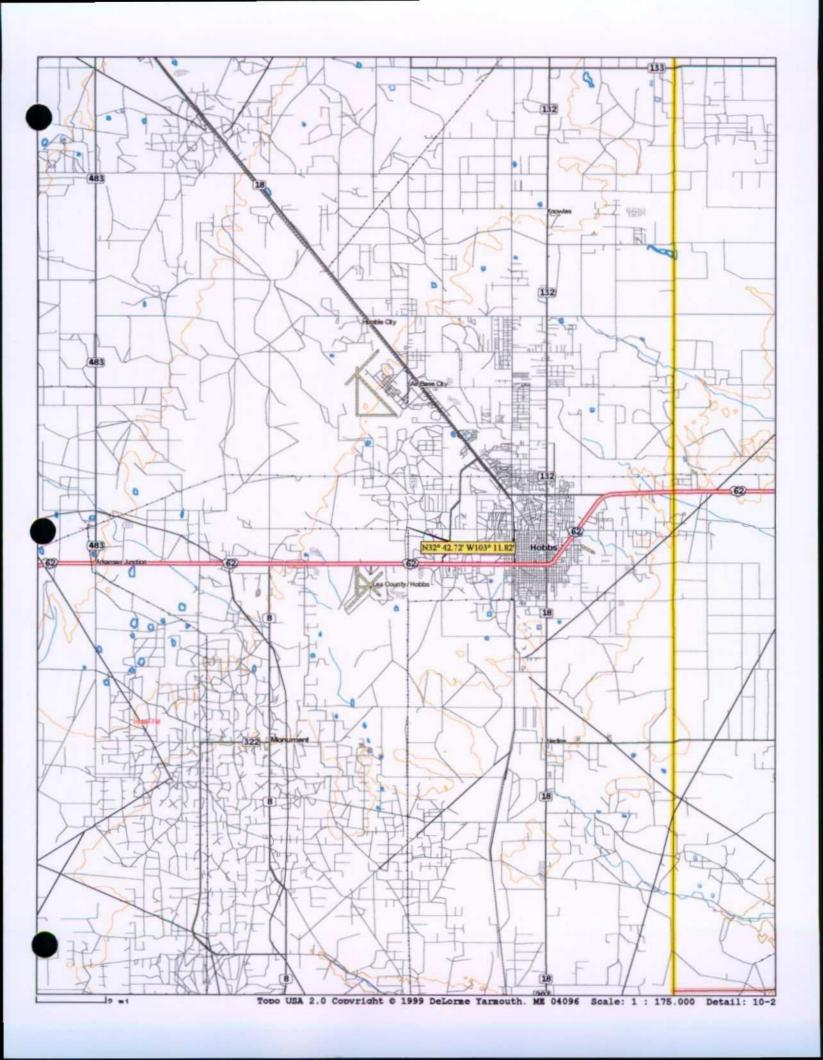
- 1. Grantee shall pay the grantor the sum of $\frac{$600.00}{}$ annually, in advance.
- 2. With the consent of the grantor and payment of a fee of \$30.00, the grantee may surrender or relinquish this salt water disposal easement to the grantor; provided, however, that this surrender clause shall become absolutely inoperative immediately and concurrently with the filing of any suit in any court or law or equity by the grantor or grantee or any assignee to enforce any of the terms of this salt water disposal easement.
- 3. The grantee, with the prior written consent of the grantor, may assign his salt water disposal easement in whole only. Upon approval of the assignment, in writing, by the grantor, the grantee shall stand relieved from all obligations to the grantor with respect to the lands embraced in the assignment, and the grantor shall likewise be relieved from all obligations to the assignor as to such tracts, and the assignee shall succeed to all of the rights and privileges of the assignor with respect to such tracts and shall be held to have assumed all of the duties and obligations of the assignor to the grantor as to such tracts.
- 4. The grantor may cancel this salt water disposal easement for non-payment of annual consideration or for violation of any of the terms and covenants hereof; provided, however, that before any such cancellation shall be made, the grantor must mail to the grantee or assignee, by registered mail, addressed to the post office address of such grantee or assignee, shown by the records, a thirty-day notice of intention to cancel said salt water disposal easement, specifying the default for which the salt water disposal easement is subject to cancellation. No proof of receipt of notice shall be necessary and thirty days after such mailing, the grantor may enter cancellation unless the grantee shall have sooner remedied the default.

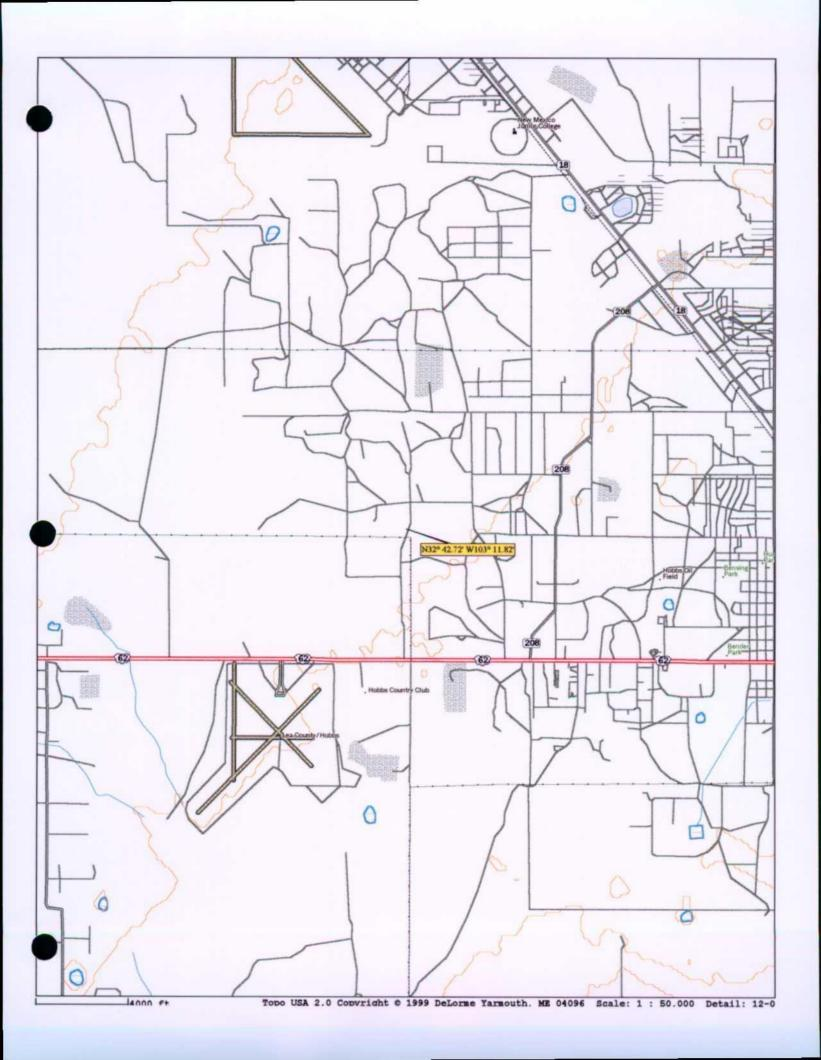
- 5. The grantee shall furnish copies of records and such reports and plats of his operations, including any and all data relating to geological formations as the grantor may reasonably deem necessary to his administration of the lands.
- 6. Grantee may make or place such improvements and equipment upon the land as may reasonably be necessary to dispose of salt water, and upon termination of this salt water disposal easement for any reason, grantee may remove such improvements and equipment as can be removed without material injury to the premises; provided, however, that all sums due the grantor have been paid and that such removal is accomplished within one year of the termination date or before such earlier date as the grantor may set upon thirty days written notice to the grantee. All improvements and equipment remaining upon the premises after the removal date, as set in accordance with this paragraph, shall be forfeited to the grantor without compensation. All pipelines constructed hereunder shall be buried below plow depth.
- 7. This salt water disposal easement is made subject to all the provisions and requirements applicable thereto which are to be found in various acts of the legislature of New Mexico and the rules of the Commissioner of Public Lands of the State of New Mexico, the same as though they were fully set forth herein, and said laws and rules, so far as applicable to this salt water disposal easement, are to be taken as a part hereof.
- 8. All the obligations, covenants, agreements, rights and privileges of this salt water disposal easement shall extend to and be binding and inure to the benefit of the lawful and recognized assigns or successors in interest of the parties hereto.
- 9. Grantee shall post with grantor a bond or undertaking in an amount required by grantor in favor of the owner of improvements lawfully located upon the lands herein to secure payment of damage, if any, done to such improvements by reason of grantee's operations.
- 10. Payment of all sums due hereunder shall be made at the office of the Commissioner of Public Lands, 310 Old Santa Fe Trail, P. O. Box 1148, Santa Fe, New Mexico 87504-1148.
- 11. Grantee, including his heirs, assigns, agents, and contractors shall at their own expense fully comply with all laws, regulations, rules, ordinances, and requirements of the city, county, state, federal authorities and agencies, in all matters and things affecting the premises and operations thereon which may be enacted or promulgated under the governmental police powers pertaining to public health and welfare, including but not limited to conservation, sanitation, aesthetics, pollution, cultural properties, fire, and ecology. Such agencies are not to be deemed third party beneficiaries hereunder; however, this clause is enforceable by the grantor as herein provided or as otherwise permitted by law.
- 12. Grantee shall save and hold harmless, indemnify and defend the State of New Mexico, the Commissioner of Public Lands, and his agent or agents, in their official and individual capacities, of and from any and all liability claims, losses, or damages arising out of or alleged to arise out of or indirectly connected with the operations of grantee hereunder, off or on the herein above described lands, or the presence on said lands of any agent, contractor or sub-contractor of grantee.

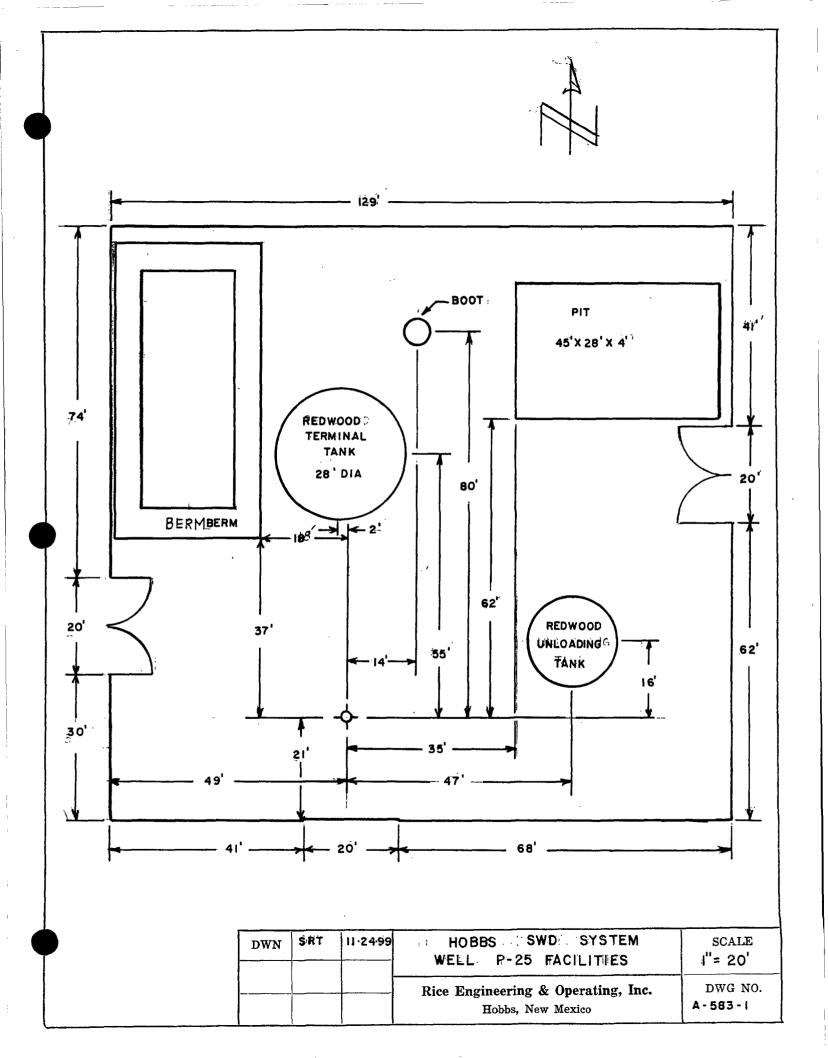
AFFIRMATION OF GEOLOGIC, ENGINEERING & HYDROLOGIC INVESTIGATION: I hereby affirm that the available geologic and engineering data have been examined and no evidence has been found of open faults or any other hydrologic connection between the disposal zone and any underground source of drinking water.

IN WITNESS WHEREOF, the State of New Mexico has hereunto signed and caused its name to be signed by its Commissioner of Public Lands, thereunto duly authorized with the seal of his office affixed, and the grantee has signed this agreement to be effective the day and year above written.


BY: Commissioner of public lands EXAMPLE OF NEW MEXICO Zilla Porter Padilla BY: GRANTEE G
(PERSONAL ACKNOWLEDGMENT)
STATE OF)
The foregoing instrument was acknowledged before me this day of, 19, by
(ACKNOWLEDGMENT BY ATTORNEY-IN-FACT) STATE OF)
COUNTY OF) ss.
The foregoing instrument was acknowledged before me this day of, 19, as attorney-in-fact on behalf of
(ACKNOWLEDGMENT BY CORPORATION)
STATE OF New Mexico) ss. COUNTY OF Lea)
The foregoing instrument was acknowledged before me this <a>16th day
of September ,19 98 , by Loy B. Goodheart , President of Rice Operating Company . (CORPORATION)
My Commission Expires: 2-16-2002 Notary Public: 2000 MM DMUM





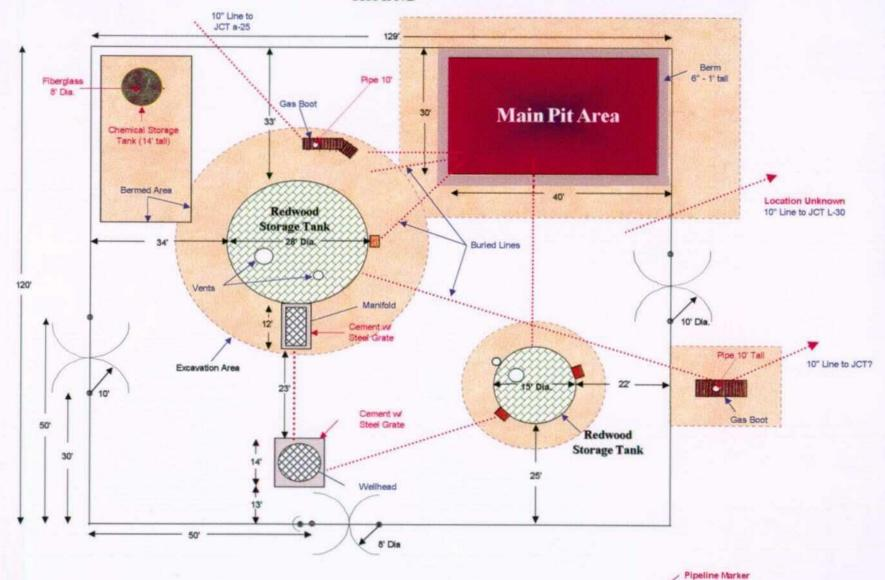








RICE operating Company


Well No. P-25 SE / 4 SE / 4 T18S R 37E
























Protocol

This section contains a copy of the remediation protocol used on this project.



Remediation Protocol Rice Operating Company Site P-25

1.0 Purpose

This protocol is to provide a detailed outline of the steps to be employed in the remediation of a pit located west of Hobbs, New Mexico.

2.0 Scope

This protocol is site specific for the Rice Operating remediation project.

3.0 Preliminary

Prior to any field operations, Whole Earth Environmental shall conduct the following activities:

3.1 Client Review

- 3.1.1 Whole Earth shall meet with cognizant personnel within Rice to review this protocol and make any requested modifications or alterations.
- 3.1.2 Changes to this protocol will be documented and submitted for final review by Client prior to the initiation of actual field work.

4.0 Safety

- 4.1 Prior to work on the site, Whole Earth shall obtain the location and phone numbers of the nearest emergency medical treatment facility. We will review all safety related issues with the appropriate Client personnel, sub-contractors and exchange phone numbers.
- 4.2 A tailgate safety meeting shall be held and documented each day. All sub-contractors must attend and sign the daily log-in sheet.
- **4.3** Anyone allowed on to location must be wearing sleeved shirts, steel toed boots, and long pants. Each vehicle must be equipped with two way communication capabilities.

4.4 Prior to any excavation, New Mexico One Call will be notified. The One Call notification number will be included within the closure report. If lines are discovered within the area to be excavated they shall be marked with pin flags on either side of the line at maximum five foot intervals.

5.0 Remediation Procedure

5.1 All soils containing a TPH concentration >100 ppm, chlorides > 250 ppm and all soils containing a benzene concentration>10ppm or a total BTEX concentration >50ppm will be excavated and placed immediately adjacent to the excavation. The side walls and bottom of the excavation will be field tested for TPH and BTEX concentrations in accordance with WEQP-06 and WEQP-19.

5.2The Hobbs branch of the OCD will be notified to witness the final confirmation sampling of the side walls and bottom of the excavation. Samples will be collected in accordance with WEQP-77 and analyzed for TPH and BTEX.

5.3 The excavated soils will either be mixed and blended with sub-strait materials to achieve the above stated concentrations or sent to a licensed disposal facility.

6.0 Closure Report

6.1 At the conclusion of the project, Whole Earth shall prepare a closure report which contains the following minimum information:

- Photographs of the location prior to remediation
- Photographs of the location at time of final closure
- Plat map showing sampling locations
- All pre-closure contaminant concentrations
- Contaminant concentrations at the conclusion of the project
- Copies of this protocol and all testing procedures
- Copies of each days tailgate safety meeting
- Copies of daily calibration logs for each instrument
- Independent split sample laboratory analyses
- Shipping manifests for all materials taken to disposal
- Gate receipts from the disposal facility



Procedures

This section contains copies of the detailed sample collection and field testing procedures used on this project.



WHOLE EARTH ENVIRONMENTAL **QUALITY PROCEDURE**

Procedure for Conducting Field TPH Analysis

Completed By:

Approved By:

Effective Date: 02/15/97

1.0 Purpose

To define the procedure to be used in conducting total percentage hydrocarbon testing in accordance with EPA Method 418.1 (modified) using the "MEGA" TPH Analyzer.

2.0 Scope

This procedure is to be used for field testing and on site remediation information.

3.0 Procedure

- 3.1 The G.A.C. "MEGA" TPH analyzer is an instrument that measures concentrations of aliphatic hydrocarbons by means of infra-red spectrometry. It is manufactured to our specifications and can accurately measure concentrations from two parts per million through 100,000 parts per million. The unit is factory calibrated however minor calibration adjustments may be made in the field. Quality Procedure 25 defines the field calibration methods to be employed.
- 3.2 Prior to taking the machine into the field, insert a 500 ppm and 5,000 ppm calibration standard into the sample port of the machine. Zero out the Range dial until the instrument records the exact standard reading.
- 3.3 Once in the field, insert a large and small cuvette filled with clean Freon 113 into the sample port of the machine. Use the range dial to zero in the reading. If the machine does not zero, do not attempt to adjust the span dial. Immediately implement Quality Procedure 25.

- 3.4 Place a 100 g. weight standard on the field scale to insure accuracy. Zero out the scale as necessary.
- 3.5 Tare a clean 100 ml. sample vial with the Teflon cap removed. Add 10 g. (+/- .01 g), of sample soil into the vial taking care to remove rocks or vegetable matter from the sample to be tested. If the sample is wet, add up to 5 g. silica gel or anhydrous sodium sulfate to the sample after weighing.
- 3.6 Dispense 10 ml. Freon 113 into the sample vial.
- 3.7 Cap the vial and shake for five minutes.
- 3.8 Carefully decant the liquid contents of the vial into a filter/desiccant cartridge and affix the cartridge cap. Recap the sample vial and set aside.
- 3.9 Insert the metal tip of the pressure syringe into the cap opening and slowly pressurize. WARNING: APPLY ONLY ENOUGH PRESSURE ON THE SYRINGE TO EFFECT FLOW THROUGH THE FILTERS. TOO MUCH PRESSURE MAY CAUSE THE CAP TO SEPARATE FROM THE BODY OF THE CARTRIDGE. Once flow is established through the cartridge direct the flow into the 5 cm. cuvette until the cuvette is full. Reverse the pressure on the syringe and remove the syringe tip from the cartridge cap. Set the cartridge aside in vertical position.
- 3.10 The cuvette has two clear and two frosted sides. Hold the cuvette by the frosted sides and carefully insert into the sample port of the machine. Read the right hand digital read-out of the instrument. If the reading is less than 1,000 ppm. the results shall be recorded in the field Soil Analysis Report. If the result is higher than 1,000 ppm, continue with the dilution procedure.

4.0 Dilution Procedure

4.1 When initial readings are greater than 1,000 ppm using the 5 cm. cuvette, pour the contents of the 5 cm. cuvette into a 1 cm. cuvette. Insert the 1. cm cuvette into the metal holder and insert into the test port of the instrument.

- 4.1 Read the left hand digital read-out of the machine. If the results are less than 10,000 ppm, record the results into the field Soil Analysis Report. If greater than 10,000 ppm, continue the dilution process. Concentrations >10,000 ppm are to be used for field screen purposes only.
- 4.2 Pour the contents of the small cuvette into a graduated glass pipette. Add 10 ml. pure Freon 113 into the pipette. Shake the contents and pour into the 1cm. cuvette. Repeat step 4.2. adding two zeros to the end of the displayed number. If the reported result is greater than 100,000 ppm. the accuracy of further readings through additional dilutions is extremely questionable. Do not use for reporting purposes.
- 4.4 Pour all sample Freon into the recycling container.

5.0 Split Samples

5.1 Each tenth test sample shall be a split sample. Decant approximately one half of the extraction solvent through a filter cartridge and insert into the instrument to obtain a concentration reading. Clean and rinse the cuvette and decant the remainder of the fluid to obtain a second concentration reading from the same sample. If the second reading varies by more than 1% from the original, it will be necessary to completely recalibrate the instrument.



WHOLE EARTH ENVIRONMENTAL QUALITY PROCEDURE

Sampling and Testing Protocol BTEX Speciation in Soil

Completed By:

Approved By:

Effective Date:

- /

1.0 Purpose

This procedure is to be used to determine the concentrations of Benzene, Toluene, Ethyl-Benzene and Xylene (BTEX) in soils.

2.0 Scope

This procedure is to be used as the standard field measurement for soil BTEX concentrations. It is not to be used as a substitute for full spectrographic speciation of organic compounds.

3.0 Procedure

3.1 Sample Collection and Preparation

- 3.1.1 Collect at least 500 g. of soil from the sample collection point. Take care to insure that the sample is representative of the general background to include visible concentrations of hydrocarbons and soil types. If necessary, prepare a composite sample of soils obtained at several points in the sample area. Take care to insure that no loose vegetation, rocks or liquids are included in the sample(s).
- 3.1.2 The soil sample(s) shall be immediately inserted into a one quart or larger polyethylene freezer bag and sealed. When sealed, the bag should contain a nearly equal space between the soil sample and trapped air.
- 3.1.3 The sealed samples shall be allowed to set for a minimum of five minutes at a minimum temperature of 70°F.
- 3.1.4 The sealed sample bag should be massaged to break up any clods, and to provide the soil sample with as much exposed surface area as practically possible.

3.2 Sampling Procedure

- 3.2.1 The instrument to be used in conducting VOC concentration testing shall be a Photovac Ion-chromatograph with BTEX Module. Prior to use the instrument shall be zeroed out in accordance with QP-55.
- 3.2.2 Carefully open one end of the collection bag and insert the probe tip into the bag taking care that the probe tip not touch the soil sample or the side walls of the bag. If VOC analysis was conducted on the sample prior to BTEX analysis, care should be taken to insure that a sufficient air volume exists in the bag to provide accurate results. If the available air space within the bag is insufficient to run a full analysis, the sample shall be discarded.
- 3.2.3 Set the instrument to retain the highest result reading value. Record the reading onto the Field Analytical Report Form and additionally enter the location code into the instrument data logger.
- 4.0 After testing, the soil samples shall be returned to the sampling location, and the bags collected for off-site disposal. IN NO CASE SHALL THE SAME BAG BE USED TWICE. EACH SAMPLE CONTAINER MUST BE DISCARDED AFTER EACH USE.



WHOLE EARTH ENVIRONMENTAL QUALITY PROCEDURE

Procedure for ObtainingSoil Samples for Transportation to a Laboratory

Completed By:

Approved By:

Effective Date:

'

1.0 Purpose

This procedure outlines the methods to be employed when obtaining soil samples to be taken to a laboratory for analysis.

2.0 Scope

This procedure is to be used when collecting soil samples intended for ultimate transfer to a testing laboratory.

3.0 Preliminary

- 3.1 Obtain sterile sampling containers from the testing laboratory designated to conduct analyses of the soil. The shipment should include a Certificate of Compliance from the manufacturer of the collection bottle or vial and a Serial Number for the lot of containers. Retain this Certificate for future documentation purposes.
- 3.2 If collecting TPH, BTEX, RCRA 8 metals, cation / anions or O&G, the sample jar may be a clear 4 oz. container with Teflon lid. If collecting PAH's, use an amber 4 oz. container with Teflon lid.

4.0 Chain of Custody

- 4.1 Prepare a Sample Plan. The plan will list the number, location and designation of each planned sample and the individual tests to be performed on the sample. The sampler will check the list against the available inventory of appropriate sample collection bottles to insure against shortage.
- 4.2 Transfer the data to the Laboratory Chain of Custody Form. Complete all sections of the form except those that relate to the time of delivery of the samples to the laboratory.

4.3 Pre-label the sample collection jars. Include all requested information except time of collection. (Use a fine point Sharpie to insure that the ink remains on the label). Affix the labels to the jars.

5.0 Sampling Procedure

- 5.1 Go to the sampling point with the sample container. If not analyzing for ions or metals, use a trowel to obtain the soil. Do not touch the soil with your bare hands. Use new latex gloves with each sample to help minimize any cross-contamination.
- 5.2 Pack the soil tightly into the container leaving the top slightly domed. Screw the lid down tightly. Enter the time of collection onto the sample collection jar label.
- 5.3 Place the sample directly on ice for transport to the laboratory.
- 5.4 Complete the Chain of Custody form to include the collection times for each sample. Deliver all samples to the laboratory.

6.0 Documentation

- 6.1 The testing laboratory shall provide the following minimum information:
 - A. Client, Project and sample name.
 - B. Signed copy of the original Chain of Custody Form including data on the time the sample was received by the lab.
 - C. Results of the requested analyses
 - D. Test Methods employed
 - E. Quality Control methods and results



Laboratory Analytical

This section contains copies of the chain of custody and analytical results of testing for this project.

ENVIRONMENTAL LAB OF , INC.

"Don't Treat Your Soil Like Dirt!"

WHOLE EARTH ENVIRONMENTAL ATTN: MR. MIKE GRIFFIN 19606 SAN GABRIEL HOUSTON, TEXAS 77084 FAX: 1-281-646-8996

Sample Type: Soil

Sample Condition: Intact/load

Project#: P-25 Project Name: P-25

Sampling Date: 01/12/00 Receiving Date: 01/13/00 Analysis Date: 01/13/00

Project	Location: Hobbs, NM			
		GRO	DRO	
		O6-C10	>C10-C28	
ELT#	FIELD CODE	mg/kg	mg/kg	
22743	15 S	11	44	
22744	15 N	<10	10	
22745	15 B	45	244	
22748	15 E	<10	22	
22747	28 B	<10	70	
22748	28 S	<10	<10	
22749	28 N	<10	<10	
22750	28 W	<10	<10	
22751	PN	<10	64	
22 752	P8	<10	<10	
22753	PS	<10	<10	
	% IA	86	86	
	%EA	96	85	
	BLANK	<10	<10	

Methods: EPA SW 846-8015M GRO/DRO

ENVIRONMENTAL LAB OF , INC.

"Don't Treat Your Soil Like Dirt!"

WHOLE EARTH ENVIRONMENTAL ATTN: MR. MIKE GRIFFIN 19606 SAN GABRIEL HOUSTON, TEXAS 77084 FAX: 1-281-646-8996

SampleType: Soil

Sample Condition: Intact/ Iced

Project #: P-25

Project Name: None Given Project Location: Hobbs, N.M.

Sampling Date: 01/12/00 Receiving Date: 01/13/00 Analysis Date: 01/13/00

ELT#	FIELD CODE	BENZENE m <u>o/</u> kg	TOLUENE mo/kg	ETHYLBENZENE ma/kg	m.p-XYLENE ma/ka	o-XYLENE m <u>o</u> /k <u>o</u>
22743	15 S	<0.100	<0.100	<0.100	0.283	0.104
22744	15 N	<0.100	<0.100	<0.100	<0.100	<0.100
22745	15 B	<0.100	<0.100	0.122	0.533	0.186
22746	15 E	<0.100	<0.100	<0.100	0.186	<0.100
22747	28 B	< 0.100	<0.100	<0.100	0.194	<0.100
22748	28 S	<0.100	< 0.100	<0.100	<0.100	<0.100
22749	28 N	<0.100	<0.100	<0.100	<0.100	<0.100
22750	28 W	<0.100	<0.100	<0.100	< 0.100	<0.100
22751	PN	<0.100	<0.100	<0.100	< 0.100	<0.100
22752	PB	<0.100	0.102	0.102	0.228	0.101
22753	P\$	<0.100	<0.100	<0.100	<0.100	<0.100
%)A	94	90	88	90	88
%	EA	102	98	96	98	96
BL	ANK	<0.100	<0.100	<0.100	<0.100	<0.100

METHODS: SW 846-8021B,5030

Paland K Tuttle

1-17-00

Date



"Don't Treat Your Soll Like Dirt!"

WHOLE EARTH ENVIRONMENTAL ATTN: MR. MIKE GRIFFIN 19606 SAN GABRIEL HOUSTON, TEXAS 77084 FAX: 1-281-646-8996

Sample Type: Soil

Sample Condition: Intact/Iced

Project #: P-25

Project Name: None Given Project Location: Hobbs, N.M.

Sampling Date: 01/12/00 Receiving Date: 01/13/00 Analysis Date: 01/14/00

ELT#	FIELD CODE	Chloride mg/kg	
22745	15B	71	_
22747	28 B	80	
22752	PB	27	

QUALITY CONTROL	5052
TRUE VALUE	5000
% PRECISION	101
BLANK	<10

Methods: EPA SW 846-9052

Raland K Tuttle

Date

Environmental Lab of Texas, Inc. 12600 West 1-20 East Odessa, Texas 78763 (915) 563-1800 FAX (915) 563-1713 CHAIN-OF-CUSTODY RECORD AND ANALYSIS BEOMEST trolet Manager: Phone 8: (900) 854-4358 AMALYTIS DE MEST FAX# (281) 646-8996 1911-418.1 - 10 Ro 16 Ro Project #: Present liame : Sampler Signature: Hobbs, NM ICLP Semi Volatites PRESERVATIVE SAMPLING COHTEN E PAJ FREED CLOSE LAS USE CNLY 22743 22744 227 45 22746 22751 227 52 1/15 22753 Code Heceived by: KEMARAS 113-29 Relact just 0950 Received by: Theres: Received by Laboratory:



"Don't Treat Your Soil Like Dirt!"

WHOLE EARTH ENVIRONMENTAL ATTN: MR. MIKE GRIFFIN 19606 SAN GABRIEL HOUSTON, TEXAS 77084 FAX: 1-281-848-8998

Sample Type: Soil

Sample Condition: Intact/load

Project #: P-25

ELT#

22856

Project Name: None Given Project Location: Hobbs

FIELD CODE

15 B-2

Sampling Date: 01/14/00 Receiving Date: 01/16/00 Analysis Date: 01/19/00

GRO DRO C8-C10 >C10-C28 mg/kg mg/kg

71

<10

% IA 96 83 %EA 102 MI BLANK <10 <10

M) = matrix interference

Methods: EPA SW 848-8015M GRO/DRO

Kuland K Julia

1-20-00

ENVIRONMENTAL LAB OF , INC.

"Don't Treat Your Soil Like Dirt!"

WHOLE EARTH ENVIRONMENTAL ATTN: MR. MIKE GRIFFIN 19606 SAN GABRIEL HOUSTON, TEXAS 77084 FAX: 1-281-846-8996

SampleType: Soil

Sample Condition: Intact/ load

Project #: P-25

Project Name: None Given Project Location: Hobbs

Sampling Date: 01/14/00 Receiving Date: 01/15/00 Analysis Date: 01/18 & 01/19/00

ELT#	FIELD CODE/ DATE	BENZENE mg/kg	TOLUENE mg/kg	ETHYLBENZENE maka	m.p-XYLENE mg/kg	o-XYLENE mg/kg	
22856	15 8-2	<0.100	0.102	<0.100	<0.100	<0.100	
	% IA	94	91	89	91	88	
	% EA	94	89	87	88	87	
	BLANK	<0.100	<0.100	<0.100	<0.100	<0.100	

METHODS: SW 846-8021B,5030

Eclandk Julib

/- 20-00



"Don't Treat Your Soil Like Dirt!"

WHOLE EARTH ENVIRONMENTAL ATTN: MR. MIKE GRIFFIN 19606 SAN GABRIEL HOUSTON, TEXAS 77084 FAX: 1-281-646-8996

Sample Type: Soil

Sample Condition: Intact/load

Project f: P-25

Project Name: None Given **Project Location: Hobbs**

Sampling Date: 01/14/00 Receiving Date: 01/16/00 Analysis Date: 01/19/00

		Chloride
ELT#	FIELD CODE	mg/kg
22856	15 B-2	44

QUALITY CONTROL 5140 TRUE VALUE 5000 % PRECISION 103 BLANK <10

Methods: EPA SW 846-9052

Environm	ental Lab of Te	xas,	, Ir	IC.	. 12								2, Tex (915) 5			c	iah	N-0 F	יכע	STO	YG	re.	COR	זא פ	ND A	لنداله	LYSU	s rei	SUEZ	- T	ısı	
M. Gaiff:	<u> </u>					Pho FA	ae H: S H: (84	00)	8	< 4.	·4:	Å8 9 <i>96</i>							A	YAL	YSI	S RE	QUE	37						-	-
whole Ea	ath Environ.																						}								7	_
Project #1						Proj	ect N	ame :	:								30	Pb 110	Pate							* (ţ		
Project Corndon: Ho665						Suza	pier S	igna	re.	:							0RA-6RO	DA CO CO	20 00					!								
		Ens	Ē	L	MA	בג:	:		PRE N		HOE		SA	apl:	NG	01.05/1	ITEX 8020/5030 [PL 418.1 DRS - GRO TOLP Metals Ag As Ba Cd Cr Pb 1g Se Iotal Metals Ag As Ba Cd Cr Pb 1g Se Iotal Metals Ag As Ba Cd Cr Pb 1g Se Iotal Metals Ag As Ba Cd Cr Pb 1g Se Iotal P Semi Volalius Iotal Ch Ag As Se Iotal Se Iotal Metals Ag As Ba Cd Cr Pb 1g Se Iotal Metals Ag As Ba							:		ĺ						
Las# (Las use) Cnly	FIELD CODE	# CONTAINERS	Vokume/Amount	WATER	SOR	Aff	Studge	OFFICE	III.A.	12	HOUSE	OTHER	DATE		TIIAE	BTEX 8020/503	100	TOLP Metals Ag As Da Cd Or Pb 11g Se	I OIM MEINS	TCLP Votatiles	TCLF Sent Volatios	5114		C N/01.0				2				
22856 15 B	-2	1	405	!	اسرا					1 /	-!		1-14	0 10	:20		1	:	i	!	:	;		_				Ī	Ì	T	+	-
			· ·	1	! !		:	_		}	<u> </u>	!	<u> </u>	;		- !		-	•	; ;	:	:			:			1			+	
				<u> </u>	<u>i</u> .			 	+	+	<u> </u>	<u> </u>	1	1		-	<u> </u>	÷	;	+		:		-	<u>i</u>		-	<u>!</u>	 			j
					<u> </u>		<u>;</u>	+	+	<u> </u>	/	<u> </u>	<u> </u>	1		+	+	1	:	$\frac{1}{1}$	1	+		+	1		\dashv	\dotplus	+	L		į
:						- 	- 	+	+	+	+	<u>} </u>	<u>!</u>	- 	-	-		1	+	+	1	÷	<u> </u>	<u>; </u>	 		_	+	┼	H		
						÷	十	十	 	 	1	1	'	-	i	十	-	÷	╁	+	 	十	+	1	\vdash	1	十	+	+	H	_	
	•						Ť	+	Ť	<u> </u>	Ì		<u>. </u>		7	<u> </u>	\top	Ť	Ť	Ť	+	Ť	╁	 		1	十	+	十	1	-	
						<u> </u>	i	十	1	Ì	İ			Ť	7	Ť	Ť	Ì	İ	Ť	T	Ť	Ť		{		<u> </u>	十		1	4	
							1	T	Ī	Ī				1	1		T	-	Ì	1	T	Ì	T			;	1	\top	\Box	4	4	
							I	T		1					1			1		1		T	1				T	T		+	7	
N. A.A.	1-15.00					Timeg:				Received by: RE				REA	REMARKS							٠										
derethis by:	1-16-00	1	1600					Received by:													•	,							}			
Sugaished by:	Due		lane:	_				Res	cad ved	-	_	-	-																			
								<u></u>					<u>-</u>											<u>;-</u>								



Manifests

This section contains copies of the shipping and disposal manifests for all materials removed from the project site.

	Contaminated Soils Shipment M	lanifest	1. Manifest 1)	ocur	neni	No. 7	1	1		Z.Pa	ge	_ of _						
	3. Generator's Name and Mailing Address		10-1-				Gener	ator l'	hone I	No.								
	Rice Oper.	er.								5. Generalor Contact								
						(or!	live	H		<u> </u>							
	6. Transporter 1 Company Name Candy Cora	•					D No		l	4	a	2/5						
i	8. Transporter 2 Company Name					9.)). 										
	10. Designated Disposal Facility Name and Sile Address Gamby Marley, Inc. Contaminat 7200 East Second	De	_	\ (3		Vm	-0	imii N	<u>7</u>								
	PO Box 1658 R oswell, NM -88		T!L hav	1 01	ഷം	^ ")5) 39		4960							
Ğ	13. Description of Waste			14 No		Type	1,		otal antify		15.	Unit W1/V0	1					
E N E	Trom P-25			\	,				. 1									
R A				igert		DI	[7	4 2	5	\	pra	<u></u>					
T O R	b .				1			1 1	ł									
	c.						\dagger	1 1		1								
						Ш												
	17. Special Handling Instructions and Additional Information																	
	18. Generator's Certification: I hereby declare that the coare classified, packed, mar to applicable federal, state.	ked, and labeled, a , and insernational	ind are in all respo laws.	ecus I	in pre	iper coi	rditio	n for T	ranspo	ni by	highw	uy acco	rding					
	FURTHER, I represent and Conservation and Recovery laboratory analysis done in	Act of 1976, OR h	ias been character	ized	as no	m-haza	narife rdous	si is e mater	ither e ial by	semp virtue	t from : of ap	the Res	ource Le					
	Printed Typed Name	Signature .	<u></u>						Date	1								
て見 ANS	Printed/Typed Name	Signature	- Con	 کے					Date			1_						
****	20. Transporter 2 Acknowledgement of Receipt of Materials Printed/Typed Name	Signature							Date									
l	21. Discrepancy Information			-	,				<u> </u>		1		- L					
1	22. Facility Owner or Operator Certification of receipt of mater	ials described on th	is manifest except	25 0	oled	in item	21.											
Y	Printed/Typed Name	Signature							Date	: [[1	l	1					

E Mobile

J & L LANDFARM, INC.

P.O. BOX 356 HOBBS, NEW MEXICO 88241-0356 PHONE (505) 393-9697 • PERMIT # NM-01-0023

J & L LANDFARM, INC.

P.O. BOX 356 HOBBS, NEW MEXICO 88241-0356 PHONE (505) 393-9697 • PERMIT # NM-01-0023

0135

Generator/Company Rich CPARATING CO. Authorized Representative C. RIAGNES Originating Site P-25
Transporter Gankly CURP. Authorized Representative a
Brief Description of Material EXEMPT-NON-MAZARdous Soil Estimated Volume 290 yards
BE-TEX CERTIFICATE OF CHEMICAL ANALYSIS (II required) STATUS
FACILITY AUTHORIZED REPRESENTATIVE
1- 7-00 DATE Bains

,	Make it last	PHONE (505) 393-

	W V + A
	Generator/Company Kick Cuesating (1)
	Authorized Representative C Harrie
	Originating Site P- 25
	Authorized Representative
'TAI	Authorized Representative
COR	9
>	Brief Description of Material Entry pt - 7/en - Hayusanas Suit
	Estimated Volume 380 parts
887	
88.8	
5	TPH
-	BETEX She test
FAX	CERTIFICATE OF CHEMICAL ANALYSIS (if required) what a status ("IAL
80	The state of the s
Ċ	Lower L. Kilish
00,	FACILITY AUTHORIZED REPRESENTATIVE
/91,	1-10-00
-	DATEN

J & L LANDFARM, INC.

P.O. BOX 356 **HOBBS, NEW MEXICO 88241-0356** PHONE (505) 393-9697 • PERMIT # NM-01-0023

Generator/Company Kick A Micheller
Authorized Representative / Lacrace
Originating Site P. 35
Transporter Land (111)
Authorized Representative
Brief Description of Material (yeight - Ironhoradius Stil
Estimated Volume 244 (aids
STPH
-BE-TEX She Tub
ECERTIFICATE OF CHEMICAL ANALYSIS (if required) wait The GIA U.
6 Villa Killish
FACILITY AUTHORIZED REPRESENTATIVE
2 1 1 1 1 1 1 1 1 1 1 1 1 1 1 1 1 1 1 1
DATE



J & L LANDFARM, INC.

PO BOX 356

HOBBS, NEW MEXICO 88241-0356 PHONE (505) 393-9697 • PERMIT # NM-01-0023

0333

Generator/Company Kick Light Terry //e. Authorized Representative Light Layers Originating Site 125
Authorized Representative
Originating Site P25
Transporter
Authorized Representative
Brief Description of Material Constitution of Material Constitution of Material
Estimated Volume 966
трн
BETEX Steel Test
CERTIFICATE OF CHEMICAL ANALYSIS (if required) Hable alcho CHT.
FACILITY AUTHORIZED REPRESENTATIVE
DATE -11-00



J&L LANDFARM, INC.

P.O. BOX 356 HOBBS, NEW MEXICO 88241-0356 PHONE (505) 393-9697 • PERMIT # NM-01-0023

U135
in the second of
Generator/Company 3// (1/1/// 1///
Authorized Representative Control Share Sand
Originating Site / 5
Authorized Representative
Authorized Representative
The state of the s
3
Brief Description of Material
side
Estimated Volume 545 (111.11.11.11.11.11.11.11.11.11.11.11.11
·
TPH Surlest
BE-TEX
CERTIFICATE OF CHEMICAL ANALYSIS (If required)
//.
FACILITY AUTHORIZED REPRESENTATIVE
DATE .
DATE