## 1R - 427 - 154

### REPORTS

DATE:

10-21-04

IRO427-154

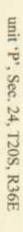
### FINAL

REPORT

#### RICE OPERATING COMPANY JUNCTION BOX FINAL REPORT

			Lacation	BOX LOCA		Looung	, l 5	0V DI	MENGIONO		_
	UNCTION	UNIT	SECTION			COUNT	Lengt		MENSIONS - I	Depth	$\dashv$
EME	P-24	Р	24	208	36E	Lea	ne	box-	-junction elimi	nated	
LAND TYPE: BLM	STA	TE	FEE LAN	DOWNER	Dale Cooper F	amily Trus	t_OTHER				_
Depth to Groundw	ater36	or 117	feet	NMOC	SITE ASSE	ESSMENT	RANKIN	G S	CORE:	?*	
Date Started	8/9/20	04	_ Date C	ompleted	8/19/2004	OCE	) Witness	<del></del>	No	)	
Soil Excavated	222	cubic ya	rds E	xcavation L	ength 25	Wid	th <u>20</u>		Depth	12	feet
Soil Disposed	36	cubic ya	rds C	Offsite Facility	y South M	lonument	_ Loca	tion_	Monum	ent, NM	1
FINAL ANALYTI	CAL RES	SULTS:	Sam	ple Date	8/12/2	004	Sample	e De	pth	12 ft	
Procure 5-point com laboratory test											ride
Sample	Benzene	Tol	uene	Ethylbenzene	Total Xyler	nes	GRO	Γ	DRO	Chlori	de
Location	mg/kg	mg	g/kg	mg/kg	mg/kg		ng/kg		mg/kg	mg/k	
4-WALL COMP.	0.127	0.4	437	0.533	2.418		319		1010	<20	,
BOTTOM FIELD COMP.	0.189	0.	587	0.758	2.797		319		819	106	;
BOTTOM LAB COMP.	0.123	0.	541	0.946	3.195		XXX		XXX	XXX	(
REMED. BACKFILL	0.0352	0.	171	0.291	1.056		250		732	<20	)
						L	LOCATIO	N	DEPTH (ft	pr	om
General Description o	f Remedial A	Action:	This junction	on box was loca	ated to the	<u></u>		-	6	8	34
south of an abandoned pro	duction batter	y. Although n	o facilities r	emain at the sit	e, a large			-	7		14
barren surface is visually-i	mpacted by hy	drocarbon. T	he junction	was eliminated	and the	<u> </u>	vertical	_ r	8	<del></del>	35
existing pipeline was slippe	ed with a new p	ooly pipeline.	The old jun	ction box site w	as delineated	<u> </u>	trench a junction	L	9		45
using a backhoe while chlo					<del></del>		junction	'	10		43
Throughout the 25 x 20 x		•						-	11		16
and similar to background		·				-			12		37
PID concentrations were e				*				ا۔	6		37
36 yds³ of this soil was dis					······································		15 ft North junction	-	8		13
backfilled on top up to the	· · · · · · · · · · · · · · · · · · ·		<del></del>	<del>-</del>		9	janoaoi	`	10		37
chloride is not threatening	to groundwate	r, remaining i	PH WIII nati	urally attenuate		—	4-wall cor	nn	12 n/a		37 <u></u> 34
	<u> </u>				<del> </del>		bottom cor		11/a 12		35
* Depth to groundwater he	m is ambiguou	is USGS ma	ns indicate	that the cite is l	ocated near a	— h	remed, bac		n/a		15
hydrogeologic boundary no			•			<del></del>	backgrou		0		50
<del></del>	<u>~</u>	<del></del>		sal manifests, g		L an RTFX ne					
Ondoodres. C	mondo grapn, i	J. 101.00, 100 10	ouno, diopo	sai mamoto, g	noundwater me	.p, 010110	ouno tablo,		u.i.o., 0.000 00	J.1.0.1	
I HEREBY	CERTIFY TI	HAT THE II		TION ABOVE			PLETE TO	тн с	E BEST OF	MY	
SITE SUPERVISOR	Joe Gatts	sid	NATURE_	la.	Satt	CO	MPANY	RIC	E Operating Co	ompany	<del></del>
REPORT ASSEMBLED B	Y <u>K</u>	istin Farris Pe	ope	SIGNATUR	E <u> </u>	intin	Lan	(2)	PODR		
DATE	<b>=</b>	10/21/2004		TITL	Æ		Project Se	cientis	at /		

# EME jct. P-24





undisturbed junction box looking north


1/7/2004







north excavation wall with spoils (looking north) 8/11/2004



backfilling excavation

8/19/2004



ID plate marking former junction (battery site in background) 8/25/2004

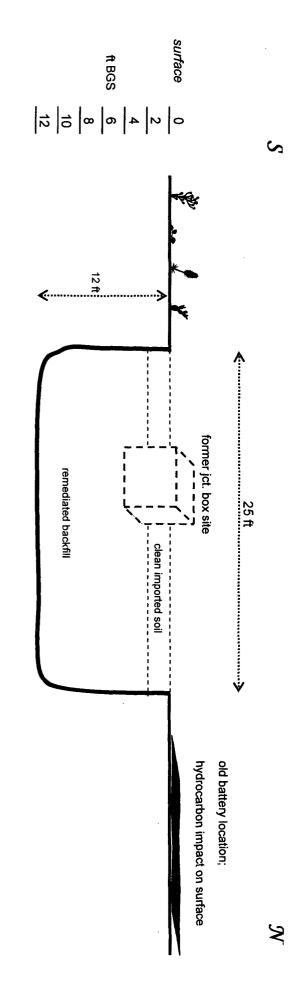


backfilled site with battery site in background

9/22/2004

## EME jct. P-24 25 x 20 x 12 ft

**Excavation Cross-Section** 



# 2004 BTEX Study

# Revised Junction Box Upgrade Plan (2003)

Site: System:

EME

jct. P-24

Date:

Sampler:

8/12/2004

Joe Gatts (RICE Operating)

Laboratory:

of Texas Environmental Lab

	bottom composite at 12 ft BGS						Dogument	uoiteoo I
		5	4	3	2		Component	Component
		1206.0	853.0	737.0	1027.0	31.0	(ppm)	PID reading
0.123				0.189			Benzene	
0.541	LAB COMPOSITE			0.587			Toluene	FIELD COMPOSITE
0.946	TE (mg/kg)			0.758			Ethyl Benzene	ITE (mg/kg)
3.195				2.797			d Benzene   Total Xylenes	)

U

are collected in this pattern. All composite sample components

Field PID tests < 100 ppm are considered final for BTEX. If PID is > 100 ppm, the components of the BTEX composite sample will be collected individually and will be composited under laboratory conditions to prevent excessive volatilization. A 15-box, 30-sample study will be made to compare field-compositing with lab-compositing BTEX samples. Composite components are collected in a skewed 'W' pattern.

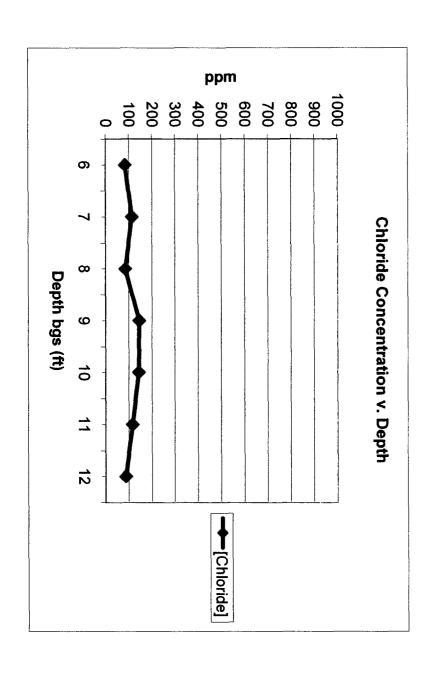
Revised Junction Box Upgrade Work Plan (July 16, 2003)

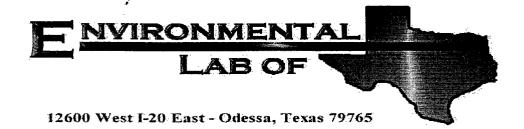
# EME jct. P-24 T20S, R36E

Vertical Delineation at Source

12	11	10	9	8	7	6	Depth bgs (ft)
87	116	143	145	85	114	84	[Cl'] ppm

Depth to groundwater here is ambiguous. USGS maps indicate that the site is located on a depth is  $\sim$ 36 ft and 117 ft to the the north of which groundwater hydrogeologic boundary line to





#### Analytical Report

#### **Prepared for:**

Roy Rascon
Rice Operating Co.
122 W. Taylor
Hobbs, NM 88240

Project: EME P-24

Project Number: None Given

Location: P-24

Lab Order Number: 4H18001

Report Date: 08/24/04

Project: EME P-24
Project Number: None Given

Project Manager: Roy Rascon

Fax: (505) 397-1471

Reported: 08/24/04 10:54

#### ANALYTICAL REPORT FOR SAMPLES

Sample ID	Laboratory ID	Matrix	Date Sampled	Date Received
Bottom Comp. at 12' bgs	4H18001-01	Soil	08/12/04 14:15	08/17/04 19:00
4 Wall Comp.	4H18001-02	Soil	08/12/04 14:00	08/17/04 19:00
Remed. Backfill	4H18001-03	Soil	08/12/04 14:15	08/17/04 19:00
Lab Comp. Bottom 1 - 5	4H18001-04	Soil	08/12/04 14:15	08/17/04 19:00

Project: EME P-24
Project Number: None Given
Project Manager: Roy Rascon

Fax: (505) 397-1471

Reported:
08/24/04 10:54

#### Organics by GC Environmental Lab of Texas

				ab of i			·		
Analyte	Result	Reporting Limit	Units	Dilution	Batch	Prepared	Analyzed	Method	Note
Bottom Comp. at 12' bgs (4H18001-01	l) Soil		•						
Benzene	0.198	0.100	mg/kg dry	100	EH42303	08/20/04	08/20/04	EPA 8021B	
Toluene	0.587	0.100	**	"	н	•	"	11	
Ethylbenzene	0.758	0.100	11	"	11	"	**	11	
Xylene (p/m)	2.43	0.100		11	**	"		**	
Xylene (o)	0.367	0.100	11	н	11	U	u.	"	
Surrogate: a,a,a-Trifluorotoluene		108 %	80-1	120	"	"	"	n	
Surrogate: 4-Bromofluorobenzene		97.4 %	80-1	120	"	"	"	"	
Gasoline Range Organics C6-C12	319	10.0	mg/kg dry	1	EH41713	08/18/04	08/18/04	EPA 8015M	
Diesel Range Organics >C12-C35	819	10.0	19	11	11	"	**	**	
Total Hydrocarbon C6-C35	1140	10.0	н	n	n	11		11	
Surrogate: 1-Chlorooctane		102 %	70-1	130	"	"	"	"	
Surrogate: 1-Chlorooctadecane		111 %	70-1	130	"	"	"	"	
4 Wall Comp. (4H18001-02) Soil								•	
Benzene	0.127	0.0500	mg/kg dry	50	EH42303	08/20/04	08/20/04	EPA 8021B	
Toluene	0.437	0.0500	Ħ	"	11	"	11	II .	
Ethylbenzene	0.533	0.0500	H	н	"	11	11	п	
Xylene (p/m)	2.13	0.0500	п	*	"	11	H	н	
Xylene (o)	0.288	0.0500	19	**	9	11	н	**	
Surrogate: a,a,a-Trifluorotoluene		125 %	80-	120	"	"	"	"	S-
Surrogate: 4-Bromofluorobenzene		101 %	80-	120	"	"	"	"	
Gasoline Range Organics C6-C12	319	10.0	mg/kg dry	1	EH41713	08/18/04	08/18/04	EPA 8015M	
Diesel Range Organics >C12-C35	1010	10.0	**	**	•	u	**	**	
Total Hydrocarbon C6-C35	1330	10.0	n	*	"	11	"	n	
Surrogate: 1-Chlorooctane		91.8 %	70	130	"	"	"	"	· · · · · · · · · · · · · · · · · · ·
Surrogate: 1-Chlorooctadecane		94.4 %	<i>70</i>	130	"	"	"	n	
Remed. Backfill (4H18001-03) Soil									
Benzene	0.0352	0.0250	mg/kg dry	25	EH42303	08/20/04	08/20/04	EPA 8021B	
Toluene	0.171	0.0250	•	11	н	*	н	ır	
Ethylbenzene	0.291	0.0250	"	н	**	11	u	II.	
Xylene (p/m)	0.891	0.0250	11	n	11	19	н		
Xylene (o)	0.165	0.0250	,,	11	н	11	**	19	
Surrogate: a,a,a-Trifluorotoluene		100 %	80-	120	"	"	"	"	
Surrogate: 4-Bromofluorobenzene		101 %	80-	120	"	n	"	"	
Gasoline Range Organics C6-C12	250	10.0	mg/kg dry	1	EH41713	08/18/04	08/18/04	EPA 8015M	
Diesel Range Organics >C12-C35	732	10.0	n	**	"	и	н	19	
Total Hydrocarbon C6-C35	982	10.0	"	tr	н	11	n	11	

Environmental Lab of Texas

The results in this report apply to the samples analyzed in accordance with the samples received in the laboratory. This analytical report must be reproduced in its entirety, with written approval of Environmental Lab of Texas.

Page 2 of 10

Project: EME P-24
Project Number: None Given
Project Manager: Roy Rascon

Fax: (505) 397-1471

Reported:
08/24/04 10:54

Organics by GC Environmental Lab of Texas

Analyte	Result	Reporting Limit	Units	Dilution	Batch	Prepared	Analyzed	Method	Notes
Remed. Backfill (4H18001-03) Soil	<del></del>		<del></del>		<del></del>	<del></del>			
Surrogate: 1-Chlorooctane		101 %	70-1.	30	EH41713	08/18/04	08/18/04	EPA 8015M	·
Surrogate: 1-Chlorooctadecane		106 %	70-1.	30	"	"	"	"	
Lab Comp. Bottom 1 - 5 (4H18001-0-	4) Soil								
Benzene	0.123	0.0500	mg/kg dry	50	EH42303	08/20/04	08/20/04	EPA 8021B	
Toluene	0.541	0.0500	н	"	"	11	"	**	
Ethylbenzene	0.946	0.0500	**	"	"	11	"		
Xylene (p/m)	2.81	0.0500	H	**	*	11	n .		
Xylene (o)	0.385	0.0500	H	, u	"	u	u	n	
Surrogate: a,a,a-Trifluorotoluene		120 %	80-1	20	"	"	"	,,	
Surrogate: 4-Bromofluorobenzene		111 %	80-1	20	"	"	"	"	

Project: EME P-24
Project Number: None Given

Project Manager: Roy Rascon

Fax: (505) 397-1471

Reported: 08/24/04 10:54

#### General Chemistry Parameters by EPA / Standard Methods Environmental Lab of Texas

	_	Reporting						<u>-</u> .
Analyte	Result	Limit Units	Dilution	Batch	Prepared	Analyzed	Method	Note
Bottom Comp. at 12' bgs (4)	H18001-01) Soil							
Chloride	106	20.0 mg/kg Wet	2	EH42308	08/18/04	08/23/04	SW 846 9253	
% Solids	88.0	%	1	EH41901	08/18/04	08/18/04	% calculation	
4 Wall Comp. (4H18001-02)	) Soil							
Chloride	ND	20.0 mg/kg Wet	2	EH42308	08/18/04	08/23/04	SW 846 9253	
% Solids	95.0	%	1	EH41901	08/18/04	08/18/04	% calculation	
Remed. Backfill (4H18001-0	03) Soil							
Chloride	ND	20.0 mg/kg Wet	2	EH42308	08/18/04	08/23/04	SW 846 9253	
% Solids	92.0	%	1	EH41901	08/18/04	08/18/04	% calculation	
Lab Comp. Bottom 1 - 5 (41	H18001-04) Soil							
% Solids	88.0	%	1	EH41901	08/18/04	08/18/04	% calculation	

Project: EME P-24
Project Number: None Given

Project Manager: Roy Rascon

Fax: (505) 397-1471

Reported: 08/24/04 10:54

Analyte	Result	Reporting Limit	Units	Spike Level	Source Result	%REC	%REC Limits	RPD	RPD Limit	Notes
Batch EH41713 - Solvent Extraction	(GC)									
Blank (EH41713-BLK1)				Prepared:	08/17/04	Analyzed	: 08/18/04			
Gasoline Range Organics C6-C12	ND	10.0	mg/kg wet							
Diesel Range Organics >C12-C35	ND	10.0	11							
Total Hydrocarbon C6-C35	ND	10.0	II .							
Surrogate: 1-Chlorooctane	39.6		mg/kg	50.0		79.2	70-130			
Surrogate: 1-Chlorooctadecane	37.0		"	50.0		74.0	70-130			
Blank (EH41713-BLK2)				Prepared:	08/17/04	Analyzed	: 08/18/04			
Gasoline Range Organics C6-C12	ND	10.0	mg/kg wet		··· <u>··</u> ········					
Diesel Range Organics >C12-C35	ND	10.0	n							-
Total Hydrocarbon C6-C35	ND	10.0	n							
Surrogate: 1-Chlorooctane	35.1		mg/kg	50.0		70.2	70-130	<del></del>		
Surrogate: 1-Chlorooctadecane	37.7		n	50.0		75.4	70-130			
LCS (EH41713-BS1)	_			Prepared:	08/17/04	Analyzed	1: 08/19/04	۳.		
Gasoline Range Organics C6-C12	453	10.0	mg/kg wet	500		90.6	75-125			
Diesel Range Organics >C12-C35	466	10.0	"	500		93.2	75-125			
Total Hydrocarbon C6-C35	919	10.0	**	1000		91.9	75-125			
Surrogate: 1-Chlorooctane	54.1		mg/kg	50.0		108	70-130			
Surrogate: 1-Chlorooctadecane	44.5		n	5 <b>0</b> .0		89.0	70-130			
LCS (EH41713-BS2)				Prepared:	08/17/04	Analyzed	l: 08/19/04			
Gasoline Range Organics C6-C12	424	10.0	mg/kg wet	500		84.8	75-125			
Diesel Range Organics >C12-C35	520	10.0	**	500		104	75-125			
Total Hydrocarbon C6-C35	944	10.0	#	1000		94.4	75-125			
Surrogate: 1-Chlorooctane	53.5		mg/kg	50.0		107	70-130	•		
Surrogate: 1-Chlorooctadecane	50.8		"	50.0		102	70-130			
Calibration Check (EH41713-CCV1)				Prepared	: 08/17/04	Analyzed	1: 08/18/04			
Gasoline Range Organics C6-C12	501		mg/kg	500		100	80-120			
Diesel Range Organics >C12-C35	546		**	500		109	80-120			
Total Hydrocarbon C6-C35	1050		11	1000		105	80-120			
Surrogate: 1-Chlorooctane	59.5			50.0		119	70-130			<del></del>
Surrogate: 1-Chlorooctadecane	57.1		"	50.0		114	70-130			

Project: EME P-24
Number: None Giver

Project Number: None Given Project Manager: Roy Rascon

Fax: (505) 397-1471

Reported: 08/24/04 10:54

		Reporting		Spike	Source		%REC		RPD	
Analyte	Result	Limit	Units	Level	Result	%REC	Limits	RPD	Limit	Notes
Batch EH41713 - Solvent Extraction	(GC)									
Calibration Check (EH41713-CCV2)				Prepared:	08/17/04	Analyzed	i: 08/18/04			
Gasoline Range Organics C6-C12	459		mg/kg	500		91.8	80-120			
Diesel Range Organics >C12-C35	538		"	500		108	80-120			
Total Hydrocarbon C6-C35	997		n	1000		99.7	80-120			
Surrogate: 1-Chlorooctane	59.7		<i>II</i>	50.0		119	70-130	<del></del>		
Surrogate: 1-Chlorooctadecane	55.4		"	50.0		111	<i>70-130</i>			
Matrix Spike (EH41713-MS1)	Sou	rce: 4H170	08-01	Prepared:	08/17/04	Analyzed	1: 08/18/04			
Gasoline Range Organics C6-C12	474	10.0	mg/kg dry	500	22.5	90.3	75-125			
Diesel Range Organics >C12-C35	654	10.0	11	500	147	101	75-125			
Total Hydrocarbon C6-C35	1130	10.0	**	1000	170	96.0	75-125			
Surrogate: I-Chlorooctane	55.8		mg/kg	50.0		112	70-130			
Surrogate: 1-Chlorooctadecane	54.8		"	50.0		110	70-130			
Matrix Spike (EH41713-MS2)	Sou	rce: 4H180	05-01	Prepared:	08/18/04	Analyzed	1: 08/19/04			
Gasoline Range Organics C6-C12	524	10.0	mg/kg dry	505	ND	104	75-125	<del>-</del>		
Diesel Range Organics >C12-C35	565	10.0	11	505	ND	112	75-125			
Total Hydrocarbon C6-C35	1090	10.0	n	1010	ND	108	75-125			
Surrogate: 1-Chlorooctane	60.7		mg/kg	50.0		121	70-130			
Surrogate: 1-Chlorooctadecane	47.9		•#	50.0		95.8	70-130			
Matrix Spike Dup (EH41713-MSD1)	Sou	rce: 4H170	08-01	Prepared:	08/17/04	Analyzed	1: 08/18/04			
Gasoline Range Organics C6-C12	475	10.0	mg/kg dry	500	22.5	90.5	75-125	0.211	20	
Diesel Range Organics >C12-C35	665	10.0	H	500	147	104	75-125	1.67	20	
Total Hydrocarbon C6-C35	1140	10.0	H	1000	170	97.0	75-125	0.881	20	
Surrogate: 1-Chlorooctane	55.3		mg/kg	50.0		111	70-130			
Surrogate: 1-Chlorooctadecane	55.2		"	50.0		110	70-130			
Matrix Spike Dup (EH41713-MSD2)	Sou	rce: 4H180	05-01	Prepared:	08/18/04	Analyzed	d: 08/19/04			
Gasoline Range Organics C6-C12	522	10.0	mg/kg dry	505	ND	103	75-125	0.382	20	
Diesel Range Organics >C12-C35	562	10.0	<b>17</b>	505	ND	111	75-125	0.532	20	
Total Hydrocarbon C6-C35	1080	10.0	Ħ	1010	ND	107	75-125	0.922	20	
Surrogate: 1-Chlorooctane	61.1		mg/kg	50.0		122	70-130			
Surrogate: 1-Chlorooctadecane	51.5		"	50.0		103	<i>70-130</i>			

Project: EME P-24
Project Number: None Given
Project Manager: Roy Rascon

Fax: (505) 397-1471

Reported:
08/24/04 10:54

Analosa	D 14	Reporting	T 3 '	Spike	Source	0/DEC	%REC	npp	RPD	N7 :
Analyte	Result	Limit	Units	Level	Result	%REC	Limits	RPD	Limit	Notes
Batch EH42303 - EPA 5030C (GC)										
Blank (EH42303-BLK1)				Prepared	& Analyzo	ed: 08/20/	04			
Benzene	ND	0.0250	mg/kg wet							
Toluene	ND	0.0250	"							
Ethylbenzene	ND	0.0250	**							
Xylene (p/m)	ND	0.0250	**							
Xylene (o)	ND	0.0250	**							
Surrogate: a,a,a-Trifluorotoluene	86.1		ug/kg	100		86.1	80-120			
Surrogate: 4-Bromofluorobenzene	91.1		"	100		91.1	80-120			
LCS (EH42303-BS1)				Prepared	& Analyzo	ed: 08/20/	04			
Benzene	88.5		ug/kg	100		88.5	80-120			
Toluene	87.1		11	100		87.1	80-120			
Ethylbenzene	87.5		**	100		87.5	80-120			
Xylene (p/m)	191		. "	200		95.5	80-120			
Xylene (o)	96.2		H	100		96.2	80-120			
Surrogate: a,a,a-Trifluorotoluene	88.1			100		88.I	80-120			
Surrogate: 4-Bromofluorobenzene	89.4		"	100		89.4	80-120			
Calibration Check (EH42303-CCV1)				Prepared:	08/20/04	Analyzed	l: 08/23/04			
Benzene	89.2		ug/kg	100		89.2	80-120	· · · · · · · · · · · · · · · · · · ·		
Toluene	86.5			100		86.5	80-120			
Ethylbenzene	82.2		**	100		82.2	80-120			
Xylene (p/m)	182		•	200		91.0	80-120			
Xylene (o)	91.3		11	100		91.3	80-120			
Surrogate: a,a,a-Trifluorotoluene	85.9			100		85.9	80-120			
Surrogate: 4-Bromofluorobenzene	89.5		"	100		89.5	80-120			
Matrix Spike (EH42303-MS1)	So	ource: 4H190	07-01	Prepared:	: 08/20/04	Analyzed	1: 08/23/04	•		
Benzene	91.6		ug/kg	100	ND	91.6	80-120			
Toluene	90.5		u	100	ND	90.5	80-120			
Ethylbenzene	89.5		n	100	ND	89.5	80-120			
Xylene (p/m)	194		91	200	ND	97.0	80-120			
Xylene (o)	95.9		11	100	ND	95.9	80-120			
Surrogate: a,a,a-Trifluorotoluene	88.5			100		88.5	80-120			
Surrogate: 4-Bromofluorobenzene	<i>82</i> , <i>7</i>		"	100		<b>82</b> .7	80-120			

Project: EME P-24

Project Number: None Given Project Manager: Roy Rascon

Fax: (505) 397-1471

Reported: 08/24/04 10:54

Analyte	Result	Reporting Limit	Units	Spike Level	Source Result	%REC	%REC Limits	RPD	RPD Limit	Notes
Batch EH42303 - EPA 5030C (GC)										
Matrix Spike Dup (EH42303-MSD1)	So	urce: 4H1900	7-01	Prepared:	08/20/04	Analyzed	1: 08/23/04	,		
Benzene	92.3		ug/kg	100	ND	92.3	80-120	0.761	20	
Toluene	91.2		**	100	ND	91.2	80-120	0.770	20	
Ethylbenzene	91.4		**	100	ND	91.4	· 80-120	2.10	20	
Xylene (p/m)	198		"	200	ND	99.0	80-120	2.04	20	
Xylene (o)	99.2		•	100	ND	99.2	80-120	3.38	20	
Surrogate: a,a,a-Trifluorotoluene	87.0		77	100		87.0	80-120			
Surrogate: 4-Bromofluorobenzene	87.7		"	100		87.7	80-120			

Project: EME P-24

Project Number: None Given Project Manager: Roy Rascon

Fax: (505) 397-1471

Reported: 08/24/04 10:54

#### General Chemistry Parameters by EPA / Standard Methods - Quality Control Environmental Lab of Texas

Analyte	Result	Reporting Limit Units	Spike Level	Source Result	%REC	%REC Limits	RPD	RPD Limit	Notes
Batch EH41901 - General Preparation	(Prep)								
Blank (EH41901-BLK1)			Prepared	& Analyza	ed: 08/18/0	04			
% Solids	100	%							
Duplicate (EH41901-DUP1)	So	urce: 4H18001-01	Prepared	& Analyz	ed: 08/18/0	04			
% Solids	88.0	%		88.0			0.00	20	
Batch EH42308 - Water Extraction Blank (EH42308-BLK1)			Prepared	: 08/18/04	Analyzed	: 08/23/04			· · · · · · · · · · · · · · · · · · ·
Chloride	ND	20.0 mg/kg Wet							
Matrix Spike (EH42308-MS1)	So	urce: 4H18002-01	Prepared	: 08/18/04	Analyzed	: 08/23/04			
Chloride	1170	20.0 mg/kg Wet	500	702	93.6	80-120			
Matrix Spike Dup (EH42308-MSD1)	So	urce: 4H18002-01	Prepared	: 08/18/04	Analyzed	: 08/23/04			
Chloride	1160	20.0 mg/kg Wet	500	702	91.6	80-120	0.858	20	
Reference (EH42308-SRM1)			Prepared	: 08/18/04	Analyzed	1: 08/23/04			
Chloride	4940	mg/kg	5000		98.8	80-120			

Project: EME P-24 Project Number: None Given Project Manager: Roy Rascon Fax: (505) 397-1471 Reported:

08/24/04 10:54

#### **Notes and Definitions**

S-04 The surrogate recovery for this sample is outside of established control limits due to a sample matrix effect.

Analyte DETECTED DET

ND Analyte NOT DETECTED at or above the reporting limit

NR Not Reported

dry Sample results reported on a dry weight basis

RPD Relative Percent Difference

LCS Laboratory Control Spike

MS Matrix Spike

Dup Duplicate

Report Approved By:

Raland K. Tuttle, QA Officer

Celey D. Keene, Lab Director, Org. Tech Director

Jeanne Mc Murrey, Inorg. Tech Director

James L. Hawkins, Chemist/Geologist

Sara Molina, Chemist

Sandra Biezugbe, Lab Tech.

This material is intended only for the use of the individual (s) or entity to whom it is addressed, and may contain information that is privileged and confidential.

If you have received this material in error, please notify us immediately at 432-563-1800.

# Environmental Lab of Texas, Inc.

Odessa, Texas 79763 12600 West I-20 East

CHAIN OF CUSTODY RECORD AND ANALYSIS REQUEST

Project Name:

Project #:

75-24

Project Loc:

Phone: 915-563-1800 Fax: 915-563-1713

Operating Ray Rascon Company Name RICE Project Manager:

Telephone No: (SOS) 393-9174 City/State/Zip: Hobbs, NM Company Address: 123 M.

Sampler Signature:

TAT bisbrist RUSH TAT (Pre-Schedule) Analyze For BTEX 8021B/5030 Metala: As Ag Ba Cd Cr Pb Hg Se TOTAL: TPH 8015M GRO/DRO 8001/2001 XT H9T 1.814 H9T TOG I CL I SAR LEC Office (specify): Matrix Sludge Water Ofher ( Specify) Preservative 'OS<sup>E</sup>H HOEN HCi X No. of Containers 2.09 7:00 7:07 Time Sampled 8/12/04 402119 Date Sampled Comp at 12695 FIELD CODE マサ Batton Br Hom REMD Brtom Ŧ -02 ō

ひなら シメン

3051 3261 8

atril}.

Temperature Upon Receipt Sample Containers Infact?

\_aboratory Comments:

Time

Composite in

オン オの

3

A

N

#

Special Instructions:

17:00

8/16/04

8/17

### Environmental Lab of Texas Variance / Corrective Action Report – Sample Log-In

Client: Rice Operating Co.					
Date/Time: <u>08-18-04-@ 0830</u>					
Order#: 4 H 18 CO 1					
Initials:					
Sample Receipt	Checkli	st			
Temperature of container/cooler?	(Yes)	No	0.5	С	
Shipping container/cooler in good condition?	(Yes)	No	<u> </u>		
Custody Seals intact on shipping container/cooler?		No	Mat proc	- Armet	
Custody Seals intact on sample bottles?	Yes		Not pres		
	Yes	No	ot pres	200	
Chain of custody present?	(Yes)	No	<del></del>		
Sample Instructions complete on Chain of Custody?	Yes	No			
Chain of Custody signed when relinquished and received?	Yes	No			
Chain of custody agrees with sample label(s)	Yes	No			
Container labels legible and intact?	Yes)	No	<del></del>		
Sample Matrix and properties same as on chain of custody?	Yes	No			
Samples in proper container/bottle?	Yes	No	·····		
Samples properly preserved?	(Yes)	No			
Sample bottles intact?	(Yes)	No			
Preservations documented on Chain of Custody?	(Tes	No			
Containers documented on Chain of Custody?	(Fes)	No			
Sufficient sample amount for indicated test?	Yes	No			
All samples received within sufficient hold time?	(Yes)	No			
VOC samples have zero headspace?	Yes)	No	Not Applic	able	
Other observations:					
			٠		
Variance Docum	nentatio	n:			
Contact Person: Date/Time: Contacted by:					
Regarding:				,	
			<del></del>	<del></del>	
	<del></del>				
					· · · · · · · · · · · · · · · · · · ·
Corrective Action Taken:					
•		<del></del>		·····	
				<del></del>	

Manifest # 10722

#### SOUTH MONUMENT RFACE WASTE FACILITY

(505) 392-1050 WORK (505) 390-3665 CELL (505) 391-8391 HOME

- DIRT SALES JOE GIATTS TRANSPORTER NAME & ADDRESS RWI DESCRIPTION OF WASTE QUANTITY 12 YDS. Non-Hazardous Hydrocarbons FACILITY CONTACT: CONTACT SIGNATURE OF CELL NUMBER MATERIAL PLACED IN: NAME OF TRANSPORTER (DRIVER):

DISPOSAL SITE

South Monument Surface Waste Facility

P. O. Box 418

Hobbs, NM 88241-0418 S25 T20S R36E N/2 NE/4 PERMIT #NM-01-0032

505-390-3665 CELL 505-391-8391 HOME

"As a condition of acceptance for disposal, I hereby certify that this waste is an exempt waste as defined by the Environmental Protection Agency (EPA). The waste are: generated from oil and gas exploration and production operations; exempt from Resource Conservation and Recovery Act (RCRA) Subtitle C regulations; and not mixed with non-exempt waste."

FACILITY REPRESENTATIVE

= 1/cad clean out

Manifest # 10723

#### SOUTH MONUMENT SURFACE WASTE FACILITY

LANDFARM - DIRT SALES

(505) 392-1050 WORK (505) 390-3665 CELL (505) 391-8391 HOME

JOE GIATTS

FME P-24 UI/P Sec 24 T-205 R 36 E
ORIGINATING LOCATION LEASE OPERATOR TRANSPORTER NAME & ADDRESS DESCRIPTION OF WASTE QUANTITY 12 YDS. Non-Hazardous Hydrocarbons FACILITY CONTACT: CELL NUMBER MATERIAL PLACED IN: NAME OF TRANSPORTER (DRIVER): DISPOSAL SITE South Monument Surface Waste Facility PERMIT #NM-01-0032 P. O. Box 418

"As a condition of acceptance for disposal, I hereby certify that this waste is an exempt waste as defined by the Environmental Protection Agency (EPA). The waste are: generated from oil and gas exploration and production operations; exempt from Resource Conservation and Recovery Act (RCRA) Subtitle C regulations; and not mixed with non-exempt waste."

FACILITY REPRESENTATIVE

Hobbs, NM 88241-0418

S25 T20S R36E N/2 NE/4

8-12-04 DATE

505-390-3665 CELL 505-391-8391 HOME

Manifest # 10724

#### SOUTH MONUMENT SURFACE WASTE FACILITY

LANDFARM - DIRT SALES

(505) 392-1050 WORK (505) 390-3665 CELL (505) 391-8391 HOME

JOE GATTS Rice Correting FME	P-24 11/P Sec 24 T.M.
Nice Corating FME LEASE OPERATOR	ORIGINATING LOC
TRANSPORTER NAME & ADDRESS  RWI	
DESCRIPTION OF WASTE	QUANTITY
Non-Hazardous Hydrocarbons	YDS.
FACILITY CONTACT:  SIGNATURE OF CONTACT	8-12-04 DATE
CELL NUMBER MATERIAL PLACED IN:	<u>B-3</u>
NAME OF TRANSPORTER (DRIVER):  SIGNATURE OF DRIVER	8-12-04 DATE
DISPOSAL SITE South Monument Surface Waste Facility P. O. Box 418	PERMIT #NM-01-0032

"As a condition of acceptance for disposal, I hereby certify that this waste is an exempt waste as defined by the Environmental Protection Agency (EPA). The waste are: generated from oil and gas exploration and production operations; exempt from Resource Conservation and Recovery Act (RCRA) Subtitle C regulations; and not mixed with non-exempt waste."

FACILITY REPRESENTATIVE

S25 T20S R36E N/2 NE/4

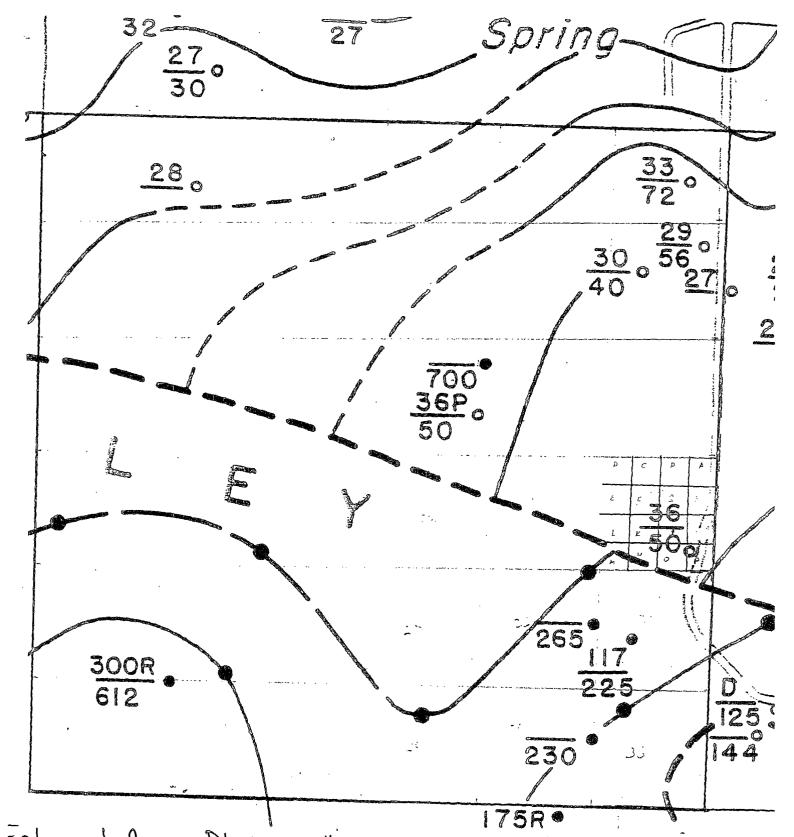
88241-0418

Hobbs, NM

8-12-04

505-390-3665 CELL

505-391-8391 HOME



Enlarged from Plate 2 "Groundwater Map of Southern Map Lea County, New Mexico"

From USGS book "Goology & Groundwater Conditions in South

by Nicholson & Clobach 1961