RECEIVED By OCD District 1 at 3:19 pm, Sep 21, 2015

PANTHER ENERGY SERVICES, LLC

P.O. BOX 1321

S. 3RD STREET

IAL, NM 88252 575.395.2654

575.395.2162



APPROVED

By OCD District 1 at 3:20 pm, Sep 21, 2015

Ms. Jones

Panther Energy Services, LLC (Panther) is doing a remediation for Fulfer Oil & Cattle Company (Fulfer). The location is "South Langlie Jal Unit Injection Station." Fulfer filed the original C-141 on August 31, 2015 by production foreman, Gary Wink. The site was assigned Remediation Permit RP-3831.

SITE DESCIPTION

The site is located approximately 1 mile north of Jal, New Mexico. The legal location for this location is Letter I, Section 7, Township 25S, Rnage 37E, in Lea County New Mexico.

Latitude: 32.14467550 Longitude: -103.2013370

DRIVING DIRECTIONS

From intersection NM-18/NM-128 turn west – Drive 0.2 miles, turn north on 3rd Street drive for 1.4 miles. Turn west, drive 0.2 miles, turn north drive 400 feet.

BACKGROUND INFORMATION

On August 22, 2015 it was discovered that lightning struck a 500 barrel produced water tank and it was reported to Mark Whitaker by Fulfer Oil & Cattle. It was then that the remaining fluid got recovered.

On August 31, 2015 the initial C-141 was submitted.

On September 11, 2015 Panther was contacted to asses and remediate a 50' x 50' area where the fluid went outside of the location.

On September 15, 2015 Panther made the one call to make sure the area was clear.

WORK PLAN

Panther proposes to excavate the impacted area which measures approximately 50 feet in length and 50 feet in width. We plan on pushing up and disposing of the first 2 feet of contaminated soil and then take samples to see how far it seeped into the ground. Once we know the depth, and get the samples back from the lab, we will submit to OCD. If no further action has to be taken, we will backfill area.

No remedial action has been taken yet, due to the approval from OCD on our work plan.

GROUND WATER

Per New Mexico Office of State Engineers, the ground water is approximately 50-99 feet deep.

RP # 3831

District I
1625 N. French Dr., Hobbs, NM 88240
District II
811 S. First St., Artesia, NM 88210
District III
1000 Rio Brazos Road, Aztec, NM 87410
District IV
1220 S. St. Francis Dr., Santa Fe. NM 87505

State of New Mexico Energy Minerals and Natural Resources


Submit 1 Copy to appropriate District Office in accordance with 19.15.29 NMAC.


Form C-141


Revised August 8, 2011


Oil Conservation Division 1220 South St. Francis Dr. Santa Fe. NM 87505

Santa	Fe, NM 8750)5		
Release Notification	on and Co	rrective A	ction	
	OPERAT	OR	Initi	al Report Final Rep
Name of Company FULFER OIL+ CATTLE, LLC	Contact GA	RY W. WIN	K	
Address Po Box/227 JAL,NM 88252	Telephone N	0.575-390	. 5095	
Facility Name SOUTH LANGUE JAL UNIT INJ STATE	WFacility Type	WATER I	njection:	STATION
Surface Owner GREG FULFER Mineral Owner		API No.		
LOCATIO	ON OF REL	EASE		
Unit Letter Section Township Range Feet from the Nort		Feet from the	ne East/West Line County	
I 7 258 37E 1650' 3	50UTH	960	EAST	LEA
Latitude	Longitude	2		
NATURI	E OF RELE	ASE		
Type of Release PROBUCES	Volume of I	Release 150		Recovered 5
Source of Release 500 BBL F6 TANK STRUCK BY LOW Was Immediate Notice Given?	Date and Ho	our of Occurrence	Date and	Hour of Discovery 8-22-15
Was Immediate Notice Given? Yes No Not Required Not Required NARK WHITAKER 1:30A				
By Whom? GARY W. WINK	Date and Hour 8-22-15 10:13 AM			
Was a Watercourse Reached?	If YES, Volume Impacting the Watercourse.			
If a Watercourse was Impacted, Describe Fully.*	N/A			
Describe Cause of Problem and Remedial Action Taken.* LIGHT WATER TANK, SHOT IN WELLS, Describe Area Affected and Cleanup Action Taken.* 300 X 100 BATTERY, SCRAPED UP AFFECTED				
I hereby certify that the information given above is true and complete to regulations all operators are required to report and/or file certain release public health or the environment. The acceptance of a C-141 report by t should their operations have failed to adequately investigate and remedia or the environment. In addition, NMOCD acceptance of a C-141 report federal, state, or local laws and/or regulations.	the best of my k notifications and he NMOCD manate contaminatio	nowledge and ur d perform correct rked as "Final Re n that pose a thre	nderstand that purs ive actions for rel port" does not rel at to ground water	suant to NMOCD rules and eases which may endanger eve the operator of liability
	OIL CONSERVATION DIVISION			
Signature:				
Printed Name: GARY W. WINK	Approved by Environmental Specialist:			
Title: PRODUCTION FOREMAN	Approval Date	Approval Date: Expira		Date:
E-mail Address: garywinke leaenergy. Com Date: 8-3(-15 Phone: 575-390-5095 Attach Additional Sheets If Necessary	Conditions of Approval:			Attached











Google earth

miles 1 2

A

X= the spot of the spill.

