District I
1625 N. French Dr., Hobbs, NM 88240
District II
811 S. First St., Artesia, NM 88210
District III
1000 Rio Brazos Road, Aztec, NM 87410
District IV
1220 S. St. Francis Dr., Santa Fe, NM 87505

## State of New Mexical State of

Energy Minerals and Natura By Kellie Jones at 11:14 am, Jan 25, 2016

Oil Conservation Division 1220 South St. Francis Dr. Santa Fe, NM 87505 Submit 1 Copy to appropriate District Office in accordance with 19.15.29 NMAC.

Release Notification and Corrective Action

						OPERA'	TOR		☐ Initi	al Report	$\boxtimes$	Final Repor
Name of Co		Oxy Permia				Contact (	Casey Summers			^		
Address 6 Desta Drive, Midland, TX 79705						Telephone No. (575) 513-8289						
Facility Na	me State	P Central B	attery			Facility Typ	e Battery					
Surface Ow	ner Stat	е		Mineral (	Owner				API No	. 30-025-	12180	
				LOC	TIO	V OE DEI						
Unit Letter	Section	Township	Range	Feet from the		N OF RE		T 1/13	(7 . T.			
, omit Zoner	Section	i 10wiisiiip	Range	rect nom the	North	South Line	Feet from the	East/v	Vest Line	County		
L	32	22S	38E							Lea Count	y, NM	
			1	Latitude <u>N 32.3</u>	34449°	Longitu	de <u>W 103.08889</u>	<u>9°</u>				
				NAT	URE	OF RELI	EASE					
Type of Rele		nd produced w					Release 6 bbls o	oil,	Volume F	Recovered	5 bbls	
Source of Re		ket failure on	the heater	treater		Date and H 09/04/2015	lour of Occurrence	e	Date and	Hour of Dis	covery	
Was Immedia	ate Notice G		Yes 🛛	No 🗌 Not Re	equired	If YES, To Kellie Jone	Whom? s, Jamie Keyes, &	t Tomas	Oberding	-NMOCD		
By Whom?	Kathy Pur	vis, BBC Inter			Date and H							
Was a Watercourse Reached?						If YES, Volume Impacting the Watercourse.						
			Yes 🛚									
If a Watercou	rse was Imp	pacted, Descril	be Fully.*				DEVIEW					
						_   <i> </i>	REVIEW					
						E	By Kellie Jo	nes a	at 11:1	4 am. Ja	n 25	. 2016
D. ". C	CD 11											
Describe Caus	se of Proble	m and Remed	ial Action	Taken.*								
Gasket failure 5 bbls of fluid	on the heat s and the ga	er treater caus sket was repla	ed 6 bbls aced.	of oil and 15 bbls	s of prod	uced water to	leak onto the gro	ound, ins	side the ber	m. A vacuu	m truck	c recovered
Describe Area	Affected a	nd Cleanup A	ction Take	en.*					11-10			
The affected a the lined batte	rea is appro ry and repla	ximately 15'; wing it with cl	x 30° on lo ean mater	ocation inside the	berm. I	Remediation v	was completed by	removii	ng the con	taminated m	aterial f	rom inside
public health of should their or	operators a or the environerations had ment. In ad-	re required to onment. The a ve failed to ad dition, NMOC	report and ecceptance lequately i D accepta	l/or file certain re of a C-141 repor nvestigate and re	lease no t by the mediate	tifications and NMOCD mat contamination	cnowledge and und perform correction rked as "Final Report that pose a threat the operator of re	ive actio port" do	ons for rele es not relie	ases which reve the opera	nay end tor of l	langer iability
Signature:		arribridham promound habeth de alemana	_				OIL CONS	ERVA	ATION I	DIVISIO	Ŋ	
Printed Name:	Casey Sı	unmers			A	pproved by E	Environmental Spe	ecialist:	les?	70		
Title: NM E	nvironment	al Advisor			A	pproval Date	: 01/25/2016	Ex	spiration D	eate: //		
E-mail Addres	s: <u>Casey</u>	Summers@ox	(y.com		c	onditions of A	Approval:		-			
Date:  -	9-16		Phone:	(575) 513-828	9	//				Attached 1RP-3871		
Attach Addition	angl Shaata	If Magagaa										

#### **Closure Report**

Site Description							
Site Name:	State P Central Battery						
Company:	Oxy Permian Ltd.						
Legal Description:	U/L L, Section 32, T22S, R38E						
County:	Lea County, NM						
GPS Coordinates:	N 32.34449° W 103.08889°						

Release Data							
Date of Release:	09/04/2015						
Type of Release:	Oil and produced water						
Source of Release:	Gasket failure on heater treater						
Volume of Release:	6 bbls oil, 15 bbls produced water						
Volume Recovered:	5 bbls						

Remediation Specifications						
Remediation Parameters:	Remove contaminated soil from inside the lined containment and replace it with clean soil.					
Remediation Activities:	01/08/2016 to 01/15/2016					

Plan Sent to OCD:	n/a- lined btry	n/a- lined battery
OCD Approval of Plan:	n/a- lined btry	n/a- lined battery
Plan Sent to BLM:	n/a	n/a
BLM Approval of Plan:	n/a	n/a

Supporting Documentation						
Initial C-141	Signed 09/21/2015					
Final C-141	Signed 01/19/2016					
Site Diagram	September 2015					
Groundwater Plot	150'					
TOPO Maps	September 2015					
Lab Summary	n/a- lined battery					
Lab Analysis	n/a- lined battery					
Correspondence	n/a					

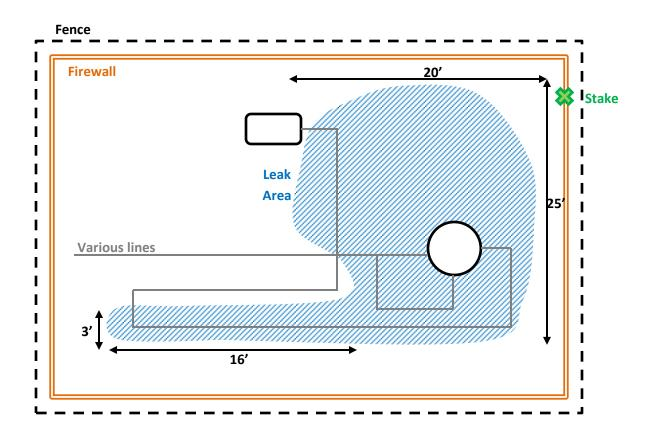
#### **Request for Closure**

Based on the completion of the remediation plan as agreed upon, BBC International requests closure approval from NMOCD.

Cliff Brunson, President of BBC International Inc. 01/19/2016

## N 1

# Oxy State P Central Battery



U/L L, Section 32, T22S, R38E

Lea County, NM

N 32.34449° W 103.08889°

API# 30-025-12180

# Oxy State P Central Battery Date: 09/14/2015 DRWG by: K. Purvis NOT TO SCALE File: Oxy 2015

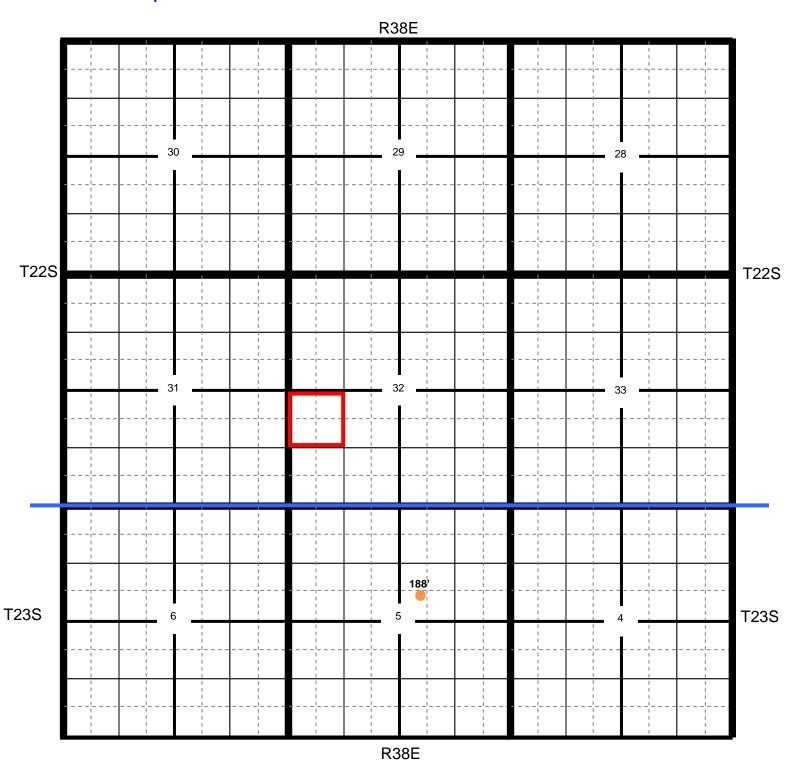


#### **Groundwater Plot**

#### Oxy State P Central Battery

CountyUnit LetterSectionTownshipRangeLeaL3222S38E

Trend Map 150'

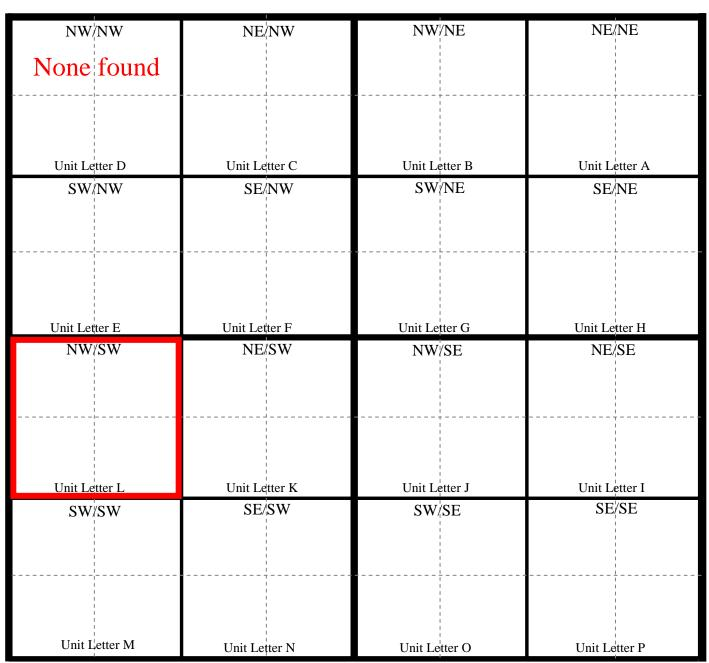


#### Oxy State P Central Battery

CountyUnit LetterSectionTownshipRangeLeaL3222S38E

Trend Map 150'

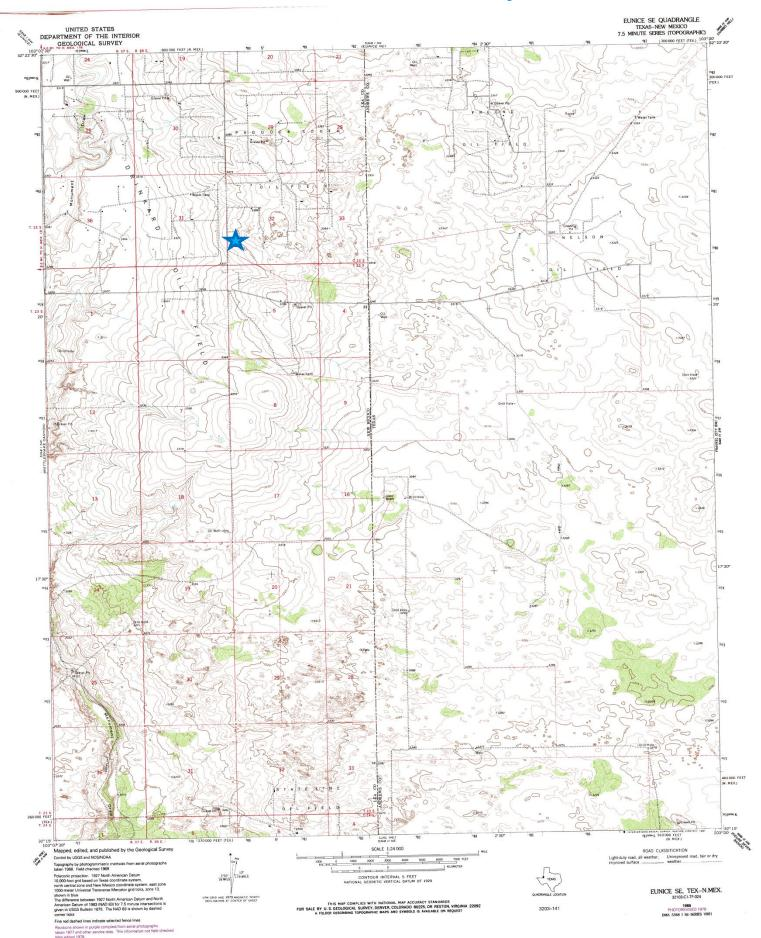
1



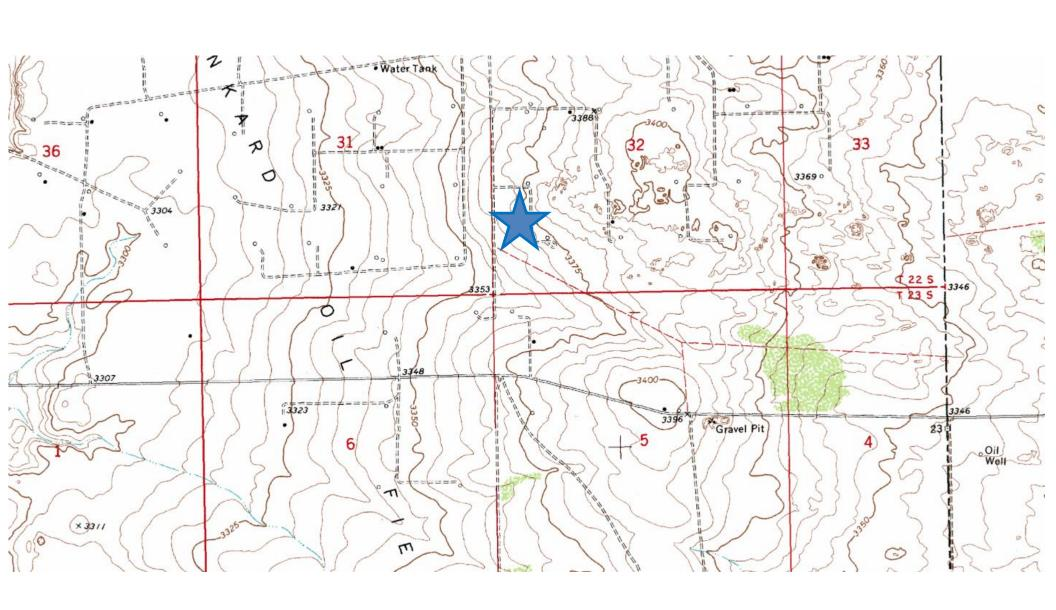
3

### Oxy

### **State P Central Battey**



# Oxy State P Central Battery

































































District I
1625 N. French Dr., Hobbs, NM 88240
District II
811 S. First St., Artesia, NM 88210
District III
1000 Rio Brazos Road, Aztec, NM 87410
District IV
1220 S. St. Francis Dr., Santa Fe, NM 87505

#### State of New Mexico Energy Minorals and Natural Resources

Form C-141 Revised August 8, 201 t

Oil Conservation Division 1220 South St. Francis Dr. Santa Fe, NM 87505 Submit 1 Copy to appropriate District Office in accordance with 19,15,29 NMAC.

			Kel	ease Notifica	atio:			etion			
Name of C	omnany	Oxy Permis	us I sel	TWO CHEST OF THE PARTY OF THE P		OPERA	**************************************	⊠ ⊠	Initial Rep	ort [	Final Rep
		ive, Midlan		705		Contact I	Dusty Wilson No. (432) 685	5-5771	······································	······································	handa in ann an a
Facility Na		P Central E				Facility Typ		7-37 F A	***************************************		<del>alleria alla proprieta del como a que p</del> rop
Surface Ov	mer Stat	e		Mineral Ov	vner		7-7-	AP	I No. 30-(	)25-1218	<u> </u>
				LOCAT	rio!	N OF REI	LEASE		······································		
Unit Letter	Section	'l'ownship	Range			South Line	Feet from the	East/West L	ine Count	у	7,000,000,000,000,000,000,000
L	32	22S	38E						I an C	ounty, NI	Lar.
			]	.ntitude <u>N 32 34</u>	1490	I anoitu	de <u>W 103.0888</u>	ne		outry, 14	AT
								Z			
Type of Rela	ase Oil an	d produced w	/ater	IVAIU	KL	OF RELI	SASE Release 6 bbls o	il I Volu	me Recovere	d 5 bb	la
						15 bbls pro	duced water				
Annual and the state of the sta						Date and H 09/04/2015	our of Occurrence	C Date	and Hour of	Discover	у
Vas Immedi	ite Notice G		Ves IXI	No 🔲 Not Requ	lead.	If YES, To		****	** ** ***		//////////////////////////////////////
By Whom?	Kathy Purv	is, NDC Inter		A 130 (ma) 1 4D1 150.440	illiniki	B	s, Jamie Keyes, & our 09/08/2015		ung-NMQC	) 	50.
/as a Water	ourse Reacl	red?	Mary of the section o	**************************************	******	If YES, Volume Impacting the Watercourse.					
£ - 11/	t	acted, Describ	Yes ⊠								
Describe Caus Sasket failure 5 bbls of fluid	on the heate	er treater caus	ed 6 bbls o	Taken.*  of oil and 15 bbls of	produ	seed water to	leak onto the grou	und, inside the	benn. A va	cuum tru	ck recovered
escribe Area	Affected an	d Cleanup Ac	tion Take	п.*		····	<del>10.7888€15790000007999999</del> \$≈47.÷	TO THE PARTY OF TH	Militaria de la compania de la comp	e a filosofulfillade	**************************************
he affected n y NMOCD.	ea is approx	ilmately 15' x	30° on lo	cation inside the bea	rnı. R	emediation w	fill be completed i	in accordance	with a remed	liation pl	an approved
ablic health o Tould their op	operators are the enviror crations hav tent. In add	e required to t iment. The ac e failed to ack ition. MMOC	report and reeptance equately in Discrete	s true and complete for file certain releas of a C-141 report by estigate and remed acc of a C-141 repo	se noti y the N diate o	ifications and NMOCD mark contamination	perform correctived as "Final Rep	ort" does not	releases which relieve the op	h may en perator of	idanger liability
Signature: July 1						OIL CONSERVATION DIVISION					
311111111111111111111111111111111111111											
	Dusty Wil				Ap	proved by En	vironmental Spec	dalist:			
inted Napre:	Dusty Wi	XXXIII COMMINICATION COMMINICA			-	proved by En	vironmental Spec	falist: Expiratio	n Date:	rakers municus	