Digital 1025 N. French Dr., Hobbs, NM 8824n Phone; 1575) 393-6161 Fixe; (575) 393-0720 District.ff STI S. First St., Artesia, NA 88210 Phone; (575) 748-1233 Fax; (575) 748-0720

District.III 1000 Rio Brazos Road, Aztec/ NAI \$7410 Phone: (505) 334-6178 Fay: (505) 334-6170

1220 S.St. Francis Dr., Santa Fe, NM \$7505 Phone: (505) 476-3460 Fax: (505) 476-3462

State of New Mexico Energy, Minerals & Natural Resources Department OIL CONSERVATION DIVISION 1220 South St. Francis Div

Santa Fe, NM 87505

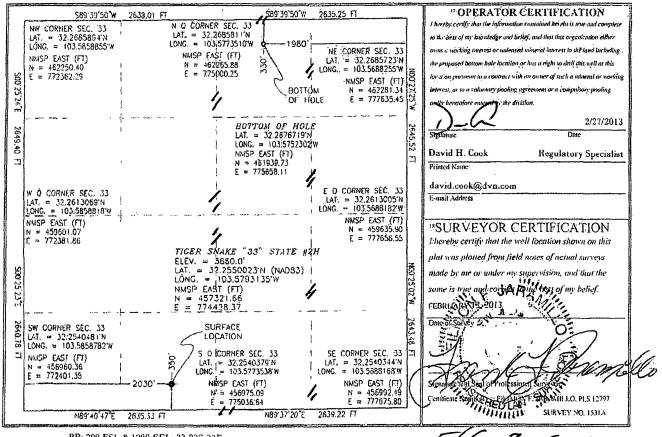
Form C-102 Revised August 1, 2011 Submit one copy to appropriate District Office

☐ AMENDED REPORT

WELL LOCATION AND ACREAGE DEDICATION PLAT

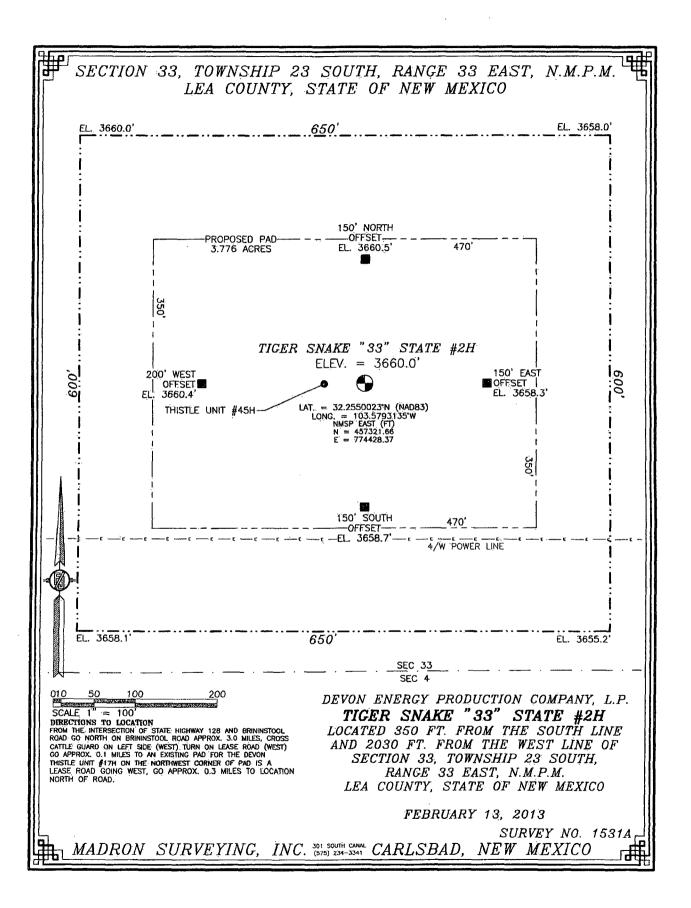
30-025-41027			\exists	5990						
Property Code		³ Property Name							6 Well Number	
39750		TIGER SNAKE "33" STATE							2H	
OGRID No.		* Operntor Name							⁹ Elevation	
6137		DEVON ENERGY PRODUCTION COMPANY, L.P.							3660.0	
					¹⁰ Surface	Location				
UL or lot no.	Section	Township	Range	Lat lân	Feet from the	North/South line	Feet from the	East/West line	County	
N	33	23 S	33 E		350	SOUTH	2030	WEST	LEA	
	· ************************************		" Bo	ttom Ho	le Location I	f Different From	n Surface			
UL or lot no.	Section	Township	Range	Lot Idn	Feet from the	North/South line	Feet from the	East/West line	County	
В	33	23 S	33 E		330	NORTH	1980	EAST	LEA	
Dedicated Acres	Julint of	r Infill 14	Consocidation	Code 15 C	rder No.	<u> </u>				

No allowable will be assigned to this completion until all interests have been consolidated or a non-standard unit has been approved by the

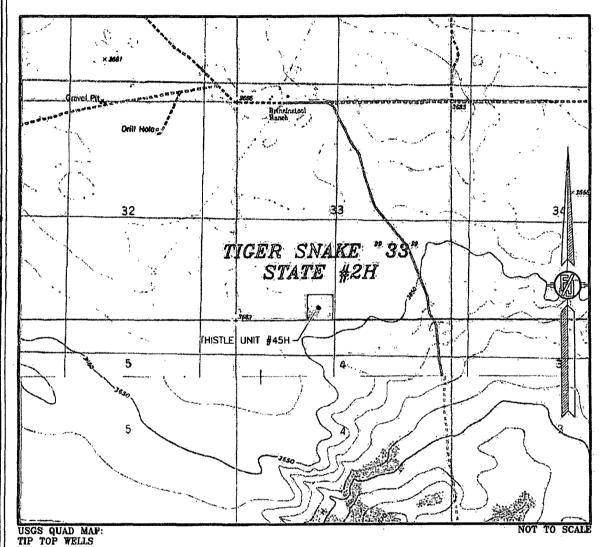


PP: 200 FSL & 1980 FEL; 33-23S-33E

Elg 3-5-2013







DEVON ENERGY PRODUCTION COMPANY, L.P.

TIGER SNAKE "33" STATE #2H

LOCATED 350 FT. FROM THE SOUTH LINE
AND 2030 FT. FROM THE WEST LINE OF

SECTION 33, TOWNSHIP 23 SOUTH,

RANGE 33 EAST, N.M.P.M.

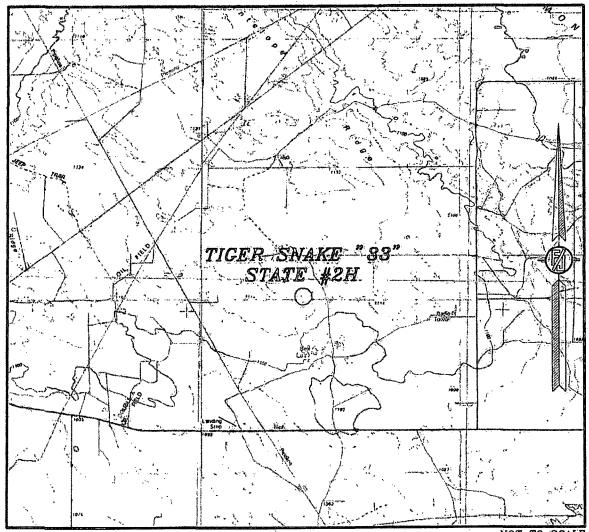
LEA COUNTY, STATE OF NEW MEXICO

FEBRUARY 13, 2013

SURVEY NO. 1531A

MADRON SURVEYING, INC. SOI SOUTH CANAL CARLSBAD, NEW MEXICO

SECTION 33, TOWNSHIP 23 SOUTH, RANGE 33 EAST, N.M.P.M. LEA COUNTY, STATE OF NEW MEXICO VICINITY MAP



NOT TO SCALE

DEVON ENERGY PRODUCTION COMPANY, L.P.

TIGER SNAKE "33" STATE #2H

LOCATED 350 FT. FROM THE SOUTH LINE
AND 2030 FT. FROM THE WEST LINE OF
SECTION 33, TOWNSHIP 23 SOUTH,
RANCE 33 EAST, N.M.P.M.
LEA COUNTY, STATE OF NEW MEXICO

FEBRUARY 13, 2013

SURVEY NO. 1531A

MADRON SURVEYING, INC. 301 SOUTH CARLSBAD, NEW MEXICO

