HOBBS OCD

1

APR 2 6 2013

Surface Use Plan **Triste Draw 30 Federal 3** Cimarex Energy Co. of Colorado Unit O, Section 30 T23S-R33E; Lea County, NM

30-025-41176

RECEIVED

8. Ancillary Facilities:

A. No camps or airstrips to be constructed.

9. Well Site Layout:

- A. Exhibit "D" shows location and rig layout.
- C. Mud pits in the closed circulating system will be steel pits and the cuttings will be stored in steel containment pits.
- D. Cuttings will be stored in steel pits until they are hauled to a state-approved disposal facility.
- E. If the well is a producer, those areas of the location not essential to production facilities will be reclaimed and seeded per BLM requirements.

10. Plans for Restoration of Surface:

Rehabilitation of the location will start in a timely manner after all drilling operations cease. The type of reclamation will depend on whether the well is a producer or a dry hole.

Drainage systems, if any, will be reshaped to the original configuration with provisions made to alleviate erosion. These may need to be modified in certain circumstances to prevent inundation of the location's pad and surface facilities. After the area has been shaped and contoured, topsoil from the spoil pile will be placed over the disturbed area to the extent possible. Revegetation procedures will comply with BLM standards.

If the well is a dry hole, the pad and road area will be recountoured to match the existing terrain. Topsoil will be spread to the extent possible. Revegetation will comply with BLM standards.

Should the well be a producer, those areas of the location not essential toproduction facilities and operations will be reclaimed and seeded per BLM requirements. Please see Production Facilities Layout Diagram, exhibit D-1.

11 Other Information

- A. Topography consists of a sloping plane with loose tan sands. Vegetation is mainly yucca, mesquite and shin oak.
- B. The wellsite is on surface owned by Department of the Interior, Bureau of Land Management. The land is used mainly for farming, cattle ranching, recreational use, and oil and gas production.
- C. In lieu of an archaeological survey report, Cimarex will be submitting an MOA application for this well pad and access road since they are within the MOA boundary.
- D. There are no know dwellings within 1½ miles of this location.

Page 5

Operator Certification Statement **Triste Draw 30 Federal 3** Cimarex Energy Co. of Colorado Unit O, Section 30 T23S-R33E; Lea County, NM

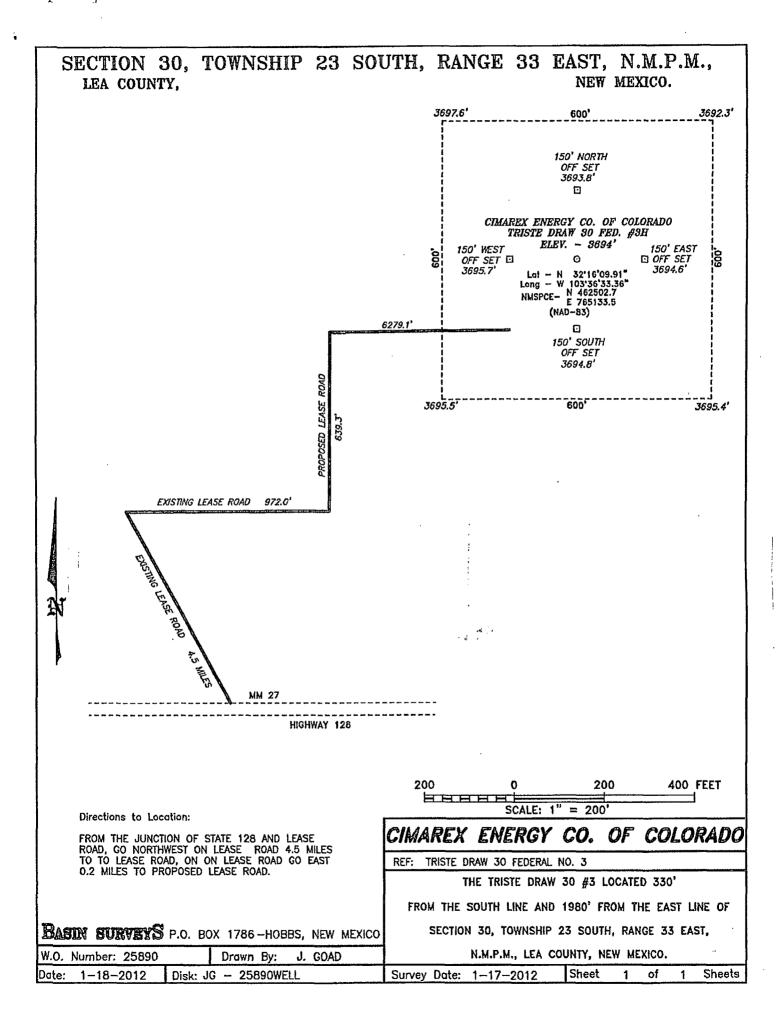
Operator's Representative Cimarex Energy Co. of Colorado 600 N. Marienfeld St., Ste. 600 Midland, TX 79701 Office Phone: (432) 571-7800 Zeno Farris

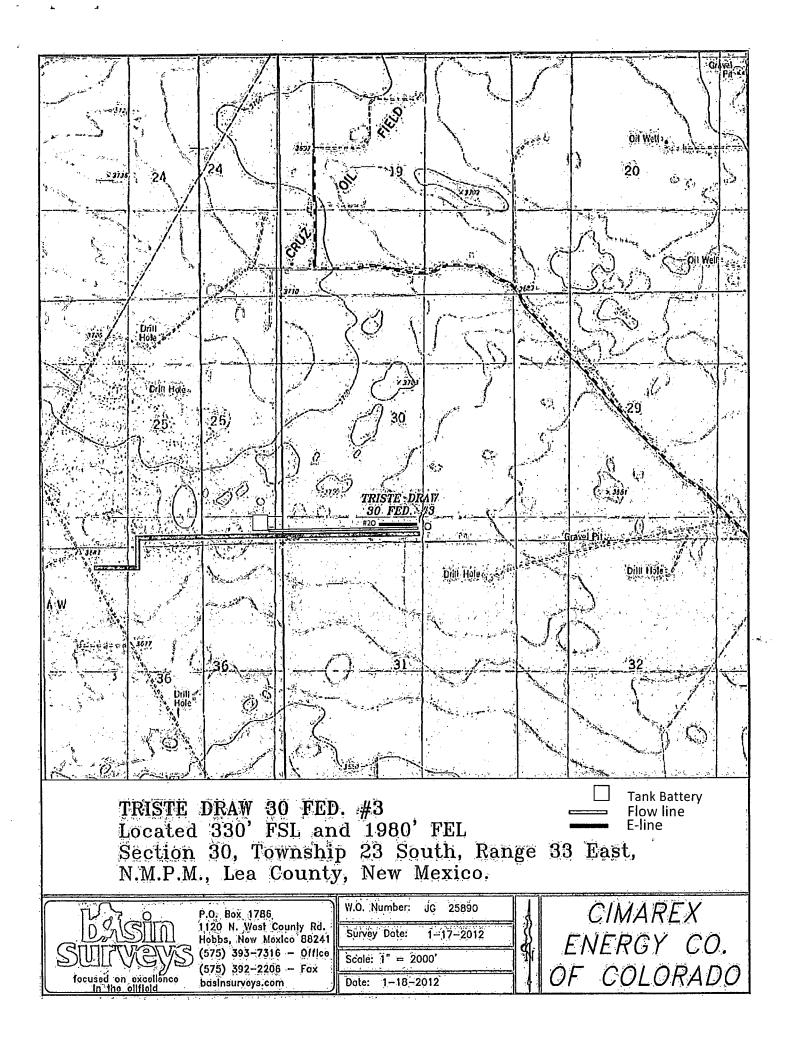
CERTIFICATION: I hereby certify that I, or someone under my direct supervision, have inspected the drill site and access route proposed herein; that I am familiar with the conditions which currently exist; that I have full knowledge of state and Federal laws applicable to this operation; that the statements made in this APD package are, to the best of my knowledge, true and correct; and that the work associated with the operations proposed herein will be performed in conformity with this APD package and the terms and conditions under which it is approved. I also certify that I, or the company I represent, am responsible for the operations conducted under this application. These statements are subject to the provisions of 18 U.S.C. 1001 for the filing of false statements.


i

1

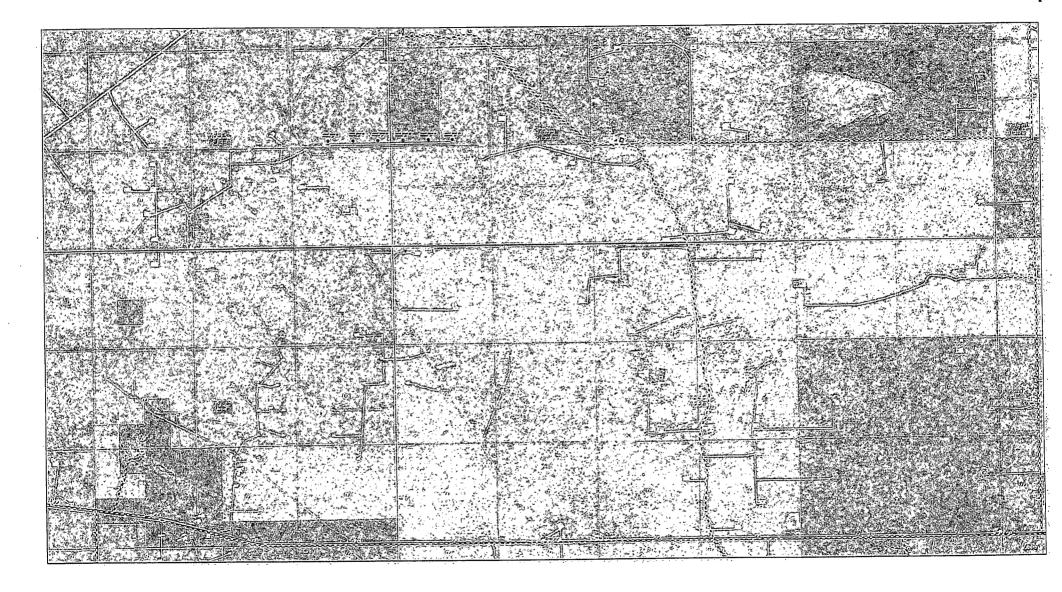
Executed thi	s <u>24</u>	_ day of _	August	_,	2012
TITLE: Sr. Regulatory Analyst					
-	600 N. Mar Midland, T		Ste. 600		
TELEPHONE: (432) 620-1959					
EMAIL: tcherry@cimarex.com					
Field Repres	entative:	Same as a	above		








Triste Draw 25 Fed and 30 Fed General Highway Map





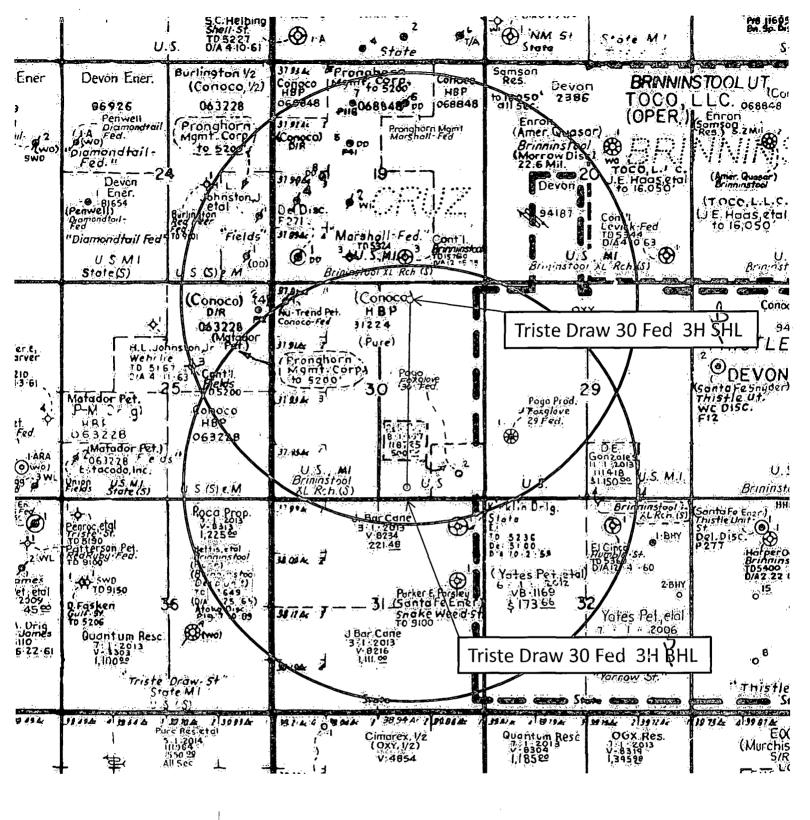


Exhibit A – One-Mile Radius Map **Triste Draw 30 Federal 3H** Cimarex Energy Co. 30-23S-33E SHL 330 FSL & 1980 FEL BHL 330 FNL & 1980 FEL Lea County, NM

