SL: 330' FSL & 2260' FEL Section 20, T23S, R33E

BHL: 330' FNL & 2260' FEL

ULB

Section 20, T23S, R33E Lea County, New Mexico HOBBS OCD

SEP 0 3 2013

RECEIVED

30-025-41371

Surface Use & Operating Plan

Brinninstool Unit #3H

- Surface Owner: Brinninstool XL Ranch, LLC., PO Box 940, Jal, NM 88252.
- New Road: approximately 1548'
- Flow Line: on well pad
- Facilities: will be constructed on well pad see Exhibit 3

Well Site Information

V Door: East

Topsoil: West

Interim Reclamation: South & West

Notes

Onsite: On-site was done by Tanner Nygren (BLM); and Eric Conklin (COG) on May 21, 2013.

SL: 330' FSL & 2260' FEL
Section 20 T23S R33F

UL O

Section 20, T23S, R33E

BHL: 330' FNL & 2260' FEL

UL B

Section 20, T23S, R33E Lea County, New Mexico

SURFACE USE AND OPERATING PLAN

1. Existing & Proposed Access Roads

- A. The well site survey and elevation plat for the proposed well is attached with this application. It was staked by Harcrow Surveying, Artesia, NM.
- B. All roads to the location are shown on the Location Verification Map Exhibit 2. The existing lease roads are illustrated and are adequate for travel during drilling and production operations. Upgrading existing roads prior to drilling the well will be done where necessary. The road route to the well site is depicted in Exhibit #2. The road shown in Exhibit #2 will be used to access the well.
- C. Directions to location: See 600 x 600 plat
- D. Routine grading and maintenance of existing roads will be conducted as necessary to maintain their condition as long as any operations continue on this lease. Roads will be maintained according to specifications in section 2A of this Surface Use and Operating Plan.

2. Proposed Access Road:

The Location Verification Map shows that 1548' of new access road will be required for this location. If any road is required it will be constructed as follows:

The maximum width of the running surface will be 14'. The road will be crowned, ditched and constructed of 6" rolled and compacted caliche. Ditches will be at 3:1 slope and 4 feet wide. Water will be diverted where necessary to avoid ponding, prevent erosion, maintain good drainage, and to be consistent with local drainage patterns.

- A. The average grade will be less than 1%.
- B. No turnouts are planned.
- C. No culverts, cattleguard, gates, low water crossings or fence cuts are necessary.
- D. Surfacing material will consist of native caliche. Caliche will be obtained from the actual well site if available. If not available onsite, caliche will be hauled from the nearest BLM approved caliche pit.

SL: 330' FSL & 2260' FEL

UL O

Section 20, T23S, R33E

BHL: 330' FNL & 2260' FEL

UL B

Section 20, T23S, R33E Lea County, New Mexico

3. Location of Existing Well:

The One-Mile Radius Map shows existing wells within a one-mile radius of surface hole location and the bottom hole location.

4. Location of Existing and/or Proposed Facilities:

- A. COG Operating LLC does not operate an oil production facility on this unit.
- B. If the well is productive, contemplated facilities will be as follows:
 - 1) A tank battery and facilities will be constructed as shown on Exhibit 3.
 - 2) The tank battery and facilities including all flow lines and piping will be installed according to API specifications.
 - 3) Any additional caliche will be obtained from the actual well site. If caliche does not exist or is not plentiful from the well site, the caliche will be hauled from a BLM approved caliche pit. Any additional construction materials will be purchased from contractors.
 - 4) It will be necessary to run electric power if this well is productive. Power will be provided by Xcel Energy and they will submit a separate plan and ROW for service to the well location.
 - 5) If the well is productive, rehabilitation plans will include the following:
 - The original topsoil from the well site will be returned to the location, and the site will be re-contoured as close as possible to the original site.

5. Location and Type of Water Supply:

The well will be drilled with combination brine and fresh water mud system as outlined in the drilling program. The water will be obtained from commercial water stations in the area and hauled to location by transport truck over the existing and proposed access roads shown in Exhibit #2. If a commercial fresh water source is nearby, fast line may be laid along existing road ROW's and fresh water pumped to the well. No water well will be drilled on the location.

SL: 330' FSL & 2260' FEL

UL O

Section 20, T23S, R33E

BHL: 330' FNL & 2260' FEL

UL B

Section 20, T23S, R33E Lea County, New Mexico

6. Source of Construction Materials and Location "Turn-Over" Procedure:

Obtaining caliche: One primary way of obtaining caliche to build locations and roads will be by "turning over" the location. This means, caliche will be obtained from the actual well site. A caliche permit will be obtained from BLM prior to obtaining caliche. 2400 cubic yards is the maximum amount of caliche needed for pad and roads. Amount will vary for each pad. The procedure below has been approved by BLM personnel:

- A. The top 6 inches of topsoil is pushed off and stockpiled along the side of the location.
- B. An approximate 160' X 160' area is used within the proposed well site to remove caliche.
- C. Subsoil is removed and stockpiled within the surveyed well pad.
- D. When caliche is found, material will be stock piled within the pad site to build the location and road.
- E. Then subsoil is pushed back in the hole and caliche is spread accordingly across entire location and road.
- F. Once well is drilled, the stock piled top soil will be used for interim reclamation and spread along areas where caliche is picked up and the location size is reduced.
- G. Neither caliche, nor subsoil will be stock piled outside of the well pad. Topsoil will be stockpiled along the edge of the pad as depicted in the Well Site Layout or survey plat.

In the event that no caliche is found onsite, caliche will be hauled in from a BLM approved caliche pit or other established mineral pit. A BLM mineral material permit will be acquired prior to obtaining any mineral material from BLM pits or land.

7. Methods of Handling Water Disposal:

- A. The well will be drilled utilizing a closed loop mud system. Drill cuttings will be held in roll-off style mud boxes and taken to an NMOCD approved disposal site.
- B. Drilling fluids will be contained in steel mud pits.
- C. Water produced from the well during completion will be held temporarily in steel tanks and then taken to an NMOCD approved commercial disposal facility.

SL: 330' FSL & 2260' FEL UL O Section 20, T23S, R33E

ULB

BHL: 330' FNL & 2260' FEL Section 20, T23S, R33E Lea County, New Mexico

- D. Garbage and trash produced during drilling or completion operations will be collected in a trash bin and hauled to an approved landfill. No toxic waste or hazardous chemicals will be produced by this operation.
- E. Human waste and grey water will need to be properly contained and disposed of. Proper disposal and elimination of waste and grey water may include but are not limited to portable septic systems and/or portable waste gathering systems (i.e. portable toilets).
- F. After the rig is moved out and the well is either completed or abandoned, all waste materials will be cleaned up within 30 days. In the event of a dry hole only a dry hole marker will remain.

8. Ancillary Facilities:

No airstrip, campsite or other facilities will be built as a result of the operation on this well.

9. Well Site Layout:

- A. The drill pad layout, with elevations staked by Harcrow Surveying, is shown in the Elevation Plat. Dimensions of the pad and pits are shown on the Rig Layout. V door direction is East. Topsoil, if available, will be stockpiled per BLM specifications. Because the pad is almost level no major cuts will be required.
- B. The Rig Layout Closed-Loop exhibit shows the proposed orientation of closed loop system and access road. No permanent living facilities are planned, but a temporary foreman/toolpusher's trailer will be on location during the drilling operations.

10. Plans for Restoration of the Surface:

Interim Reclamation will take place after the well has been completed. The pad will be A. downsized by reclaiming the areas not needed for production operations. The portions of the pad that are not needed for production operations will be re-contoured to its original state as much as possible. The caliche that is removed will be reused to either build another pad site or for road repairs within the lease. The stockpiled topsoil will then be spread out reclaimed area and reseeded with a BLM approved seed mixture. In the event that the well must be worked over or maintained, it may be necessary to drive, park, and/or operate machinery on reclaimed land. This area will be repaired or reclaimed after work is complete.

SL: 330' FSL & 2260' FEL

UL O

Section 20, T23S, R33E

BHL: 330' FNL & 2260' FEL

UL B

Section 20, T23S, R33E Lea County, New Mexico

B. Final Reclamation: Upon plugging and abandoning the well all caliche for well pad and lease road will be removed and surface will be recountoured to reflect its surroundings as much as possible. Caliche will be recycled for road repair or reused for another well pad within the lease. If any topsoil remains, it will be spread out and the area will be reseded with a BLM approved mixture and re-vegetated as per BLM orders.

11. Surface Ownership:

- A. The surface is owned by **Brinninstool** XL Ranch, LLC. PO Box 940, Jal, NM 88252. A Surface Use Agreement was made on February 15th 2013 between COG Operating LLC and Christine **Brinninstool**.
- B. COG Operating LLC's representative whose signature appears on the Operator's Certification attached hereby certifies that a copy of this Surface Use Plan has been mailed by certified mail, return receipt requested to the surface owner.
- C. The proposed road routes and surface location will be restored as directed by the BLM

12.Other Information:

- A. The area around the well site is grassland and the topsoil is sandy. The vegetation is moderately sparse with native prairie grasses, some mesquite and shinnery oak. No wildlife was observed but it is likely that mule deer, rabbits, coyotes and rodents traverse the area.
- B. There is no permanent or live water in the immediate area.
- C. There are no dwellings within 2 miles of this location.
- D. If needed, a Cultural Resources Examination is being prepared by Southern New Mexico Archaeological Services, Inc. P.O. Box 1, Bent New Mexico, 88314, phone # 505-671-4797 and the results will be forwarded to your office in the near future. Otherwise, COG will be participating in the Permian Basin MOA Program.

13. Bond Coverage:

Bond Coverage is Statewide Bonds # NMB000215 and NMB000740

Surface Use Plan COG Operating, LLC Brinninstool Unit #3H SL: 330' FSL & 2260' FEL

UL O

Section 20, T23S, R33E

BHL: 330' FNL & 2260' FEL

UL B .

Section 20, T23S, R33E Lea County, New Mexico

14. Lessee's and Operator's Representative:

The COG Operating LLC representative responsible for assuring compliance with the surface use plan is as follows:

Sheryl Baker

Drilling Superintendent

COG Operating LLC

2208 West Main Street

Artesia, NM 88210

Phone (575) 748-6940 (office)

(432) 934-1873 (cell)

Ray Peterson

Drilling Manager

COG Operating LLC

One Concho Center

600 W Illinois Ave

Midland, TX 79701

Phone (432) 685-4304 (office)

(432) 818-2254 (business)

SL: 330' FSL & 2260' FEL

UL O

Section 20, T23S, R33E

BHL: 330' FNL & 2260' FEL

UL B

Section 20, T23S, R33E Lea County, New Mexico

OPERATOR CERTIFICATION

I hereby certify that I, or persons under my direct supervision, have inspected the drill site and access road proposed herein; that I am familiar with the conditions that presently exist; that I have full knowledge of State and Federal laws applicable to this operation; that the statements made in this APD package are, to the best of my knowledge, true and correct; and that the work associated with the operations proposed herein will be performed in conformity with this APD package and the terms and conditions under which it is approved. I also certify that I, or COG Operating, LLC, am responsible for the operations conducted under this application. These statements are subject to the provisions of 18 U.S.C. 1001 for the filing of false statements. Executed this 17th day of July, 2013.

Signed

Printed Name: Melanie J. Parker

Position: Regulatory Coordinator

Address: 2208 W. Main Street, Artesia, NM 88210

Telephone: (575) 748-6940

Field Representative (if not above signatory): Rand French

E-mail: mparker@concho.com

Surface Use Plan

Page 8

SL: 330' FSL & 2260' FEL

UL O

Section 20, T23S, R33E

BHL: 330' FNL & 2260' FEL

UL B

Section 20, T23S, R33E Lea County, New Mexico

STATEMENT ACCEPTING RESPONSIBILITY FOR OPERATIONS

The undersigned accepts all applicable terms, conditions, stipulations, and restrictions concerning operations conducted on the leased land or portion thereof, as described below:

Date:

July 17, 2013

Lease #:

NMNM 002386A

Brinninstool Unit #3H

Legal Description:

Sec. 20 - T23S - R33E

Lea County, New Mexico

Formation(s): Bone Spring

Bond Coverage: Statewide

BLM Bond File #: NMB000740 & NMB000215

COG OPERATING LLC

Mayte Reyes

Regulatory Analyst

SECTION 20, TOWNSHIP 23 SOUTH, RANGE 33 EAST, N.M.P.M., NEW MEXICO LEA COUNTY 600' 170' NORTH NW COR. NE COR. **OFFSET** WELL PAD WELL PAD 3699.0' 3699.9' 3698.6 1548' PROPOSED RD. BRINNINSTOOL UNIT #3H 170' EAST 170' WEST OFFSET OFFSET 0 3697.0' 3694.6' ELEV - 3695.4 $LAT = 32.283749^{\circ} N$ LONG.= 103.592642° W SW COR. SE COR. 170' SOUTH WELL PAD WELL PAD **OFFSET** 3698.4' 3693.9 3695.7' ALL FEATURES ARE EXISTING UNLESS OTHERWISE NOTED 600'

DIRECTIONS TO LOCATION

FROM THE INTERSECTION OF HWY 128 AND BRINNINSTOOL RD. GO NORTH ON BRINNINSTOOL APPROX. 4 MILES; THEN TURN RIGHT (EAST) ONTO XL RD AND GO .5 MILES; THEN TURN LEFT (NORTH) AND GO APPROX. .5 MILES; THEN TURN LEFT (NORTHWEST) AND GO .2 MILES; THEN TURN LEFT (WEST) AND GO .4 MILES; THEN TURN LEFT (SOUTHWEST) AND GO APPROX. .4 MILES; THEN TURN RIGHT (NORTH) AND GO .25 MILES; THEN TURN LEFT (WEST) AND GO .1 MILES AND PROPOSED WELL IS APPROX. 1548 FEET ALONG PROPOSED STAKED ROAD.



HARCROW SURVEYING, LLC

1107 WATSON, ARTESIA, N.M. 88210 PH: (575) 513-2570 FAX: (575) 746-2158 chad_harcrow77@yahoo.com




	, ittor oold	On INLED IN	O/ID.		
100	0	10	00	200	Feet
	THE LOCAL PROPERTY OF THE PARTY				
	Scale	:1"=100'			

COG OPERATING, LLC

BRINNINSTOOL UNIT #3H WELL LOCATED 330 FEET FROM THE SOUTH LINE AND 2260 FEET FROM THE EAST LINE OF SECTION 20, TOWNSHIP 23 SOUTH, RANGE 33 EAST, N.M.P.M., LEA COUNTY, NEW MEXICO

SURVEY DATE:	05/22/2013		PAGE:	1	OF	1
DRAFTING DATE:	05/29/2013					
APPROVED BY: CH	DRAWN BY:	VD	FILE:	13-	-323	

NEW ACCESS ROAD MAP



SEC. 20, TWP. 23 S, RGE. 33 E

SURVEY: N.M.P.M

COUNTY: LEA STATE: NEW MEXICO **DESCRIPTION: BRINNINSTOOL UNIT #3H**

ELEVATION: 3695.4'

OPERATOR: COG OPERATING LLC

LEASE: BRINNINSTOOL UNIT

WELL

1 IN = 500 FT

WELL PAD

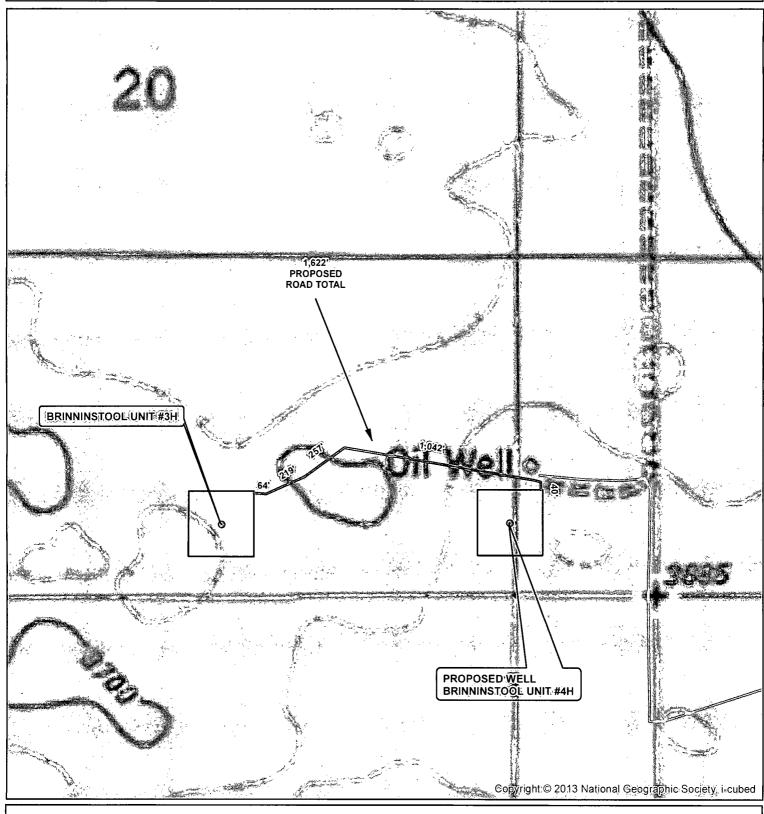
⇒ MAIN ROAD

HARCROW SURVEYING, LLC 1107 WATSON, ARTESIA N.M. 88210 PH: (575) 513-2570 FAX: (575) 746-2158 chad_harcrow77@vahoo.com



W.O. # 13-323

NEW ACCESS ROAD MAP



SEC. 20, TWP. 23 S, RGE. 33 E SURVEY: N.M.P.M COUNTY: LEA STATE: NEW MEXICO DESCRIPTION: BRINNINSTOOL UNIT #3H ELEVATION: 3695.4' OPERATOR: COG OPERATING LLC

LEASE: BRINNINSTOOL UNIT

1 IN = 500 FT

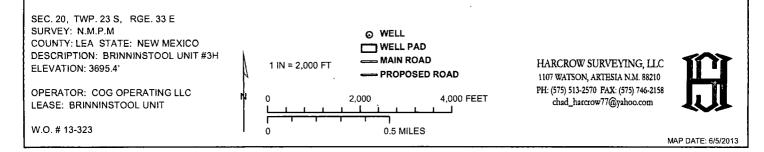
⊙ WELL WELL PAD MAIN ROAD = PROPOSED ROAD

HARCROW SURVEYING, LLC 1107 WATSON, ARTESIA N.M. 88210 PH: (575) 513-2570 FAX: (575) 746-2158 chad_harcrow77@yahoo.com

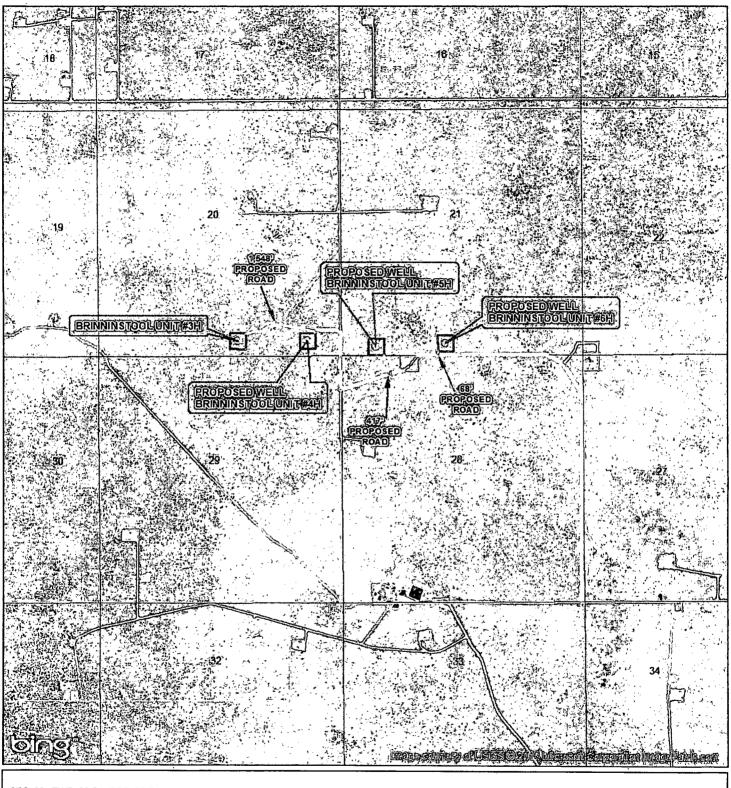


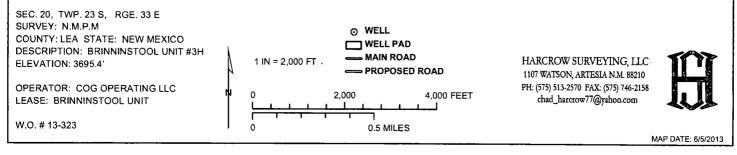
MAP DATE: 6/5/2013

Exhibit **LOCATION VERIFICATION MAP** qOil West 0 . Well 0 Oil Well Oil Welle 22 20 1,548' PROPOSED × 3702 PROPOSED WELL ROAD BRINNINSTOOL UNIT #5H PROPOSED WELL BRINNINSTOOL UNIT #6H BRINNINSTOOL UNIT #3H Ø ************* PROPOSED WELL BRINNINSTOOL UNIT. #4H PROPOSED ROAD 417 PROPOSED ROAD 28 0 0 ravel Pity Orill Hole Drill Holes 34 32 2013 National Geographic Society, i-cubed



LOCATION VERIFICATION MAP





VICINITY MAP

34	³⁵ 22S 3	2E 36	31	32	³³ 22S	33E 34	35	36	31
03	02	01	06	05	04	03	02	01	06
10	11	12	07	Caun ^{ty Road 37}	09	10	11	12	CR-24
15	14	13	18	17	16 23 S 3	15 3E	14	13	18 23 S 34E
22	23	S 32E 24 BRINNIN	19 STOOL UNIT #3F	20	21	. 22	23	24	19
27	26	25	30	29	28	27	26	25	CR-218
34	35	36	31	32	33 e		35	36	31
03	02	01	. 06	05	04	03	02	01	06
10	¹¹ 24S 3	32E 12	07,	08	₀₉ 24 S	33E ₁₀	11	12	67 생
15	14	13	18	17	16 Sources: Es	15	14 TEQ, USGS, Intern	13 map, iPC, NRCAN	18 Esri Japan,
22	23	NM-1282		19.120;.	ME∏, Esri-Ç	hina-(Nong-Kong	Esri-(Thailand),	Tpm-Tom; 2013	19

SEC. 20, TWP. 23 S, RGE. 33 E

SURVEY: N.M.P.M

COUNTY: LEA STATE: NEW MEXICO DESCRIPTION: BRINNINSTOOL UNIT #3H

ELEVATION: 3695.4'

OPERATOR: COG OPERATING LLC LEASE: BRINNINSTOOL UNIT

W.O. # 13-323

1 IN = 6,000 FT

0.5 MILES

⊙ WELL TOWNSHIP

SECTION

HARCROW SURVEYING, LLC 1107 WATSON, ARTESIA N.M. 88210 PH: (575) 513-2570 FAX: (575) 746-2158 chad_harcrow77@yahoo.com



MAP DATE: 6/5/2013

