• •		
District I 1625 N. French Dr., Hobbs, NM 88240 HOBBS OCD District II 811 S. First St., Artesia, NM 88210 District III 1000 Rio Brazos Road, Aztec, NM 87410 District IV 1220 S. St. Francis Dr., Santa Fe, NM 87505 RECEIVED	State of New Mexico gy Minerals and Natural Resources Department Oil Conservation Division 1220 South St. Francis Dr. Santa Fe, NM 87505	Form C-144 CLEZ Revised August 1, 2011 For closed-loop systems that only use above ground steel tanks or haul-off bins and propose to implement waste removal for closure it to the appropriate NMOCD Diet
<u>Closed-Loop Sy</u> (that only use above ground steel tank		to the appropriate NMOCD Discussion Ann ¹ : E 19.15.17; Form C-144clez is no longer Le 19.15.17; Form C-144clez is no longer submitted, but the operator still has to use submitted, but the operator system is being submitted, but the operator System is procedure submitted, but the operator System and haul contents to the OCD that Closed-Loop System and haul contents to the OCD that closed-Loop System and haul contents is statement on all intents. During this procedure use the Closed-Loop System and haul contents use the Closed-Loop System and Form C-144. uired disposal.
Operator: ConocoPhillips Company	CมหเD#:	
Address: P.O. Box 51810 Midland, TX 79710-1810		
Facility or well name: MCA Unit #507		
API Number: 30-025- 41395	OCD Permit Number:	FOR RECORD ONLY
U/L or Qtr/Qtr OSection 22To	ownship <u>17S</u> Range <u>32E</u>	County: Lea
Center of Proposed Design: Latitude 32 48' 57.90"N	Longitude 103 45' 06.58	8"NAD: ⊠1927 🗌 1983
Surface Owner: 🕅 Federal 🛄 State 🛄 Private 🛄 Tribal T	rust or Indian Allotment	
 Operation: X Drilling a new well Vorkover or Drilling Above Ground Steel Tanks or X Haul-off Bins 3. Signs: Subsection C of 19.15.17.11 NMAC 12"x 24", 2" lettering, providing Operator's name, site lo Signed in compliance with 19.15.16.8 NMAC 		
 4. Closed-loop Systems Permit Application Attachment Characteristic Instructions: Each of the following items must be attached attached. X Design Plan - based upon the appropriate requirement Operating and Maintenance Plan - based upon the app Closure Plan (Please complete Box 5) - based upon the Previously Approved Design (attach copy of design) Previously Approved Operating and Maintenance Plan 	I to the application. Please indicate, by a ch s of 19.15.17.11 NMAC propriate requirements of 19.15.17.12 NMAC e appropriate requirements of Subsection C API Number:	neck mark in the box, that the documents are
5. <u>Waste Removal Closure For Closed-loop Systems That U</u> Instructions: Please indentify the facility or facilities for th facilities are required.		
Disposal Facility Name: Controlled Recovery; R360		mit Number: R9166
Disposal Facility Name:		
Will any of the proposed closed-loop system operations and Yes (If yes, please provide the information below) X		will not be used for future service and operations?
Required for impacted areas which will not be used for future Soil Backfill and Cover Design Specifications base Re-vegetation Plan - based upon the appropriate require Site Reclamation Plan - based upon the appropriate reduced Site Reclamation Plan - based upon the appropriate reduced	d upon the appropriate requirements of Substrements of Subsection I of 19.15.17.13 NMA	ъС
 <u>Operator Application Certification</u>: I hereby certify that the information submitted with this appl 	ication is true, accurate and complete to the	hest of my knowledge and helief
Name (Print): Susan B. Maunder	· · · · ·	Regulatory Specialist
		· · · · · · · · · · · · · · · · · · ·
Signature:	Date: <u>5</u>	-16-13
e-mail address: Susan.B.Maunder@conocophillips.com	Telephone: <u>(432</u>	2)688-6913
Form C-144 CLEZ	Oil Conservation Division	SEP 1 20 Page 1 of 2

	A		Approval Date:		
Title:	OCD Permit Number:	FOR	RECORD		
Closure Report (required within 60 days of closure completion): Su Instructions: Operators are required to obtain an approved closure plu The closure report is required to be submitted to the division within 60 section of the form until an approved closure plan has been obtained a	ubsection K of 19.15.17.13 NMAC an prior to implementing any closure days of the completion of the closure	e activities. Pl			
	Closure Completion Date:				
<u>Closure Report Regarding Waste Removal Closure For Closed-loop</u> Instructions: Please indentify the facility or facilities for where the liq two facilities were utilized.	uids, drilling fluids and drill cuttings	were dispose	d. Use attachment	f more that	
	Disposal Facility Permit Number: Disposal Facility Permit Number:				
Disposal Facility Name:	ned on or in areas that will not be used				
Required for impacted areas which will not be used for future service an Site Reclamation (Photo Documentation) Soil Backfilling and Cover Installation Re-vegetation Application Rates and Seeding Technique	d operations:				
a. Dperator Closure Certification: hereby certify that the information and attachments submitted with this belief. I also certify that the closure complies with all applicable closure				ge and	
Name (Print): Susan B. Maunder	Title: Senior Regula	tory Special	ist		

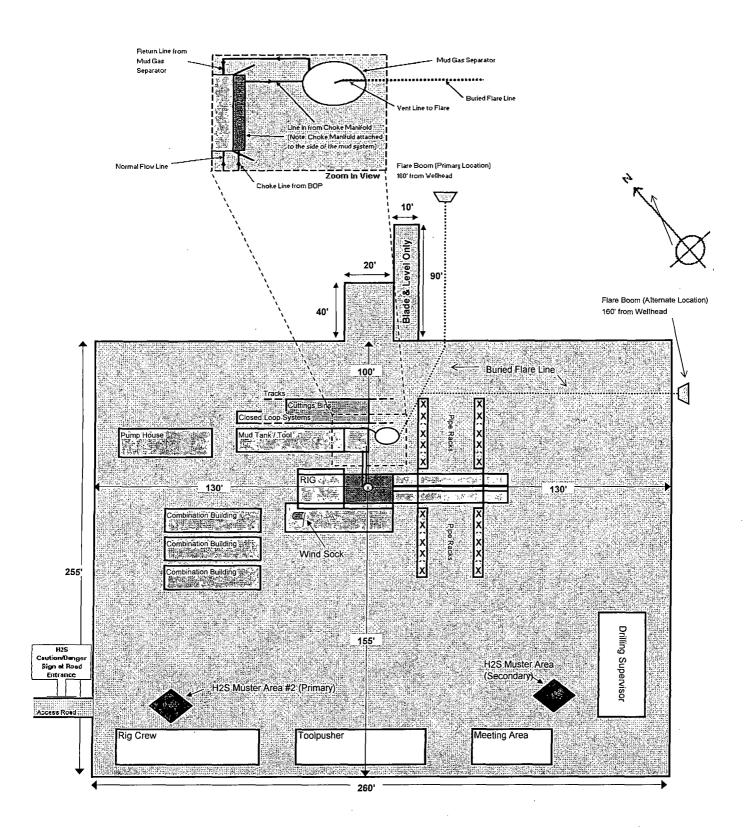
3

ConocoPhillips

Location Schematic and Rig Layout for Closed Loop System Precision #822 (PICTURE NOT TO SCALE)

Drawn by: James Chen Drilling Engineer, ConocoPhillips Company Date: 12-November-2012 (updated March 2013)

NOTE: There are two muster areas (primary & scondary) depending on the prevailing wind direction. The muster area that is furthest upwind/crosswind will be the designated area for briefing and assessing the situation. In the situation that a full evacuation is deemed necessary, all personnel will exit, the location on the main access road. Otherwise, if the main access road is blocked off, they will exit on the secondary road or walk off road in the upwind/crosswind direction.



Closed Loop System Design, Operating and Maintenance, and Closure Plan

ConocoPhillips Company Well: MCA Unit #507 Location: Sec. 22, T17S, R32E Date: 04-19-2013

ConocoPhillips proposes the following plan for design, operating and maintenance, and closure of our proposed closed loop system for the above named well:

 We propose to use a closed loop system with steel pits, haul-off bins, and frac tanks for containing all cuttings, solids, mud, water, brine, and liquids. We will not dig a pit, nor will we use a drying pad, nor will we build an earth pit above ground level, nor will we dispose of or bury any waste on location.

All drilling waste and all drilling fluids (fresh water, brine, mud, cuttings, drill solids, cement returns, and any other liquid or solid that may be involved) will be contained on location in the rig's steel pits or in hauloff bins or in frac tanks as needed. The intent is as follows:

- We propose to use the rigs' steel pits for containing and maintaining the drilling fluids.
- We propose to remove cuttings and drilled solids from the mud by using solids control equipment and to contain such cuttings and drilled solids on location in haul-off bins.
- We propose that any excess water that may need to be stored on location will be stored in tanks.

The closed loop system components will be inspected daily by each tour and any need repairs will be made immediately. Any leak in the system will be repaired immediately, and any spilled liquids and/or solids will be cleaned immediately, and the area where any such spill occurred will be remediated immediately.

2. Cuttings and solids will be removed from location in haul-off bins by an authorized contractor and disposed of at an authorized facility. For this well, we propose the following disposal facility:

R-360 Inc. 4507 West Carlsbad Hwy, Hobbs, NM 88240, P.O. Box 388; Hobbs, New Mexico 88241 Toll Free Phone: 877.505.4274, Local Phone Number: 432.638.4076

The physical address for the plant where the disposal facility is located is Highway 62/180 at mile marker 66 (33 miles East of Hobbs, NM and 32 miles West of Carlsbad, NM).

The Permit Number for R-360 is NM-01-0006.

A photograph showing the type of haul-off bins that will be used is attached.

- 3. Mud will be transported by vacuum truck and disposed of at R-360 Inc. at the facility described above.
- 4. Fresh Water and Brine will be hauled off by vacuum truck and disposed of at an authorized salt water disposal well. We propose the following for disposal of fresh water and brine as needed:
 - Nabors Well Services Company, 3221 NW County Rd; Hobbs, NM 88240, PO 5208 Hobbs, NM, 88241, Permit SWD 092. (Well Location: Section 3, T19S R37E)
 - Basic Energy Services, P.O. Box 1869; Eunice, NM 88231 Phone Number: 575.394.2545, Facility located at Hwy 18, Mile Marker 19; Eunice, NM.

James Chen Drilling Engineer Office: 832.486.2184 Cell: 832.678.1647

SPECIFICATIONS

FLOOR - 3/16" PL one piece CROSS MEMBER: 3 x 4 1 channel 16" on center

center WALLS: 3/16" PL:solid welded with tubing top, thsi de liner hooks DOOR: 3/16" PL with tubing trame FRONT: 3/16" PL slant formed PICK UP: Standard cable with 2" ×6" × 1/4" rails, guisset at each crossmember WHEELS: 10 DIA x 910ng with rease fittings


DOOR LATCH 3 Independent ratchet binders with chains vertical second latch GASKETIS: Extruded rubber seal with metal. ndelhers

WELDS: All welds continuous except sub-sincture crossmembers FINISH: Coated Inside and out with direction metal, rust inhibiting activite enameticolor coat HMDRO11ESTING: Full capacity static test bimensions: 22 still long (2:148 inside), 99 wide (88 inside); see drawing for heldin OPTIONS: Steel gritblast and special paint. Amplificati, Hell and Dino pickup ROOF:: 3/16 FL roomanels with tubing and channel support frame:

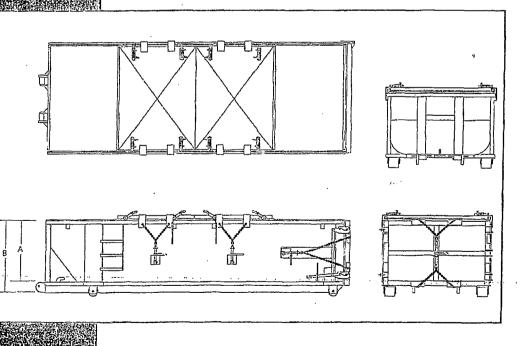
channel support frame LIDS: (2).68 × 90' metal folling itds spring loaded, self raising ROLLERS: 4' V-groove rollers with delfin, bearings and grease fittings OPENING: (2).60' x:82' openings with 8F divider centered ion

container LATICH: (2) independent ratcher binders with chains er lid GASKETS Extruded rubber seal with metal retainers:

Heavy Duty Split Metal Rolling Lid



CONT.	A	<u> </u>
20 YD	41	53
25 YD	53	65
30 YD	65	77



31