

DEPARTMENT OF THE INTERIOR
BUREAU OF LAND MANAGEMENT

UNITED STATES 1625 M. Prosed Drive BARD NW 1250

FORM APPROVED OMB NO. 1004-0135 Expires: July 31, 2010

SUNDRY Do not use thi abandoned we	5. Lease Serial No. NMLC060850 6. If Indian, Allottee	or Tribe Name	_			
SUBMIT IN TRI	PLICATE - Other instru		PR OCD	7. If Unit or CA/Agr	reement, Name and/or No.	_
Type of Well		APR 1 6 2014		8. Well Name and No. SAN JACINTO 4 FEDERAL COM 4		
2. Name of Operator CIMAREX ENERGY CO OF	Contact: COLORAÐ Mail: dfavela@d	DEYSI FAVELA cimarex.com RECE	IVED.	9. API Well No. 30-005 -29070-	-00-S1 29 209	7
3a. Address 600 N MARIENFELD ST SUIT MIDLAND, TX 79701	3b. Phone No. (include area Ph: 432-620-1964		10. Field and Pool, or Exploratory WILDCAT-ABO		•	
4. Location of Well (Footage, Sec., T	., R., M., or Survey Description	n)		11. County or Parish	, and State	
Sec 4 T15S R31E SWSW 330		CHAVES COU	JNTY, NM			
	<u> </u>		<u> </u>	<u> </u>	<u> </u>	_
12. CHECK APPI	ROPRIATE BOX(ES) TO	O INDICATE NATURE	OF NOTICE, R	EPORT, OR OTHE	ER DAȚA	
TYPE OF SUBMISSION		TYF	E OF ACTION	·. ·		
Notice of Intent	☐ Acidize	□ Deepen	□ Product	tion (Start/Resume)	■ Water Shut-Off	
	☐ Alter Casing	☐ Fracture Treat ☐ Recl		nation		
☐ Subsequent Report	□ Casing Repair	■ New Construction	n 🗖 Recomp	olete	⊠ Other	
☐ Final Abandonment Notice	☐ Change Plans	□ Plug and Abando	n 🗖 Tempor	☐ Temporarily Abandon Change to Origin		
	☐ Convert to Injection	☐ Plug Back	■ Water I	Disposal		
13. Describe Proposed or Completed Op- If the proposal is to deepen directions Attach the Bond under which the wor following completion of the involved testing has been completed. Final Ab- determined that the site is ready for fi	ally or recomplete horizontally, k will be performed or provide operations. If the operation re andonment Notices shall be fil	, give subsurface locations and r e the Bond No. on file with BLN esults in a multiple completion o	neasured and true ve M/BIA. Required sul or recompletion in a r	ertical depths of all perti bsequent reports shall be new interval, a Form 31	inent markers and zones. e filed within 30 days 60-4 shall be filed once	_
Cimarex Energy Respectfully	requests changes to the	APD:				
To change the rig layout as sh	own on the attachment.		·			
•						
	•					

14. I hereby certify that the	he foregoing is true and correct. Electronic Submission #241703 verifie For CIMAREX ENERGY CO OF Committed to AFMSS for processing by BEVERL	OLORA	ADO, sent to the Roswell				
Name (Printed/Typed)	DEYSI FAVELA	Title	DRILLING TECH				
Signature	(Electronic Submission)	Date	04/09/2014				
THIS SPACE FOR FEDERAL OR STATE OFFICE USE							
Approved By	S/Angel Mayes	Title	Assistant Field Manager, Date 4-1-14				
Conditions of approval, if any, are attached. Approval of this notice does not warrant or certify that the applicant holds legal or equitable title to those rights in the subject lease which would entitle the applicant to conduct operations thereon.		Office	MENUL REPORTS.				

Title 18 U.S.C. Section 1001 and Title 43 U.S.C. Section 1212, make it a crime for any person knowingly and willfully to make to any department or agency of the United States any false, fictitious or fraudulent statements or representations as to any matter within its jurisdiction.

** BLM REVISED ** BLM REVISED ** BLM REVISED **

APR 16 2014

Revisions to Operator-Submitted EC Data for Sundry Notice #241703

Operator Submitted

Sundry Type:

APDCH

NOI

Lease:

NMLC060850

BLM Revised (AFMSS)

APDCH NOI

NMLC060850

Agreement:

Operator:

CIMAREX ENERGY CO. 600 N. MARIENFELD MIDLAND, TX 79701 Ph: 432-571-7800

Admin Contact:

DEYSI FAVELA DRILLING TECH E-Mail: dfavela@cimarex.com

Ph: 432-620-1964

Tech Contact:

DEYSI FAVELA DRILLING TECH E-Mail: dfavela@cimarex.com

Ph: 432-620-1964

Location:

State: County: NM CHAVEZ

Field/Pool:

WILDCAT

Well/Facility:

SAN JACINTO 4 FEDERAL 4H Sec 4 T15S R31E SWSW 330FSL 330FEL

CIMAREX ENERGY CO OF COLORADO 600 N MARIENFELD ST SUITE 600 MIDLAND, TX 79701 Ph: 432-620-1938

DEYSI FAVELA DRILLING TECH

E-Mail: dfavela@cimarex.com

Ph: 432-620-1964

DEYSLFAVELA DRILLING TECH

E-Mail: dfavela@cimarex.com

Ph: 432-620-1964

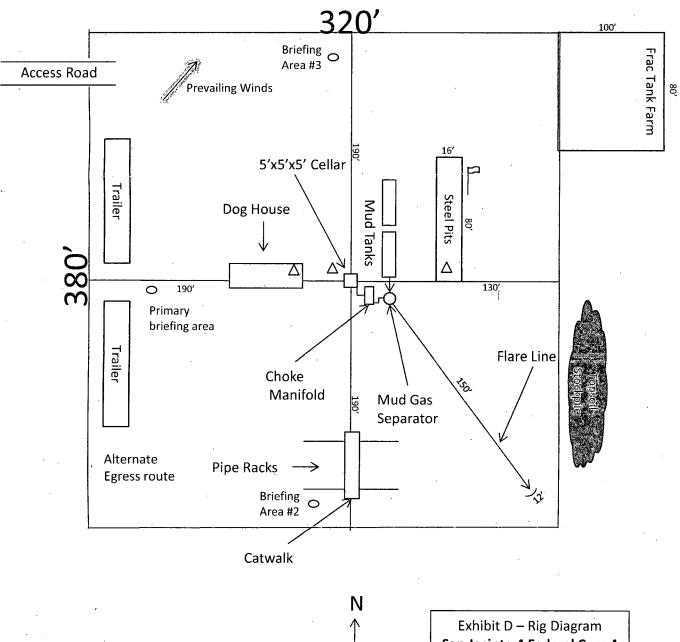
MM

CHAVES

WILDCAT-ABO

SAN JACINTO 4 FEDERAL COM 4

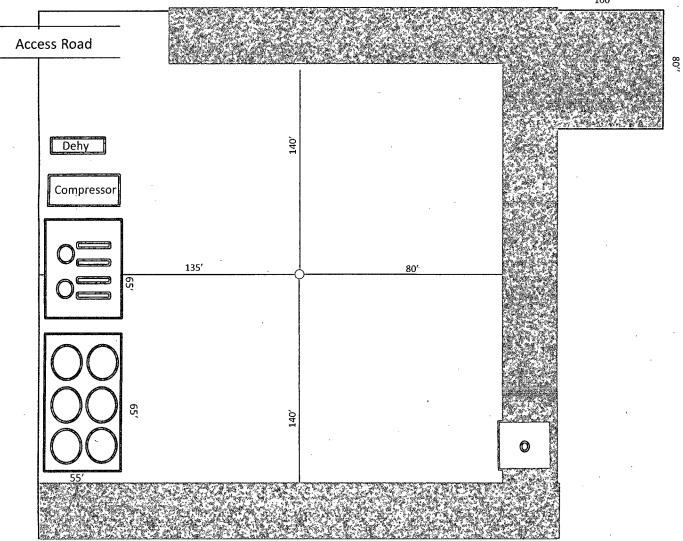
Sec 4 T15S R31E SWSW 330FSL 330FWL

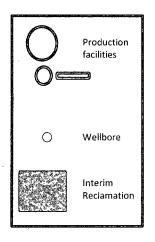


Wind Direction Indicators (wind sock or streamers)
 H2S Monitors
 ∆ (alarms at bell nipple and shale shaker)

O Briefing Areas

San Jacinto 4 Federal Com 4
Cimarex Energy Co.
4-15S-31E
SHL 330 FSL & 330 FWL
BHL 330 FSL & 375 FEL
Chaves County, NM





Ν

Exhibit D-1 Production Facilities Layout Diagram San Jacinto 4 Federal Com 4 Cimarex Energy Co. 4-15S-31E SHL 330 FSL & 330 FWL BHL 330 FSL & 375 FEL Chaves County, NM