Form 3160-5 (August 2007)

## **UNITED STATES** DEPARTMENT OF THE INTERIOR

**Sansbad Field Office** OCD Hobbs

FORM APPROVED OMB NO. 1004-0135 Expires: July 31, 2010

D	UKEAU OF LAND MANA	AGEMENT			5 T C 1 N-			
SUNDRY Do not use thi abandoned we			5. Lease Serial No. NMNM27508 6. If Indian, Allottee	or Tribe Name				
				Man.				
	PLICATE - Other instru	ctions on reve				eement, Name and/or No.		
Type of Well	:A	PR 16 2014	8. Well Name and No					
Oil Well 🔲 Gas Well 📋 Oth	/	- 0 2014	WILDER FEDEF	RALAB 29 2H				
Name of Operator     CONOCOPHILLIPS COMPAN	RECEIVED 9. API Well No. 30-025-41511-00-X1							
			(include area co 5.5282	de)	10. Field and Pool, o JENNINGS	r Exploratory		
4. Location of Well (Footage, Sec., 7	R M or Survey Description	<u> </u>			11. County or Parish	and State		
Sec 29 T26S R32E NWNE 33 32.011179 N Lat, 103.414356	0FNL 2116FEL				LEA COUNTY,			
12. CHECK APPI	ROPRIATE BOX(ES) T	O INDICATE	NATURE OF	NOTICE, RI	EPORT, OR OTHE	ER DATA		
TYPE OF SUBMISSION	TYPE OF ACTION							
Notice of Intent	□ Acidize	Deep Deep	en	□ Product	ion (Start/Resume)	□ Water Shut-Off		
. Notice of Intent	Alter Casing	Fract	ure Treat	Reclama	ation	Well Integrity		
☐ Subsequent Report	Casing Repair	□ New	Construction	Recomp		Other		
Final Abandonment Notice	Change Plans			_	Temporarily Abandon			
Tima Atomiconnent Notice			-					
	☐ Convert to Injection	_		□ Water D				
13. Describe Proposed or Completed Operation (clearly state all pertinent details, including estimated starting date of any proposed work and approximate duration thereof. If the proposal is to deepen directionally or recomplete horizontally, give subsurface locations and measured and true vertical depths of all pertinent markers and zones. Attach the Bond under which the work will be performed or provide the Bond No. on file with BLM/BIA. Required subsequent reports shall be filed within 30 days following completion of the involved operations. If the operation results in a multiple completion or recompletion in a new interval, a Form 3160-4 shall be filed once testing has been completed. Final Abandonment Notices shall be filed only after all requirements, including reclamation, have been completed, and the operator has determined that the site is ready for final inspection.)  Per conversation with Cody Layton on 01/30/2014, ConocoPhillips is submitting a Sundry Notice to inform the BLM for their records that we may truck water from any of the following locations (sources) to frac tanks on site of completion jobs for water re-use. There will be no new surface disturbance.  From:  Buck CTB Sec 17-T26S-R32E, Unit Letter P  To:  1. Buck Federal 17 SWD 1 API# 30-025-40482  2. Wilder Federal SWD 29 1 API# 30-025-40500								
14. Thereby certify that the foregoing is	true and correct.	T			<del> </del>			
Commit Name(Printed/Typed) KRISTINA	ted to AFMSS for process	OPHILLIPS COM Sing by CHRISTO	PÁNY, sent te	o the Hobbs	•			
Signature (Electronic S	Submission)		Date 02/10	/2014				
	THIS SPACE F	OR FEDERAL	OR STATI	E OFFICE US	SE			
THIS SPACE FOR FEDERAL OR STATE OFFICE USE								

Approved By Conditions of approval, it any, are attached. Approval of this notice does not warrant or certify that the applicant holds legal or equitable title to those rights in the subject lease which would entitle the applicant to conduct operations thereon.

Title

Date

Office

Title 18 U.S.C. Section 1001 and Title 43 U.S.C. Section 1212, make it a crime for any person knowingly and willfully to make to any department or agency of the United States any false, fictitious or fraudulent statements or representations as to any matter within its jurisdiction.

## Revisions to Operator-Submitted EC Data for Sundry Notice #235104

**Operator Submitted** 

**BLM Revised (AFMSS)** 

Sundry Type:

OTHER

NOI

OTHER NOI

Lease:

NMNM27508

NMNM27508

Agreement:

Operator:

CONOCOPHILLIPS

600 N DAIRY ASHFORD P-10-4056 HOUSTON, TX 77079 Ph: 281-206-5282

CONOCOPHILLIPS COMPANY

3300 N "A" ST BLDG 6 MIDLAND, TX 79705 Ph: 432.688.6913

Admin Contact:

KRISTINA MICKENS AUTHORIZED REPRESENTATIVE E-Mail: kristina.mickens@conocophillips.com

Ph: 281-206-5282

KRISTINA MICKENS

Ph: 281.206.5282

Tech Contact:

KRISTINA MICKENS AUTHORIZED REPRESENTATIVE

E-Mail: kristina.mickens@conocophillips.com

Ph: 281-206-5282

KRISTINA MICKENS

Ph: 281.206.5282

Location: State: County:

NM

LEA

NM LEA

Field/Pool:

JENNING; BS UPPER SHALE


**JENNINGS** 


Well/Facility:


WILDER FEDERAL AC 29 2H

Sec 29 T26S R32E 330FNL 2116FEL

WILDER FEDERAL AC 29 2H Sec 29 T26S R32E NWNE 330FNL 2116FEL 32.011179 N Lat, 103.414356 W Lon







REDINITES WEST CONTAINED AND REPORT AND REPO				
	REDIAILUS WESTATS STATE SHAT	TEMIN RED HILLS WEST 18 STV.  RED HILLS	MEGII SWIBSTNOSTATE 2H	
上,一个大大大大大大大大大大大大大大大大大大大大大大大大大大大大大大大大大大大大				

~;