District I 1625 N. French Dr., Hobbs, NM 88240 Phone: (575) 393-6161 Fax: (575) 393-0720 District II 811 S. First St., Artesia, NM 88210

Phone: (575) 748-1283 Fax: (575) 748-9720 <u>District III</u> 1000 Rio Brazos Road, Aztec, NM 87410 Phone: (505) 334-6178 Fax: (505) 334-6170

1220 S. St. Francis Dr., Santa Fe, NM 87505 Phone: (505) 476-3460 Fax: (505) 476-3462

API Number

10

12 Dedicated Acres

160

23 S

13 Joint or Infill

32 E

14 Consolidation Code

State of New Mexico Energy, Minerals & Natural Resources Department OIL CONSERVATION DIVISION 1220 South St. Francis Dr. Santa Fe, NM 87505

Form C-102 Revised August 1, 2011 Submit one copy to appropriate District Office

AMENDED REPORT

LEA

WELL LOCATION AND ACREAGE DEDICATION PLAT

Property C	192				5 Property N COLIBRI FE	**			• Well Number #25H
⁷ ogrid 1 21509					⁸ Operator N CIMAREX EN				⁹ Elevation .3712'
					[™] Surface	Location			
UL or lot no. C	Section 10	Township 23 S	Range 32 E	Lot Idn	Feet from the	North/South line NORTH	Feet from the 1779	East/West line WEST	County LEA
			11	Bottom H	lole Location I	f Different From	Surface		
UL or lot no.	Section	Township	Range	Lot Idn	Feet from the	North/South line	Feet from the	East/West line	County

NSL Pending

SOUTH

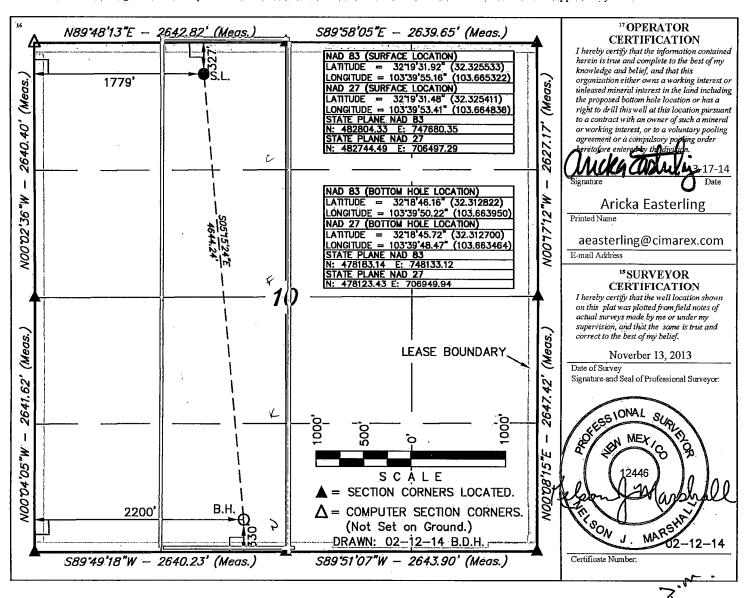
2200

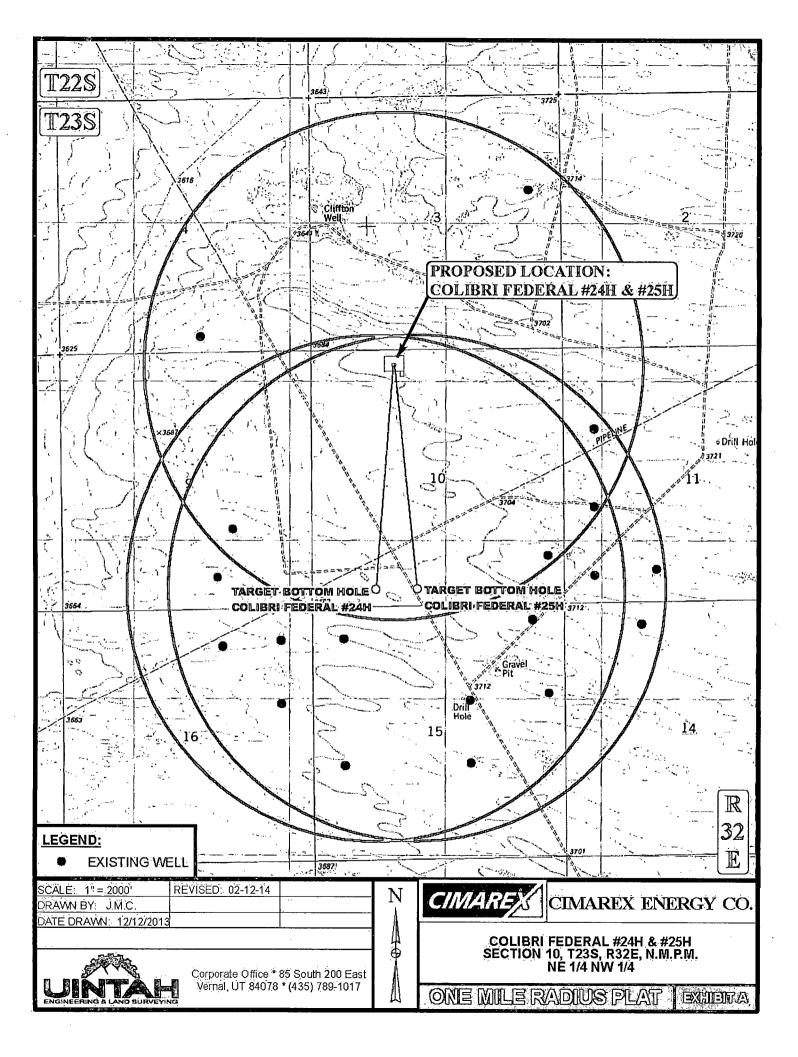
WEST

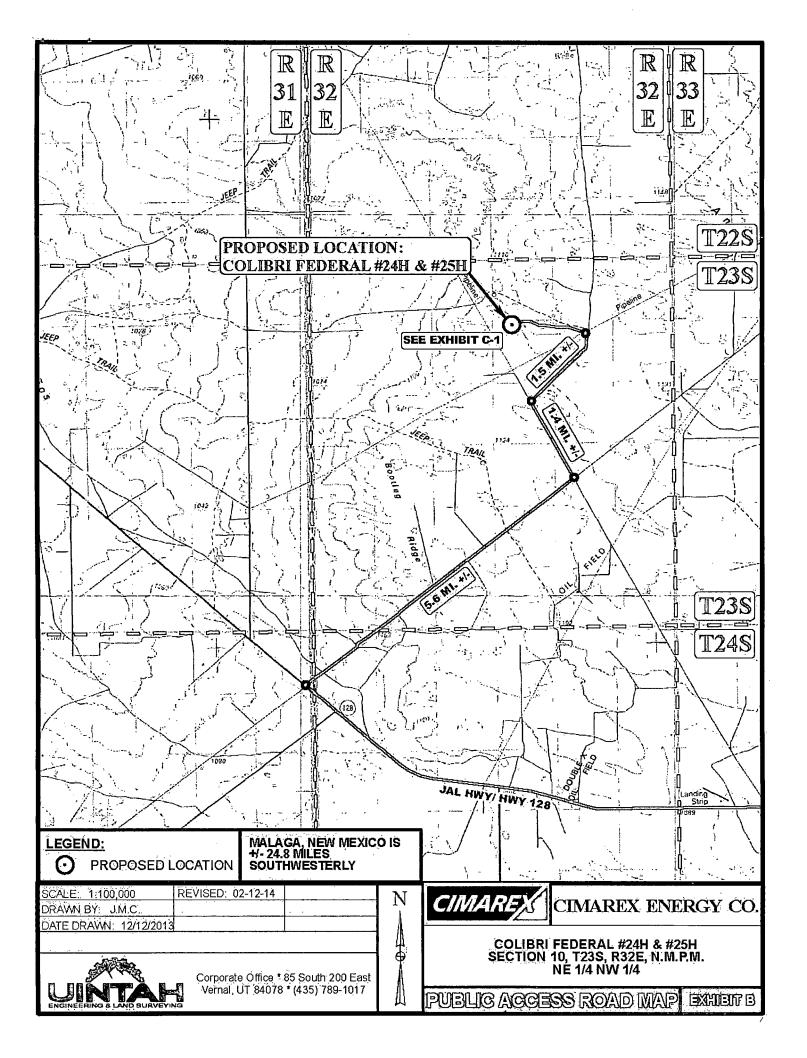
No allowable will be assigned to this completion until all interests have been consolidated or a non-standard unit has been approved by the division.

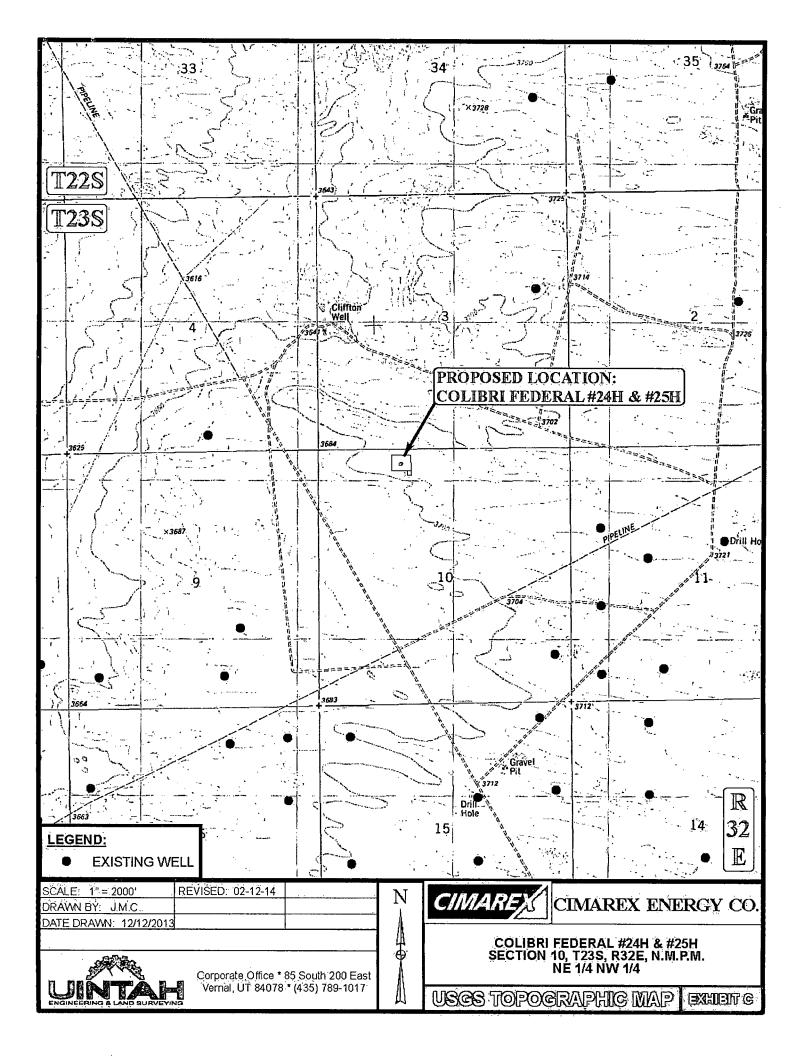
330

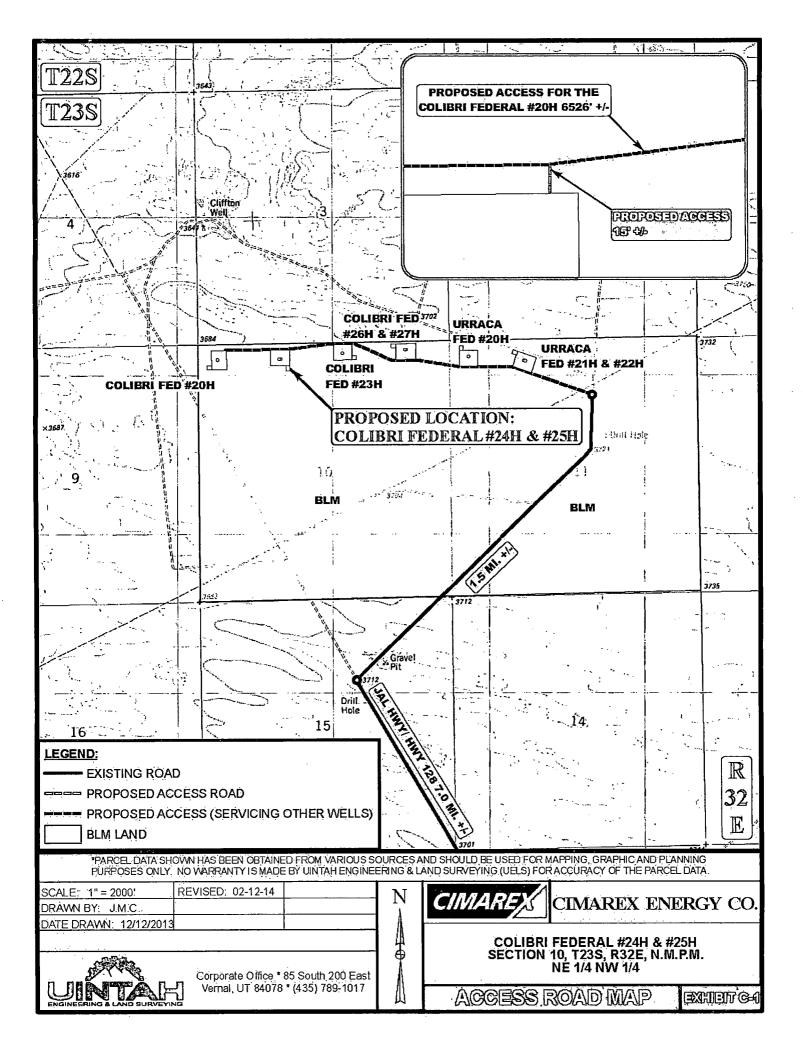
15 Order No

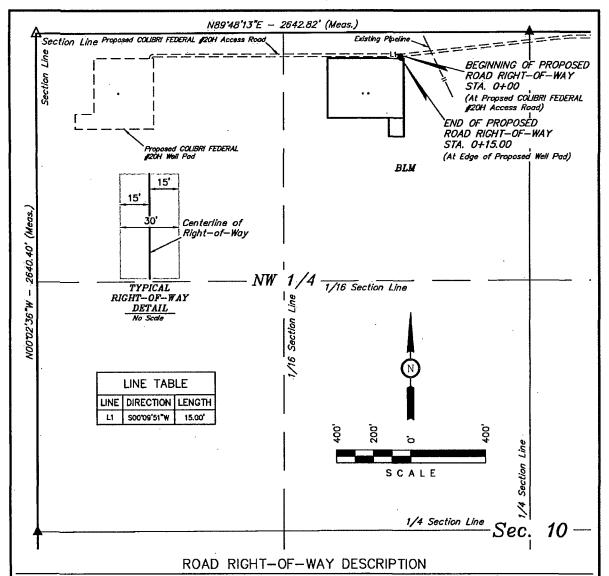












A 30' WIDE RIGHT-OF-WAY 15' ON EACH SIDE OF THE FOLLOWING DESCRIBED CENTERLINE.

BEGINNING AT A POINT IN THE NE 1/4 NW 1/4 OF SECTION 10, T23S, R32E, N.M.P.M., WHICH BEARS S79'43'55"W 699.56' FROM THE NORTH 1/4 CORNER OF SAID SECTION 10, THENCE SOO'09'51"W 15.00' TO A POINT IN THE NE 1/4 NW 1/4 OF SAID SECTION 10, WHICH BEARS S78'31'42"W 702.43' FROM THE NORTH 1/4 CORNER OF SAID SECTION 10. THE SIDE LINES OF SAID DESCRIBED RIGHT-OF-WAY BEING SHORTENED OR ELONGATED TO MEET THE GRANTOR'S PROPERTY LINES. BASIS OF BEARINGS IS A G.P.S. OBSERVATION. CONTAINS 0.010 ACRES MORE OR LESS.

BEGINNING OF ROAD STA. 0+00 BEARS S79'43'55"W 699.56' FROM THE NORTH 1/4 CORNER OF SECTION 10, T23S, R32E, N.M.P.M.

END OF ROAD STA. 0+15.00 BEARS S78'31'42"W 702.43' FROM THE NORTH 1/4 CORNER OF SECTION 10, T23S, R32E, N.M.P.M.

RIGHT-OF-WAY LENGTHS					
DESCRIPTION	FEET	ACRES	RODS		
BLM	15.00	0.010	0.91		

▲ = SECTION CORNERS LOCATED.

 Δ = SECTION CORNERS RE-ESTABLISHED. (Not Set on Ground.)

THIS IS TO CERTIFY THAT THE ABOVERFULLY WAS PREPARED FROM FIELD NOTES OF ACTUAL SURVEYS WADE BY HE OR CHOER WAS SUPERVISION AND THAT THE SAME ARE TRUE AND CORRECT TO THE BEST OF MY KNOWLEDGE AND BELIEF 12446

REGISTERED AND SURVEYOR REGISTRATED AND SURVEYOR STATE OF THE MEXICOLOGY.

NOTES:

The maximum grade of existing ground for the proposed access road is ±13%.

CIMAREX

CIMAREX ENERGY CO.

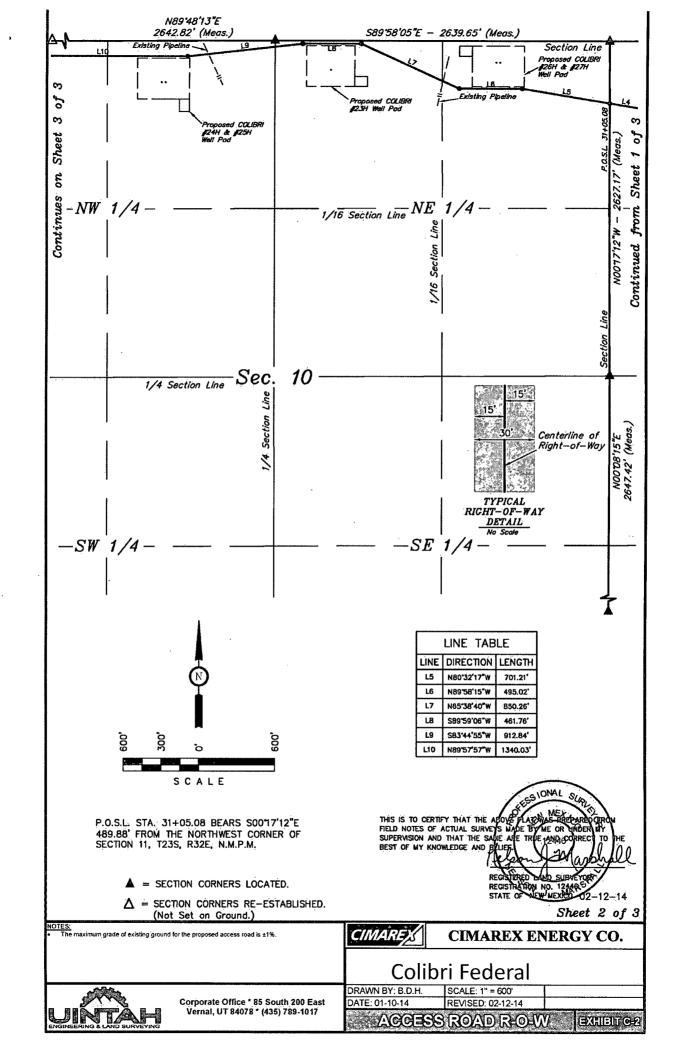
COLIBRI FEDERAL #24H & #25H SECTION 10, T23S, R32E, N.M.P.M. NE 1/4 NW 1/4

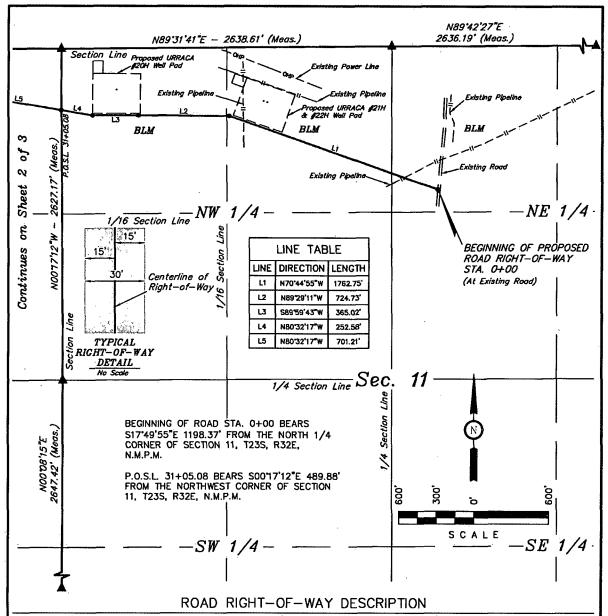


Corporate Office * 85 South 200 East Vernal, UT 84078 * (435) 789-1017 DRAWN BY: B.D.H. SCALE: 1" = 400'
DATE: 01-13-14 REVISED: 02-12-14

ACCESS ROAD REOW

EXCHEIT G-2






A 30' WIDE RIGHT-OF-WAY 15' ON EACH SIDE OF THE FOLLOWING DESCRIBED CENTERLINE.

BEGINNING AT A POINT IN THE NW 1/4 NE 1/4 OF SECTION 11, T23S, R32E, N.M.P.M., WHICH BEARS \$17'49'55"E 1198.37' FROM THE NORTH 1/4 CORNER OF SAID SECTION 11, THENCE N70'44'55"W 1762.75'; THENCE N89'29'11"W 724.73'; THENCE \$89'59'43"W 365.02'; THENCE N80'32'17"W 252.58' TO A POINT ON THE WEST LINE OF THE NW 1/4 NW 1/4 OF SAID SECTION 11, WHICH BEARS \$00'17'12"E 489.88' FROM THE NORTHWEST CORNER OF SAID SECTION 11, THENCE N80'32'17"W 701.21'; THENCE N89'58'15"W 495.02'; THENCE N65'38'40"W 850.26'; THENCE \$89'59'06"W 461.76'; THENCE \$83'44'55"W 912.84'; THENCE N89'57'57"W 1340.03'; THENCE \$00'13'19"W 14.82'; TO A POINT IN THE NW 1/4 NW 1/4 OF SECTION 10, T23S, R32E, N.M.P.M., WHICH BEARS \$86'05'16"W 2033.18' FROM THE NORTH 1/4 CORNER OF SAID SECTION 10. THE SIDE LINES OF SAID DESCRIBED RIGHT—OF—WAY BEING SHORTENED OR ELONGATED TO MEET THE GRANTOR'S PROPERTY LINES. BASIS OF BEARINGS IS A G.P.S. OBSERVATION. CONTAINS 5.427 ACRES MORE OR LESS.

RIGHT-OF-WAY LENGTHS					
DESCRIPTION FEET ACRES RODS					
SEC. 11, NE 1/4	387.73	0.267	23.50		
SEC. 11, NW 1/4	2717.35	1.871	164.69		
SEC. 10, NE 1/4	2728.59	1.879	165.37		
SEC. 10, NW 1/4	2047.35	1.410	124.08		
. TOTAL	7881.02	5.428	477.64		

▲ = SECTION CORNERS LOCATED.

Δ = SECTION CORNERS RE-ESTABLISHED.
(Not Set on Ground.)



Sheet 1 of 3

NOTES:

The maximum grade of existing ground for the proposed access road is ±1%

CIMAREX

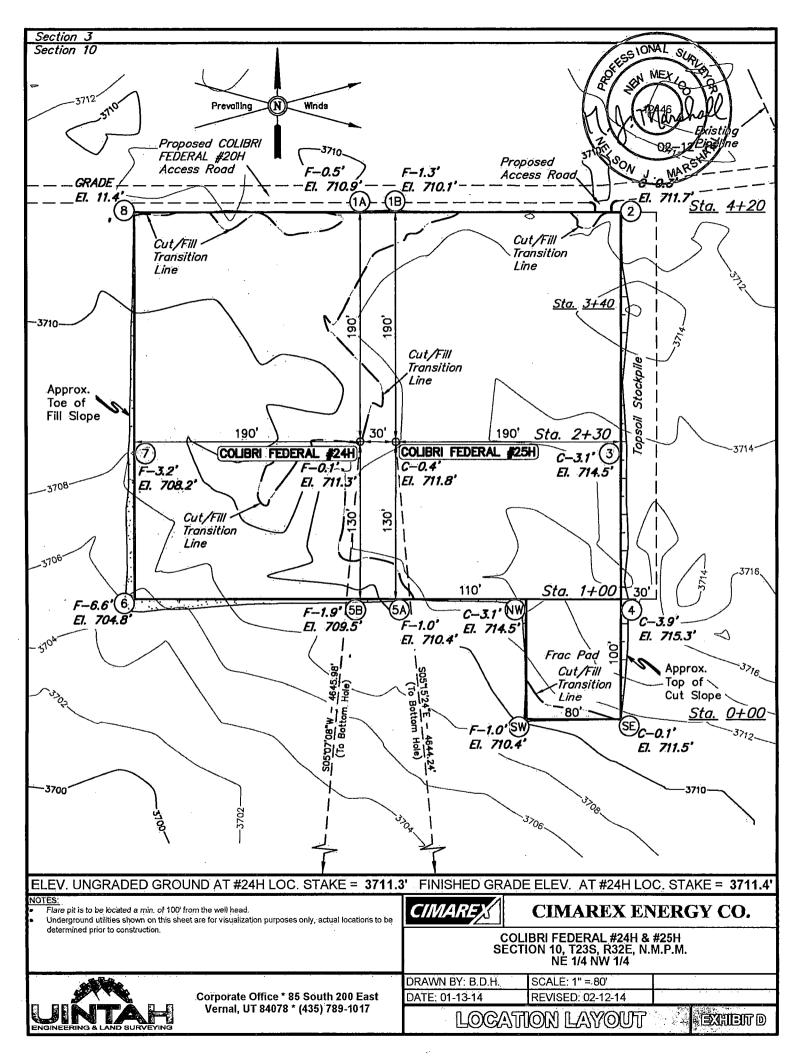
CIMAREX ENERGY CO.

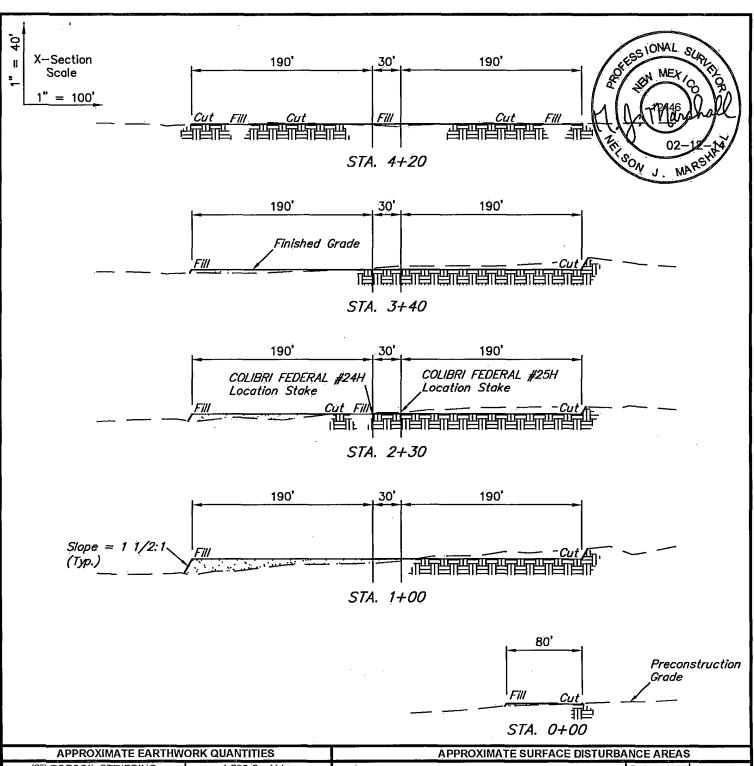
Colibri Federal

UINTAH

Corporate Office * 85 South 200 East Vernal, UT 84078 * (435) 789-1017

EXHIBIT C-2





APPROXIMATE EARTHW	ORK QUANTITIES	APPROXIMATE SURFACE DISTURBANCE AREAS			
(3") TOPSOIL STRIPPING	1,330 Cu. Yds.		DISTANCE	ACRES	
REMAINING LOCATION	4,160 Cu. Yds.	WELL SITE DISTURBANCE	NA	±3.495	
TOTAL CUT	5,490 Cu. Yds.	ACCESS ROAD DISTURBANCE	±15.00'	±0.010	
FILL	4,160 Cu. Yds.	FLOW LINE DISTURBANCE	±35.00'	±0.008	
EXCESS MATERIAL	1,330 Cu. Yds.				
TOPSOIL 1,330 Cu. Yds. EXCESS UNBALANCE 0 Cu. Yds.		TOTAL DIOTUDDANCE			
		TOTAL DISTURBANCE	±50.00'	±3.513	

Fill quantity includes 5% for compaction.

Topsoil should not be stripped below finished grade on substructure area.

CIMARE

CIMAREX ENERGY CO.

COLIBRI FEDERAL #24H & #25H SECTION 10, T23S, R32E, N.M.P.M. NE 1/4 NW 1/4

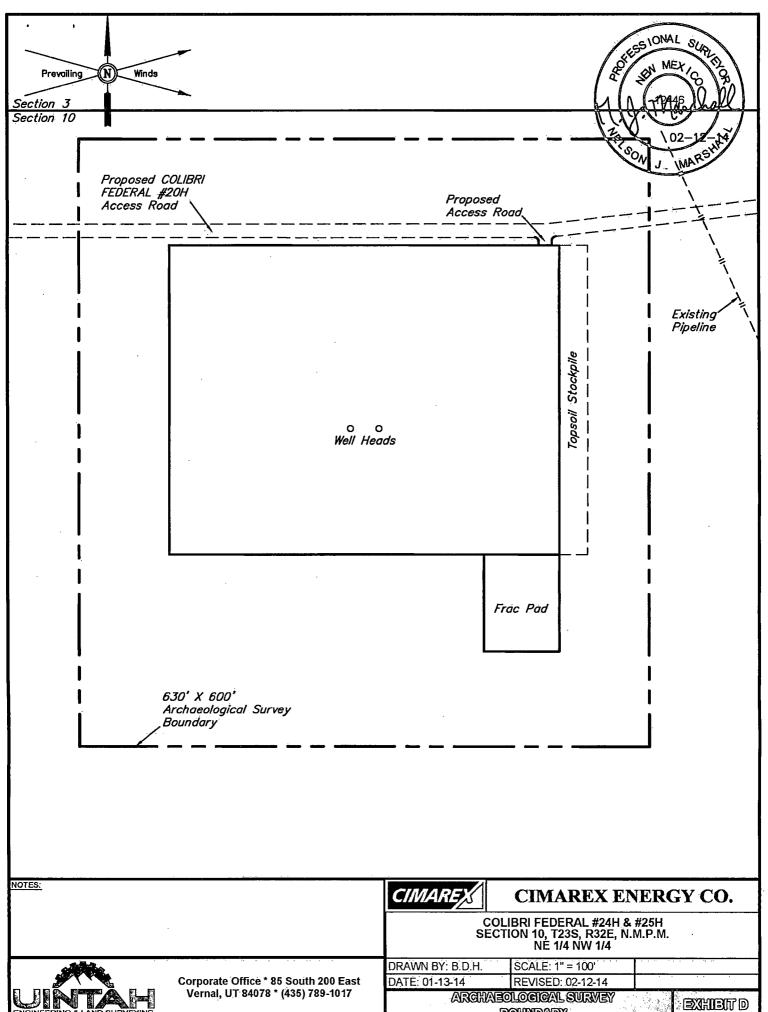


Corporate Office * 85 South 200 East Vernal, UT 84078 * (435) 789-1017

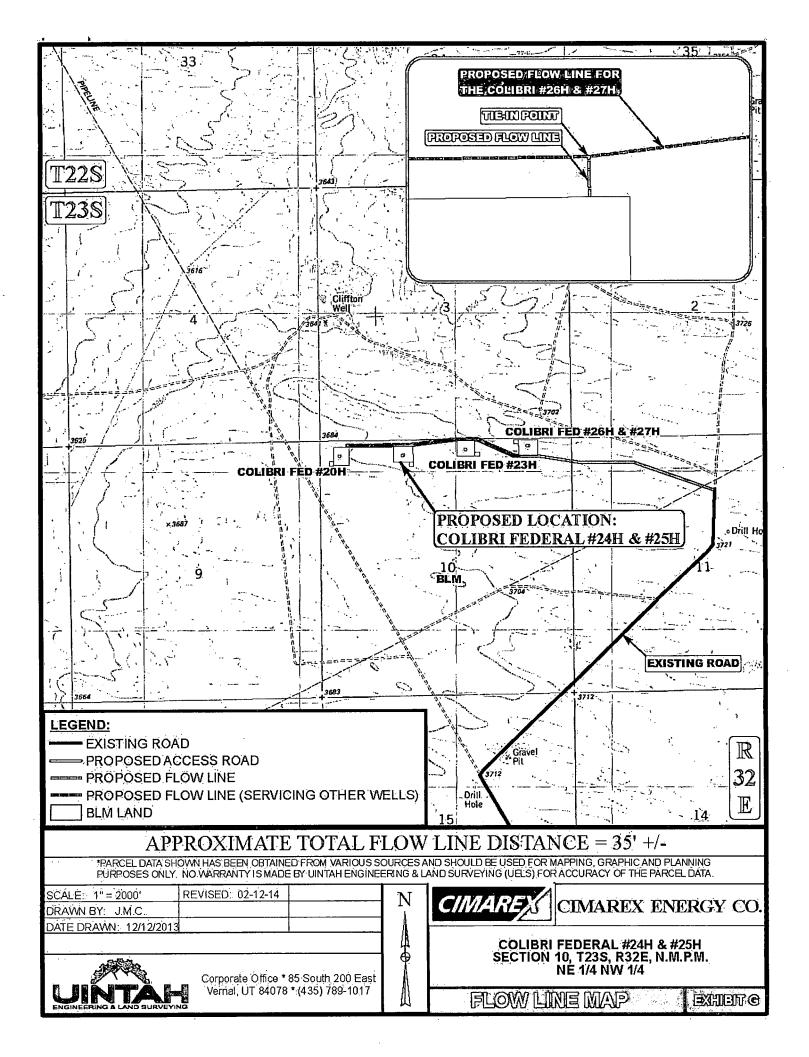
DRAWN BY: B.D.H. DATE: 01-13-14

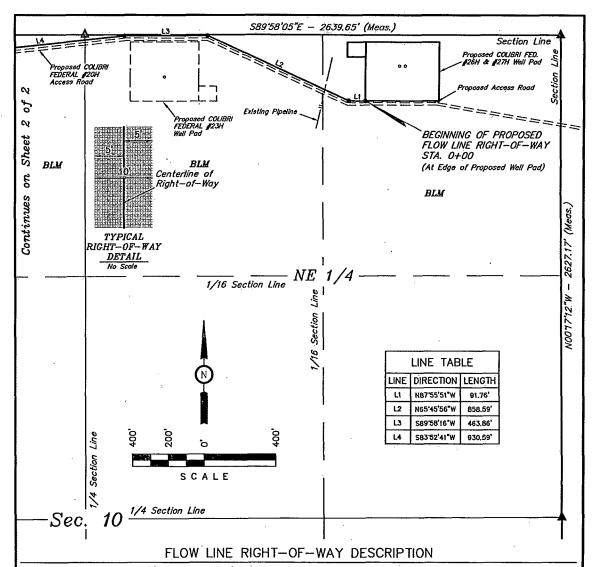
SCALE: AS SHOWN REVISED: 02-12-14

TYPICAL CROSS SECTIONS



BOUNDARY





A 10' WIDE RIGHT-OF-WAY 5' ON EACH SIDE OF THE FOLLOWING DESCRIBED CENTERLINE.

BEGINNING AT A POINT IN THE NE 1/4 NE 1/4 OF SECTION 10, T23S, R32E, N.M.P.M., WHICH BEARS \$71'39'35"W 1142.29' FROM THE NORTHEAST CORNER OF SAID SECTION 10, THENCE N87'55'51"W 91.76'; THENCE N65'45'56"W 858.59'; THENCE S89'58'16"W 463.86'; THENCE S83'52'41"W 930.59'; THENCE N89'57'51"W 1339.97'; THENCE N00'06'11"E 35.00'
TO A POINT IN THE NW 1/4 NW 1/4 OF SAID SECTION 10, WHICH BEARS \$86'07'24"W 2053.12' FROM THE NORTH 1/4 CORNER OF SAID SECTION 10. THE SIDE LINES OF SAID DESCRIBED RIGHT—OF—WAY BEING SHORTENED OR ELONGATED TO MEET THE GRANTOR'S PROPERTY LINES. BASIS OF BEARINGS IS A G.P.S. OBSERVATION. CONTAINS 0.854 ACRES MORE OR LESS.

BEGINNING OF FLOW LINE STA. 0+00 BEARS \$71'39'35"W 1142.29' FROM THE NORTHEAST CORNER OF SECTION 10, T23S, R32E, N.M.P.M.

RIGHT-OF-WAY LENGTHS						
DESCRIPTION	DESCRIPTION FEET ACRES RODS					
NE 1/4, SEC. 10	1632.32	0.375	98.93			
NW 1/4, SEC. 10	2087.45	0.479	126.51			
TOTAL	3719.77	0.854	225.44			

= SECTION CORNERS LOCATED.

THIS IS TO CERTIFY THAT THE ABOVEPLAT WAS PREPARED FROM FIELD NOTES OF ACTUAL SURVEYS MADE BY HE OR INDER WAS SUPERVISION AND THAT THE SAME ARE TRUE AND CORRECT TO THE BEST OF MY KNOWLEDGE AND BELIEF.

REGISTRATED AND SURVEYOR REGISTRATED AND SURVEYOR STATE OF MY MICROSON 02-12-14

Sheet 1 of 2

CIMAREX

CIMAREX ENERGY CO.

Colibri Federal

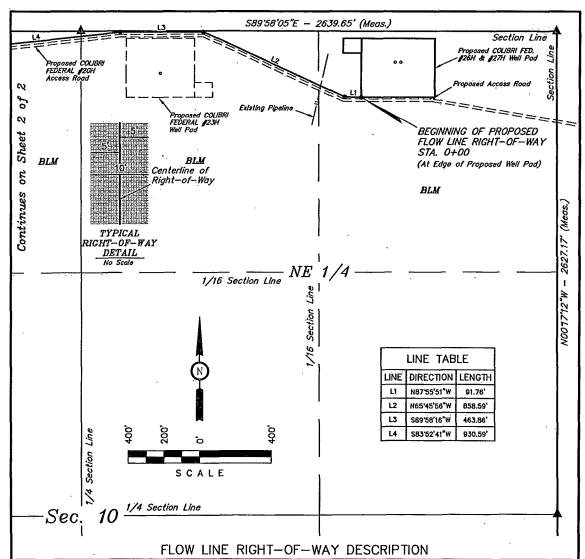


NOTES:

Corporate Office * 85 South 200 East Vernal, UT 84078 * (435) 789-1017 DRAWN BY: B.D.H. | SCALE: 1" = 400' | DATE: 02-03-14 | REVISED: 02-12-14

FLOW LINE R-O-W

EXCEPT GA



A 10' WIDE RIGHT-OF-WAY 5' ON EACH SIDE OF THE FOLLOWING DESCRIBED CENTERLINE.

BEGINNING AT A POINT IN THE NE 1/4 NE 1/4 OF SECTION 10, T23S, R32E, N.M.P.M., WHICH BEARS S71'39'35"W 1142.29' FROM THE NORTHEAST CORNER OF SAID SECTION 10, THENCE N87'55'51"W 91.76'; THENCE N65'45'56"W 858.59'; THENCE S89'58'16"W 463.86'; THENCE S83'52'41"W 930.59'; THENCE N89'57'51"W 1339.97'; THENCE N00'06'11"E 35.00' TO A POINT IN THE NW 1/4 NW 1/4 OF SAID SECTION 10, WHICH BEARS S86'07'24"W 2053.12' FROM THE NORTH 1/4 CORNER OF SAID SECTION 10. THE SIDE LINES OF SAID DESCRIBED RIGHT—OF—WAY BEING SHORTENED OR ELONGATED TO MEET THE GRANTOR'S PROPERTY LINES. BASIS OF BEARINGS IS A G.P.S. OBSERVATION. CONTAINS 0.854 ACRES MORE OR LESS.

BEGINNING OF FLOW LINE STA. 0+00 BEARS S71'39'35"W 1142.29' FROM THE NORTHEAST CORNER OF SECTION 10, T23S, R32E, N.M.P.M.

RIGHT-OF-WAY LENGTHS					
DESCRIPTION FEET ACRES RODS					
NE 1/4, SEC. 10	1632.32	0.375	98.93		
NW 1/4, SEC. 10	2087.45	0.479	126.51		
TOTAL	3719.77	0.854	225.44		

 \triangle = SECTION CORNERS LOCATED.

THIS IS TO CERTIFY THAT THE ABOVE THE WAS VIEW TO THE ABOVE THE AB

CIMAREX

CIMAREX ENERGY CO.

Colibri Federal

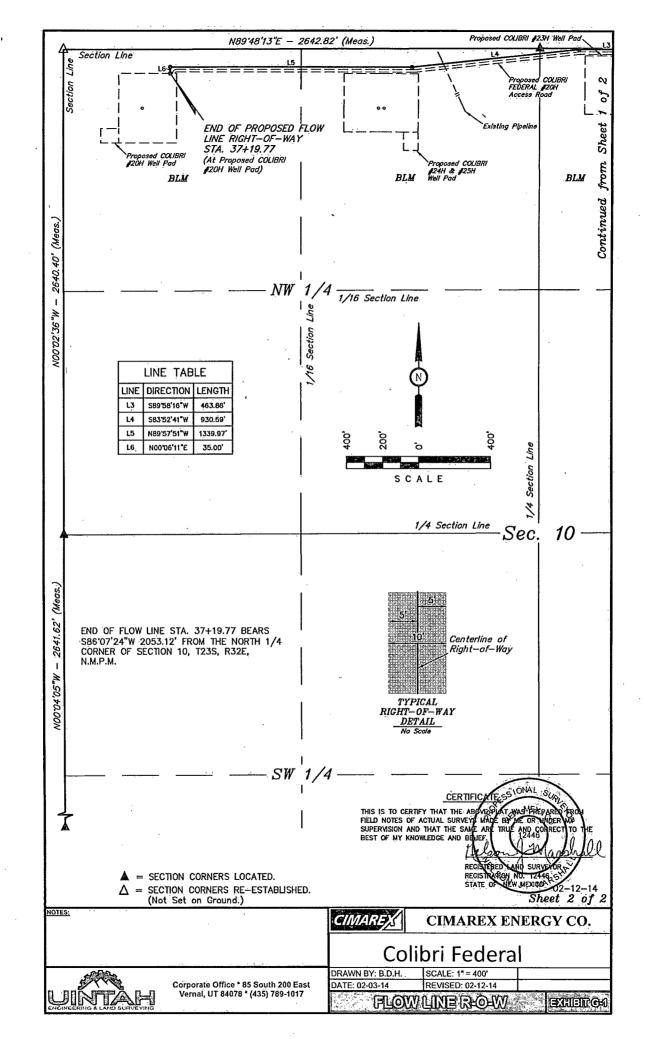


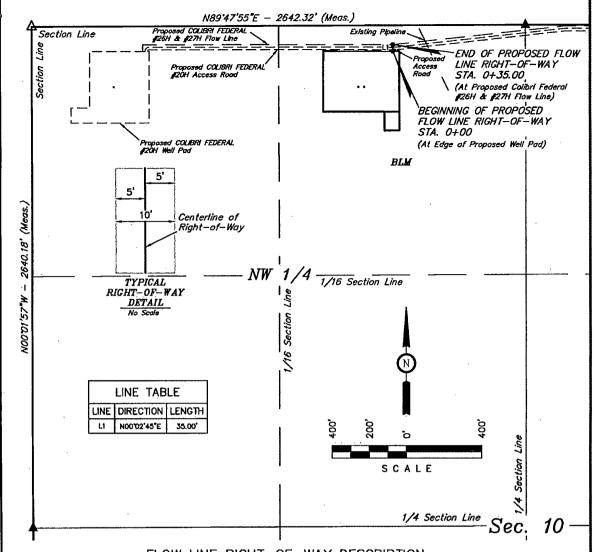
NOTES:

Corporate Office * 85 South 200 East Vernal, UT 84078 * (435) 789-1017 DRAWN BY: B.D.H. SCALE: 1* = 400'

DATE: 02-03-14 REVISED: 02-12-14

FLOW LINE REDEW





FLOW LINE RIGHT-OF-WAY DESCRIPTION

A 10' MIDE RIGHT-OF-WAY 5' ON EACH SIDE OF THE FOLLOWING DESCRIBED CENTERLINE.

BEGINNING AT A POINT IN THE NE 1/4 NW 1/4 OF SECTION 10, T23S, R32E, N.M.P.M., WHICH BEARS S78'51'01"W 722.05' FROM THE NORTH 1/4 CORNER OF SAID SECTION 10, THENCE NO0'02'45"E 35.00' TO A POINT IN THE NE 1/4 NW 1/4 OF SAID SECTION 10, WHICH BEARS S81'35'49"W 716.08' FROM THE NORTH 1/4 CORNER OF SAID SECTION 10. THE SIDE LINES OF SAID DESCRIBED RIGHT-OF-WAY BEING SHORTENED OR ELONGATED TO MEET THE GRANTOR'S PROPERTY LINES. BASIS OF BEARINGS IS A G.P.S. OBSERVATION. CONTAINS 0.008 ACRES MORE OR LESS.

BEGINNING OF FLOW LINE STA. 0+00 BEARS S78'51'01"W 722.05' FROM THE NORTH 1/4 CORNER OF SECTION 10, T23, R32E, N.M.P.M.

END OF FLOW LINE STA. 0+35:00 BEARS S81:35'49"W 716.08' FROM THE NORTH 1/4 CORNER OF SECTION 10, T23S, R32E, N.M.P.M.

RIGHT-OF-WAY LENGTHS						
DESCRIPTION	FEET	ACRES	RODS			
BLM	35.00	0.008	2.12			

= SECTION CORNERS LOCATED.

 Δ = SECTION CORNERS RE-ESTABLISHED. (Not Set on Ground.)

THIS IS TO CERTIFY THAT THE ABOVERNAT WAS PROPARED FROM FIELD NOTES OF ACTUAL SURVEYS MADE BY HE OR SUBTER WAS SUPERVISION AND THAT THE SAME AND TRUE AND CORRECT TO THE BEST OF MY KNOWLEDGE AND BELIEF 2446

REGISTRATION NO. 12445.55

CIMAREX

CIMAREX ENERGY CO.

COLIBRI FEDERAL #24H & #25H SECTION 10, T23S, R32E, N.M.P.M. NE 1/4 NW 1/4



NOTES:

Corporate Office * 85 South 200 East Vernal, UT 84078 * (435) 789-1017 DRAWN BY: B.D.H. SCALE: 1" = 400'
DATE: 01-13-14 REVISED: 02-12-14

FLOW LINE R-O-W

BEGINNING AT THE INTERSECTION OF JAL HIGHWAY/HWY 128 AND AN EXISTING ROAD TO THE NORTHEAST LOCATED IN THE SE 1/4 OF SECTION 1, T24S, R31E, N.M.P.M. PROCEED IN A NORTHEASTERLY DIRECTION APPROXIMATELY 5.6 MILES TO THE JUNCTION OF THIS ROAD AND AN EXISTING ROAD TO THE NORTHWEST, TURN LEFT AND PROCEED IN A NORTHWESTERLY DIRECTION APPROXIMATELY 1.4 MILES TO THE JUNCTION OF THIS ROAD AND AN EXISTING ROAD TO THE NORTHEAST; TURN RIGHT AND PROCEED IN A NORTHEASTERLY, THEN NORTHERLY DIRECTION APPROXIMATELY 1.5 MILES TO THE BEGINNING OF THE PROPOSED ACCESS FOR THE COLIBRI FEDERAL #20H TO THE NORTHWEST: FOLLOW ROAD **FLAGS** IN WESTERLY NORTHWESTERLY, THEN DIRECTION APPROXIMATELY 6526' TO THE BEGINNING OF THE PROPOSED ACCESS TO THE SOUTH; FOLLOW ROAD FLAGS IN A SOUTHERLY DIRECTION APPROXIMATELY 15' TO THE PROPOSED LOCATION.

TOTAL DISTANCE FROM THE INTERSECTION OF JAL HIGHWAY/HWY 128 AND AN EXISTING ROAD TO THE NORTHEAST LOCATED IN THE SE 1/4 OF SECTION 1, T24S, R31E, HIGHWAY/HWY 128 TO THE PROPOSED LOCATION IS APPROXIMATELY 9.7 MILES.

DRAWN BY: J.M.C.	REVISED: 02-12-14	
DATE DRAWN: 12/11/2013		



Corporate Office * 85 South 200 East Vernal, UT 84078 * (435) 789-1017



CIMAREX ENERGY CO.

COLIBRI FEDERAL #24H & #25H SECTION 10, T23S, R32E, N.M.P.M. NE 1/4 NW 1/4

ROAD DESCRIPTION