Form 3160-5 (August 2007)

## UNITED STATES DEPARTMENT OF THE INTERIOR BUREAU OF LAND MANAGEMENT

OCD Hobbs

FORM APPROVED OMB NO. 1004-0135 Expires: July 31, 2010

5.	Lease Serial No.
	NMNM120908

SUNDRY Do not use th	NMNM120908						
abandoned we	6. If Indian, Allottee or	Tribe Name					
SUBMIT IN TRI	7. If Unit or CA/Agree	ment, Name and/or No.					
1. Type of Well Gas Well Oth		8. Well Name and No. WINDWARD FEDERAL			ERAL 3H		
Name of Operator     COG PRODUCTION LLC	RAND FRENCH oncho.com	9. API Well No. 30-025-41413					
3a. Address 2208 WEST MAIN STREET ARTESIA, NM 88210	3b. Phone No. (inclu Ph: 575-748-694	Phone No. (include area code) n: 575-748-6940			10. Field and Pool, or Exploratory BONE SPRING		
4. Location of Well (Footage, Sec., T	,	. 11. County or Parish, and State					
B-30-248-3QE 190 FNL \$ 2100 FE					LEA COUNTY, NM		
12. СНЕСК АРРЕ	ROPRIATE BOX(ES) TO	INDICATE NAT	URE OF N	OTICE, RE	EPORT, OR OTHER	DATA	
TYPE OF SUBMISSION	TYPE OF ACTION						
Notice of Intent   ■ Notice of Intent	□ Acidize	Deepen	epen Product		on (Start/Resume)	■ Water Shut-Off	
_	☐ Alter Casing ☐ Fracture Treat		reat	☐ Reclamation		■ Well Integrity	
☐ Subsequent Report	□ Casing Repair	■ New Const	ruction	Recomp	lete	Other	
☐ Final Abandonment Notice	☐ Change Plans	Plug and A	bandon -	□ Temporarily Abandon		Right of Way	
	□ Convert to Injection	☐ Plug Back		■ Water Disposal			
following completion of the involved testing has been completed. Final Ab determined that the site is ready for fit COG Production LLC, propose from the Windward Federa #3t County, New Mexico.  The gas line will be approxima	andonment Notices shall be file nal inspection.) es a 4" surface poly gas lin I to the Windward Federa	d only after all requirer ne to transfer gas to al #2H Battery in Se	nents, includin o a gas lift o	g reclamation compressor	, have been completed, ar	d the operator has	
14. I hereby certify that the foregoing is  Name(Printed/Typed) MONTI SA	Electronic Submission #2 For COG PI Committed to AFMSS for	RODUCTION LLČ, s	ent to the H A DENNIST	obbs	/2014 ()		
Signature (Electronic St	ubmission)	Date	07/14/201				
	THIS SPACE FO	R FEDERAL OR	STATE O	FFICE US	E		<u>=</u>
Approved By	Q. amo	7 Title	FIE	ELD MANA		10-29-19 Date	_
onditions of approval if any, are attached riffy that the applicant holds legal or equi hich would entitle the applicant to conduc	subject lease Office		BAD FIELD		·	_	
tle 8 U.S.C. Section 1001 and Title 43 U States any false, fictitious or fraudulent st	J.S.C. Section 1212, make it a catements or representations as t	rime for any person kno o any matter within its	owingly and w jurisdiction.	illfully to mal	te to any department or ag	gency of the United	=

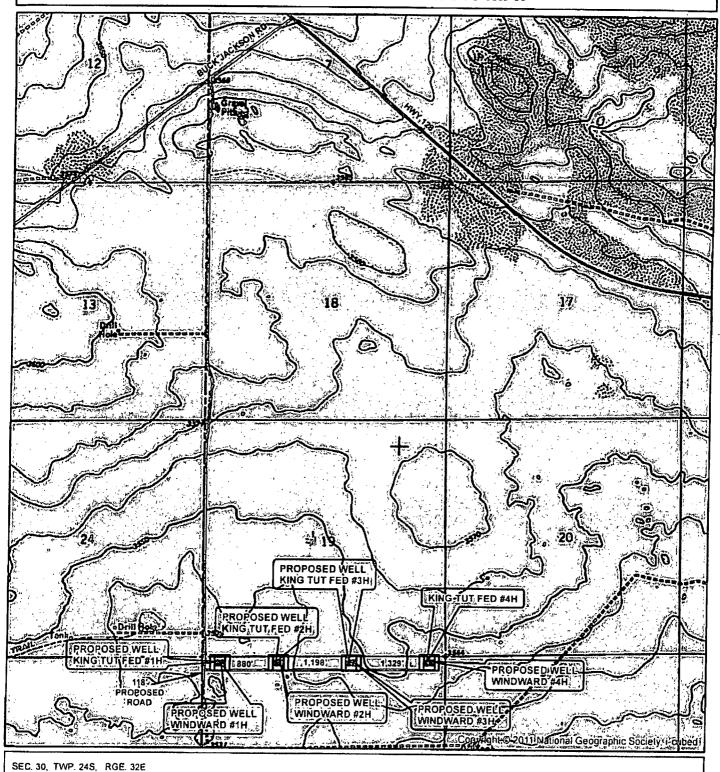
\*\* OPERATOR-SUBMITTED \*\* OPERATOR-SUBMITTED \*\*

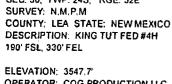
MUB/OCD 11/3/2014

NOV (

NOV 0 1 2014


## **LOCATION VERIFICATION MAP**





OPERATOR: COG PRODUCTION LLC LEASE: KING TUT FED

W.O. # 13-442



HARCROW SURVEYING, LLC 1107 WATSON, ARTESIA NAL 88210 PH: (575) 513-2570 FAX: (575) 746-2158 chad\_barcrow77@pahon.com



MAP DATE: 7/9/2013

BLM LEASE NUMBER: COMPANY NAME: ASSOCIATED WELL NAME:

## STANDARD STIPULATIONS FOR SURFACE INSTALLED PIPELINES

A copy of the application (Grant, Sundry Notice, APD) and attachments, including stipulations, survey plat and/or map, will be on location during construction. BLM personnel may request to you a copy of your permit during construction to ensure compliance with all stipulations.

Holder agrees to comply with the following stipulations to the satisfaction of the Authorized Officer:

- 1. The holder shall indemnify the United States against any liability for damage to life or property arising from the occupancy or use of public lands under this grant.
- 2. The holder shall comply with all applicable Federal laws and regulations existing or hereafter enacted or promulgated. In any event, the holder shall comply with the Toxic Substances Control Act of 1976 as amended, 15 USC 2601 et seq. (1982) with regards to any toxic substances that are used, generated by or stored on the right-of-way or on facilities authorized under this right-of-way grant. (See 40 CFR, Part 702-799 and especially, provisions on polychlorinated biphenyls, 40 CFR 761.1-761.193.) Additionally, any release of toxic substances (leaks, spills, etc.) in excess of the reportable quantity established by 40 CFR, Part 117 shall be reported as required by the Comprehensive Environmental Response, Compensation, and Liability Act, section 102b. A copy of any report required or requested by any Federal agency or State government as a result of a reportable release or spill of any toxic substances shall be furnished to the authorized officer concurrent with the filing of the reports to the involved Federal agency or State government.
- 3. The holder agrees to indemnify the United States against any liability arising from the release of any hazardous substance or hazardous waste (as these terms are defined in the Comprehensive Environmental Response, Compensation and Liability Act of 1980, 42 U.S.C. 9601, et seq. or the Resource Conservation and Recovery Act, 42 U.S.C. 6901, et seq.) on the Right-of-Way (unless the release or threatened release is wholly unrelated to activity of the Right-of-Way holder's activity on the Right-of-Way), or resulting from the activity of the Right-of-Way holder on the Right-of-Way. This agreement applies without regard to whether a release is caused by the holder, its agent, or unrelated third parties.
- 4. The holder shall be liable for damage or injury to the United States to the extent provided by 43 CFR Sec. 2883.1-4. The holder shall be held to a standard of strict liability for damage or injury to the United States resulting from pipe rupture, fire, or spills caused or substantially aggravated by any of the following within the right-of-way or permit area:
  - a. Activities of the holder including, but not limited to construction, operation, maintenance,

and termination of the facility.

- b. Activities of other parties including, but not limited to:
  - (1) Land clearing.
  - (2) Earth-disturbing and earth-moving work.
  - (3) Blasting.
  - (4) Vandalism and sabotage.
- c. Acts of God.

The maximum limitation for such strict liability damages shall not exceed one million dollars (\$1,000,000) for any one event, and any liability in excess of such amount shall be determined by the ordinary rules of negligence of the jurisdiction in which the damage or injury occurred.

This section shall not impose strict liability for damage or injury resulting primarily from an act of war or from the negligent acts or omissions of the United States.

- 5. If, during any phase of the construction, operation, maintenance, or termination of the pipeline, any oil, salt water, or other pollutant should be discharged from the pipeline system, impacting Federal lands, the control and total removal, disposal, and cleaning up of such oil, salt water, or other pollutant, wherever found, shall be the responsibility of the holder, regardless of fault. Upon failure of the holder to control, dispose of, or clean up such discharge on or affecting Federal lands, or to repair all damages resulting therefrom, on the Federal lands, the Authorized Officer may take such measures as he deems necessary to control and clean up the discharge and restore the area, including, where appropriate, the aquatic environment and fish and wildlife habitats, at the full expense of the holder. Such action by the Authorized Officer shall not relieve the holder of any responsibility as provided herein.
- 6. All construction and maintenance activity will be confined to the authorized right-of-way width of 20 feet. If the pipeline route follows an existing road or buried pipeline right-of-way, the surface pipeline must be installed no farther than 10 feet from the edge of the road or buried pipeline right-of-way. If existing surface pipelines prevent this distance, the proposed surface pipeline must be installed immediately adjacent to the outer surface pipeline. All construction and maintenance activity will be confined to existing roads or right-of-ways.
- 7. No blading or clearing of any vegetation will be allowed unless approved in writing by the Authorized Officer.
- 8. The holder shall install the pipeline on the surface in such a manner that will minimize suspension of the pipeline across low areas in the terrain. In hummocky of duney areas, the pipeline will be "snaked" around hummocks and dunes rather then suspended across these features.
- 9. The pipeline shall be buried with a minimum of <u>24</u> inches under all roads, "two-tracks," and trails. Burial of the pipe will continue for 20 feet on each side of each crossing. The condition of the road, upon completion of construction, shall be returned to at least its former state with no bumps or dips remaining in the road surface.

- 10. The holder shall minimize disturbance to existing fences and other improvements on public lands. The holder is required to promptly repair improvements to at least their former state. Functional use of these improvements will be maintained at all times. The holder will contact the owner of any improvements prior to disturbing them. When necessary to pass through a fence line, the fence shall be braced on both sides of the passageway prior to cutting of the fence. No permanent gates will be allowed unless approved by the Authorized Officer.
- 11. In those areas where erosion control structures are required to stabilize soil conditions, the holder will install such structures as are suitable for the specific soil conditions being encountered and which are in accordance with sound resource management practices.
- 12. Excluding the pipe, all above-ground structures not subject to safety requirement shall be painted by the holder to blend with the natural color of the landscape. The paint used shall be a color which simulates "Standard Environmental Colors" **Shale Green**, Munsell Soil Color No. 5Y 4/2; designated by the Rocky Mountain Five State Interagency Committee.
- 13. The pipeline will be identified by signs at the point of origin and completion of the right-of-way and at all road crossings. At a minimum, signs will state the holder's name, BLM serial number, and the product being transported. Signs will be maintained in a legible condition for the life of the pipeline.
- 14. The holder shall not use the pipeline route as a road for purposes other than routine maintenance as determined necessary by the Authorized Officer in consultation with the holder. The holder will take whatever steps are necessary to ensure that the pipeline route is not used as a roadway.
- 15. Any cultural and/or paleontological resource (historic or prehistoric site or object) discovered by the holder, or any person working on his behalf, on public or Federal land shall be immediately reported to the authorized officer. Holder shall suspend all operations in the immediate area of such discovery until written authorization to proceed is issued by the authorized officer. An evaluation of the discovery will be made by the authorized officer to determine appropriate cultural or scientific values. The holder will be responsible for the cost of evaluation and any decision as to proper mitigation measures will be made by the authorized officer after consulting with the holder.
- 16. The operator shall be held responsible if noxious weeds become established within the areas of operations. Weed control shall be required on the disturbed land where noxious weeds exist, which includes the roads, powerline corridor, and adjacent land affected by the establishment of weeds due to this action. The operator shall consult with the Authorized Officer for acceptable weed control methods, which include following EPA and BLM requirements and policies.
- 17. Surface pipelines must be less than or equal to 4 inches and a working pressure below 125 psi.

Timing Limitation Stipulation/Condition of Approval for Lesser Prairie-Chicken: Oil and gas activities including 3-D geophysical exploration, and drilling will not be allowed in lesser prairie-chicken habitat during the period from March 1st through June 15th annually. During that period, other activities that produce noise or involve human activity, such as the maintenance of oil and gas facilities, geophysical exploration other than 3-D operations, and pipeline, road, and well pad construction, will be allowed except between 3:00 am and 9:00 am. The 3:00 am to 9:00 am restriction will not apply to normal, around-the-clock operations, such as venting, flaring, or pumping, which do not require a human presence during this period. Additionally, no new drilling will be allowed within up to 200 meters of leks known at the time of permitting. Normal vehicle use on existing roads will not be restricted. Exhaust noise from pump jack engines must be muffled or otherwise controlled so as not to exceed 75 db measured at 30 ft. from the source of the noise.