<u>District I</u> 1625 N. French Dr., Hobbs, NM 88240 Phone: (575) 393-6161 Fax: (575) 393-0720 District II 811 S. First St., Artesia, NM 88210 Phone: (575) 748-1283 Fax: (575) 748-9720 District III 1000 Rio Brazos Road, Aztec, NM 87410 Phone: (505) 334-6178 Fax: (505) 334-6170

State of New Mexico Energy, Minerals & Natural Resources Department OIL CONSERVATION DIVISION 1220 South St. Francis Dr.

JUL 0 1 2015

FORM C-102

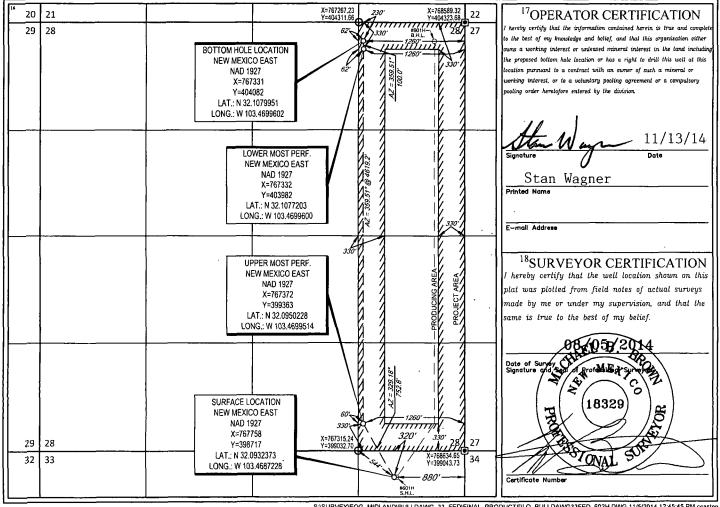
Revised August 1, 2011

RECEIVED Submit one copy to appropriate District Office

T

District 1v 1220 S. St. Francis Dr., Sante Fe, NM 87505 Phone: (505) 476-3460 Fax: (505) 476-3462			Sante Fe, NM 87505						MENDED REPOR		
		W	ELL LO	CATION	N AND ACRI	EAGE DEDICA	ATION PLAT	,			
1	API Numbe	r	<sup>2</sup> Pool Code			<sup>3</sup> Pool Name					
30-025	-420	66Y	9666	1	Har	din Tank; Bo					
<sup>4</sup> Property Code				ره در	<sup>6</sup> Well Number						
				<b>i</b> ;	#602H						
7OGRID No.					9 Elevation						
7377			EOG RESOURCES, INC.						3327'		
					<sup>10</sup> Surface Lo	cation					
UL or lot no.	Section	Township	Range	Lot Idn	Feet from the	North/South line	Feet from the	East/West line	County		
A	33	25-S	34-E	-	320'	NORTH	880'	EAST	LEA		
UL or lot no.	Section	Township	Range	Lot Idn	Feet from the	North/South line	Feet from the	East/West line	County		
A	28	25-S	34-E	-	230'	NORTH	1260'	EAST	LEA		
<sup>12</sup> Dedicated Acres 160.00	<sup>13</sup> Joint or	Infilt 14Co	nsolidation Code	t SOrder	No.						

No allowable will be assigned to this completion until all interests have been consolidated or a non-standard unit has been approved by the division.





November 13, 2014

EOG Resources, Inc. 4000 North Big Spring, Suite 500 Midland, TX 79705 (915) 686-3600

Bureau of Land Management Carlsbad Field Office 620 E. Greene Carlsbad, New Mexico 88220

Bulldawg 33 Fed 602H

This application is being submitted with the understanding that the location is Non-Standard and will require an NSL order from the New Mexico Oil Conservation Division before being allowed to produce hydrocarbons.

EOG Resources will apply for the necessary order concurrently with this application.

If additional information is needed, please contact me at 432-686-3689.

Sincerely,

EOG RESOURCES, INC.

Stan Wagner

Regulatory Specialist

### EXHIBIT 2 VICINITY MAP

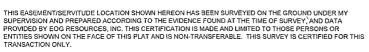
		7			7 . 1			X		T			
12	/1	8	DO RADA B	10	11	12	7	8	9	10	11	12	N
13	18	17	16	15	14	13	18	17	L PROPOSEI ROAD - 1368	·		13 Cooper Cerr	18 eterv Rd
24	<u>ste Hlwy 128</u> 19	20	<del>24S-</del>	34E	23	24	19		14U 170'		/	24	19
25	30	29	28	27	26 Batt	25 le Axe Rd	300	29	DETA	IL VIEW O SCALE	/ <sub>26</sub>	25	30
36 36	<u>curce</u> t.n	32	33	34	Co Rd 2	36 Ad	31	32	33	O SCALE	35	36	31
1	6	5	4	3	2	MaderalPo	6	5 .	Sia	e Any 128	2	1	6
12	7	8	9	IIIO AND RO	11	12	 7	8	9	10	11	12	A
13	18	17	15 O E/S	15	14	13	18	17		15 25 C	14'	13	18
24	19	20	21	-34C 22.	23	24	19	20	21	-35E	23	***	19
25	30	29	28	27 SEE DETAIL	26	25	30	29	28	27	26	25	30
36	Co Ro 2	32	33	BUL 34	LDAWG 33 FI	ED #602H	31	32	33	34	35	36	31
1	6	5	4	3	2	, f	6	5	4	3	2	1 Antherw Rd	6 Anti

# eog resources, Inc.

LEASE NAME & WE	ELL NO.:	BULLDAWG 33 FED #602H					
SECTION <u>33</u> COUNTY							
DESCRIPTION		320' FNL & 880' FEL					

#### DISTANCE & DIRECTION

FROM INT. OF NM-18 N & NM-128, GO WEST ON NM-128 W±14,1 MILES. THENCE SOUTH (LEFT) ON BATTLE AXE RD. ±9.4 MILES. THENCE EAST (LEFT) ON LEASE RD. ±1.4 MILES TO A POINT ±1368 FEET NORTH OF THE LOCATION.

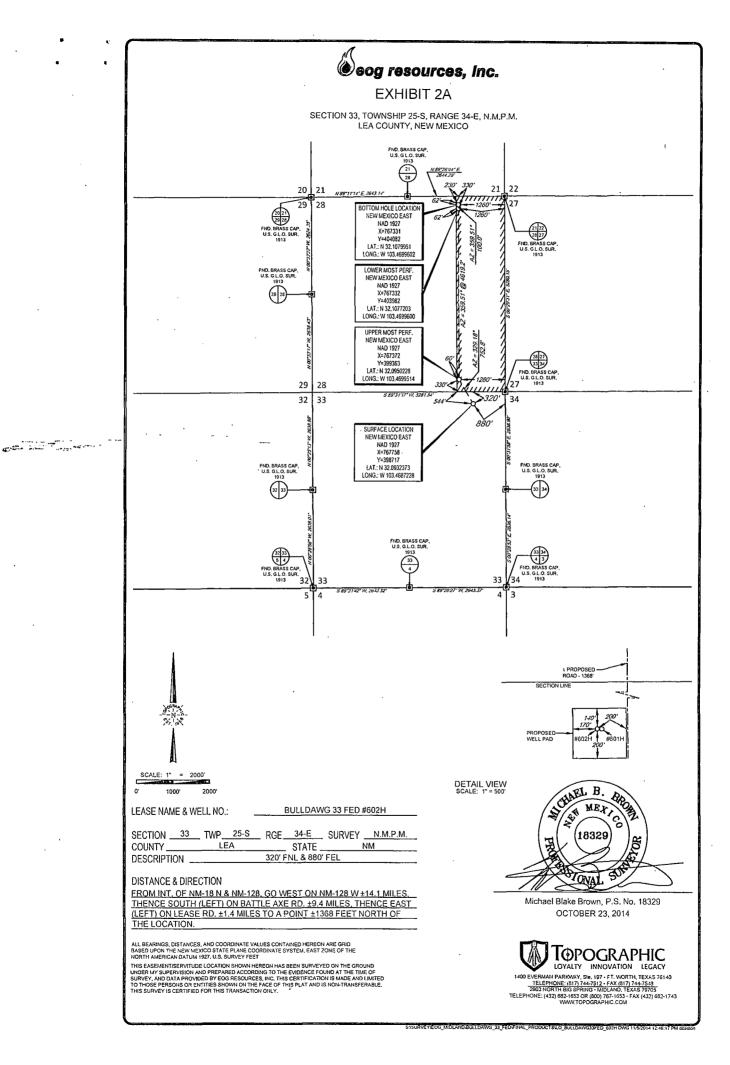


ALL BEARINGS, DISTANCES, AND COORDINATE VALUES CONTAINED HEREON ARE GRID BASED UPON THE NEW MEXICO STATE PLANE COORDINATE SYSTEM, EAST ZONE OF THE NORTH AMERICAN DATUM 1927, U.S. SURVEY ELECT.



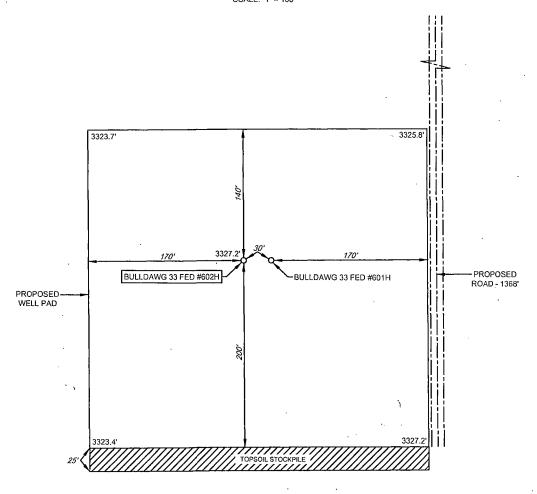


1400 EVERMAN PARKWAY, SIe. 197 · FT. WORTH, TEXAS 76140
TELEPHONE: (817) 744-7512 · FAX (817) 744-7548
2903 NORTH BIG SPRING · MIDLAND, TEXAS 79705
TELEPHONE: (432) 682-1653 OR (800) 767-1653 · FAX (432) 682-1743
WWW.TOPOGRAPHIC.COM



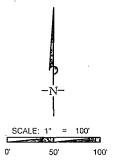
SECTION 33, TOWNSHIP 25-S, RANGE 34-E, N.M.P.M. LEA COUNTY, NEW MEXICO

DETAIL VIEW SCALE: 1" = 100'



BULLDAWG 33 FED #602H LEASE NAME & WELL NO .: \_ #602H LATITUDE N 32.0932373 #602H LONGITUDE W 103.4687228

**LEGEND** PROPOSED ROAD SECTION LINE

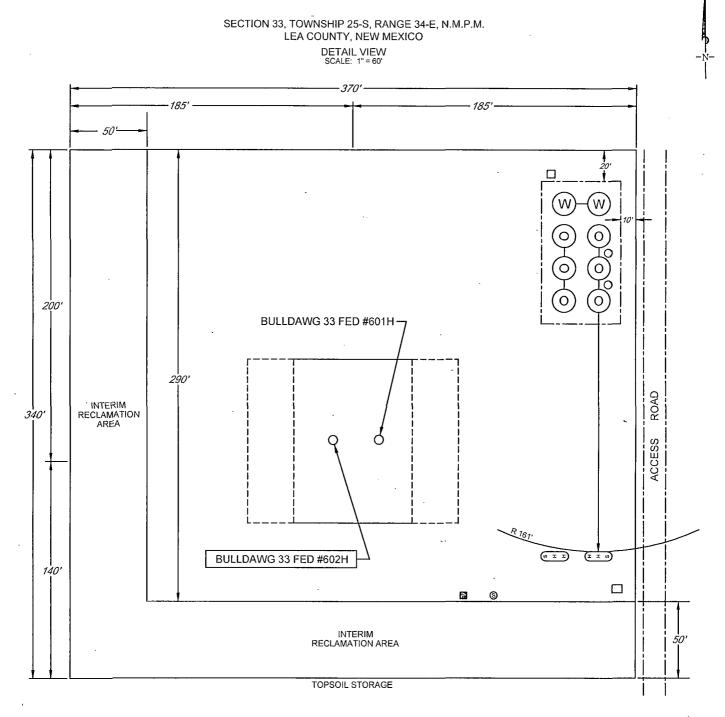


ALL BEARINGS, DISTANCES, AND COORDINATE VALUES CONTAINED HEREON ARE GRID
BASED UPON THE NEW MEXICO STATE PLANE COORDINATE SYSTEM, EAST ZONE OF THE
NORTH AMERICAN DATUM 1927, U.S. SURVEY FEET
THIS PROPOSED PAD SITE LOCATION SHOWN HEREON HAS BEEN SURVEYED ON THE GROUND UNDER
MY SUPERVISION AND PREPARED ACCORDING TO THE EVIDENCE FOUND AT THE TIME OF SURVEY.
AND DATA PROVIDED BY EOG RESOURCES, INC. THIS CERTIFICATION IS MADE AND LIMITED TO THOSE
PERSONS OR ENTITIES SHOWN ON THE FACE OF THIS PLAT AND IS NON-TRANSFERABLE. THIS SURVEY IS CERTIFIED FOR THIS TRANSACTION ONLY.



1400 EVERMAN PARKWAY, Ste. 197 • FT. WORTH, TEXAS 76140 TELEPHONE: (817) 744-7512 · FAX (817) 744-7548
2903 NORTH BIG SPRING · MIDLAND, TEXAS 79705
TELEPHONE: (432) 682-1653 OR (800) 767-1653 · FAX (432) 682-1743
WWW.TOPOGRAPHIC.COM

## **EXHIBIT 2C**RECLAMATION AND FACILITY DIAGRAM - PRODUCTION FACILITIES DIAGRAM



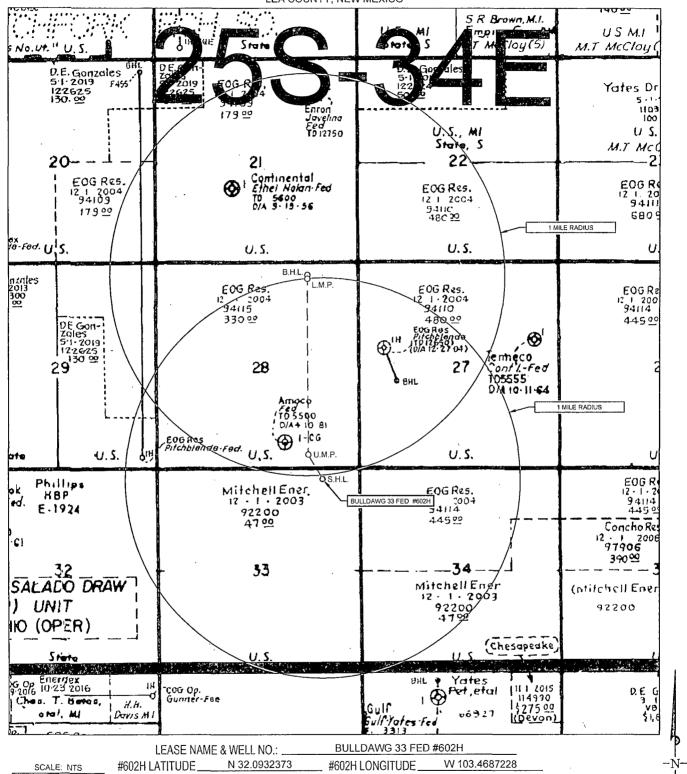
LEASE NAME & WELL NO.: <u>BULLDAWG 33 FED #602H</u>
#602H LATITUDE <u>N 32.0932373</u> #602H LONGITUDE <u>W 103.4687228</u>

LEGEND									
<u> </u>	500 BBL OIL TANK	©	FLARE SEPARA	ror					
$\otimes$	500 BBL WATER TANK		VRU	,					
H s	36 x 15 HEATER/	0	48 X 25 VRT						
	SEPARATOR		FP FLARE						
			OP FLARE						

### **EXHIBIT 3**

eog resources, inc.

SECTION 33, TOWNSHIP 25-S, RANGE 34-E, N.M.P.M. LEA COUNTY, NEW MEXICO



ALL BEARINGS, DISTANCES, AND COORDINATE VALUES CONTAINED HEREON ARE GRID BASED UPON THE NEW MEXICO STATE PLANE COORDINATE SYSTEM, EAST ZONE OF THE NORTH AMERICAN DATUM 1927, U.S. SURVEY FEET

THIS EASEMENT/SERVITUDE LOCATION SHOWN HEREON HAS BEEN SURVEYED ON THE GROUND UNDER MY SUPERVISION AND PREPARED ACCORDING TO THE EVIDENCE FOUND AT THE TIME OF SURVEY, AND DATA PROVIDED BY FOOR RESOURCES, INC. THIS CERTIFICATION IS MADE AND LIMITED TO THOSE PERSONS OR ENTITIES SHOWN ON THE FACE OF THIS PLAT AND IS NON-TRANSFERABLE. THIS SURVEY IS CERTIFIED FOR THIS TRANSACTION ONLY.



1400 EVERMAN PARKWAY, SIe. 197 • FT. WORTH, TEXAS 76140

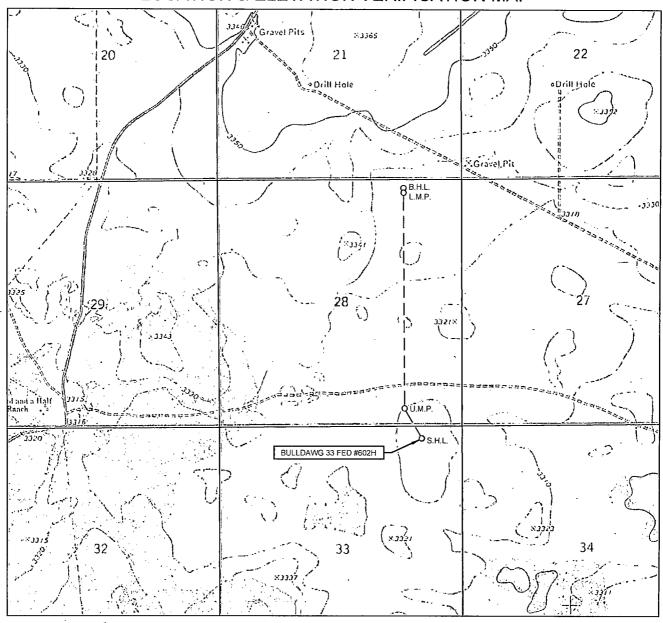
TELEPHONE: (817) 744-7512 • FAX (817) 744-7548

2903 NORTH BIG SPRING • MIDLAND, TEXAS 79705

TELEPHONE: (432) 682-1653 OR (800) 767-1653 • FAX (432) 682-1743

WWW.TOPOGRAPHIC.COM

### **LOCATION & ELEVATION VERIFICATION MAP**



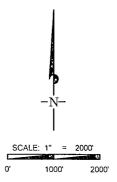
# eog resources, inc.

 LEASE NAME & WELL NO.:
 BULLDAWG 33 FED #602H

 SECTION 33 TWP 25-S RGE 34-E COUNTY LEA STATE NM ELEVATION 3327'

 DESCRIPTION 320' FNL & 880' FEL

 LATITUDE N 32.0932373 LONGITUDE W 103.4687228



THIS EASEMENT/SERVITUDE LOCATION SHOWN HEREON HAS BEEN SURVEYED ON THE GROUND UNDER MY SUPERVISION AND PREPARED ACCORDING TO THE EVIDENCE FOUND AT THE TIME OF SURVEY, AND DATA PROVIDED BY EOG RESOURCES, INC. THIS CERTIFICATION IS MADE AND LIMITED TO THOSE PERSONS OR ENTITIES SHOWN ON THE FACE OF THIS PLAT AND IS NON-TRANSFERABLE. THIS SURVEY IS CERTIFIED FOR THIS TRANSACTION ONLY.

ALL BEARINGS, DISTANCES, AND COORDINATE VALUES CONTAINED HEREON ARE GRID BASED UPON THE NEW MEXICO STATE PLANE COORDINATE SYSTEM, EAST ZONE OF THE NORTH AMERICAN DATUM 1927, U.S. SURVEY FEET.



1400 EVERMAN PARKWAY, SIe. 197 • FT. WORTH, TEXAS 76140

TELEPHONE: (817) 744-7512 • FAX (817) 744-7548

2903 NORTH BIG SPRING • MIDLAND, TEXAS 79705

TELEPHONE: (432) 682-1653 OR (800) 767-1653 • FAX (432) 682-1743

WWW.TOPOGRAPHIC.COM

