HOBBS OCD

RECEIVED

District 1 1625 N. French Dr., Hobbs, NM 88240 Phone: (575) 393-6161 Fax: (575) 393-0720 District II 811 S. First St., Artesia, NM 88210 Phone: (575) 748-1283 Fax: (575) 748-9720 District III 1000 Rio Brazos Road, Aztec, NM 87410 Phone: (505) 334-6178 Fax: (505) 334-6170 District IV 1220 S. St. Francis Dr., Sante Fe, NM 87505

Phone: (505) 476-3460 Fax: (505) 476-3462

State of New Mexico

Energy, Minerals & Natural Resources 01 2015 Department

OIL CONSERVATION DIVISION

1220 South St. Francis Dr. Sante Fe, NM 87505

FORM C-102

Revised August 1, 2011

Submit one copy to appropriate

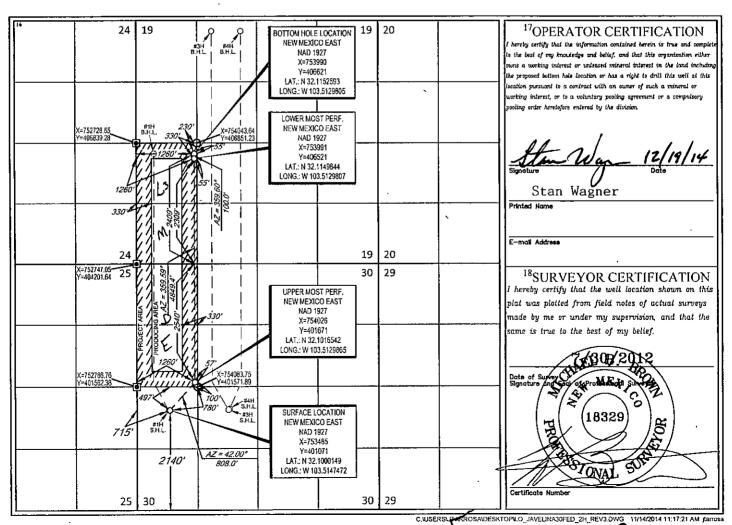
District Office

AMENDED REPORT

		W	ELL LO	CATION	AND ACR	EAGE DEDICA	ATION PLAT	·	
30-025- 42.83 0			510	² Pool Code 20	Re	d Hills; Low	ring		
¹ Property Code			E .	6Well Number #602H					
⁷ ogrid no. 7377				"Elevation 3317"					
		•			¹⁰ Surface Lo	cation		•	
UL or lot no. L	Section 30	Township 25-S	Range 34-E	Lat Idn	Feet from the 2140'	North/South line	Feet from the 715'	Enst/West line WEST	County LEA
					-				

UL or lot no. Lot Idr Feet from the North/South line Feet from the East/West lin-Township Rang 19 25-S 34-E 2409' SOUTH 1260' WEST **LEA** L ²Dedicated Acres Joint or Intill Consolidation Code ⁵Order No. 160,00

No allowable will be assigned to this completion until all interests have been consolidated or a non-standard unit has been approved by



2015



November 19, 2014

EOG Resources, Inc. 4000 North Big Spring, Suite 500 Midland, TX 79705 (915) 686-3600

Bureau of Land Management Carlsbad Field Office 620 E. Greene Carlsbad, New Mexico 88220

Javelina 30 Fed 602H

This application is being submitted with the understanding that the location is Non-Standard and will require an NSL order from the New Mexico Oil Conservation Division before being allowed to produce hydrocarbons.

EOG Resources will apply for the necessary order concurrently with this application.

If additional information is needed, please contact me at 432-686-3689.

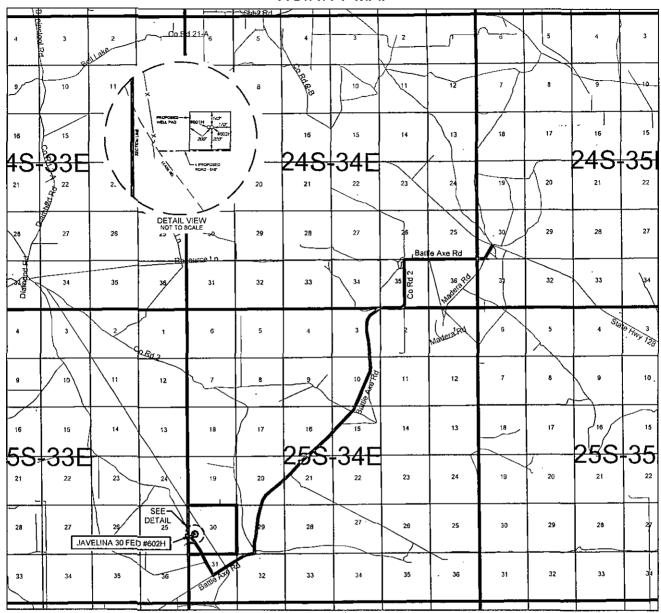
Sincerely,

EOG RESOURCES, INC.

Stan Wagner

Regulatory Specialist

EXHIBIT 2 VICINITY MAP



eog resources, inc.

LEASE NAM	AE & W	ELL NO.	; _	JAVELINA 30 FED #602H					
CECTION	30	TOUR	25.0	D05	24 =	OHOVEY	ALAA DIAA		

 SECTION
 30
 TWP
 25-S
 RGE
 34-E
 SURVEY
 N.M.P.M.

 COUNTY
 LEA
 STATE
 NM

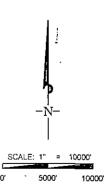
 DESCRIPTION
 2140' FSL & 715' FWL

DISTANCE & DIRECTION

FROM INT. OF NM-18 N & NM-128, GO WEST ON NM-128 W ±14.1 MILES. THENCE SOUTHWEST (LEFT) ON BATTLE AXE RD. ±10.5 MILES. THENCE NORTHWEST (RIGHT) ON LEASE RD. ±0.9 MILES TO A POINT ±648 FEET WEST OF THE LOCATION.

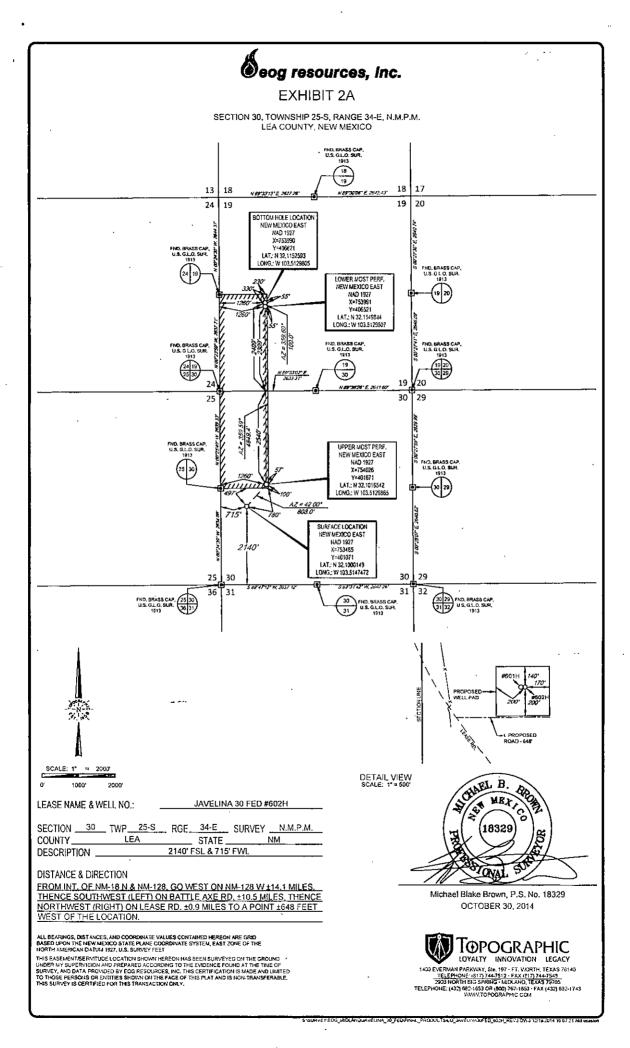
THIS EASEMENT/SERVITUDE LOCATION SHOWN HEREON HAS BEEN SURVEYED ON THE GROUND UNDER MY SUPERVISION AND PREPARED ACCORDING TO THE EVIDENCE FOUND AT THE TIME OF SURVEY, AND DATA PROVIDED BY EOG RESOURCES, INC. THIS CERTIFICATION IS MADE AND LIMITED TO THOSE PERSONS OR ENTITIES SHOWN ON THE FACE OF THIS PLAT AND IS NON-TRANSFERABLE. THIS SURVEY IS CERTIFIED FOR THIS TRANSACTION ONLY.

ALL BEARINGS, DISTANCES, AND COORDINATE VALUES CONTAINED HEREON ARE GRID BASED UPON THE NEW MEXICO STATE PLANE COORDINATE SYSTEM, EAST ZONE OF THE NORTH AMERICAN DATUM 1927, U.S. SURVEY FEET.



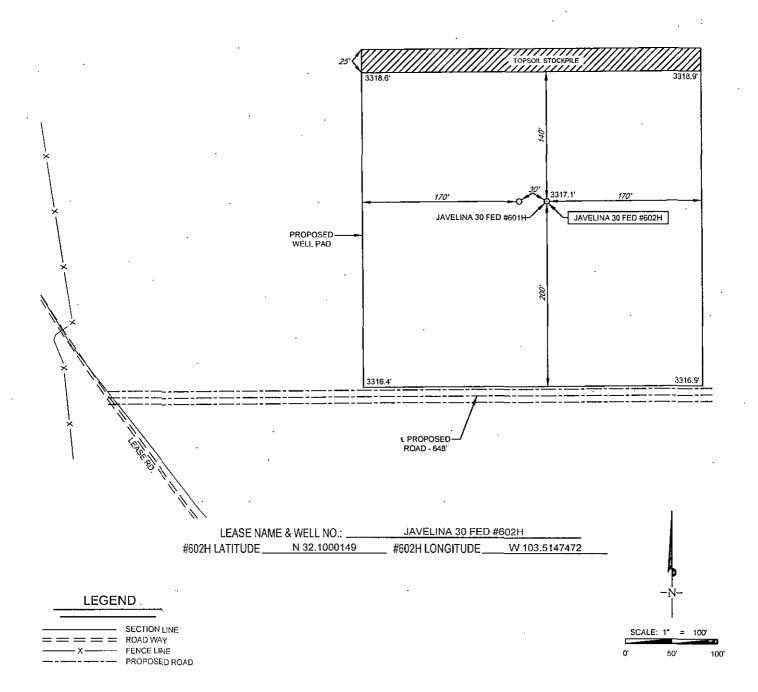


1400 EVERMAN PARKWAY, Sie. 197 • FT. WORTH, TEXAS 76140 TELEPHONE: (817) 744-7512 • FAX (817) 744-7548 2903 NORTH BIG SPRING • MIDLAND, TEXAS 79705 TELEPHONE: (432) 682-1653 OR (800) 787-1653 • FAX (432) 682-1743 WWW.TOPOGRAPHIC.COM





SECTION 30, TOWNSHIP 25-S, RANGE 34-E, N.M.P.M.
LEA COUNTY, NEW MEXICO
2.89 ACRE SITE
DETAIL VIEW
SCALE: 1"= 100"



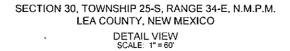
ALL BEARINGS, DISTANCES, AND COORDINATE VALUES CONTAINED HEREON ARE GRID BASED UPON THE NEW MEXICO STATE PLANE COORDINATE SYSTEM, EAST ZONE OF THE NORTH AMERICAN DATUM 1927, U.S. SURVEY FEET

THIS PROPOSED PAD SITE LOCATION SHOWN HEREON HAS BEEN SURVEYED ON THE GROUND UNDER MY SUPERVISION AND PREPARED ACCORDING TO THE EVIDENCE FOUND AT THE TIME OF SURVEY, AND DATA PROVIDED BY EGG RESOURCES, INC. THIS CERTIFICATION IS MADE AND LIMITED TO THOSE PERSONS OR ENTITIES SHOWN ON THE FACE OF THIS PLAT AND IS NON-TRANSFERABLE. THIS SURVEY IS CERTIFIED FOR THIS TRANSACTION ONLY.

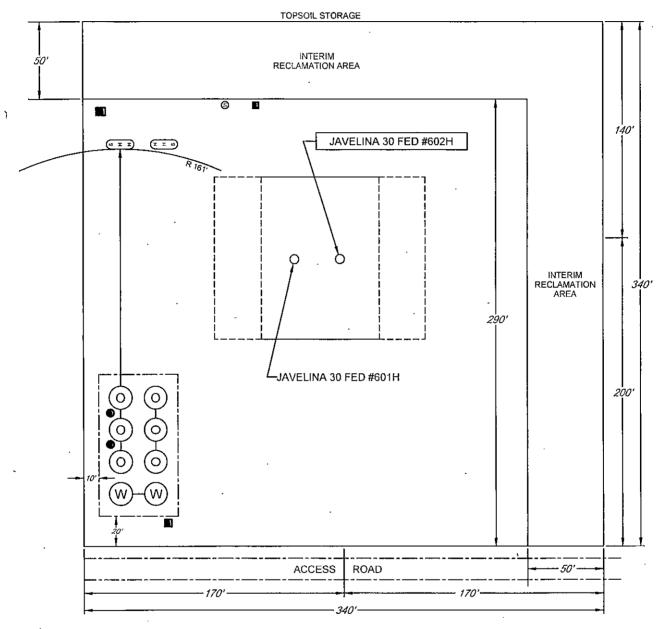


1400 EVERIMAN PARKWAY, Ste. 197 · FT. WORTH, TEXAS 76140 TELEPHONE: (817) 744-7512 · FAX (817) 744-7543 2903 NÖRTH BIG SPRING · MIDLAND, TEXAS 79705 TELEPHONE: (432) 682-1653 OR (800) 767-1653 · FAX (432) 682-1743 WWW.TOPOGRAPHIC.COM

EXHIBIT 2C RECLAMATION AND FACILITY DIAGRAM - PRODUCTION FACILITIES DIAGRAM







LEASE NAME & WELL NO.: ______ JAVELINA 30 FED #602H #602H LATITUDE ____ N 32.1000149 ____ #602H LONGITUDE ____ W 103.5147472

LEGEND K S FLARE SEPARATOR

500 BBL OIL TANK

500 BBL WATER TANK

WRU -

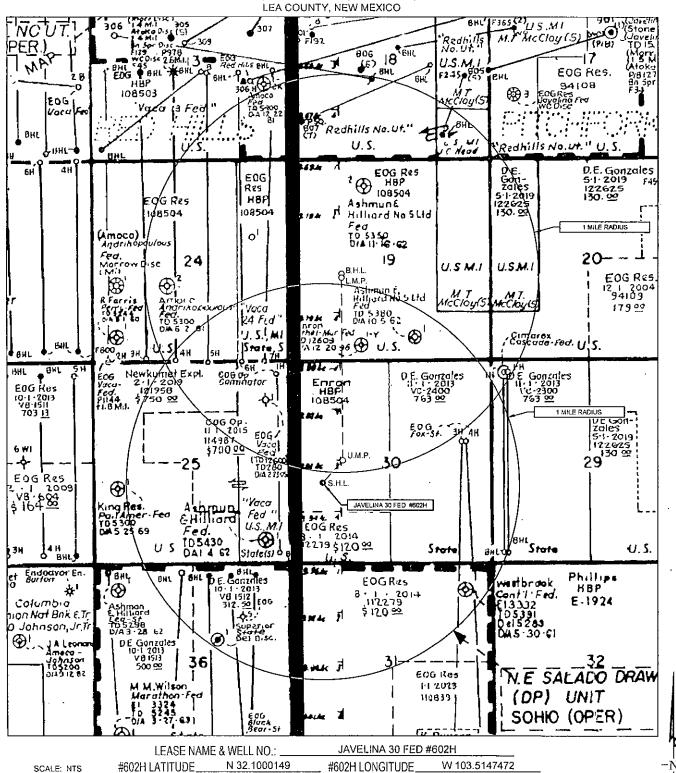
36 x 15 HEATER/ SEPARATOR ● 48 X 25 VRT

FP FLARE
OP FLARE

EXHIBIT 3

eog resources, inc.

SECTION 30, TOWNSHIP 25-S, RANGE 34-E, N.M.P.M.



ALL BEARINGS, DISTANCES, AND COORDINATE VALUES CONTAINED HEREON ARE GRID BASED UPON THE NEW MEXICO STATE PLANE COORDINATE SYSTEM, EAST ZONE OF THE NORTH AMERICAN DATUM 1927, U.S. SURVEY FEET

THIS EASEMENT/SERVITUDE LOCATION SHOWN HEREON HAS BEEN SURVEYED ON THE GROUND UNDER MY SUPERVISION AND PREPARED ACCORDING TO THE EVIDENCE FOUND AT THE TIME OF SURVEY, AND DATA PROVIDED BY EOG RESCURCES, INC. THIS CERTIFICATION IS MADE AND LIMITED TO THOSE PERSONS OR ENTITIES SHOWN ON THE FACE OF THIS PLAT AND IS NON-TRANSFERABLE. THIS SURVEY IS CERTIFIED FOR THIS TRANSACTION ONLY.



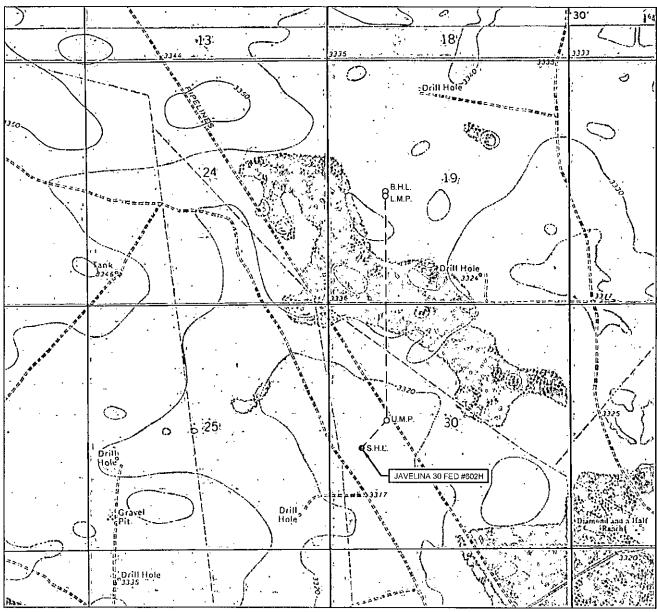
1400 EVERMAN PARKWAY, Ste. 197 • FT. WORTH, TEXAS 76140

TELEPHONE: (817) 744-7512 • FAX (817) 744-7548
2903 NORTH BIG SPRING • MIDLAND, TEXAS 79705

TELEPHONE: (432) 682-1653 OR (809) 767-1653 • FAX (432) 682-1743

VWW.TOPOGRAPHIC.COM

LOCATION & ELEVATION VERIFICATION MAP



Seog resources, inc.

 SECTION
 30
 TWP
 25-S
 RGE
 34-E
 SURVEY
 N.M.P.M.

 COUNTY
 LEA
 STATE
 NM
 ELEVATION
 3317'

 DESCRIPTION
 2140' FSL & 715' FWL

 LATITUDE
 N 32.1000149
 LONGITUDE
 W 103.5147472



THIS EASEMENT/SERVITUDE LOCATION SHOWN HEREON HAS BEEN SURVEYED ON THE GROUND UNDER MY SUPERVISION AND PREPARED ACCORDING TO THE EVIDENCE FOUND AT THE TIME OF SURVEY, AND DATA PROVIDED BY EGG RESOURCES, INC. THIS CERTIFICATION IS MADE AND LIMITED TO THOSE PERSONS OR ENTITIES SHOWN ON THE FACE OF THIS PLAT AND IS NON-TRANSFERABLE. THIS SURVEY IS CERTIFIED FOR THIS TRANSACTION ONLY.

ALL BEARINGS, DISTANCES, AND COORDINATE VALUES CONTAINED HEREON ARE GRID BASED UPON THE NEW MEXICO STATE PLANE COORDINATE SYSTEM, EAST ZONE OF THE NORTH AMERICAN DATUM 1927, U.S. SURVEY FEET.



1400 EVERMAN PARKWAY, Ste. 197 - FT. WORTH, TEXAS 76140 __TELEPHONE: (817) 744-7512 - FAX (817) 744-7548 2903 NORTH BIG SPRING - MIDLAND, TEXAS 79705 TELEPHONE: (432) 682-1653 OR (809) 767-1653 - FAX (432) 682-1743 WWW.TOPOGRAPHIC COM

