
District I 1625 N. French Dr., Hobbs, NM 88240 Phone: (575) 393-6161 Fax: (575) 393-0720 District II 811 S. First St., Artesia, NM 88210 Phone: (575) 748-1283 Fax: (575) 748-9720 District III 1000 Rio Brazos Road, Aztec, NM 87410 Phone: (505) 334-6178 Fax: (505) 334-6170 District IV 1220 S. St. Francis Dr., Sante Fe, NM 87505 Phone: (505) 476-3460 Fax: (505) 476-3462

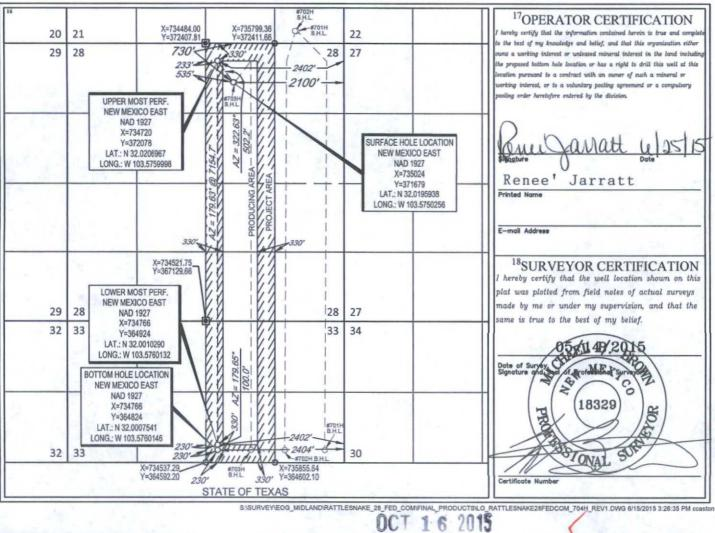
236.03

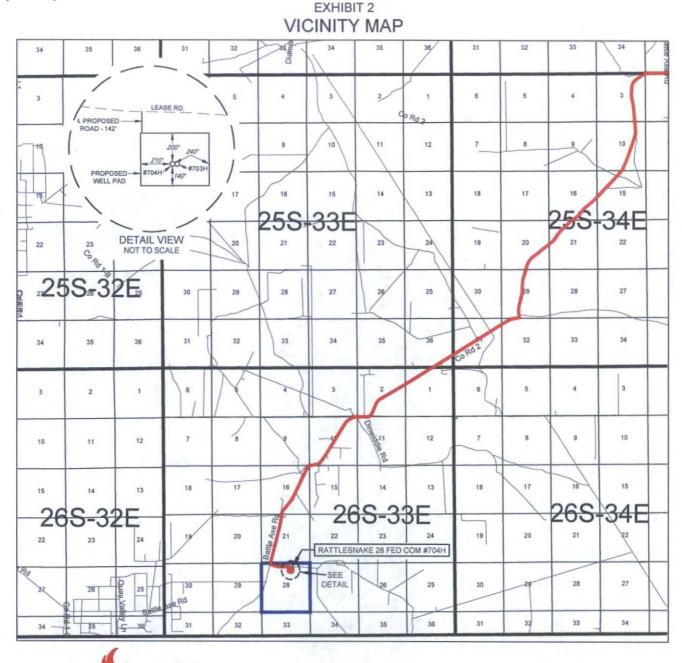
State of New Mexico Energy, Minerals & Natural Resources Department OIL CONSERVATION DIVISION 1220 South St. Francis Dr. Sante Fe, NM 87505



WELL LOCATION AND ACREAGE DEDICATION PLAT ¹API Number ²Pool Code Pool Name 30-025-42876 98097 WC-025 G-09 S263327G; Upper Wolfcamp Property Code Property Name Well Number **RATTLESNAKE 28 FED COM** #704H 3 Operator Name ⁹Elevation OGRID N EOG RESOURCES, INC. 3245' 7377 ¹⁰Surface Location Feet from the UL or lot no. North/South line East/West line Township Lot Ida Feet from the Section Range County 28 26-S 33-E 730' NORTH 2100' В EAST LEA UL or lot no. North/South lin Feet from the East/West lin Secti Township Rang Lot Id Feet from the County G 33 26-S 33-E 230' SOUTH 2404' LEA EAST 12 Dedicated Acres ¹³Joint or Infill Consolidation Code ⁵Order No

No allowable will be assigned to this completion until all interests have been consolidated or a non-standard unit has been approved by the division.





leog resources, inc.

RATTLESNAKE 28 FED COM #704H

 SECTION
 28
 TWP
 26-S
 RGE
 33-E
 SURVEY
 N.M.P.M.

 COUNTY
 LEA
 STATE
 NM

 DESCRIPTION
 730' FNL & 2100' FEL
 FEL


DISTANCE & DIRECTION

LEASE NAME & WELL NO .:

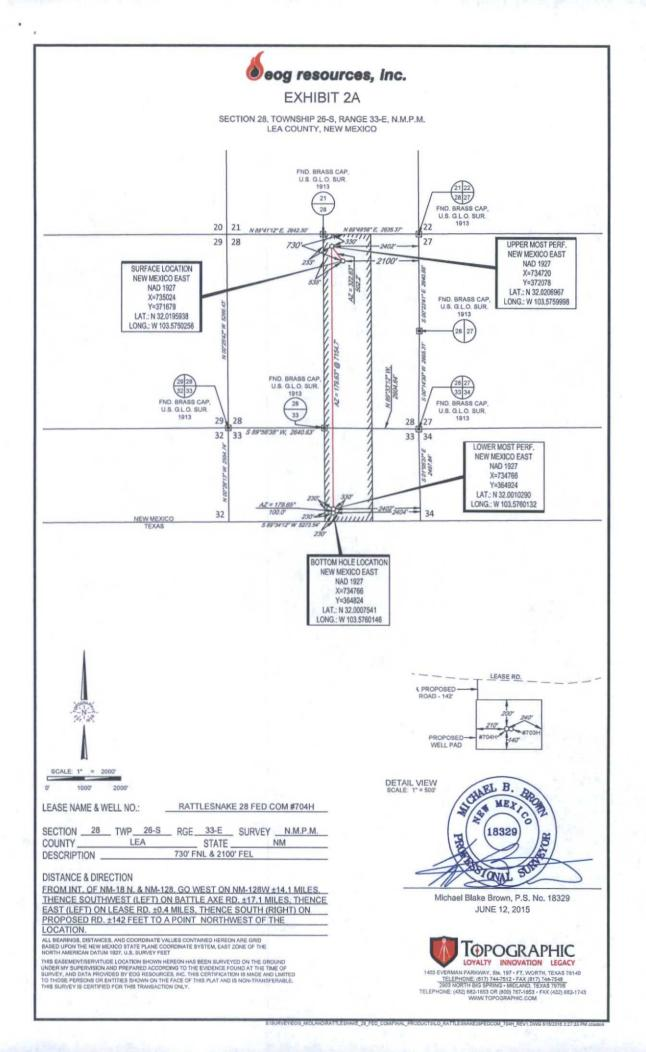
FROM INT. OF NM-18 N. & NM-128, GO WEST ON NM-128W ±14.1 MILES. THENCE SOUTHWEST (LEFT) ON BATTLE AXE RD, ±17.1 MILES, THENCE EAST (LEFT) ON LEASE RD. ±0.4 MILES, THENCE SOUTH (RIGHT) ON PROPOSED RD. ±142 FEET TO A POINT NORTHWEST OF THE LOCATION.

THIS EASEMENT/SERVITUDE LOCATION SHOWN HEREON HAS BEEN SURVEYED ON THE GROUND UNDER MY SUPERVISION AND PREPARED ACCORDING TO THE EVIDENCE FOUND AT THE TIME OF SURVEY, AND DATA PROVIDED BY EOG RESOURCES, INC. THIS CERTIFICATION IS MADE AND LIMITED TO THOSE PERSONS OR ENTITIES SHOWN ON THE FACE OF THIS PLAT AND IS NON-TRANSFERABLE. THIS SURVEY IS CERTIFIED FOR THIS TRANSACTION ONLY.

ALL BEARINGS, DISTANCES, AND COORDINATE VALUES CONTAINED HEREON ARE GRID BASED UPON THE NEW MEXICO STATE PLANE COORDINATE SYSTEM, EAST ZONE OF THE NORTH AMERICAN DATUM 1927, U.S. SURVEY FEET.



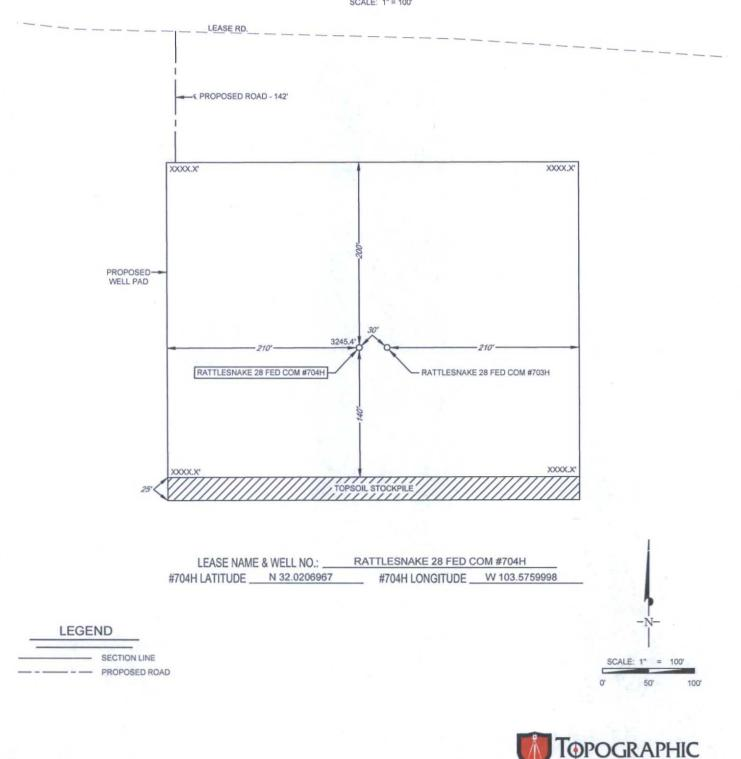
1400 EVERMAN PARKWAY, Site. 197 - FT. WORTH, TEXAS 76140 TELEPHONE: (617) 744-7514 2903 NORTH BIG SPRING - MIDLAND, TEXAS 78705 TELEPHONE: (432) 682-1633 OR (800) 767-1653 - FAX (432) 682-1743 WWW TOPOGRAPHIC.COM



.



SECTION 28, TOWNSHIP 26-S, RANGE 33-E, N.M.P.M. LEA COUNTY, NEW MEXICO 3.51 ACRE SITE DETAIL VIEW SCALE: 1" = 100'



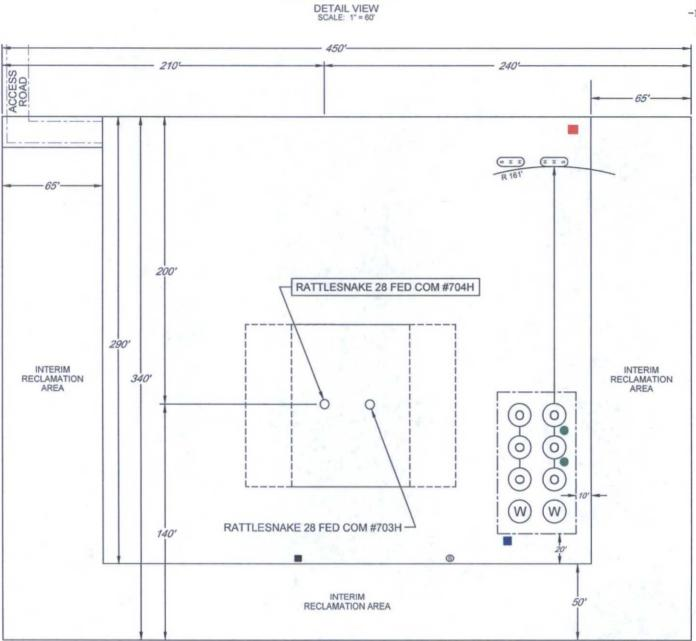
ALL BEARINGS, DISTANCES, AND COORDINATE VALUES CONTAINED HEREON ARE GRID BASED UPON THE NEW MEXICO STATE PLANE COORDINATE SYSTEM, EAST ZONE OF THE NORTH AMERICAN DATUM 1927, U.S. SURVEY FEET

THIS PROPOSED PAD SITE LOCATION SHOWN HEREON HAS BEEN SURVEYED ON THE GROUND UNDER MY SUPERVISION AND PREPARED ACCORDING TO THE EVIDENCE FOUND AT THE TIME OF SURVEY, AND DATA PROVIDED BY EOG RESOURCES, INC. THIS CERTIFICATION IS MADE AND LIMITED TO THOSE PERSONS OF ENTITIES SHOWN ON THE FACE OF THIS PLAT AND IS NON-TRANSFERABLE. THIS SURVEY IS CERTIFIED FOR THIS TRANSACTION ONLY.

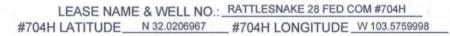
EXHIBIT 2C

RECLAMATION AND FACILITY DIAGRAM - PRODUCTION FACILITIES DIAGRAM

SECTION 28, TOWNSHIP 26-S, RANGE 33-E, N.M.P.M. LEA COUNTY, NEW MEXICO

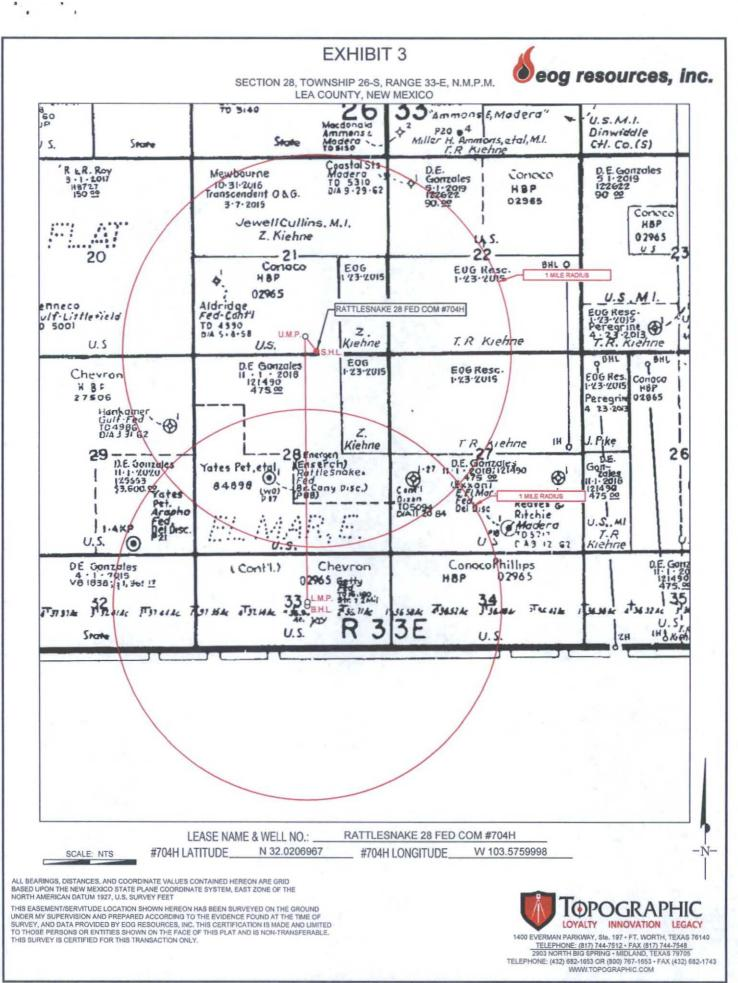


TOPSOIL STORAGE

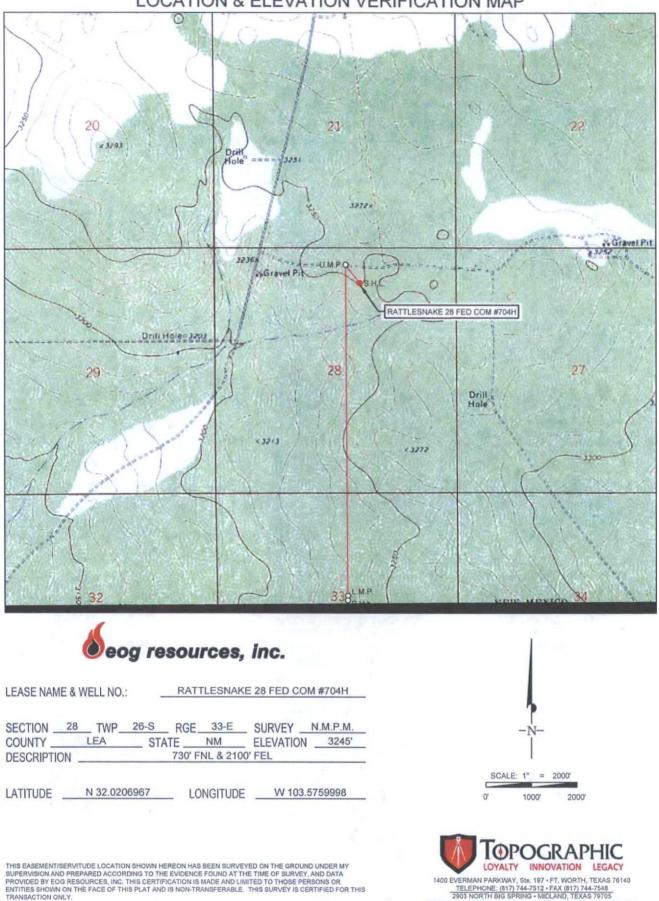




.



DUCTSILO_RATTLESNAKE28P



LOCATION & ELEVATION VERIFICATION MAP

TRANSACTION ONLY ALL BEARINGS, DISTANCES, AND COORDINATE VALUES CONTAINED HEREON ARE GRID BASED UPON THE NEW MEXICO STATE PLANE COORDINATE SYSTEM, EAST ZONE OF THE NORTH AMERICAN DATUM 1927, U.S. SURVEY FEET.

TELEPHONE: (432) 682-1653 OR (600) 767-1653 - FAX (432) 682-1743 WWW.TOPOGRAPHIC.COM

