DISTRICT I' 1625 N. French Dr., Hobbs, NM 88240 Phone: (575) 393-6161 Fax: (575) 393-0720

DISTRICT II 811 S. First St., Artesia, NM 88210 Phone: (575) 748-1283 Pax: (575) 748-9720

DISTRICT III 1000 Rio Brazos Rd., Aztec, NM 87410 Phone: (505) 334-6178 Fax: (505) 334-6170

DISTRICT IV 1220 S. St. Francis Dr., Santa Fe. NM 87505 Phone: (505) 476-3460 Fax: (505) 476-3462

ALT!

State of New Mexico

Energy, Minerals & Natural Resources Department

OIL CONSERVATION DIVISION 1220 South St. Frances Dr. Santa Fe, NM 87505

HOBBS OCD

Revised August 1, 2011 Submit one copy to appropriate District Office

NOV 2 3 2015

☐ AMENDED REPORT

Form C-102

## RECEIVED WELL LOCATION AND ACREAGE DEDICATION PLAT

30-025- 429	959 37570	)	Leai Bone	_	
702802		Property Name LEA UNIT			
240974	LEGAC	Operator Name CY RESERVES OPE	ERATING LP		Elevation 3663'

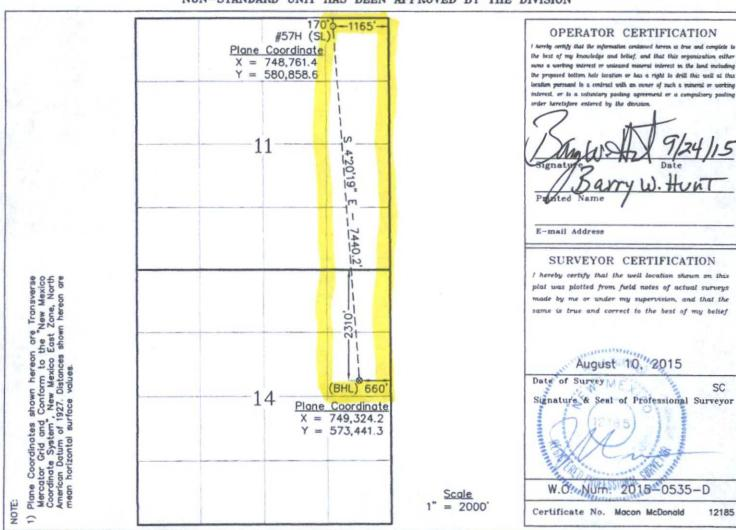
#### Surface Location

UL or lot No.	Section	Township	Range	Lot Idn	Feet from the	North/South line	Feet from the	East/West line	County
Α	11	20 S	34 E		170	NORTH	1165	EAST	LEA

### Bottom Hole Location If Different From Surface

UL or lot No.	Section	Township	Range	Lot Idn	Feet from the	North/South line	Feet from the	East/West line	County
Н	14	20 S	34 E		2310	NORTH	660	EAST	LEA
Dedicated Acres	Joint or	Infill Co	nsolidation	Code Or	der No.				-
240									

NO ALLOWABLE WILL BE ASSIGNED TO THIS COMPLETION UNTIL ALL INTERESTS HAVE BEEN CONSOLIDATED OR A NON-STANDARD UNIT HAS BEEN APPROVED BY THE DIVISION



NOV 3 0 2015

12185

SECTION 11, TOWNSHIP 20 SOUTH, RANGE 34 EAST, N.M.P.M. LEA COUNTY **NEW MEXICO** LEA UNIT #57H Gr. El. 3663.2' Lat. 32'35'39.44" N Long. 103'31'32.24" W (NAD '27) 2 3665.6 3665.5' 1050 Section Line 11 170 55 575 393 L.F. OF EXISTING ROAD NEW ACCESS ROAD ACCESS F Proposed Well Pad 450 919 L.F. TOTAL OF ACCESS ROAD "E.A. Boundary" 3662.6 3660.4 1050 - Denotes 15' Topsoil Stockpile

200

## DRIVING DIRECTIONS

FROM THE INTERSECTION OF STATE HIGHWAY 18 AND U.S. HIGHWAY 62-180 IN HOBBS, NEW MEXICO, GO WEST AND SOUTHWEST ON U.S. HIGHWAY 62-180 23.6 MILES TO MARATHON ROAD / CO. RD. 27-A ON SOUTH (LEFT) SIDE OF THE HIGHWAY. THEN GO SOUTH 3.2 MILES TO A LEASE ROAD ON THE WEST (RIGHT) SIDE OF THE ROAD, THEN GO WEST ON LEASE ROAD 0.7 MILE TO A LEASE ROAD ON THE NORTH (RIGHT) SIDE OF ROAD. GO NORTH AND NORTHEAST 0.4 MILE TO A POINT APPROXIMATELY 300 FEET WEST OF THE PROPOSED LOCATION.



SURVEYORS - ENGINEERS - PLANNERS FIRM REGISTRATION NUMBER: 100682-00 110 W. LOUISIANA AVE., SUITE 110 MIDLAND, TEXAS 79701 (432) 687-0865 - FAX (432)687-0868

# LEGACY RESERVES OPERATING LP

Graphic Scale in Feet

200

0

HHHHH

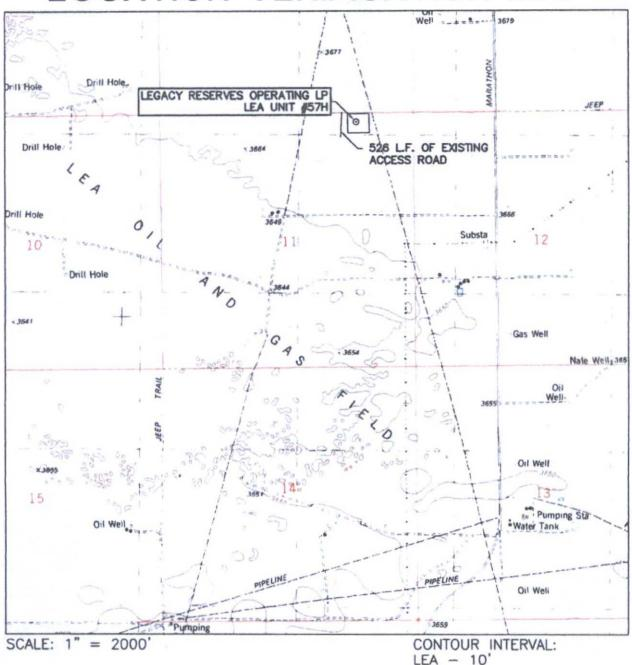
400

## LEA UNIT \*57H

Located 170' FNL & 1165' FEL, Section 11 Township 20 South, Range 34 East, N.M.P.M. Lea County, New Mexico

Drawn By: SC	Date: August 25, 2016
Scale: 1" = 200'	Field Book: 599 / 50-51
Revision Date: 9-16-2015	Quadrangle: Lea
W.O. No: 2015-0535	Dwg. No.: 2015-0535-D2

# LOCATION VERIFICATION MAP



SEC.	11	TWP.	20-S	RGE.	34-E

SURVEY N.M.P.M.

COUNTY LEA

DESCRIPTION 170' FNL & 1165' FEL

ELEVATION 3663'

OPERATOR LEGACY RESERVES OPERATING LP


LEASE LEA UNIT

U.S.G.S. TOPOGRAPHIC MAP LEA



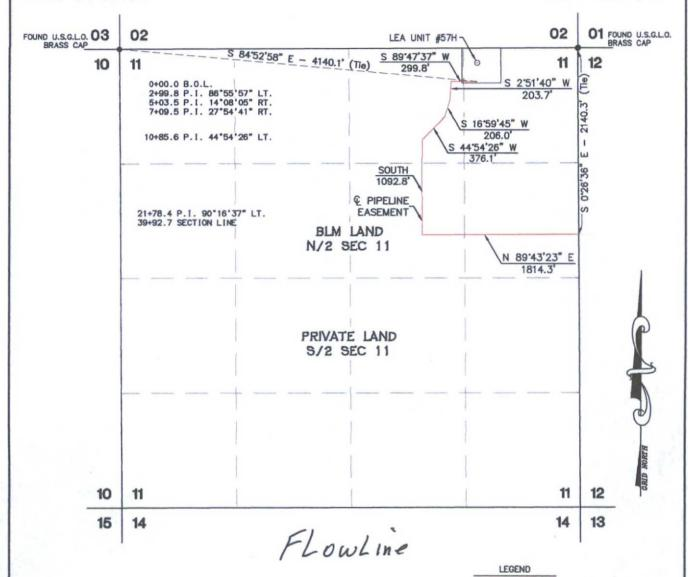


SURVEYORS - ENGINEERS - PLANNERS FIRM REGISTRATION NUMBER: 100682-00 110 W. LOUISIANA AVE., SUITE 110 MIDLAND, TEXAS 79701 (432) 687-0865 - FAX (432)687-0868



Exhib, TE





## LEGAL DESCRIPTION

A STRIP OF LAND BEING 50 FEET WIDE, 3992.7 FEET OR 0.756 MILES IN LENGTH AND BEING 25.0 FEET RIGHT AND 25.0 FEET LEFT OF THE ABOVE PLATTED CENTERLINE.

NOTE: The above platted centerline was created using data as provided by client and/or client's representative and has not been staked on the ground or in the field.



SURVEYORS - ENGINEERS - PLANNERS 110 W. LOUISIANA AVE., SUITE 110 MIDLAND, TEXAS 79701 (432) 687-0865 - FAX (432)687-0868 DENOTES FOUND MONUMENT (AS DESCRIBED)
 DENOTES PIPELINE

1000 0 1000 2000

Graphic Scale in Feet

# LEGACY RESERVES OPERATING LP

A PIPELINE EASEMENT LOCATED ON BLM LAND IN SECTION 11 TOWNSHIP 20 SOUTH, RANGE 34 EAST, N.M.P.M., LEA COUNTY, NEW MEXICO

Survey Date: N/A	Sheet 1 of 1 Sheets
W.O. Number: 2015-0535	Drawn By: SC
Date: 9-16-2015 2015-09	535-D4.DWG   Scale: 1" = 1000'

SECTION 12, TOWNSHIP 20 SOUTH, RANGE 34 EAST, N.M.P.M. LEA COUNTY **NEW MEXICO** 01 06 FOUND U.S.G.L.O. 02 BRASS CAP 01 12 07 12 11 5.52.51" BLM LAND m 1 1 N/2 SEC 12 2101.3 (Tie) © PIPELINE 42+39.1 E.O.L. 41+90.1 P.I. 88\*06'08" LT. 39+92.7 SECTION LINE EASEMENT N 1'37'15" E 49.0 N 89'43'23" E 197.4 3140.2" ш 0.26'36" PRIVATE LAND S/2 SEC 12 S 07 12 12 11 FOUND U.S.G.L.O. BRASS CAP 13 18 13 LEGEND DENOTES FOUND MONUMENT (AS DESCRIBED) - DENOTES PIPELINE LEGAL DESCRIPTION A STRIP OF LAND BEING 50 FEET WIDE, 246.4 FEET OR 0.047 MILES IN LENGTH AND BEING 25.0 FEET RIGHT AND 25.0 FEET LEFT OF THE ABOVE PLATTED 1000 1000 2000 BBBBB Graphic Scale in Feet CENTERLINE. LEGACY RESERVES OPERATING LP NOTE: The above platted centerline was created A PIPELINE EASEMENT LOCATED ON using data as provided by client and/or client's representative and has not been staked on the BLM LAND IN SECTION 12 ground or in the field. TOWNSHIP 20 SOUTH, RANGE 34 EAST, N.M.P.M., LEA COUNTY, NEW MEXICO SURVEYORS - ENGINEERS - PLANNERS 110 W. LOUISIANA AVE., SUITE 110 Survey Date: N/A Sheet 1 of 1 Sheets MIDLAND, TEXAS 79701 (432) 687-0865 - FAX (432)687-0868

Drawn By: SC

Date: 9-16-2015 | 2015-0535-D5.DWG | Scale: 1" = 1000'

W.O. Number: 2015-0535

WEST COMPANY

Land Surveyors # Civil Engineers

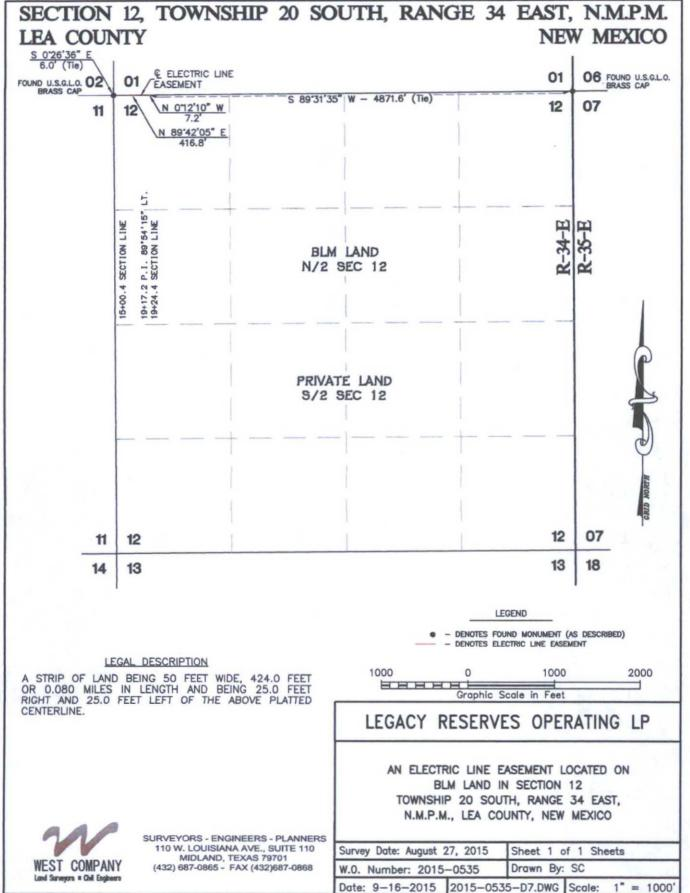
SECTION 11, TOWNSHIP 20 SOUTH, RANGE 34 EAST, N.M.P.M. LEA COUNTY **NEW MEXICO** € ELECTRIC LINE 02 FOUND U.S.G.L.O. 03 O1 FOUND U.S.G.L.O. BRASS CAP 02 EASEMENT S 87'46'09" E - 3949.6' (Tie) 12 11 11 10 N 0'30'46" LEA UNIT #57H N 89'42'05' R BEGIN SURVEY P. I. 90\*12'51\* SECTION LINE BLM LAND N/2 SEC 11 0 00 5+00.4 0+00 PRIVATE LAND S/2 SEC 11 11 12 11 10 14 13 15 14 LEGEND - DENOTES PROPOSED WELL LOCATION - DENOTES FOUND MONUMENT (AS DESCRIBED)
- DENOTES ELECTRIC LINE EASEMENT LEGAL DESCRIPTION 1000 0 1000 2000 A STRIP OF LAND BEING 50 FEET WIDE, 1500.4 FEET OR 0.284 MILES IN LENGTH AND BEING 25.0 FEET RIGHT AND 25.0 FEET LEFT OF THE ABOVE PLATTED CENTERLINE. BBBBB Graphic Scale in Feet LEGACY RESERVES OPERATING LP AN ELECTRIC LINE EASEMENT LOCATED ON BLM LAND IN SECTION 11 TOWNSHIP 20 SOUTH, RANGE 34 EAST, N.M.P.M., LEA COUNTY, NEW MEXICO

WEST COMPANY Land Surveyors # Chil Engineers

SURVEYORS - ENGINEERS - PLANNERS 110 W. LOUISIANA AVE., SUITE 110 MIDLAND, TEXAS 79701 (432) 687-0865 - FAX (432)687-0868

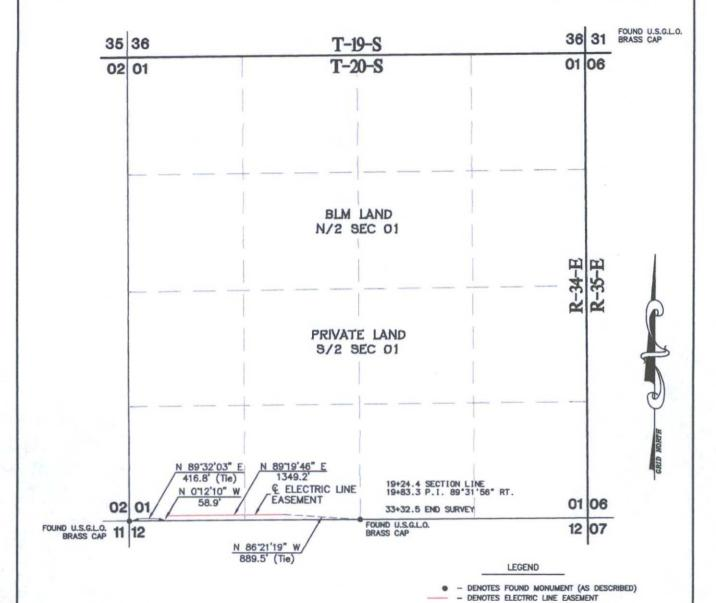
Survey Date: August	27, 2015	Sheet 1 c	of 1 :	Sheets	
W.O. Number: 2015	-0535	Drawn By:	SC		
Date: 9-16-2015	2015-053	5-D6.DWG	Scale	e: 1" :	= 1000'

Ex. F



EX.F





LEGAL DESCRIPTION

A STRIP OF LAND BEING 50 FEET WIDE, 1408.1 FEET OR 0.267 MILES IN LENGTH AND BEING 25.0 FEET RIGHT AND 25.0 FEET LEFT OF THE ABOVE PLATTED CENTERLINE.



# LEGACY RESERVES OPERATING LP

AN ELECTRIC LINE EASEMENT LOCATED ON PRIVATE LAND IN SECTION 01
TOWNSHIP 20 SOUTH, RANGE 34 EAST, N.M.P.M., LEA COUNTY, NEW MEXICO



SURVEYORS - ENGINEERS - PLANNERS 110 W. LOUISIANA AVE., SUITE 110 MIDLAND, TEXAS 79701 (432) 687-0865 - FAX (432)687-0868

Survey Date: August 2	7, 2015	Sheet 1 c	of 1 Sh	eets	
W.O. Number: 2015-		Drawn By:			
Date: 9-16-2015	2015-053	5-D8.DWG	Scale:	1" =	1000'