<u>District I</u> 1625 N. French Dr., Hobbs, NM 88240 Phone: (575) 393-6161 Fax: (575) 393-0720 811 S. First St., Artesia, NM 88210 Phone: (575) 748-1283 Fax: (575) 748-9720 District III 1000 Rio Brazos Road, Aztec, NM 87410 Phone: (505) 334-6178 Fax: (505) 334-6170

State of New Mexico

Energy, Minerals & Natural Resources
HOBBS OCD Submit one copy to appropriate

FORM C-102

District Office

OIL CONSERVATION DIVISION
FEB 2 9 2016

AMENDED REPORT

1220 S. St. Francis Dr., Sante Fe, NM 87505 Phone: (505) 476-3460 Fax: (505) 476-3462					FD U	AMENDED REPOR					
		W	ÆLL LO	CATION	N AND ACRI	EAGE DEDIC	RECEIV ATION PLA				
	¹ API Number		1	² Pool Code		³ Pool Name					
30 - 025- 43		092	9809	7	We	-025 G-09 S2	pper Wolfc	amp			
⁴ Property Code			<u> </u>	⁶ Well Number							
315282			i	#708H							
OGRID No.				⁹ Elevation							
7377		EOG RESOURCES, INC.							3261'		
"					¹⁰ Surface Lo	cation					
UL or lot no.	Section	Township	Range	Lot Idn	Feet from the	North/South line	Feet from the	East/West I	ine County		
0	21	26-S	33-E	-	370'	SOUTH	1669'	EAST	LEA		
	***************************************	*		,			*				
UL or lot no.	Section	Township	Range	Lot Idn	Feet from the	North/South line	Feet from the	East/West	line County		
В	21	26-S	33-E	-	230'	NORTH	1993'	EAST	LEA		
¹² Dedicated Acres 160.00	¹³ Joint or	Infill 14Co	nsolidation Code	e ¹⁵ Orde	r No.						

No allowable will be assigned to this completion until all interests have been consolidated or a non-standard unit has been approved by the division. X=734442.38 X=735762.11


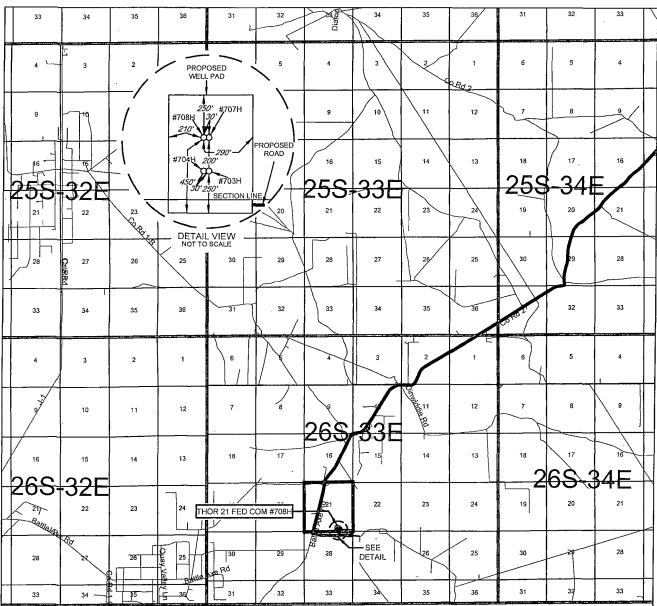


EXHIBIT 2 VICINITY MAP



Seog resources, Inc.

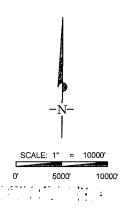
LEASE NAME & W	ELL NO.:		THOR 21 FED COM #708H					
SECTION 21								
COUNTY	LEA		SIAIL	<u> </u>	IM			
DESCRIPTION _		370' F	370' FSL & 1669' FEL					

DISTANCE & DIRECTION

FROM INT. OF NM-18 N, & NM-128, GO WEST ON NM-128 FOR ±14.0 MILES, THENCE TURN SOUTH (LEFT) ON TO BATTLE AXE RD. FOR ±17.1 MILES. THENCE TURN EAST (LEFT) ON TO A LEASE RD. FOR ±0.8 MILES, THENCE NORTH (LEFT) ON TO A PROPOSED RD. FOR ±0.1 MILES THEN WEST (LEFT) ON TO A PROPOSED ROAD TO A POINT ±300 FEET SOUTHEAST OF THIS LOCATION.

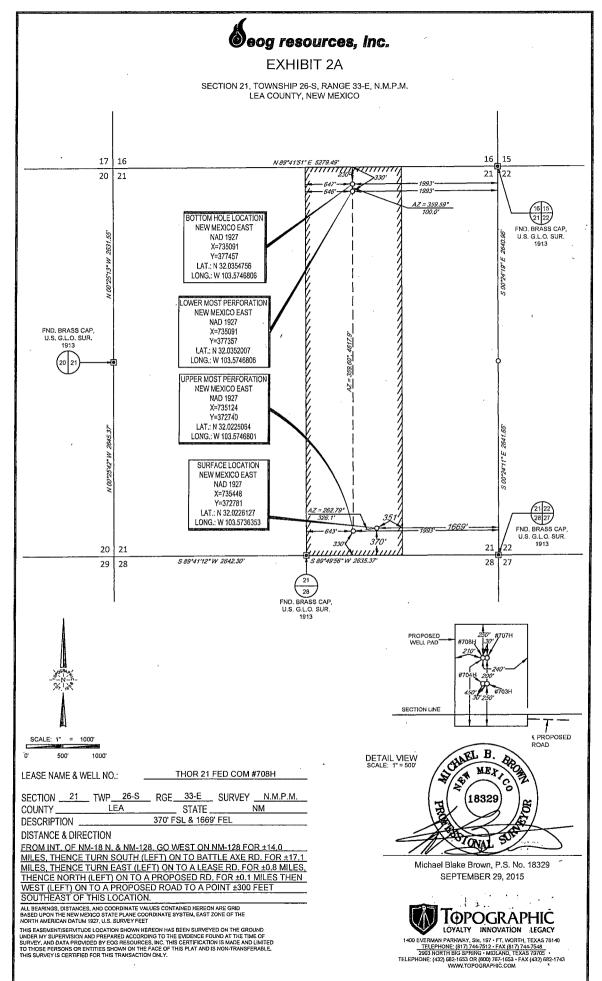
THIS EASEMENT/SERVITUDE LOCATION SHOWN HEREON HAS BEEN SURVEYED ON THE GROUND UNDER MY SUPERVISION AND PREPARED ACCORDING TO THE EVIDENCE FOUND AT THE TIME OF SURVEY, AND DATA PROVIDED BY EOG RESOURCES, INC. THIS CERTIFICATION IS MADE AND LIMITED TO THOSE PERSONS OR ENTITIES SHOWN ON THE FACE OF THIS PLAT AND IS NON-TRANSFERABLE. THIS SURVEY IS CERTIFIED FOR THIS TRANSACTION ONLY.

ALL BEARINGS, DISTANCES, AND COORDINATE VALUES CONTAINED HEREON ARE GRID BASED UPON THE NEW MEXICO STATE PLANE COORDINATE SYSTEM, EAST ZONE OF THE NORTH AMERICAN DATUM 1927, U.S. SURVEY FEET.





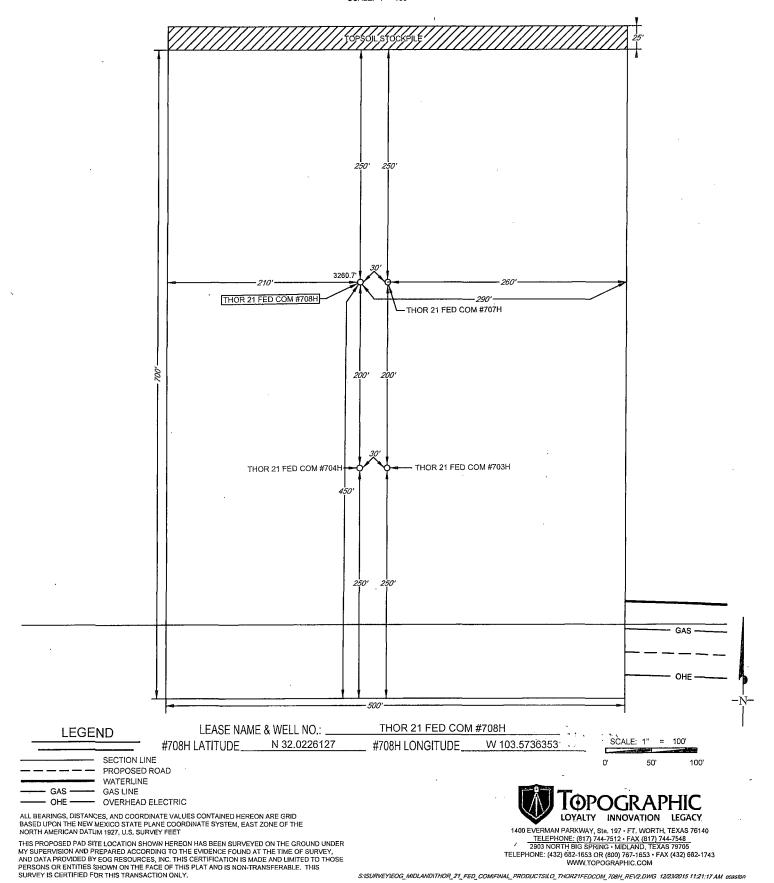
1400 EVERMAN PARKWAY, Ste. 197 • FT. WORTH, TEXAS 76140 TELEPHONE: (817) 744-7512 • FAX (817) 744-7548 2903 NORTH BIG SPRING • MIDLAND, TEXAS 79705 TELEPHONE: (432) 682-1653 OR (800) 767-1653 • FAX (432) 682-1743 WWW.TOPOGRAPHIC.COM





SECTION 21, TOWNSHIP 26-S, RANGE 33-E, N.M.P.M. LEA COUNTY, NEW MEXICO

DETAIL VIEW SCALE: 1" = 100"



S:ISURVEYIEOG_MIDLANDITHOR_21_FED_COMIFINAL_PRODUCTSILO_THOR21FED.COM_708H_REV2.DWG 12/23/2015 11:21:17 AM ccaston

SECTION 21, TOWNSHIP 26-S, RANGE 33-E, N.M.P.M. LEA COUNTY, NEW MEXICO DETAIL VIEW SCALE: " = 60"

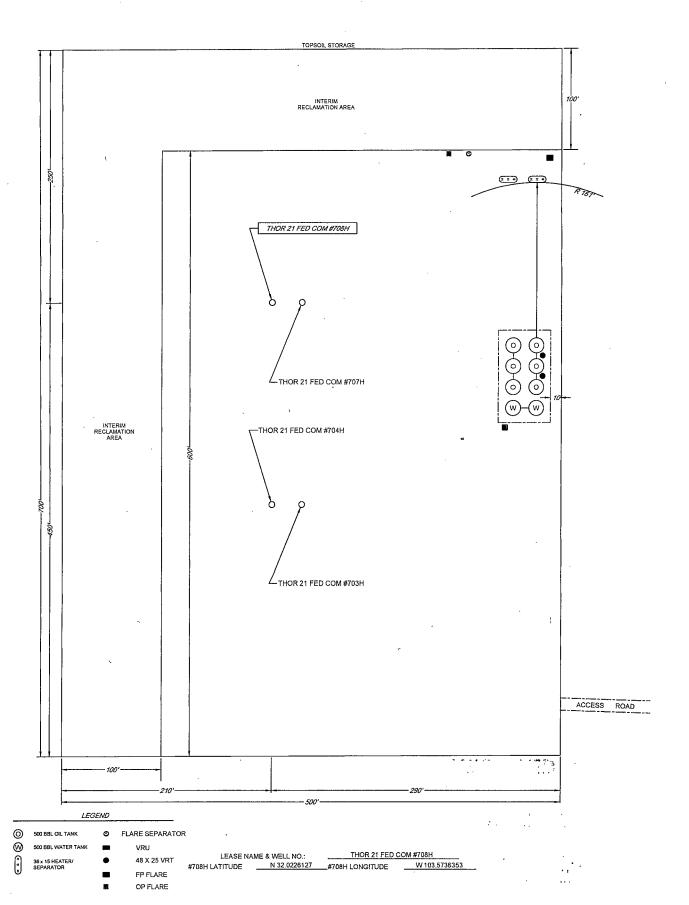
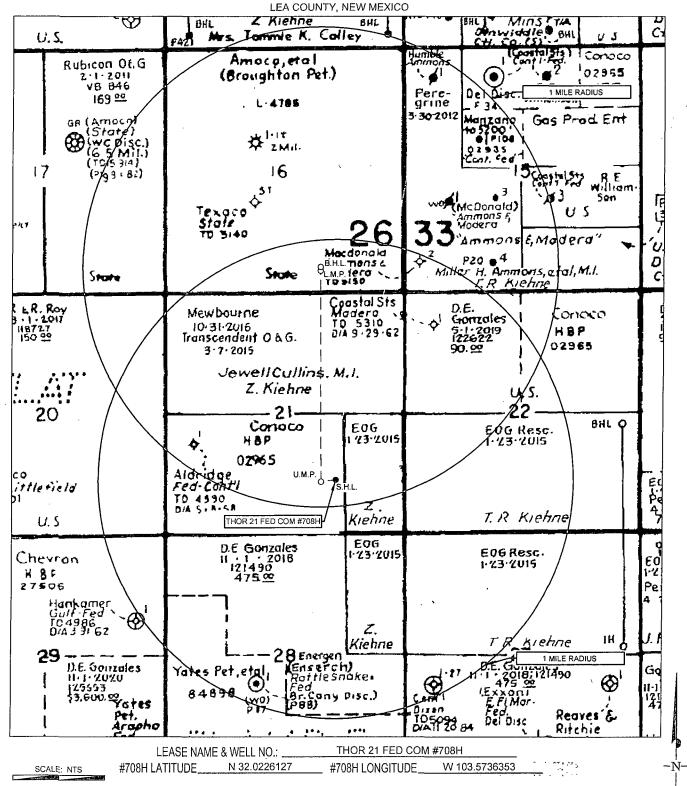


EXHIBIT 3

SECTION 21, TOWNSHIP 26-S, RANGE 33-E, N.M.P.M.





ALL BEARINGS, DISTANCES, AND COORDINATE VALUES CONTAINED HEREON ARE GRID BASED UPON THE NEW MEXICO STATE PLANE COORDINATE SYSTEM, EAST ZONE OF THE NORTH AMERICAN DATUM 1927, U.S. SURVEY FEET

THIS EASEMENT/SERVITUDE LOCATION SHOWN HEREON HAS BEEN SURVEYED ON THE GROUND UNDER MY SUPERVISION, AND PREPARED ACCORDING TO THE EVIDENCE FOUND AT THE TIME OF SURVEY, AND DATA PROVIDED BY EOG RESOURCES, INC. THIS CERTIFICATION IS MADE AND LIMITED TO THOSE PERSONS OR ENTITIES SHOWN ON THE FACE OF THIS PLAT AND IS NON-TRANSFERABLE. THIS SURVEY IS CERTIFIED FOR THIS TRANSACTION ONLY.



1400 EVERMAN PARKWAY, Ste. 197 • FT. WORTH, TEXAS 76140

TELEPHONE: (817) 744-7512 • FAX (817) 744-7548

2903 NORTH BIG SPRING • MIDLAND, TEXAS 79705

TELEPHONE: (432) 682-1533 OR (800) 767-1653 • FAX (432) 682-1743

WWW.TOPOGRAPHIC.COM

LOCATION & ELEVATION VERIFICATION MAP



eog resources, Inc.

 SECTION
 21
 TWP
 26-S
 RGE
 33-E
 SURVEY
 N.M.P.M.


 COUNTY
 LEA
 STATE
 NM
 ELEVATION
 3261'

 DESCRIPTION
 370' FSL & 1669' FEL

 LATITUDE
 N 32.0226127
 LONGITUDE
 W 103.5736353

THIS EASEMENT/SERVITUDE LOCATION SHOWN HEREON HAS BEEN SURVEYED ON THE GROUND UNDER MY SUPERVISION AND PREPARED ACCORDING TO THE EVIDENCE FOUND AT THE TIME OF SURVEY, AND DATA PROVIDED BY EOG RESOURCES, INC. THIS CERTIFICATION IS MADE AND LIMITED TO THOSE PERSONS OR ENTITIES SHOWN ON THE FACE OF THIS PLAT AND IS NON-TRANSFERABLE. THIS SURVEY IS CERTIFIED FOR THIS TRANSACTION ONLY.

ALL BEARINGS, DISTANCES, AND COORDINATE VALUES CONTAINED HEREON ARE GRID BASED UPON THE NEW MEXICO STATE PLANE COORDINATE SYSTEM, EAST ZONE OF THE NORTH AMERICAN DATUM 1927, U.S. SURVEY FEET.





1400 EVERMAN PARKWAY, Ste. 197 • FT. WORTH, TEXAS 76140

TELEPHONE: (817) 744-7512 • FAX, (817) 744-7548

2903 NORTH BIG SPRING • MIDLAND, TEXAS 79705

TELEPHONE: (432) 682-1653 OR (800) 767-1653 • FAX, (432) 682-1743

WWW.TOPOGRAPHIC.COM

