District I 1625 N. French Dr., Hobbs, NM 88240 Phone: (575) 393-6161 Fax: (575) 393-0720 District II 811 S. First St., Artesia, NM 88210 Phone: (575) 748-1283 Fax: (575) 748-9720 District III 1000 Rio Brazos Road, Aztec, NM 87410 Phone: (505) 334-6178 Fax: (505) 334-6170 District IV 1220 S. St. Francis Dr., Santa Fe, NM 87505

Phone: (505) 476-3460 Fax: (505) 476-3462

State of New Mexico

Energy, Minerals & Natural Resources Department OIL CONSERVATION DIVISION

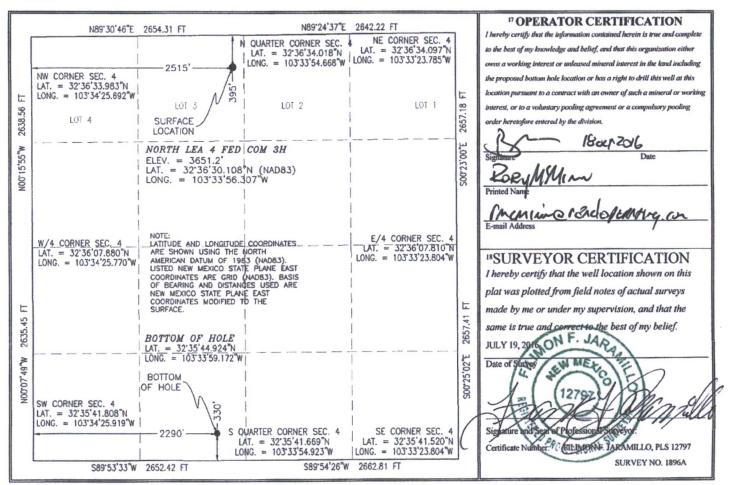
1220 South St. Francis Dr. HOBBS OCD AMENDED REPORT

Form C-102 Revised August 1, 2011 Submit one copy to appropriate

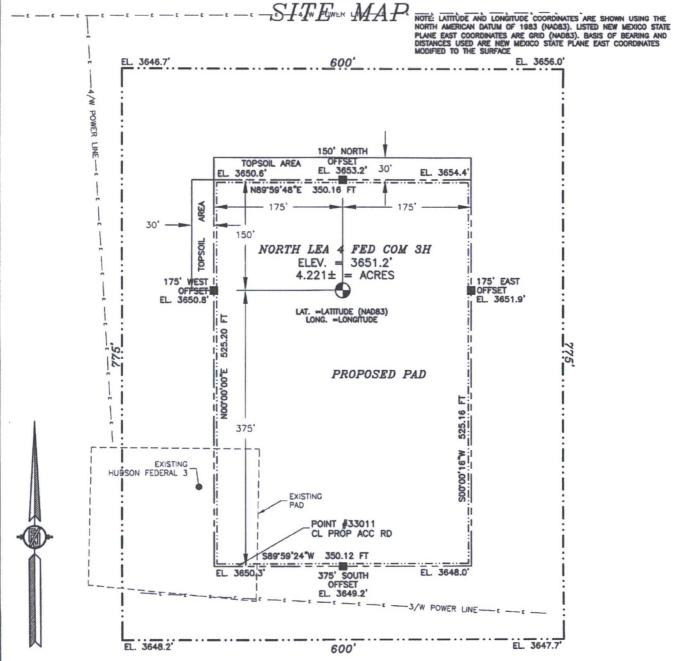
DEC 1 9 2016

WELL LOCATION AND ACREAGE DEDICATION PLAT										
¹ API Number				² Pool Code		Pool Name				
70-025-43505				5046	9461 RUAIL HOSE: BODE				SPAINE, SOUT	
⁴ Property Code			⁵ Property Name						⁶ Well Number	
713	NORTH LEA 4 FED COM							3Н		
⁷ OGRID No.			8 Operator Name						⁹ Elevation	
18917		READ & STEVENS, INC.							3651.2	
¹⁰ Surface Location										
UL or lot no.	Section	Township	Range	Lot Idn	Feet from the	North/South line	Feet from the	East/West line		County
3 4	4	20 S	34 E	3	395	NORTH	2515	WEST		LEA
11 Bottom Hole Location If Different From Surface										
UL or lot no.	Section	Township	Range	Lot Idn	Feet from the	North/South line	Feet from the	East/West line		County
N	4	20 S	34 E		330	SOUTH	2290	WEST		LEA
12 Dedicated Acres 13 Joint or Infill 14 Consolidation Code 15 Order No.										
160.44										

No allowable will be assigned to this completion until all interests have been consolidated or a non-standard unit has been approved by the division.







SCALE 1" = 120'
DIRECTIONS TO LOCATION
FROM MILE MARKER #78 ON HWY 62-180 GO EAST APPROX

FROM MILE MARKER \$78 ON HWY 62-180 GO EAST APPROX 0.2 OF A MILE TO LEASE ROAD ON RIGHT (SOUTH) TURN SOUTH GO APPROX. 0.42 OF A MILE ROAD TURNS RIGHT (WEST) TURN WEST GO APPROX. 0.17 OF A MILE TO ROAD LATH ON RIGHT (NORTH) FOLLOW ROAD LATHS WITH RED & WHITE FLAGGING NORTH APPROX. 0.1 MILES TO LOCATION

READ & STEVENS, INC.

NORTH LEA 4 FED COM 3H

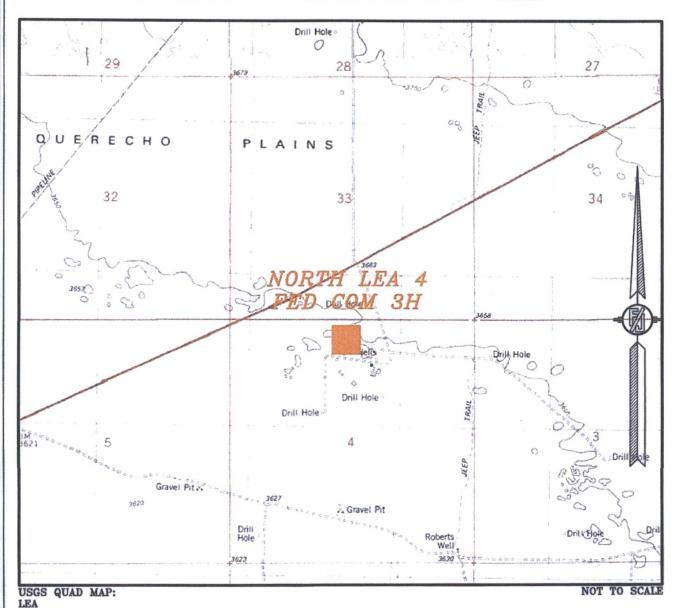
LOCATED 395 FT. FROM THE NORTH LINE
AND 2515 FT. FROM THE WEST LINE OF
SECTION 4, TOWNSHIP 20 SOUTH,
RANGE 34 EAST, N.M.P.M.
LEA COUNTY, STATE OF NEW MEXICO

JULY 18, 2016

SURVEY NO. 1896A

MADRON SURVEYING, INC. 301 SOUTH CARLSBAD, NEW MEXICO

SECTION 4, TOWNSHIP 20 SOUTH, RANGE 34 EAST, N.M.P.M. LEA COUNTY, STATE OF NEW MEXICO LOCATION VERIFICATION MAP



READ & STEVENS, INC.

NORTH LEA 4 FED COM 3H

LOCATED 395 FT. FROM THE NORTH LINE

AND 2515 FT. FROM THE WEST LINE OF

SECTION 4, TOWNSHIP 20 SOUTH,

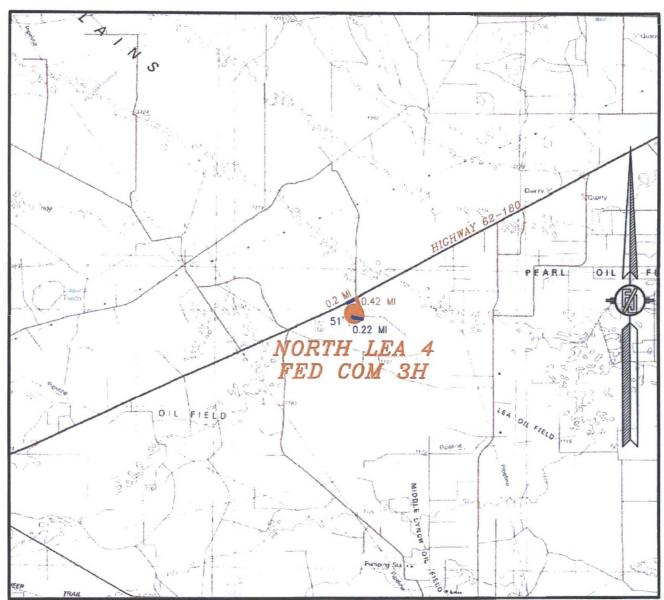
RANGE 34 EAST, N.M.P.M.

LEA COUNTY, STATE OF NEW MEXICO

JULY 18, 2016

SURVEY NO. 1896A
MADRON SURVEYING, INC. 301 SOUTH CANAL CARLSBAD, NEW MEXICO

SECTION 4, TOWNSHIP 20 SOUTH, RANGE 34 EAST, N.M.P.M. LEA COUNTY, STATE OF NEW MEXICO VICINITY MAP



DISTANCES IN MILES

NOT TO SCALE

DIRECTIONS TO LOCATION
FROM MILE MARKER #78 ON HWY 62-180 GO EAST APPROX 0.2 OF
A MILE TO LEASE ROAD ON RIGHT (SOUTH) TURN SOUTH GO APPROX.
0.42 OF A MILE ROAD TURNS RIGHT (WEST) TURN WEST GO APPROX.
0.22 OF A MILE TO ROAD LATH ON RIGHT (NORTH) FOLLOW ROAD
LATHS WITH RED & WHITE FLAGGING NORTH APPROX. 51' TO THE
SOUTHWEST PAD CORNER FOR THIS LOCATION.

READ & STEVENS, INC.

NORTH LEA 4 FED COM 3H

LOCATED 395 FT. FROM THE NORTH LINE
AND 2515 FT. FROM THE WEST LINE OF
SECTION 4, TOWNSHIP 20 SOUTH,
RANGE 34 EAST, N.M.P.M.

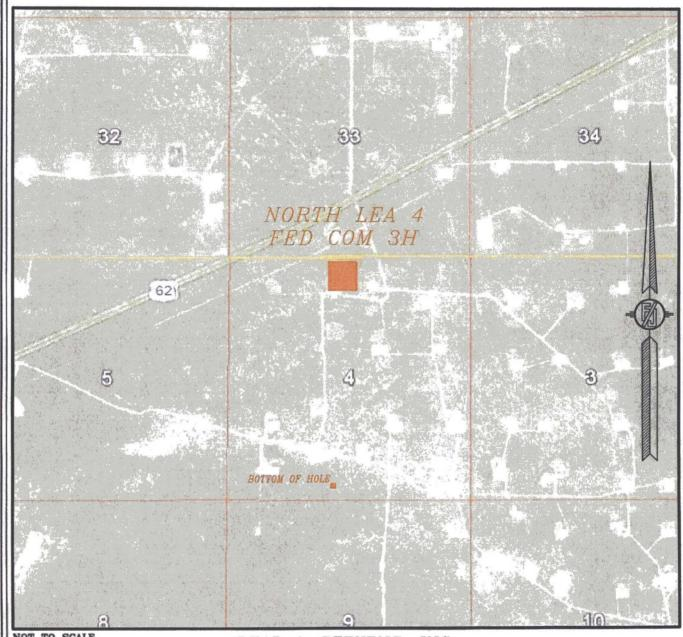
LEA COUNTY, STATE OF NEW MEXICO

JULY 18, 2016

SURVEY NO. 1896A

MADRON SURVEYING, INC. 301 SOUTH CANAL CARLSBAD, NEW MEXICO

SECTION 4, TOWNSHIP 20 SOUTH, RANGE 34 EAST, N.M.P.M. LEA COUNTY, STATE OF NEW MEXICO AERIAL PHOTO



NOT TO SCALE AERIAL PHOTO: GOOGLE EARTH FEBRUARY 2014

READ & STEVENS, INC.

NORTH LEA 4 FED COM 3H

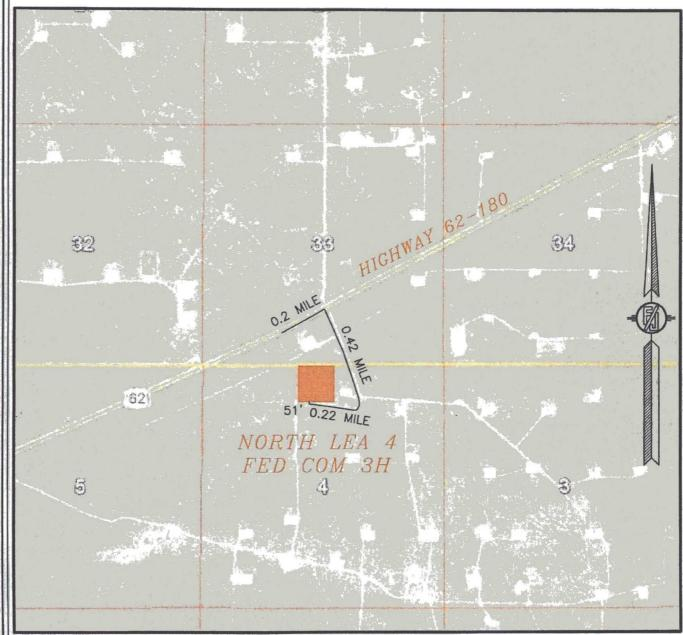
LOCATED 395 FT. FROM THE NORTH LINE
AND 2515 FT. FROM THE WEST LINE OF
SECTION 4, TOWNSHIP 20 SOUTH,
RANGE 34 EAST, N.M.P.M.

LEA COUNTY, STATE OF NEW MEXICO

JULY 18, 2016

MADRON SURVEYING, INC. 301 SOUTH CANAL CARLSBAD, NEW MEXICO

SECTION 4, TOWNSHIP 20 SOUTH, RANGE 34 EAST, N.M.P.M. LEA COUNTY, STATE OF NEW MEXICO ACCESS AERIAL ROUTE MAP



NOT TO SCALE AERIAL PHOTO: GOOGLE EARTH FEBRUARY 2014

READ & STEVENS, INC.

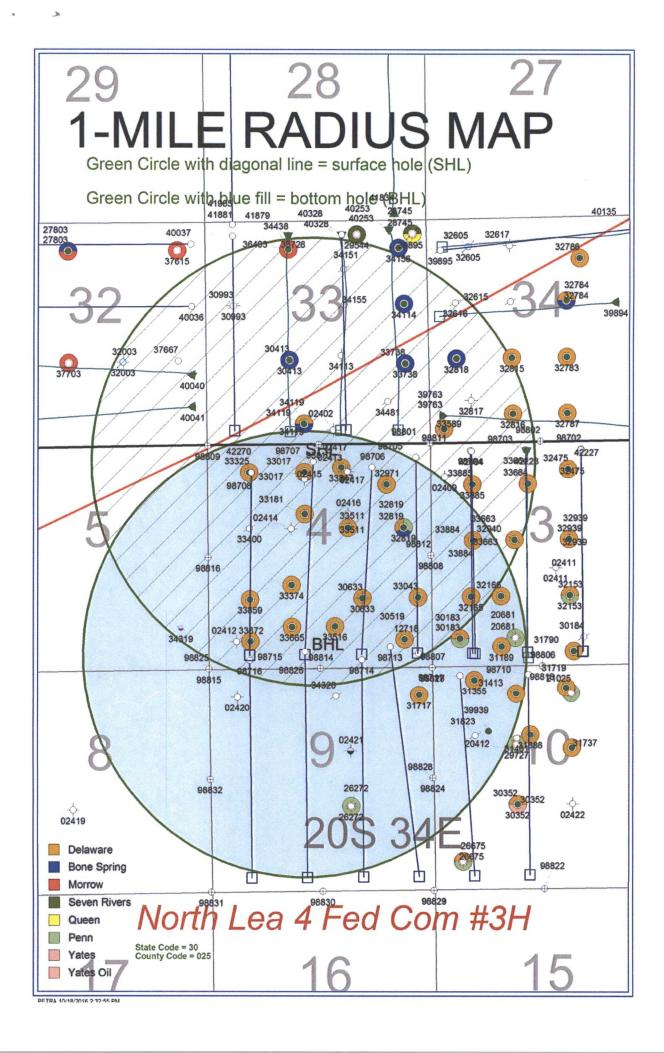
NORTH LEA 4 FED COM 3H

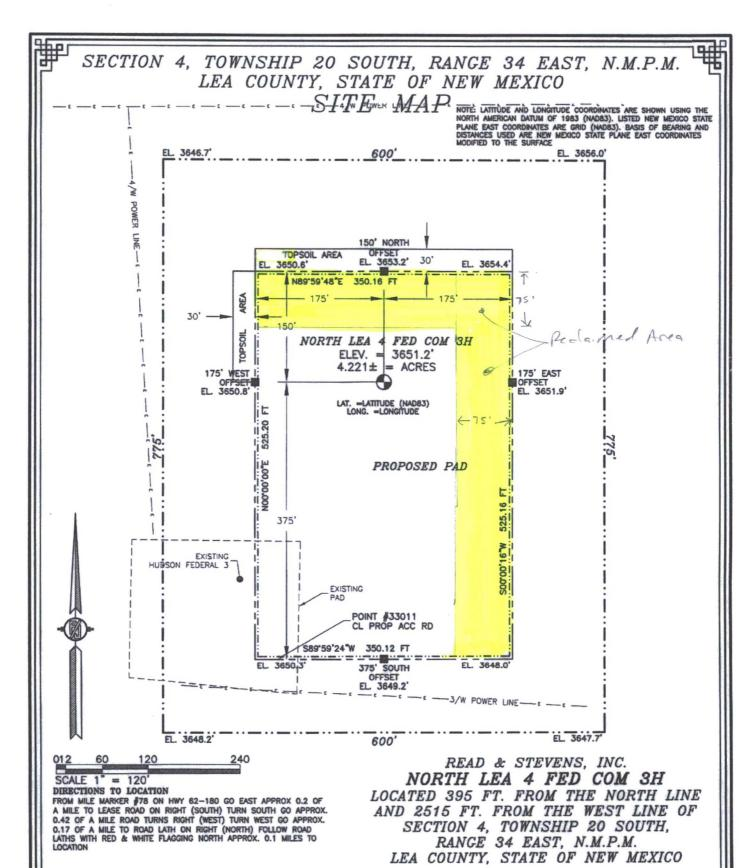
LOCATED 395 FT. FROM THE NORTH LINE
AND 2515 FT. FROM THE WEST LINE OF
SECTION 4, TOWNSHIP 20 SOUTH,
RANGE 34 EAST, N.M.P.M.

LEA COUNTY, STATE OF NEW MEXICO

JULY 18, 2016

SURVEY NO. 1896A MADRON SURVEYING, INC. 301 SOUTH CANAL CARLSBAD, NEW MEXICO



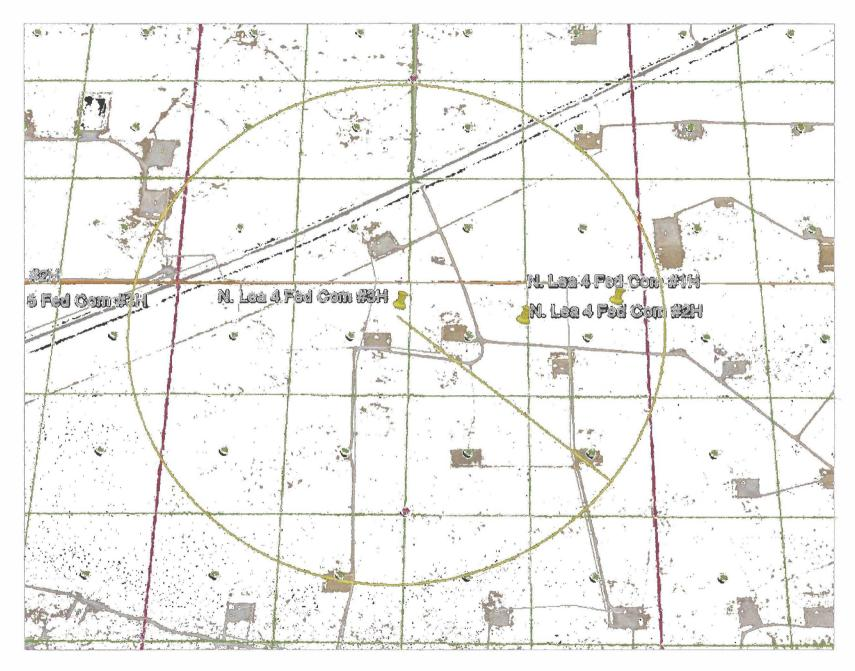


JULY 18, 2016

SURVEY NO. 1896A

MADRON SURVEYING, INC. 301 SOUTH CANAL CARLSBAD, NEW MEXICO

Usapha 2016



3000' ROE