District1

 1625 N. French Dr., Hobbs, NM 88240

 Phone: (375) 393-6161 Fax: (575) 393-0720

 District II

 811 S. First St., Artesia, NM 88210

 Phone (375) 748-1283 Fax: (575) 748-9720

 District III

 1000 Rio Brazos Road, Aztec, NM 87410

 Phone (505) 334-6178 Fax (505) 334-6170

 District IV

 1220 S St Francis Dr., Sante Fe, NM 87505

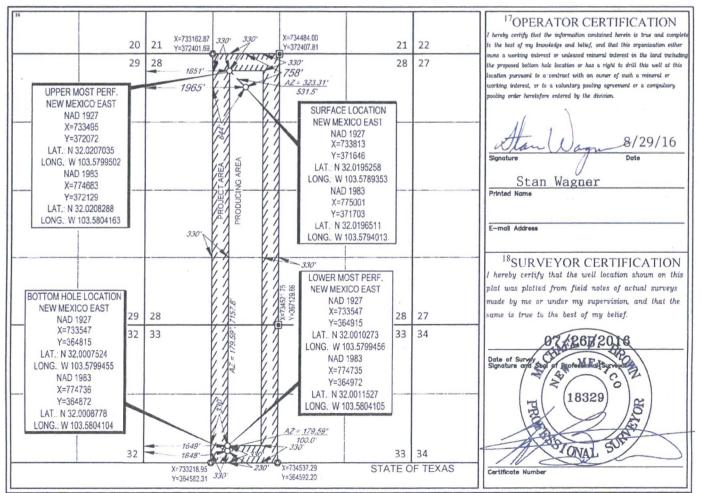
 Phone (505) 476-3460 Fax: (505) 476-3462

State of New MexicoFORM C-102Energy, Minerals & Natural ResourBBS OCDRevised August 1, 2011DepartmentSubmit one copy to appropriateOIL CONSERVATION DIVISIONJAN 0 3 2017District Office1220 South St. Francis Dr.
Sante Fe, NM 87505RECEIVEDAMENDED REPORT

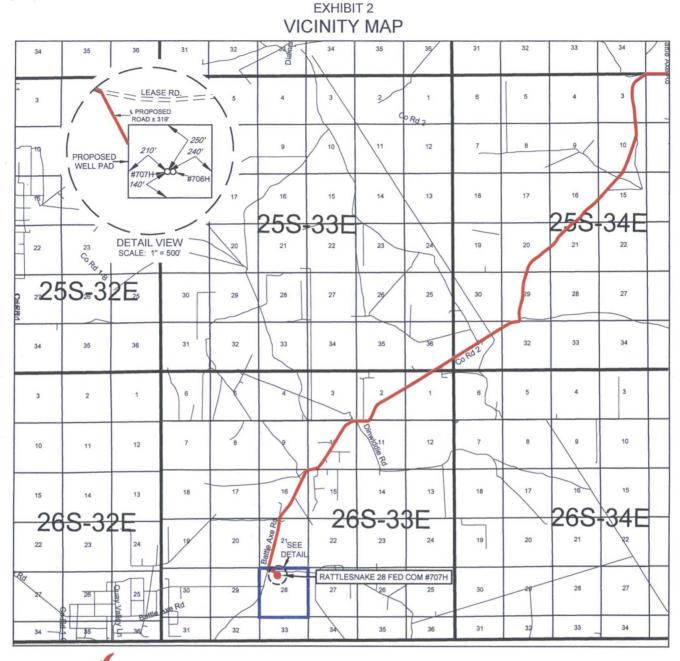
WELL LOCATION AND ACREAGE DEDICATION PLAT API Number Pool Code Pool Name 30-025- 43 WC-025 G-09 S263327G; Upper Wolfcamp 98097 Well Number ⁴Property Code Property Name #707H **RATTLESNAKE 28 FED COM** 315317 ⁷OGRID No. ⁸Operator Name ⁹Elevation EOG RESOURCES, INC. 3243' 7377 ¹⁰Surface Location UL or lot no. Section Township Range Lot Idn Feet from the North/South line Feet from the East/West line County 758' 1965' C 28 26 - S33-E NORTH WEST LEA

F(3)	33 26		33-E	3	230'	SOUTH	1648'	WEST	LEA
¹² Dedicated Acres 237.01	¹³ Joint or Infill	¹⁴ Cons	solidation Co	de ¹⁵ Or	der No.				

No allowable will be assigned to this completion until all interests have been consolidated or a non-standard unit has been approved by the division.



Y SURVEYEGG MIDLAND/RATTLESNAKE_28_FED_COM/FINAL_PRODUCTS/LO_RATTLESNAKE28FEDCOM_707H_REV2.DWG 137.24 PM tstewart



beog resources, inc.

 LEASE NAME & WELL NO.:
 RATTLESNAKE 28 FED COM #707H

 SECTION _______
 28
 TWP _______
 RGE _______
 33-E
 SURVEY _______
 N.M.P.M.

 COUNTY _______
 LEA
 STATE _______
 NM


 DESCRIPTION _______
 758' FNL & 1965' FWL

DISTANCE & DIRECTION

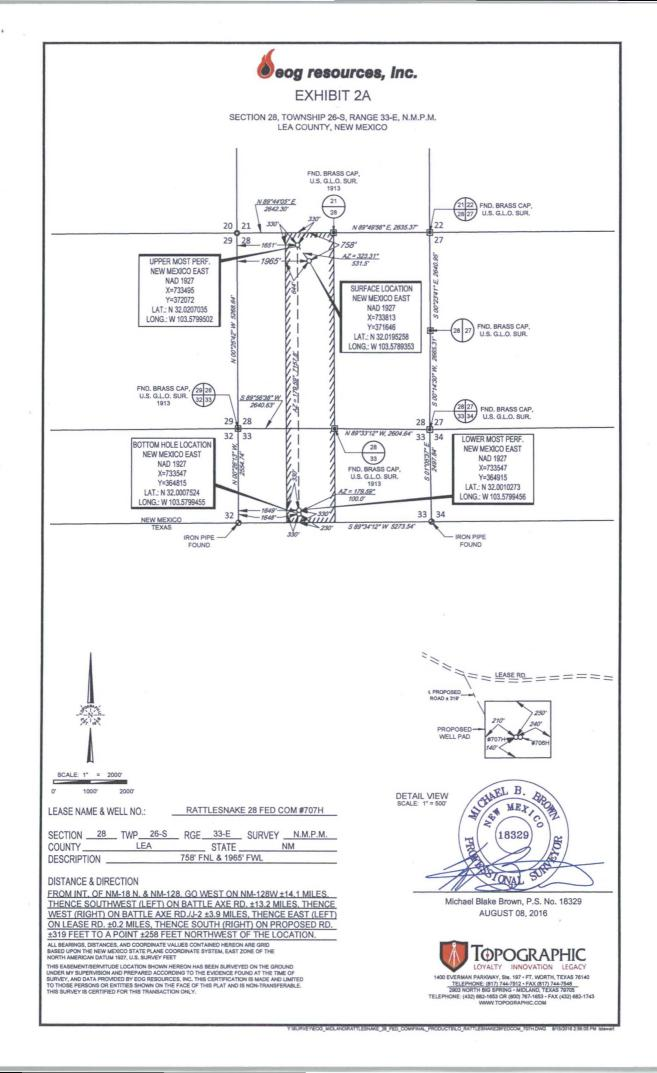
FROM INT. OF NM-18 N. & NM-128. GO WEST ON NM-128W ±14.1 MILES. THENCE SOUTHWEST (LEFT) ON BATTLE AXE RD. ±13.2 MILES, THENCE WEST (RIGHT) ON BATTLE AXE RD./J-2 ±3.9 MILES, THENCE EAST (LEFT) ON LEASE RD. ±0.2 MILES, THENCE SOUTH (RIGHT) ON PROPOSED RD. ±319 FEET TO A POINT ±258 FEET NORTHWEST OF THE LOCATION.

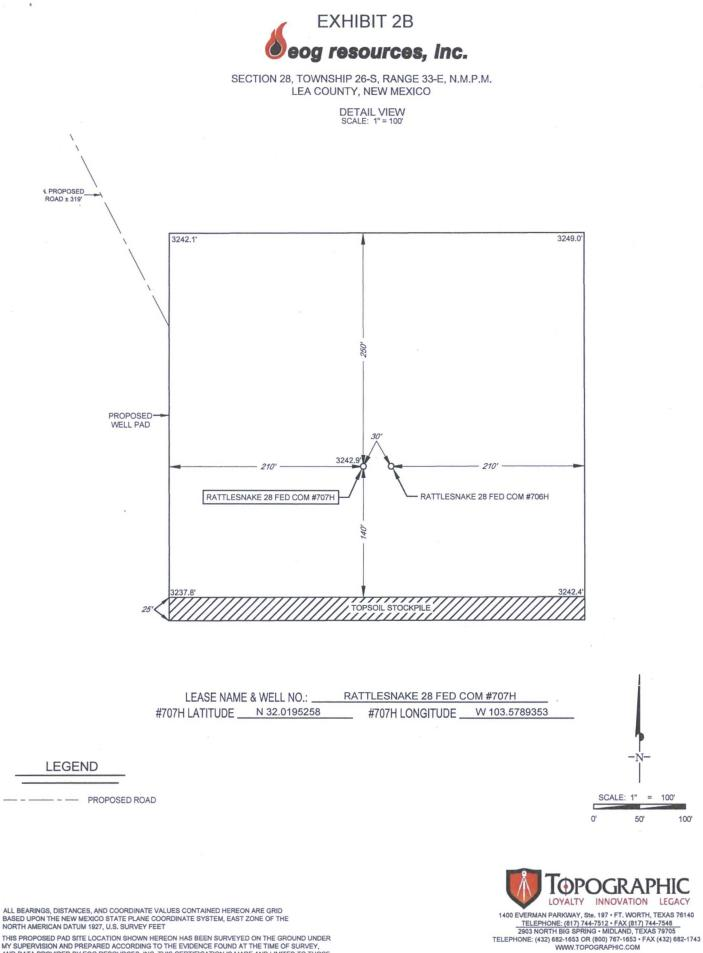
LOCATION. THIS EASEMENT/SERVITUDE LOCATION SHOWN HEREON HAS BEEN SURVEYED ON THE GROUND UNDER MY SUPERVISION AND PREPARED ACCORDING TO THE EVIDENCE FOUND AT THE TIME OF SURVEY, AND DATA PROVIDED BY EOG RESOURCES, INC. THIS CERTIFICATION IS MADE AND LIMITED TO THOSE PERSONS OR ENTITIES SHOWN ON THE FACE OF THIS PLAT AND IS NON-TRANSFERABLE. THIS SURVEY IS CERTIFIED FOR THIS TRANSACTION ONLY.

ALL BEARINGS, DISTANCES, AND COORDINATE VALUES CONTAINED HEREON ARE GRID BASED UPON THE NEW MEXICO STATE PLANE COORDINATE SYSTEM, EAST ZONE OF THE NORTH AMERICAN DATUM 1927, U.S. SURVEY FEET.



1400 EVERMAN PARKWAY, Ste. 197 • FT. WORTH, TEXAS 76140 TELEPHONE: (817) 744-7512 • FAX (817) 744-7548 2903 NORTH BIG SPRING • MIDLANO, TEXAS 7695 TELEPHONE: (432) 862-1653 OR (800) 767-1653 • FAX (432) 682-1743 WWW.TOPOGRAPHIC.COM





THIS PROPOSED PAD SITE LOCATION SHOWN HEREON HAS BEEN SURVEYED ON THE GROUND UNDER MY SUPERVISION AND PREPARED ACCORDING TO THE EVIDENCE FOUND AT THE TIME OF SURVEY. AND DATA PROVIDED BY EOG RESOURCES, INC. THIS CERTIFICATION IS MADE AND LIMITED TO THOSE PERSONS OR ENTITIES SHOWN ON THE FACE OF THIS PLAT AND IS NON-TRANSFERABLE. THIS

SURVEY IS CERTIFIED FOR THIS TRANSACTION ONLY.

ORIGINAL DOCUMENT SIZE: 8.5" X 11"

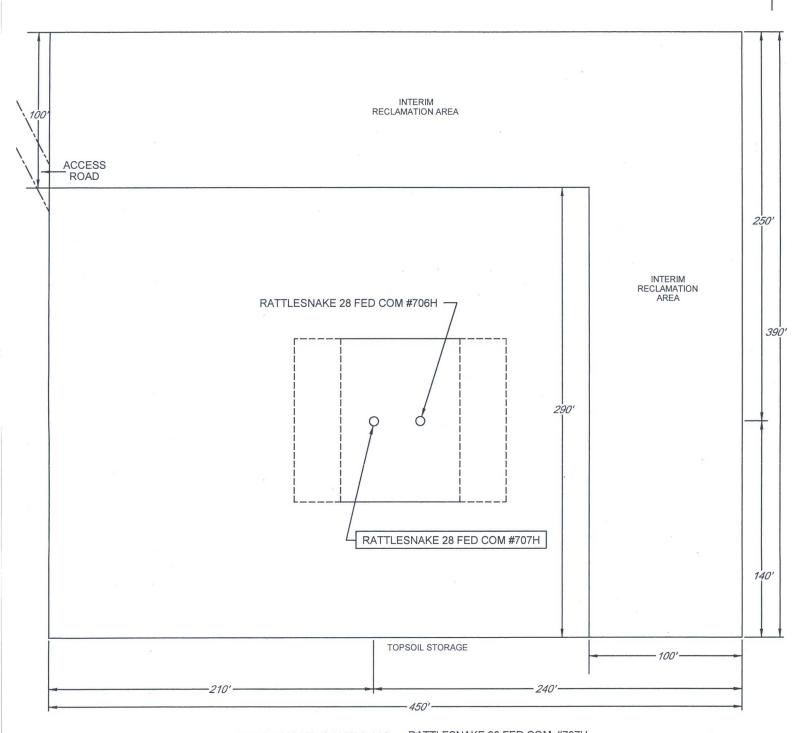
Y:ISURVEYIEOG_MIDLANDIRATTLESNAKE_28_FED_COMIFINAL_PRODUCTSILO_RATTLESNAKE28FEDCOM_707H.DWG_8/15/2016 2:56:06 PM tstowart

EXHIBIT 2C

4

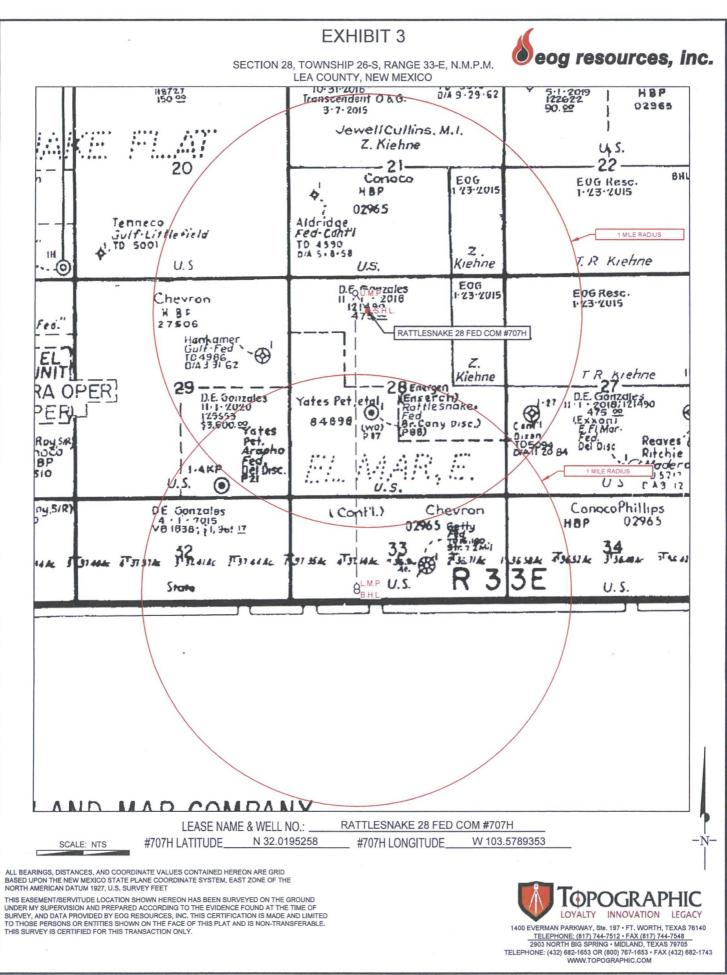
RECLAMATION AND FACILITY DIAGRAM - PRODUCTION FACILITIES DIAGRAM

SECTION 28, TOWNSHIP 26-S, RANGE 33-E, N.M.P.M. LEA COUNTY, NEW MEXICO DETAIL VIEW SCALE: 1" = 60'



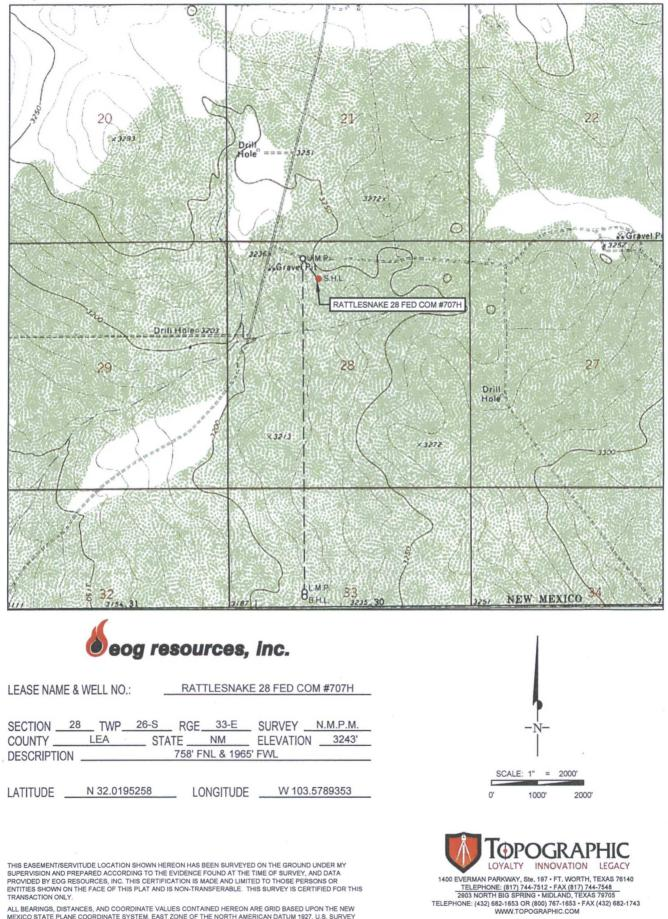
LEASE NAME & WELL NO.: <u>RATTLESNAKE 28 FED COM #707H</u> #707H LATITUDE <u>N 32.0195258</u> #707H LONGITUDE <u>W 103.5789353</u>

Y:ISURVEYIEOG_MIDLANDIRATTLESNAKE_28_FED_COMIFINAL_PRODUCTSILO_RATTLESNAKE28FEDCOM_707H.DWG_8/15/2016 2:56:07 PM_tstewart



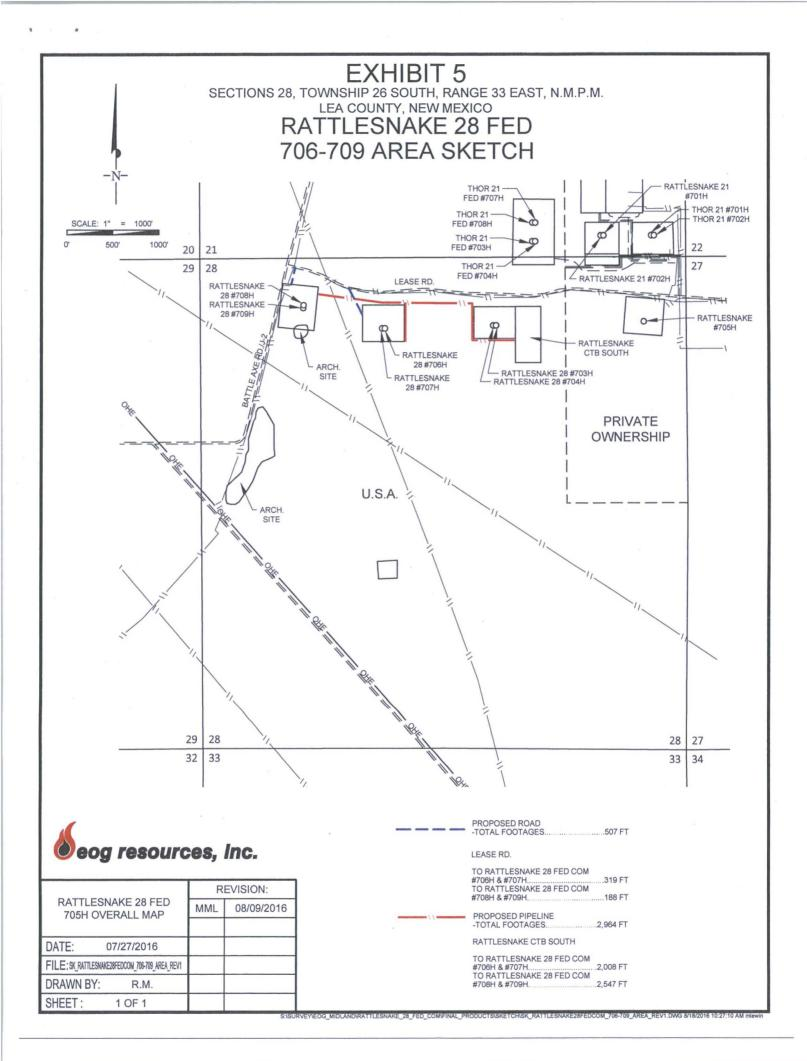
Y.SURVEYEOG_MIDLANDIRATTLESNAKE_28_FED_COMIFINAL_PRODUCTSILO_RATTLESNAKE28FEDCOM_707H.DWG_8/15/2016.2:56:09 PM istewart

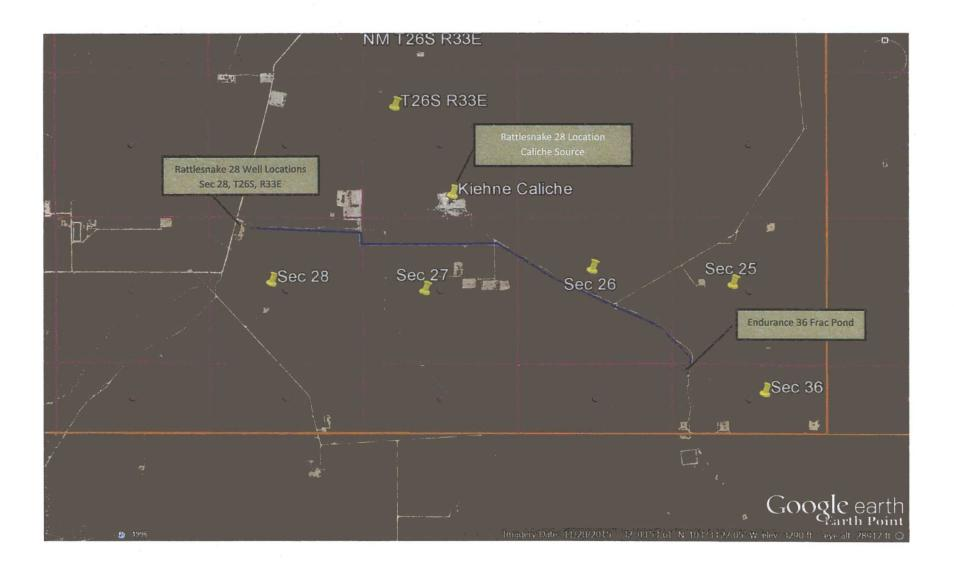
LOCATION & ELEVATION VERIFICATION MAP



ALL BEARINGS, DISTANCES, AND COORDINATE VALUES CONTAINED HEREON ARE GRID BASED UPON THE NEW MEXICO STATE PLANE COORDINATE SYSTEM, EAST ZONE OF THE NORTH AMERICAN DATUM 1927, U.S. SURVEY FEET.

Y:\SURVEYEOG_MIDLAND\RATTLESNAKE_28_FED_COM\FINAL_PRODUCTS\LO_RATTLESNAKE28FEDCOM_707H.DWG 8/15/2016 2:56:01 PM tstewart





Rattlesnake 28 Fed Com Caliche and Water Source Map Sec 28, T26S, R33E Lea County, NM