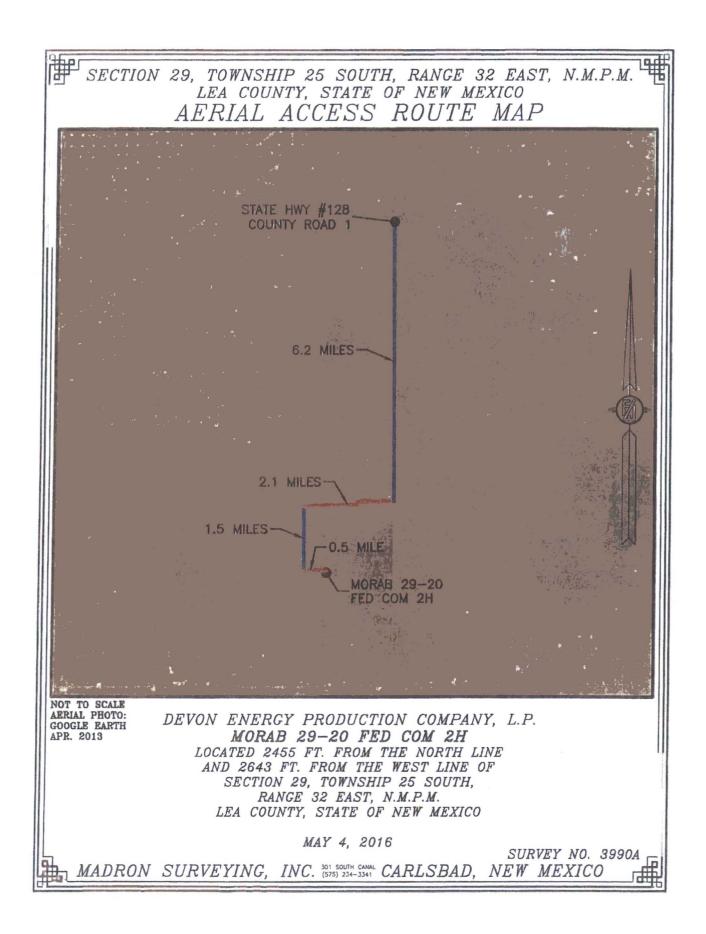
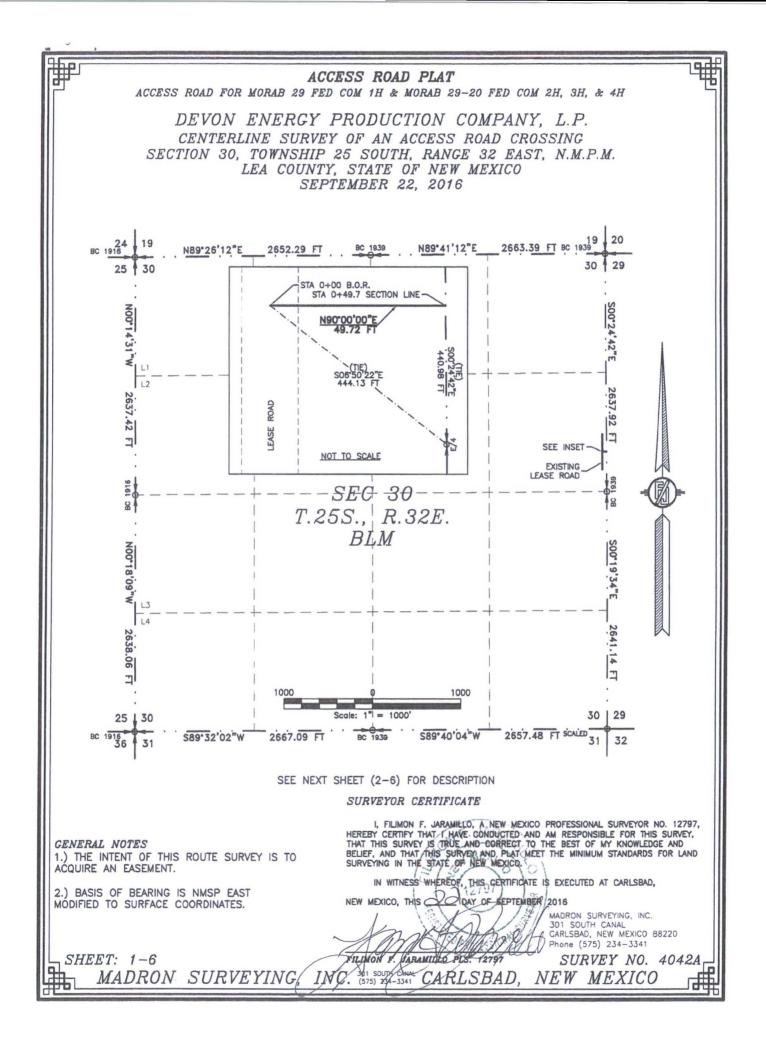
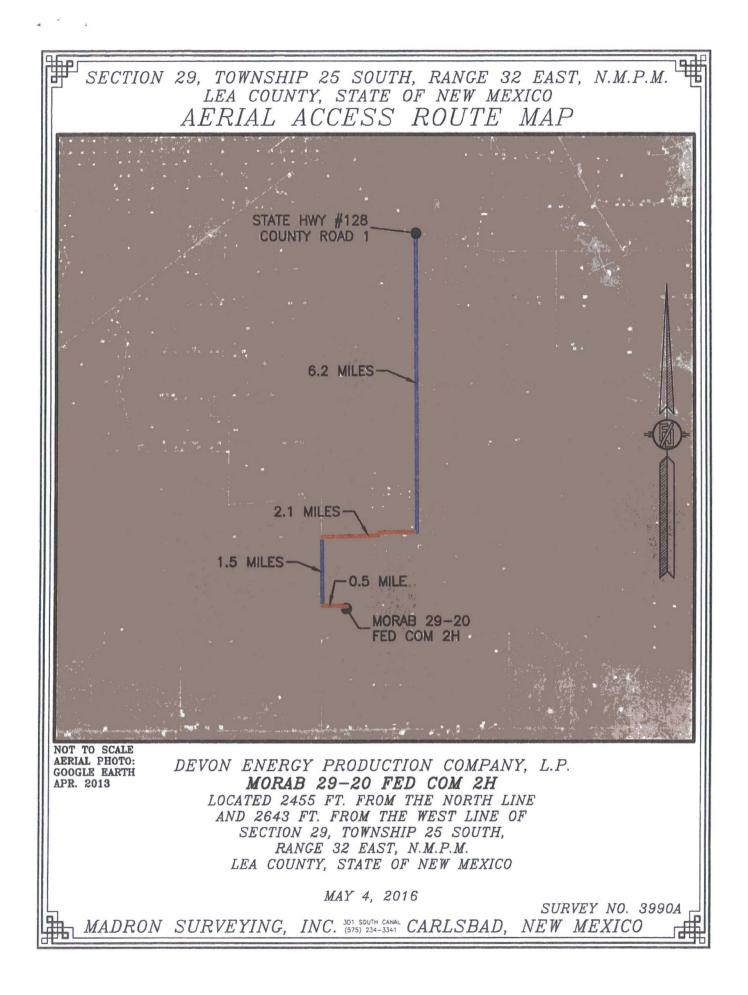


~ ,

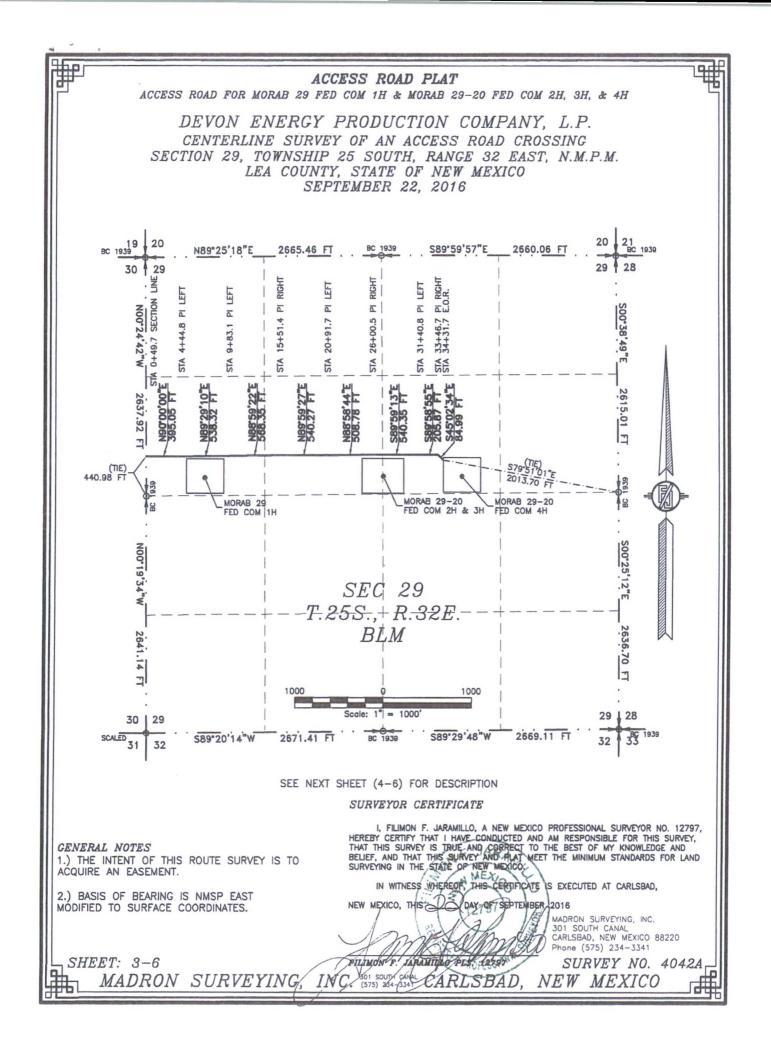


a



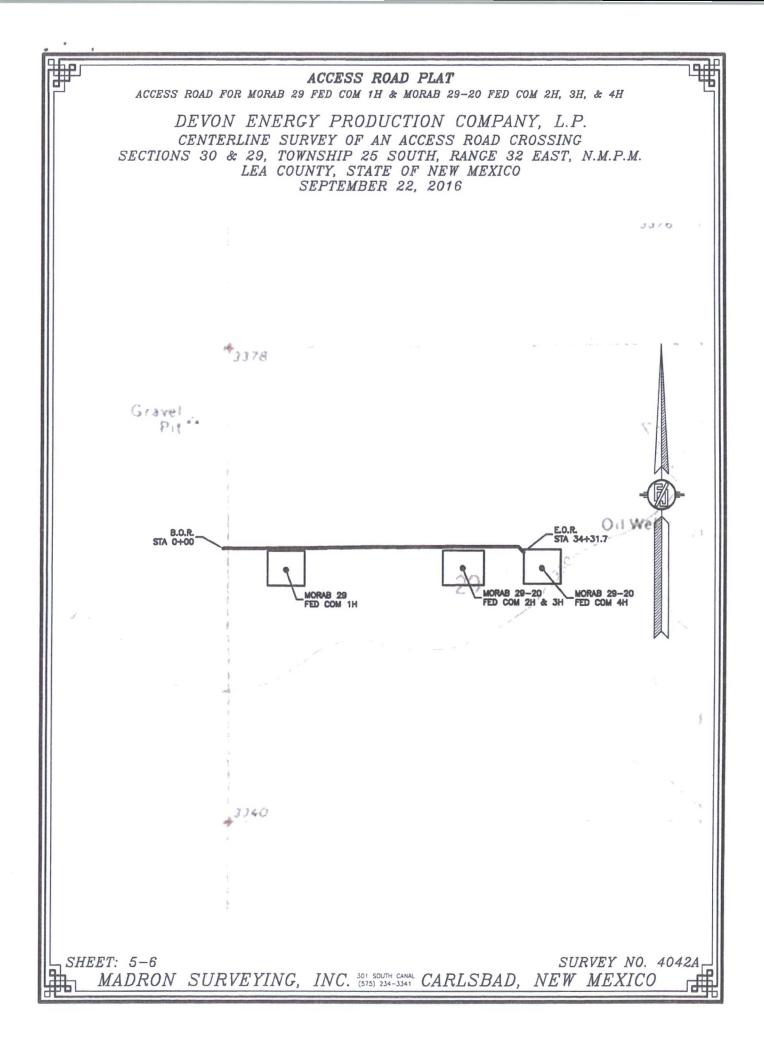


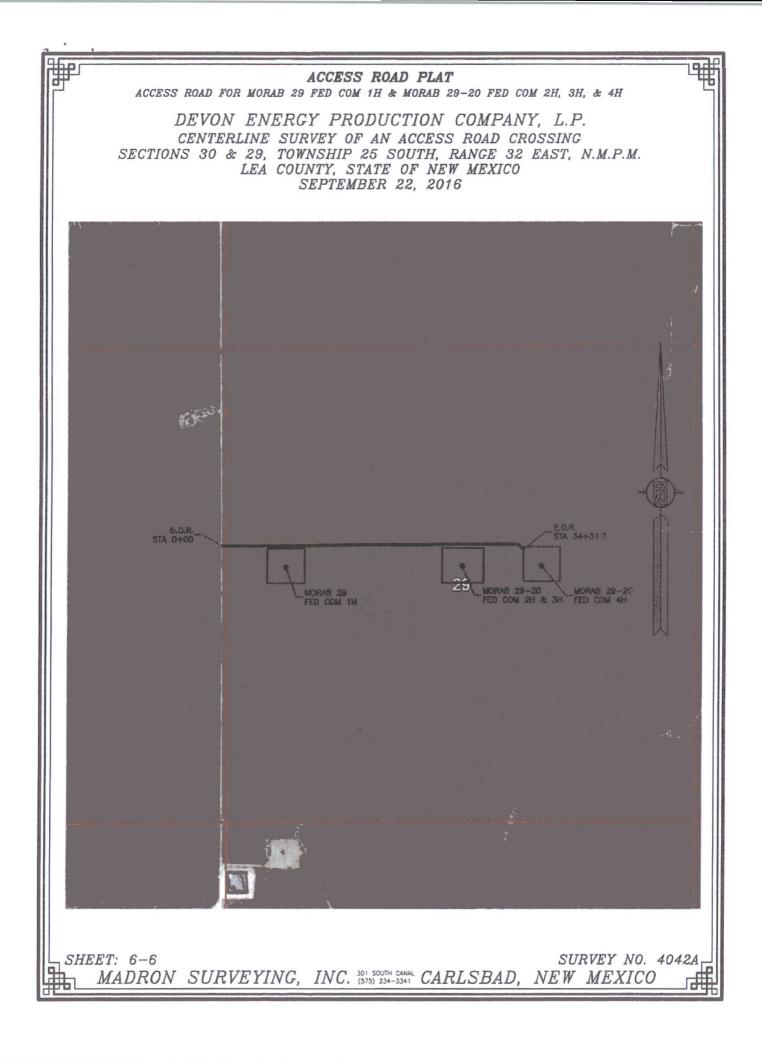
ACCESS ROAD PLAT ACCESS ROAD FOR MORAB 29 FED COM 1H & MORAB 29-20 FED COM 2H, 3H, & 4H DEVON ENERGY PRODUCTION COMPANY, L.P. CENTERLINE SURVEY OF AN ACCESS ROAD CROSSING SECTION 30, TOWNSHIP 25 SOUTH, RANGE 32 EAST, N.M.P.M. LEA COUNTY, STATE OF NEW MEXICO SEPTEMBER 22, 2016 DESCRIPTION A STRIP OF LAND 20 FEET WIDE CROSSING BUREAU OF LAND MANAGEMENT LAND IN SECTION 30, TOWNSHIP 25 SOUTH, RANGE 32 EAST, N.M.P.M., LEA COUNTY, STATE OF NEW MEXICO AND BEING 10 FEET EACH SIDE OF THE FOLLOWING DESCRIBED CENTERLINE SURVEY: BEGINNING AT A POINT WITHIN THE SE/4 NE/4 OF SAID SECTION 30, TOWNSHIP 25 SOUTH, RANGE 32 EAST, N.M.P.M., WHENCE THE EAST QUARTER CORNER OF SAID SECTION 30, TOWNSHIP 25 SOUTH, RANGE 32 EAST, N.M.P.M. BEARS SO6°50'22"E, A DISTANCE OF 444.13 FEET; THENCE N90'00'00"E A DISTANCE OF 49.72 FEET THE TERMINUS OF THIS CENTERLINE SURVEY, WHENCE THE EAST QUARTER CORNER OF SAID SECTION 30, TOWNSHIP 25 SOUTH, RANGE 32 EAST, N.M.P.M. BEARS SO0'24'42"E, A DISTANCE OF 440.98 FEET; SAID STRIP OF LAND BEING 49.72 FEET OR 3.01 RODS IN LENGTH, CONTAINING 0.023 ACRES MORE OR LESS AND BEING ALLOCATED BY FORTIES AS FOLLOWS: SE/4 NE/4 49.72 L.F. 3.01 RODS 0.023 ACRES SURVEYOR CERTIFICATE I, FILIMON F. JARAMILLO, A NEW MEXICO PROFESSIONAL SURVEYOR NO. 12797, I, FILMON F. JARAMILLO, A NEW MEXICO PROFESSIONAL SOMETOR NO. 12/97, HEREBY CERTIFY THAT I HAVE CONDUCTED AND AM RESPONSIBLE FOR THIS SURVEY THAT THIS SURVEY IS TRUE AND CORRECT TO THE BEST OF MY KNOWLEDGE AND BELIEF, AND THAT THIS SURVEY AND PLAT MEET THE MINIMUM STANDARDS FOR LAND SURVEYING IN THE STATE OF NEW MEXICO. GENERAL NOTES 1.) THE INTENT OF THIS ROUTE SURVEY IS TO ACQUIRE AN EASEMENT. IN WITNESS WHEREOF, THIS GERTIFICATE IS EXECUTED AT CARLSBAD, DAY OF SEPTEMBER 2016 2.) BASIS OF BEARING IS NMSP EAST THIS NEW MEXICO, MÓDIFIED TO SURFACE COORDINATES.  $\bigcirc$ MADRON SURVEYING, INC. 301 SOUTH CANAL CARLSBAD, NEW MEXICO 88220 Phone (575) 234-3341 SHEET: 2-6 FILIMON F. ARAMILCO PLS. 12191 SURVEY NO. 4042A MADRON SURVEYING, INC. (575) 234-75341 CARESBAD NEW MEXICO

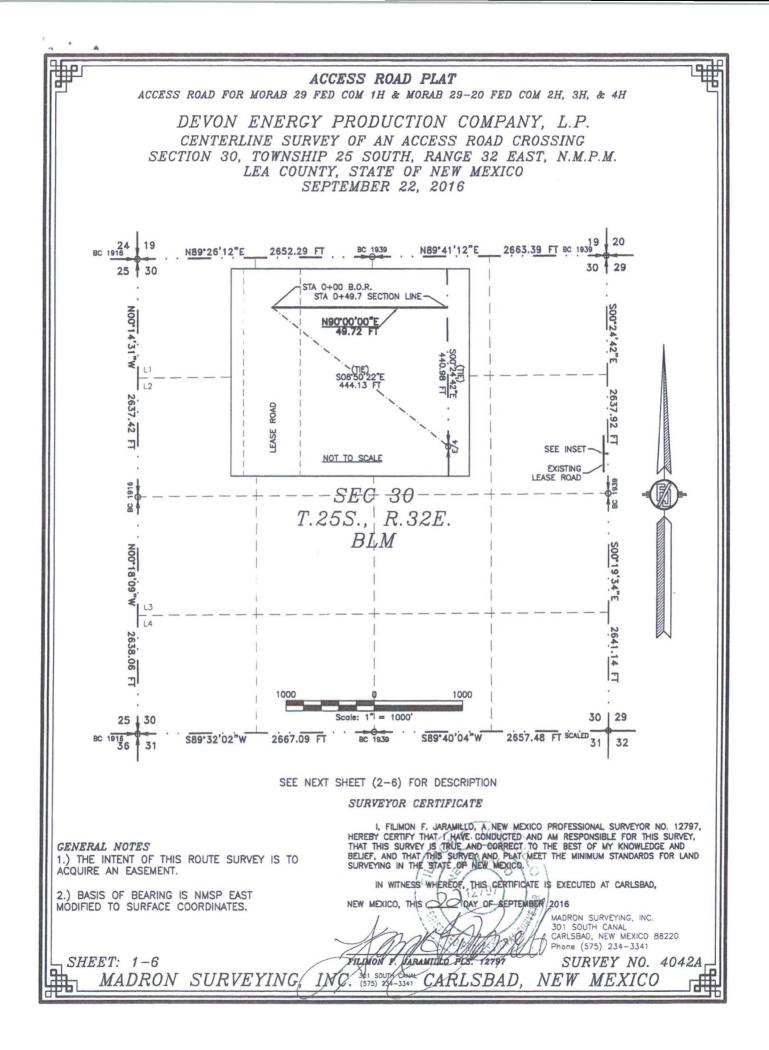


the second s

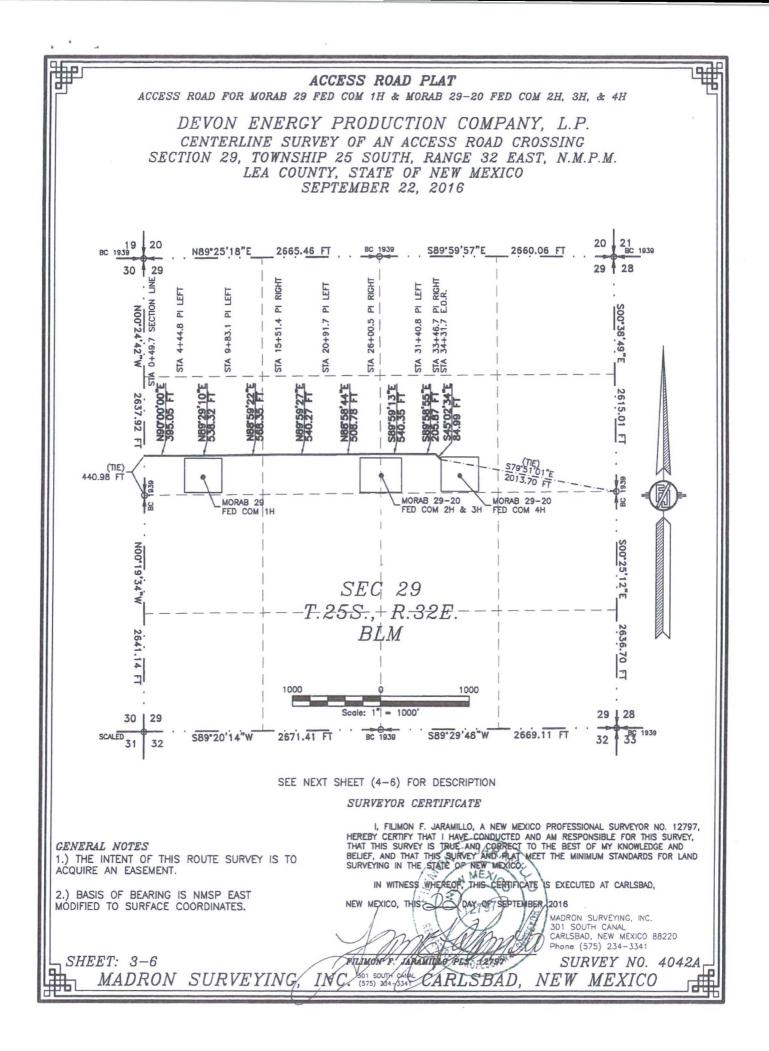
ACCESS ROAD PLAT ACCESS ROAD FOR MORAB 29 FED COM 1H & MORAB 29-20 FED COM 2H, 3H, & 4H DEVON ENERGY PRODUCTION COMPANY, L.P. CENTERLINE SURVEY OF AN ACCESS ROAD CROSSING SECTION 29, TOWNSHIP 25 SOUTH, RANGE 32 EAST, N.M.P.M. LEA COUNTY. STATE OF NEW MEXICO SEPTEMBER 22. 2016 DESCRIPTION A STRIP OF LAND 20 FEET WIDE CROSSING BUREAU OF LAND MANAGEMENT LAND IN SECTION 29, TOWNSHIP 25 SOUTH, RANGE 32 EAST, N.M.P.M., LEA COUNTY, STATE OF NEW MEXICO AND BEING 10 FEET EACH SIDE OF THE FOLLOWING DESCRIBED CENTERLINE SURVEY: BEGINNING AT A POINT WITHIN THE SW/4 NW/4 OF SAID SECTION 29, TOWNSHIP 25 SOUTH, RANGE 32 EAST, N.M.P.M., WHENCE THE WEST QUARTER CORNER OF SAID SECTION 29, TOWNSHIP 25 SOUTH, RANGE 32 EAST, N.M.P.M. BEARS S00°24'42"E, A DISTANCE OF 440.98 FEET; THENCE N90'00'O'E A DISTANCE OF 395.05 FEET TO AN ANGLE POINT OF THE LINE HEREIN DESCRIBED; THENCE N89'29'10"E A DISTANCE OF 538.32 FEET TO AN ANGLE POINT OF THE LINE HEREIN DESCRIBED; THENCE N88'59'22"E A DISTANCE OF 568.35 FEET TO AN ANGLE POINT OF THE LINE HEREIN DESCRIBED; THENCE N89'59'27"E A DISTANCE OF 540.27 FEET TO AN ANGLE POINT OF THE LINE HEREIN DESCRIBED; THENCE N88'58'44"E A DISTANCE OF 508.78 FEET TO AN ANGLE POINT OF THE LINE HEREIN DESCRIBED; THENCE S89'59'13"E A DISTANCE OF 540.35 FEET TO AN ANGLE POINT OF THE LINE HEREIN DESCRIBED; THENCE S89'58'55"E A DISTANCE OF 205.87 FEET TO AN ANGLE POINT OF THE LINE HEREIN DESCRIBED; THENCE S45'02'34"E A DISTANCE OF 84.99 FEET THE TERMINUS OF THIS CENTERLINE SURVEY, WHENCE THE EAST QUARTER CORNER OF SAID SECTION 29, TOWNSHIP 25 SOUTH, RANGE 32 EAST, N.M.P.M. BEARS S79'51'01"E, A DISTANCE OF 2013.70 FEET; SAID STRIP OF LAND BEING 3381.98 FEET OR 204.97 RODS IN LENGTH, CONTAINING 1.553 ACRES MORE OR LESS AND BEING ALLOCATED BY FORTIES AS FOLLOWS: 1332.35 L.F. 80.75 RODS 0.612 ACRES SW/4 NW/4 SE/4 NW/4 1334.02 L.F. 80.85 RODS 0.612 ACRES SW/4 NE/4 715.61 L.F. 43.37 RODS 0.329 ACRES SURVEYOR CERTIFICATE I, FILIMON F. JARAMILLO, A NEW MEXICO PROFESSIONAL SURVEYOR NO. 12797, HEREBY CERTIFY THAT I HAVE CONDUCTED AND AM RESPONSIBLE FOR THIS SURVEY, THAT THIS SURVEY IS TRUE AND CORRECT TO THE BEST OF MY KNOWLEDGE AND BELIEF, AND THAT THIS SURVEY AND RLAT MEET THE MINIMUM STANDARDS FOR LAND SURVEYING IN THE STATE OF NEW MEXICO. GENERAL NOTES 1.) THE INTENT OF THIS ROUTE SURVEY IS TO ACQUIRE AN EASEMENT. IN WITNESS WHEREOF THIS DEPTIFICATE IS EXECUTED AT CARLSBAD, 2.) BASIS OF BEARING IS NMSP EAST DAY OF SEPTEMBER 2016 NEW MEXICO, THIS MODIFIED TO SURFACE COORDINATES. MADRON SURVEYING, INC. 301 SOUTH CANAL CARLSBAD, NEW MEXICO 88220 Phone (575) 234-3341 SHEET: 4-6 FILIMON P. SARAMINO PLS 12797 SURVEY NO. 4042A INO. 301 SOUTH CANAL CARLSBAD MADRON SURVEYING NEW MEXICO



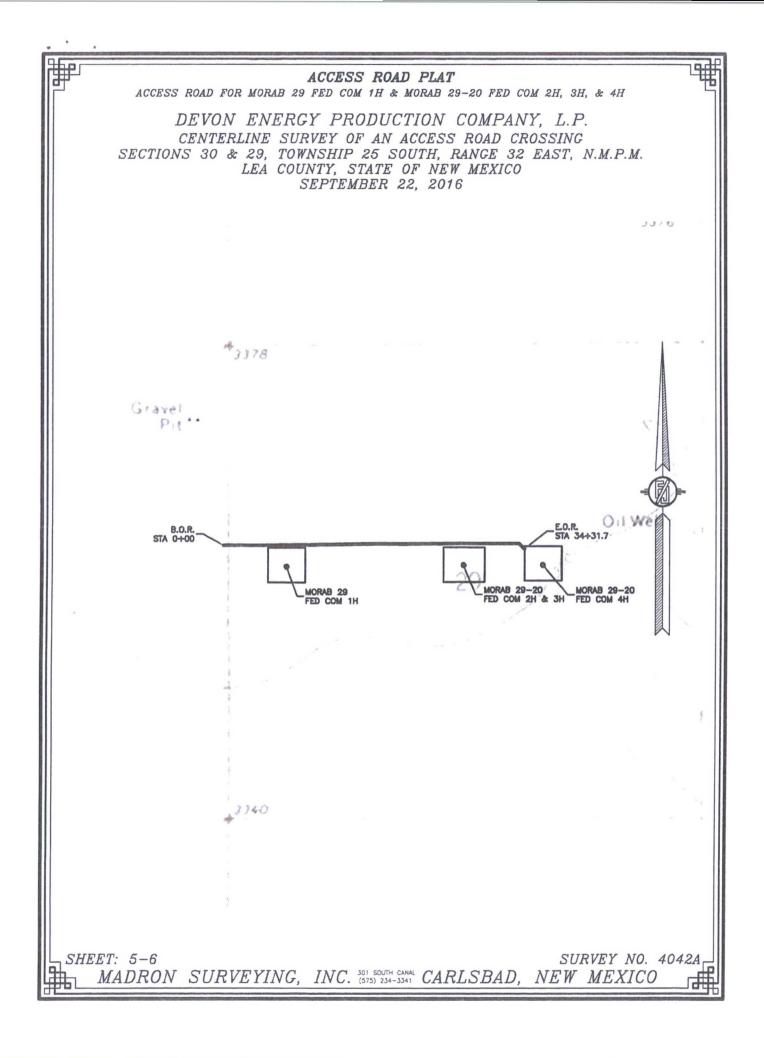


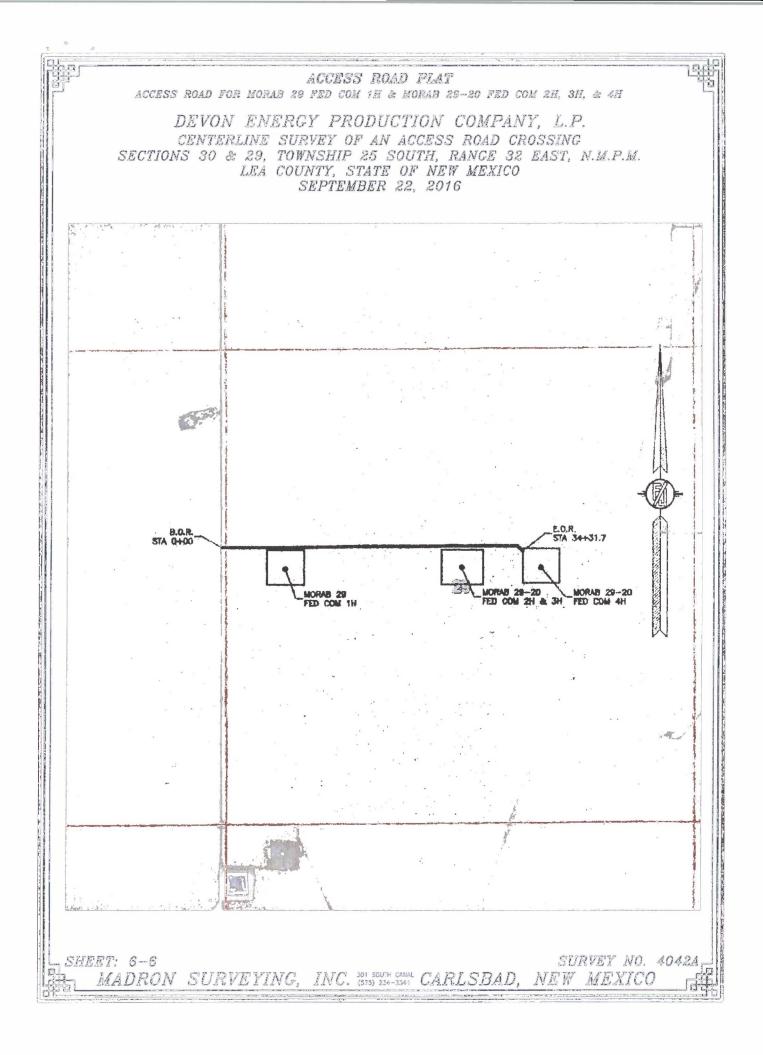


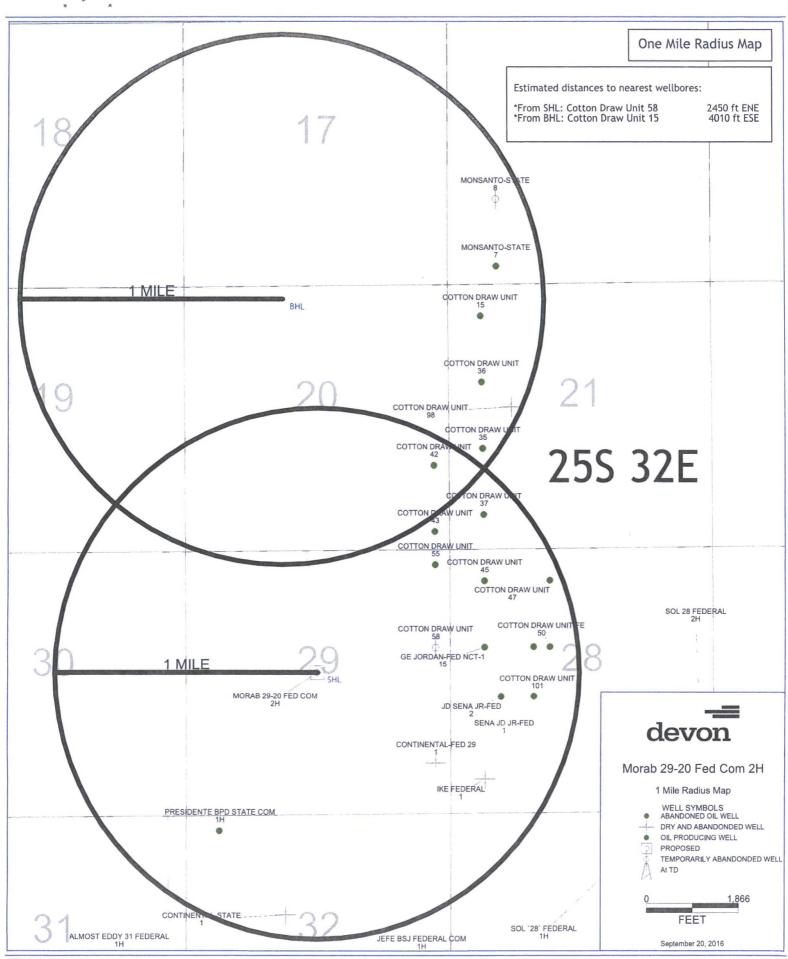
ACCESS ROAD PLAT ACCESS ROAD FOR MORAB 29 FED COM 1H & MORAB 29-20 FED COM 2H. 3H. & 4H DEVON ENERGY PRODUCTION COMPANY, L.P. CENTERLINE SURVEY OF AN ACCESS ROAD CROSSING SECTION 30, TOWNSHIP 25 SOUTH, RANGE 32 EAST, N.M.P.M. LEA COUNTY, STATE OF NEW MEXICO SEPTEMBER 22, 2016 DESCRIPTION A STRIP OF LAND 20 FEET WIDE CROSSING BUREAU OF LAND MANAGEMENT LAND IN SECTION 30, TOWNSHIP 25 SOUTH, RANGE 32 EAST, N.M.P.M., LEA COUNTY, STATE OF NEW MEXICO AND BEING 10 FEET EACH SIDE OF THE FOLLOWING DESCRIBED CENTERLINE SURVEY: BEGINNING AT A POINT WITHIN THE SE/4 NE/4 OF SAID SECTION 30. TOWNSHIP 25 SOUTH, RANGE 32 EAST, N.M.P.M., WHENCE THE EAST QUARTER CORNER OF SAID SECTION 30, TOWNSHIP 25 SOUTH, RANGE 32 EAST, N.M.P.M. BEARS SO6'50'22"E, A DISTANCE OF 444.13 FEET; THENCE N90'00'00"E A DISTANCE OF 49.72 FEET THE TERMINUS OF THIS CENTERLINE SURVEY, WHENCE THE EAST QUARTER CORNER OF SAID SECTION 30, TOWNSHIP 25 SOUTH, RANGE 32 EAST, N.M.P.M. BEARS SO0'24'42"E, A DISTANCE OF 440.98 FEET; SAID STRIP OF LAND BEING 49.72 FEET OR 3.01 RODS IN LENGTH, CONTAINING 0.023 ACRES MORE OR LESS AND BEING ALLOCATED BY FORTIES AS FOLLOWS: SE/4 NE/4 49.72 L.F. 3.01 RODS 0.023 ACRES SURVEYOR CERTIFICATE I, FILIMON F. JARAMILLO, A NEW MEXICO PROFESSIONAL SURVEYOR NO. 12797, HEREBY CERTIFY THAT I HAVE CONDUCTED AND AM RESPONSIBLE FOR THIS SURVEY, THAT THIS SURVEY IS TRUE AND CORRECT TO THE BEST OF MY KNOWLEDGE AND GENERAL NOTES BELIEF, AND THAT THIS SURVEY AND PLAT MEET THE MINIMUM STANDARDS FOR LAND SURVEYING IN THE STATE OF NEW MEXICO. 1.) THE INTENT OF THIS ROUTE SURVEY IS TO ACQUIRE AN EASEMENT. IN WITNESS WHEREOF, THIS CERTIFICATE IS EXECUTED AT CARLSBAD, 2.) BASIS OF BEARING IS NMSP EAST DAY OF SEPTEMBER 2016 THIS NEW MEXICO, MÓDIFIED TO SURFACE COORDINATES. C MADRON SURVEYING, INC. 301 SOUTH CANAL CARLSBAD, NEW MEXICO 88220 Phone (575) 234-3341 FILIMON F. ARAMILLO PLS. 12791 SHEET: 2-6 SURVEY NO. 4042A MADRON SURVEYING, INC. 301 SOUTA CHAR CARLSBAD NEW MEXICO



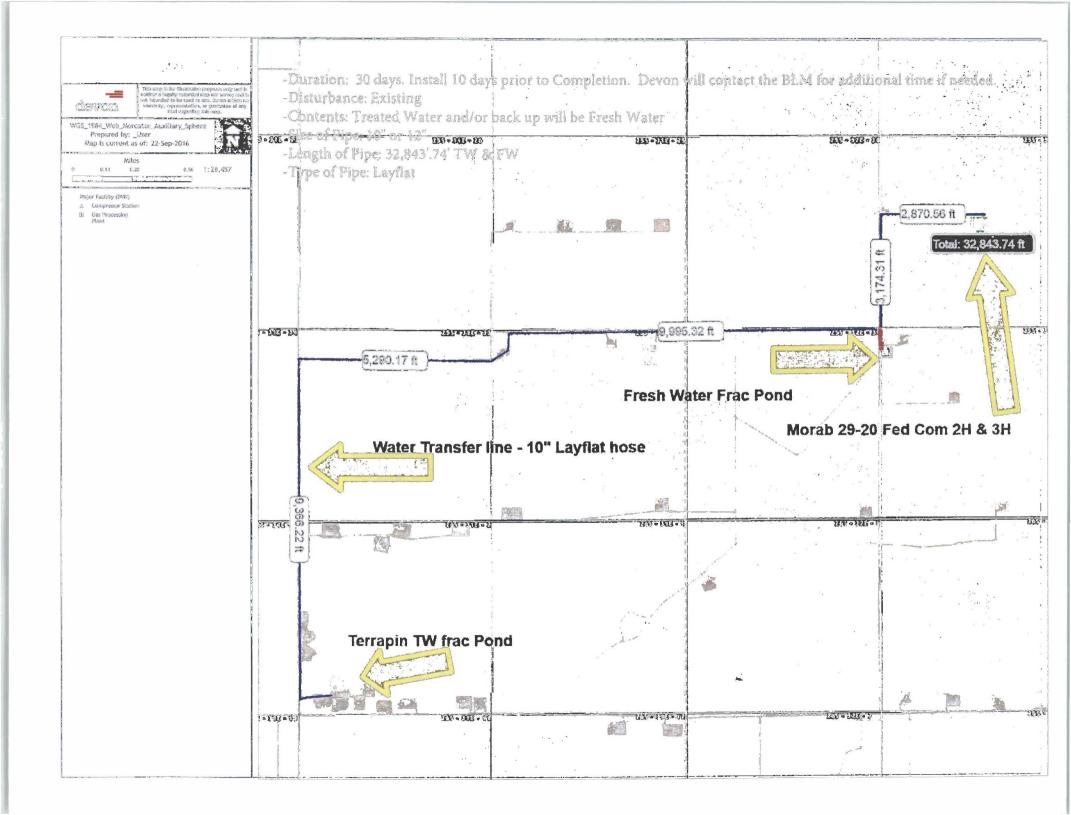
ACCESS ROAD PLAT ACCESS ROAD FOR MORAB 29 FED COM 1H & MORAB 29-20 FED COM 2H. 3H. & 4H DEVON ENERGY PRODUCTION COMPANY, L.P. CENTERLINE SURVEY OF AN ACCESS ROAD CROSSING SECTION 29, TOWNSHIP 25 SOUTH, RANGE 32 EAST, N.M.P.M. LEA COUNTY, STATE OF NEW MEXICO SEPTEMBER 22, 2016 DESCRIPTION A STRIP OF LAND 20 FEET WIDE CROSSING BUREAU OF LAND MANAGEMENT LAND IN SECTION 29, TOWNSHIP 25 SOUTH, RANGE 32 EAST, N.M.P.M., LEA COUNTY, STATE OF NEW MEXICO AND BEING 10 FEET EACH SIDE OF THE FOLLOWING DESCRIBED CENTERLINE SURVEY: BEGINNING AT A POINT WITHIN THE SW/4 NW/4 OF SAID SECTION 29, TOWNSHIP 25 SOUTH, RANGE 32 EAST, N.M.P.M., WHENCE THE WEST QUARTER CORNÉR OF SAID SECTION 29, TOWNSHIP 25 SOUTH, RANGE 32 EAST, N.M.P.M. BEARS SO0°24'42"E, A DISTANCE OF 440.98 FEET; THENCE N90'00'OE A DISTANCE OF 395.05 FEET TO AN ANGLE POINT OF THE LINE HEREIN DESCRIBED; THENCE N89'29'10"E A DISTANCE OF 538.32 FEET TO AN ANGLE POINT OF THE LINE HEREIN DESCRIBED; THENCE N88'59'22"E A DISTANCE OF 568.35 FEET TO AN ANGLE POINT OF THE LINE HEREIN DESCRIBED; THENCE N89'59'27"E A DISTANCE OF 540.27 FEET TO AN ANGLE POINT OF THE LINE HEREIN DESCRIBED; THENCE N88'58'44"E A DISTANCE OF 508.78 FEET TO AN ANGLE POINT OF THE LINE HEREIN DESCRIBED; THENCE S89'59'13"E A DISTANCE OF 540.35 FEET TO AN ANGLE POINT OF THE LINE HEREIN DESCRIBED; THENCE S89'58'55"E A DISTANCE OF 205.87 FEET TO AN ANGLE POINT OF THE LINE HEREIN DESCRIBED; THENCE S45'02'34"E A DISTANCE OF 84.99 FEET THE TERMINUS OF THIS CENTERLINE SURVEY, WHENCE THE EAST QUARTER CORNER OF SAID SECTION 29, TOWNSHIP 25 SOUTH, RANGE 32 EAST, N.M.P.M. BEARS S79'51'01"E, A DISTANCE OF 2013.70 FEET; SAID STRIP OF LAND BEING 3381.98 FEET OR 204.97 RODS IN LENGTH, CONTAINING 1.553 ACRES MORE OR LESS AND BEING ALLOCATED BY FORTIES AS FOLLOWS: 1332.35 L.F. 80.75 RODS 0.612 ACRES SW/4 NW/4 SE/4 NW/4 1334.02 L.F. 80.85 RODS 0.612 ACRES SW/4 NE/4 715.61 L.F. 43.37 RODS 0.329 ACRES SURVEYOR CERTIFICATE I. FILIMON F. JARAMILLO, A NEW MEXICO PROFESSIONAL SURVEYOR NO. 12797. HEREBY CERTIFY THAT I HAVE CONDUCTED AND AM RESPONSIBLE FOR THIS SURVEY, THAT THIS SURVEY IS TRUE AND CORRECT TO THE BEST OF MY KNOWLEDGE AND BELIEF, AND THAT THIS SURVEY AND RUAT MEET THE MINIMUM STANDARDS FOR LAND GENERAL NOTES 1.) THE INTENT OF THIS ROUTE SURVEY IS TO SURVEYING IN THE STATE OF NEW MEXICON IN WITNESS WHEREOF THIS CERTIFICATE IS EXECUTED AT CARLSBAD, ACQUIRE AN EASEMENT. 2.) BASIS OF BEARING IS NMSP EAST NEW MEXICO, THIS DAX OF SEPTEMBER 2016 MODIFIED TO SURFACE COORDINATES. MADRON SURVEYING, INC. 301 SOUTH CANAL CARLSBAD, NEW MEXICO 88220 Phone (575) 234-3341 SHEET: 4-6 FILIMON F. SARAMINO PLS: 12797 SURVEY NO. 4042A MADRON SURVEYING, IND. 301 SOUTH CARLSBAD, NEW MEXICO -

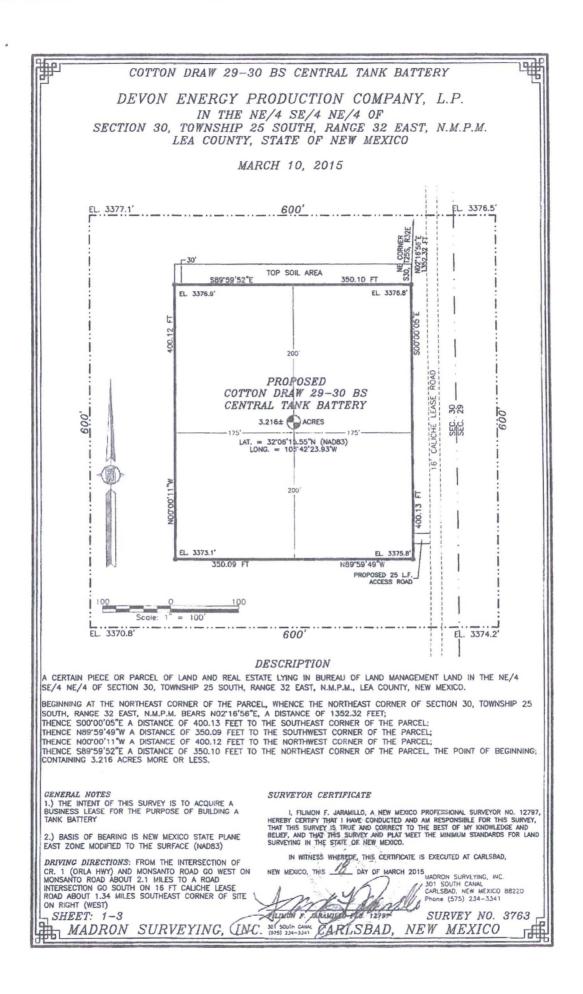








PETRA 9/20/2016 1:34:30 PM

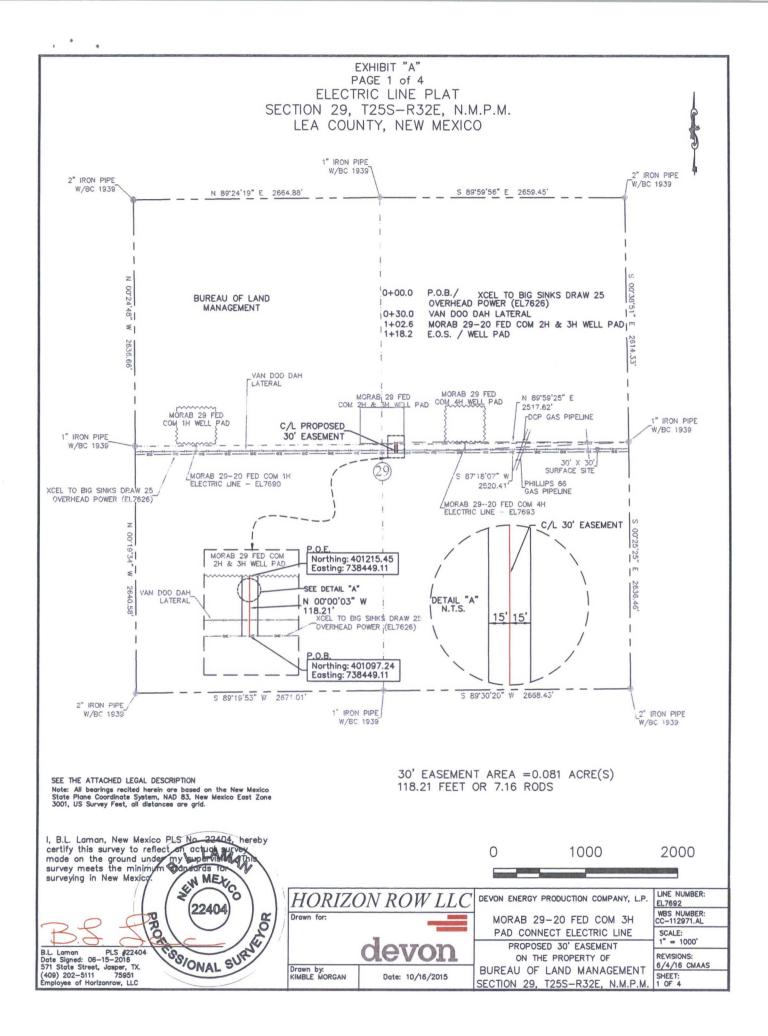




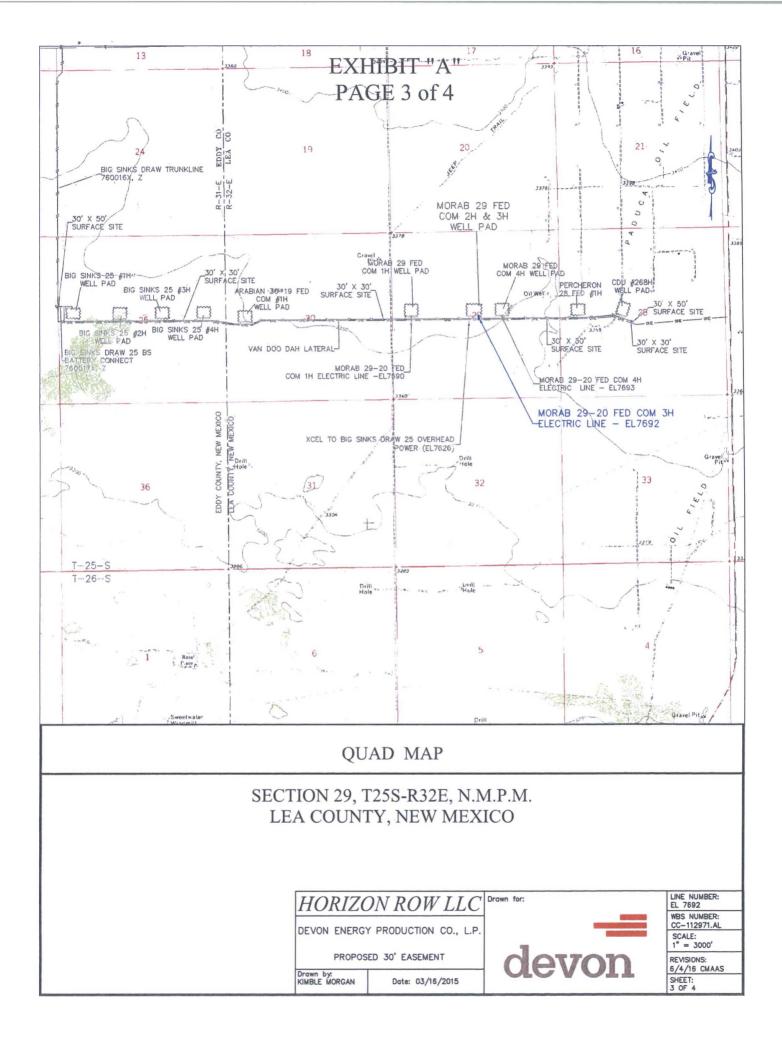
b







the second se



### SECTION 29, T25S-R32E, N.M.P.M., LEA COUNTY, NEW MEXICO

### ELECTRIC LINE PLAT

# LEGAL DESCRIPTION

#### FOR

# DEVON ENERGY PRODUCTION COMPANY, L.P.

### **BUREAU OF LAND MANAGEMENT**

# **30' EASEMENT DESCRIPTION:**

**BEING** an easement thirty (30) feet in width lying fifteen (15) feet on the right side and fifteen (15) feet on the left side of the survey centerline described below, being out of the southeast quarter (SE <sup>1</sup>/<sub>4</sub>) and the northeast quarter (NE <sup>1</sup>/<sub>4</sub>) of Section 29, Township 25 South, Range 32 East, N.M.P.M., Lea County, New Mexico, and being out of a parcel of land owned by the Bureau of Land Management. Said centerline of easement being more particularly described as follows:

Commencing from a 1" iron pipe w/ BC 1939 for the east quarter corner of Section 29, T25S-R32E, N.M.P.M., Lea County, New Mexico;

Thence S 87°18'07" E a distance of 2520.41' to the **Point of Beginning** of this easement having coordinates of Northing=401097.24, Easting=738449.11 feet and continuing the following course;

Thence N 00°00'03" W a distance of 118.21' to the **Point of Ending** having coordinates of Northing=401215.45 Easting=738449.11 feet in the northeast quarter of Section 29, T25S-R32E, N.M.P.M., Lea County, New Mexico, from said point a 1" iron pipe for the east quarter corner of Section 29, T25S-R32E bears N 89°59'25" E a distance of 2517.62', covering **118.21' or 7.16 rods** and having an area of **0.081 acres**.

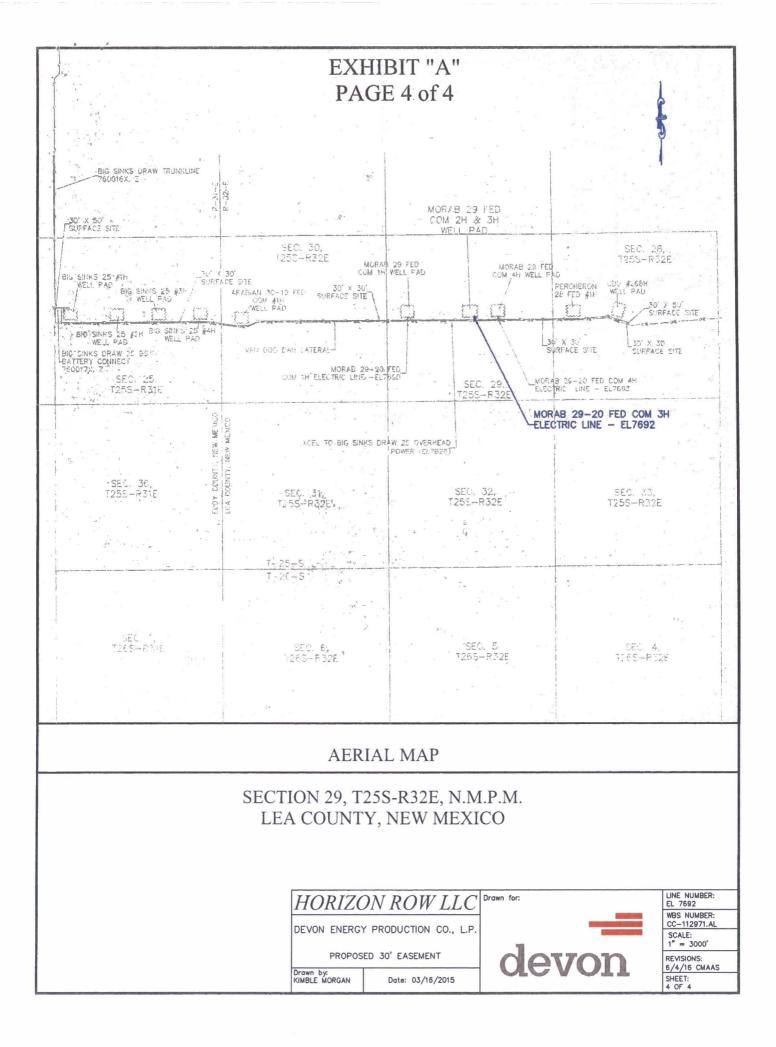
### NOTES:

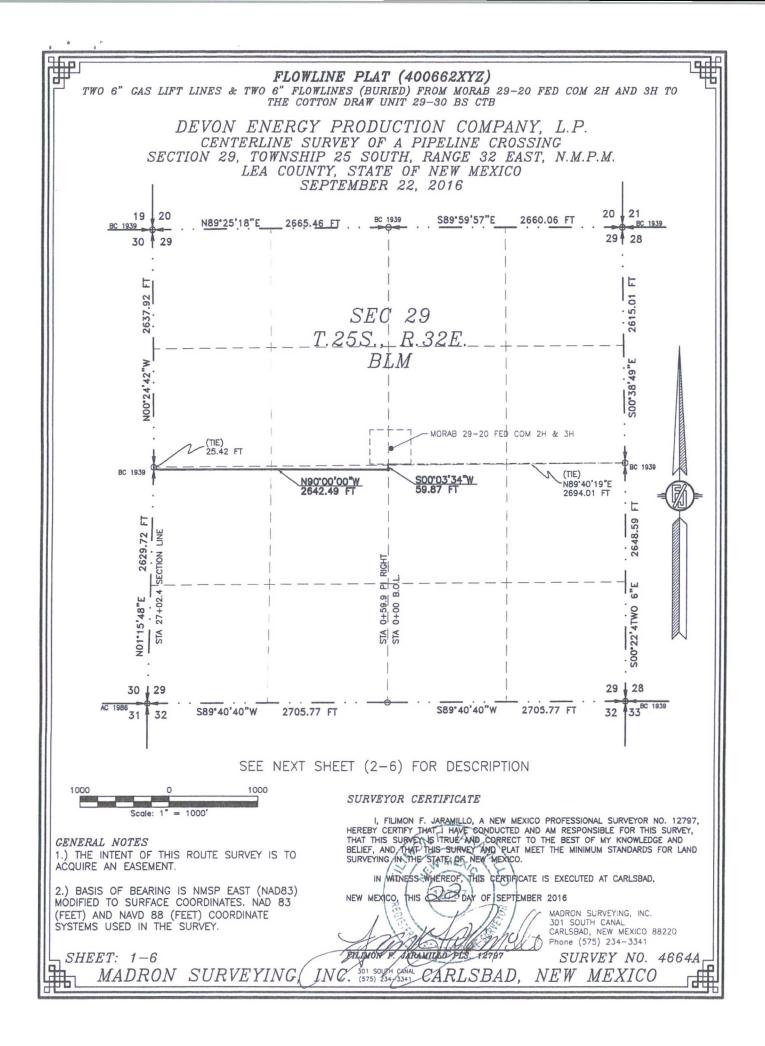
Bearings, distances and coordinates shown herein are based on New Mexico State Plane Coordinate System, NAD 83, East Zone 3001, US Survey Feet, all distances are grid.

I, B.L. Laman, New Mexico PLS No. 22404, hereby certify this survey to reflect an actual survey made on the ground under my supervision. This survey meets the minimum standards for surveying in New Mexico.

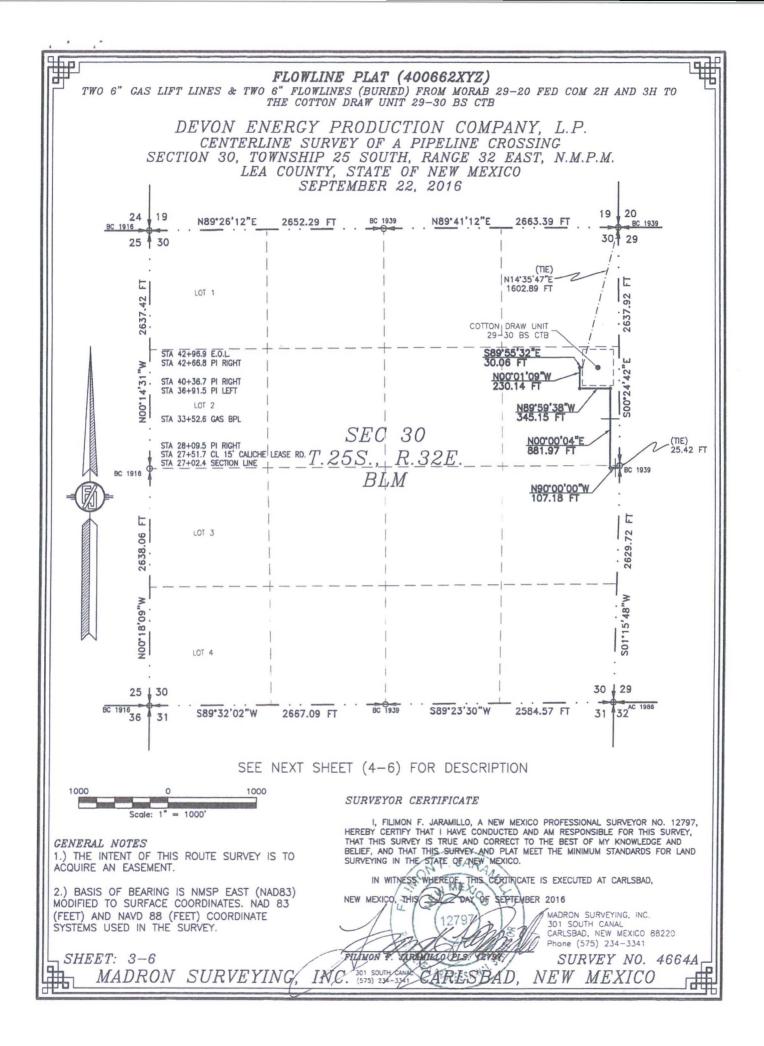
B.L. Laman PLS# 22404 Date Signed: 06/15/2016 Horizon Row, LLC 571 State Street Jasper, TX (409) 202-5111 75951 Employee of Horizon Row, LLC







	CONTRACT OF A DESCRIPTION
	794
<b>FLOWLINE PLAT (400662XYZ)</b> TWO 6" GAS LIFT LINES & TWO 6" FLOWLINES (BURIED) FROM MORAB 29-20 FED COM 2H AND 3H TO THE COTTON DRAW UNIT 29-30 BS CTB	-46
DEVON ENERGY PRODUCTION COMPANY, L.P. CENTERLINE SURVEY OF A PIPELINE CROSSING SECTION 29, TOWNSHIP 25 SOUTH, RANGE 32 EAST, N.M.P.M. LEA COUNTY, STATE OF NEW MEXICO SEPTEMBER 22, 2016	
DESCRIPTION A STRIP OF LAND 30 FEET WIDE CROSSING BUREAU OF LAND MANAGEMENT LAND IN SECTION 29, TOWNSHIP 25 SOUTH, RANGE 32 EAST, N.M.P.M., LEA COUNTY, STATE OF NEW MEXICO AND BEING 15 FEET EACH SIDE OF THE FOLLOWING DESCRIBED CENTERLINE SURVEY:	
BEGINNING AT A POINT WITHIN THE SE/4 NW/4 OF SAID SECTION 29, TOWNSHIP 25 SOUTH, RANGE 32 EAST, N.M.P.M., WHENCE THE EAST QUARTER CORNER OF SAID SECTION 29, TOWNSHIP 25 SOUTH, RANGE 32 EAST, N.M.P.M. BEARS N89'40'19"E, A DISTANCE OF 2694.01 FEET; THENCE SOO'03'34"W A DISTANCE OF 59.87 FEET TO AN ANGLE POINT OF THE LINE HEREIN DESCRIBED;	
THENCE N90'00'W A DISTANCE OF 2642.49 FEET THE TERMINUS OF THIS CENTERLINE SURVEY, WHENCE THE WEST QUARTER CORNER OF SAID SECTION 29, TOWNSHIP 25 SOUTH, RANGE 32 EAST, N.M.P.M. BEARS N01'15'48"E, A DISTANCE OF 25.42 FEET;	
SAID STRIP OF LAND BEING 2702.36 FEET OR 163.77 RODS IN LENGTH, CONTAINING 1.862 ACRES MORE OR LESS AND BEING ALLOCATED BY FORTIES AS FOLLOWS:	
SE/4 NW/4 9.76 L.F. 0.59 RODS 0.007 ACRES NE/4 SW/4 1368.92 L.F. 82.96 RODS 0.943 ACRES NW/4 SW/4 1323.68 L.F. 80.22 RODS 0.912 ACRES	
SURVEYOR CERTIFICATE	
I, FILIMON F. JARAMILLO, A NEW MEXICO PROFESSIONAL SURVEYOR NO. 12 GENERAL NOTES 1.) THE INTENT OF THIS ROUTE SURVEY IS TO ACQUIRE AN EASEMENT.	VEY, D
2.) BASIS OF BEARING IS NMSP EAST (NAD83) MODIFIED TO SURFACE COORDINATES. NAD 83 (FEET) AND NAVD 88 (FEET) COORDINATE SYSTEMS USED IN THE SURVEY.	
SHEET: 2-6 MADRON SURVEYING, INC. 301 SOLFT CARLSBAD, NEW MEXICO	



É		
	<b>FLOWLINE PLAT (400662XYZ)</b> TWO 6" GAS LIFT LINES & TWO 6" FLOWLINES (BURIED) FROM MORAB 29-20 FED COM 2H AND 3H TO THE COTTON DRAW UNIT 29-30 BS CTB	
	DEVON ENERGY PRODUCTION COMPANY, L.P. CENTERLINE SURVEY OF A PIPELINE CROSSING SECTION 30, TOWNSHIP 25 SOUTH, RANGE 32 EAST, N.M.P.M. LEA COUNTY, STATE OF NEW MEXICO SEPTEMBER 22, 2016	
	DESCRIPTION A STRIP OF LAND 30 FEET WIDE CROSSING BUREAU OF LAND MANAGEMENT LAND IN SECTION 30, TOWNSHIP 25 SOUTH, RANGE 32 EAST, N.M.P.M., LEA COUNTY, STATE OF NEW MEXICO AND BEING 15 FEET EACH SIDE OF THE FOLLOWING DESCRIBED CENTERLINE SURVEY:	
	BEGINNING AT A POINT WITHIN THE NE/4 SE/4 OF SAID SECTION 30, TOWNSHIP 25 SOUTH, RANGE 32 EAST, N.M.P.M., WHENCE THE EAST QUARTER CORNER OF SAID SECTION 30, TOWNSHIP 25 SOUTH, RANGE 32 EAST, N.M.P.M. BEARS N01*15'48"E, A DISTANCE OF 25.42 FEET;	
	THENCE N90'00'0'W A DISTANCE OF 107.18 FEET TO AN ANGLE POINT OF THE LINE HEREIN DESCRIBED; THENCE N00'00'04"E A DISTANCE OF 881.97 FEET TO AN ANGLE POINT OF THE LINE HEREIN DESCRIBED; THENCE N89'59'38"W A DISTANCE OF 345.15 FEET TO AN ANGLE POINT OF THE LINE HEREIN DESCRIBED; THENCE N00'01'09"W A DISTANCE OF 230.14 FEET TO AN ANGLE POINT OF THE LINE HEREIN DESCRIBED; THENCE S89'55'32"E A DISTANCE OF 30.06 FEET THE TERMINUS OF THIS CENTERLINE SURVEY, WHENCE THE NORTHEAST CORNER OF SAID SECTION 30, TOWNSHIP 25 SOUTH, RANGE 32 EAST, N.M.P.M. BEARS N14'35'47"E, A DISTANCE OF 1602.89 FEET;	
	SAID STRIP OF LAND BEING 1594.50 FEET OR 96.64 RODS IN LENGTH, CONTAINING 1.098 ACRES MORE OR LESS AND BEING ALLOCATED BY FORTIES AS FOLLOWS:	
	NE/4 SE/4 131.78 L.F. 7.99 RODS 0.091 ACRES SE/4 NE/4 1462.72 L.F. 88.65 RODS 1.007 ACRES	
	SURVEYOR CERTIFICATE	
	I, FILMON F. JARAMILLO, A NEW MEXICO PROFESSIONAL SURVEYOR NO. 12 GENERAL NOTES 1.) THE INTENT OF THIS ROUTE SURVEY IS TO ACQUIRE AN EASEMENT.	EY,
	2.) BASIS OF BEARING IS NMSP EAST (NAD83) MODIFIED TO SURFACE COORDINATES. NAD 83 (FEET) AND NAVD 88 (FEET) COORDINATE SYSTEMS USED IN THE SURVEY.	
	SHEET: 4-6 MADDONI SURVEYING INC SUISOUTH GARA CAPTICED AD NETW MEYICO	44
	MADRON SURVEYING, INC. (375) 234-334 CARLSBAD, NEW MEXICO	I

and the second second

