

ALL BEARINGS, DISTANCES, AND COORDINATE VALUES CONTAINED HEREON ARE GRID BASED UPON THE NEW MEXICO STATE PLANE COORDINATE SYSTEM, EAST ZONE OF THE NORTH AMERICAN DATUM 1927, U.S. SURVEY FEET

SCALE: NTS

THIS EASEMENT/SERVITUDE LOCATION SHOWN HEREON HAS BEEN SURVEYED ON THE GROUND UNDER MY SUPERVISION AND PREPARED ACCORDING TO THE EVIDENCE FOUND AT THE TIME OF SURVEY, AND DATA PROVIDED BY EOG RESOURCES, INC. THIS CERTIFICATION IS MADE AND LIMITED TO THOSE PERSONS OR ENTITIES SHOWN ON THE FACE OF THIS PLAT AND IS NON-TRANSFERABLE. THIS SURVEY IS CERTIFIED FOR THIS TRANSACTION ONLY.

#3H LATITUDE \_

LEASE NAME & WELL NO .: .

N 32.1158259



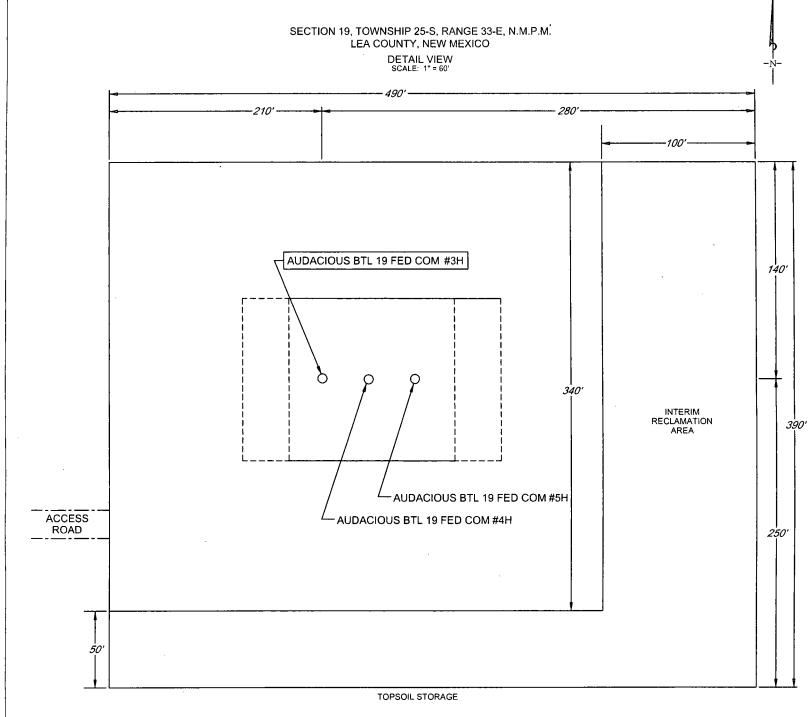
1400 EVERMAN PARKWAY, Stc. 197 - FT. WORTH, TEXAS 76140
TELEPHONE: (417) 744-7512 - FAX (817) 744-7548
2903 NORTH BIG SPRING - MIDLAND, TEXAS 79705
TELEPHONE: (432) 682-1653 OR (800) 767-1653 - FAX (432) 682-1743
WWW.TOPOGRAPHIC.COM

W 103.6055670

AUDACIOUS BTL 19 FED COM #3H

#3H LONGITUDE \_

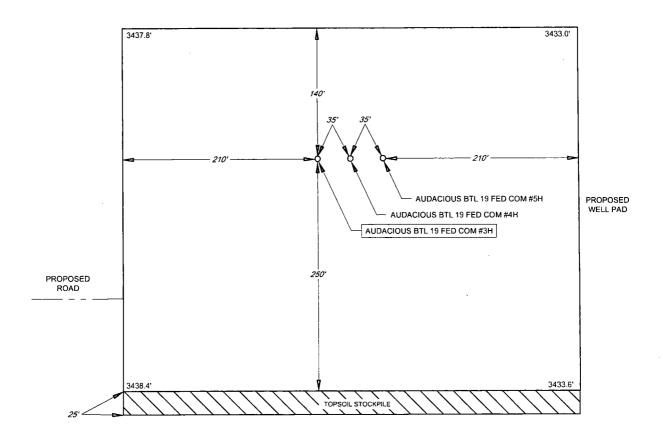
## EXHIBIT 2C RECLAMATION AND FACILITY DIAGRAM - PRODUCTION FACILITIES DIAGRAM



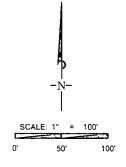


SECTION 19, TOWNSHIP 25-S, RANGE 33-E, N.M.P.M. LEA COUNTY, NEW MEXICO

DETAIL VIEW SCALE: 1" = 100'



AUDACIOUS BTL 19 FED COM #3H LEASE NAME & WELL NO .: \_ #3H LATITUDE \_\_\_\_\_N 32.1158259 W 103.6055670 #3H LONGITUDE



ALL BEARINGS, DISTANCES, AND COORDINATE VALUES CONTAINED HEREON ARE GRID BASED UPON THE NEW MEXICO STATE PLANE COORDINATE SYSTEM, EAST ZONE OF THE NORTH AMERICAN DATUM 1927, U.S. SURVEY FEET

THIS PROPOSED PAD SITE LOCATION SHOWN HEREON HAS BEEN SURVEYED ON THE GROUND UNDER THIS PROFUSED HAS SHE DUCKNOWN THEREON HAS BEEN SWETER ON THE STRONG ONCE.

WY SUPERVISION AND PREPARED ACCORDING TO THE EVIDENCE FOUND AT THE TIME OF SURVEY,

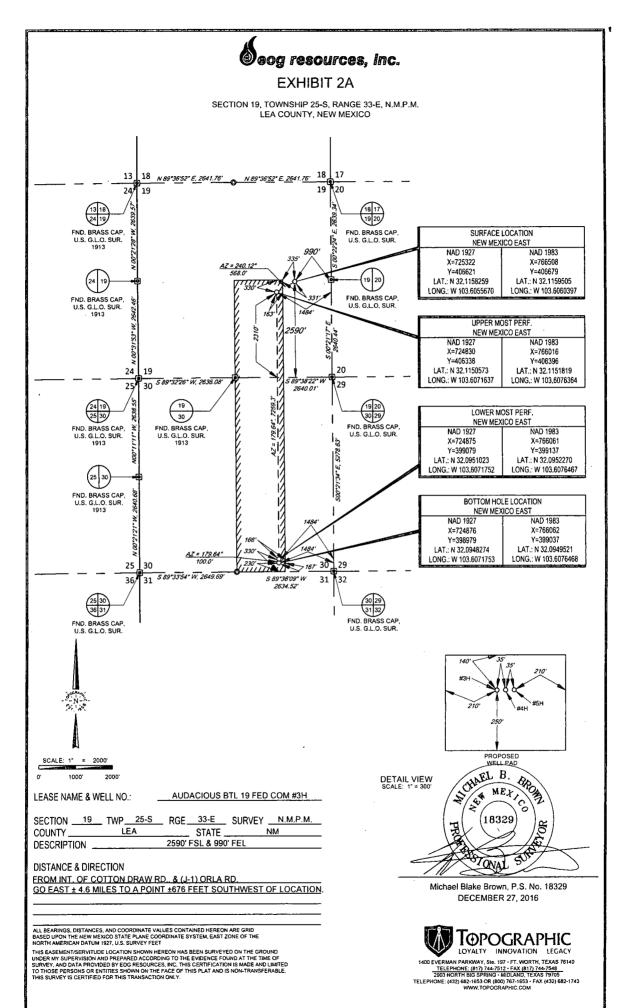
AND DATA PROVIDED BY EGG RESOURCES, INC. THIS CERTIFICATION IS MADE AND LIMITED TO THOSE

PERSONS OR ENTITIES SHOWN ON THE FACE OF THIS PLAT AND IS NON-TRANSFERABLE. THIS

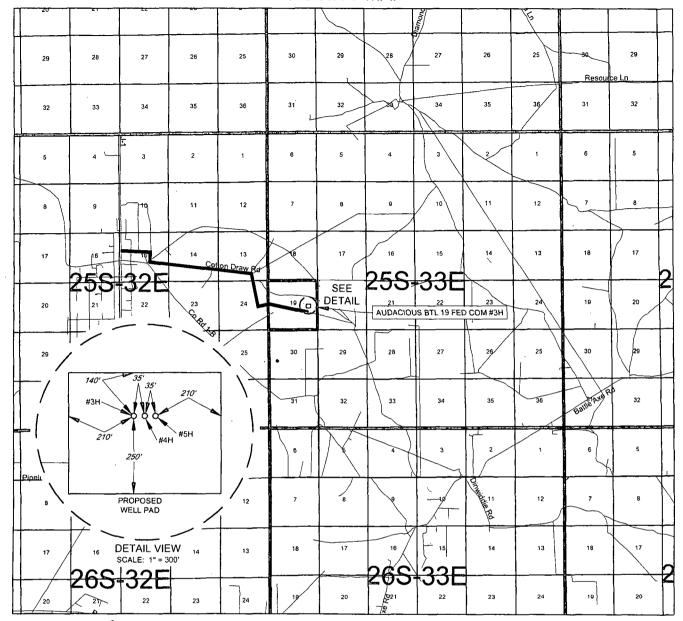
SURVEY IS CERTIFIED FOR THIS TRANSACTION ONLY.



1400 EVERMAN PARKWAY, Ste. 197 • FT. WORTH, TEXAS 76140 TELEPHONE: (817) 744-7512 • FAX (817) 744-7548 2903 NORTH BIG SPRING • MIDLAND, TEXAS 79705 TELEPHONE: (432) 682-1653 OR (800) 767-1653 • FAX (432) 682-1743 WWW.TOPOGRAPHIC.COM



## EXHIBIT 2 VICINITY MAP



# eog resources, inc.

LEASE NAME & WELL NO.:	AUDACIOUS BTL 19 FED COM #3H						
SECTION 19 TWP 25-S COUNTY LEA	RGE 33-E SURVEY N.M.P.M. STATE NM						
DESCRIPTION	2590' FSL & 990' FEL						
DISTANCE & DIRECTION FROM INT. OF COTTON DRAW F	RD., & (J-1) ORLA RD.						
GO EAST ± 4.6 MILES TO A POIN	NT ±676 FEET SOUTHWEST OF LOCATION.						

THIS EASEMENT/SERVITUDE LOCATION SHOWN HEREON HAS BEEN SURVEYED ON THE GROUND UNDER MY SUPERVISION AND PREPARED ACCORDING TO THE EVIDENCE FOUND AT THE TIME OF SURVEY, AND DATA PROVIDED BY EGO RESOURCES, INC. THIS CERTIFICATION IS MADE AND LIMITED TO THOSE PERSONS OR ENTITIES SHOWN ON THE FACE OF THIS PLAT AND IS NON-TRANSFERABLE. THIS SURVEY IS CERTIFIED FOR THIS TRANSACTION ONLY.

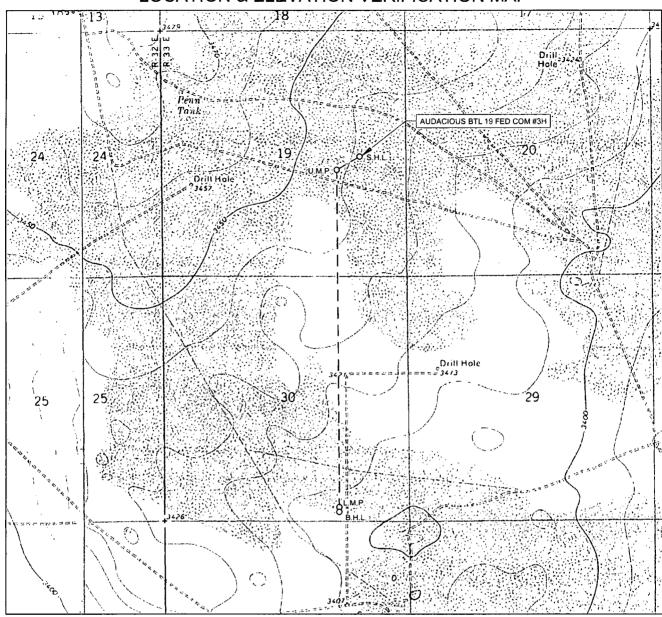
ALL BEARINGS, DISTANCES, AND COORDINATE VALUES CONTAINED HEREON ARE GRID BASED UPON THE NEW MEXICO STATE PLANE COORDINATE SYSTEM, EAST ZONE OF THE NORTH AMERICAN DATUM 1927, U.S. SURVEY FEET.





1400 EVERMAN PARKWAY, Ste. 197 - FT. WORTH, TEXAS 76140 TELEPHONE: (817) 744-7512 - FAX (817) 744-7548 2903 NORTH BIG SPRING - MIDLAND, TEXAS 79705 TELEPHONE: (432) 682-1653 OR (800) 767-1653 - FAX (432) 682-1743 WWW.TOPOGRAPHIC.COM

#### **LOCATION & ELEVATION VERIFICATION MAP**



## Seog resources, Inc.

LEASE NAME & WELL NO .:

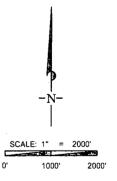
AUDACIOUS BTL 19 FED COM #3H

 SECTION
 19
 TWP
 25-S
 RGE
 33-E
 SURVEY
 N.M.P.M.

 COUNTY
 LEA
 STATE
 NM
 ELEVATION
 3437'

 DESCRIPTION
 2590' FSL & 990' FEL

LATITUDE N 32.1158259 LONGITUDE W 103.6055670



THIS EASEMENT/SERVITUDE LOCATION SHOWN HEREON HAS BEEN SURVEYED ON THE GROUND UNDER MY SUPERVISION AND PREPARED ACCORDING TO THE EVIDENCE FOUND AT THE TIME OF SURVEY, AND DATA PROVIDED BY EOR RESOURCES, INC. THIS CERTIFICATION IS MADE AND LIMITED TO THOSE PERSONS OR ENTITIES SHOWN ON THE FACE OF THIS PLAT AND IS NON-TRANSFERABLE. THIS SURVEY IS CERTIFIED FOR THIS TRANSACTION ONLY.

ALL BEARINGS, DISTANCES, AND COORDINATE VALUES CONTAINED HEREON ARE GRID BASED UPON THE NEW MEXICO STATE PLANE COORDINATE SYSTEM, EAST ZONE OF THE NORTH AMERICAN DATUM 1927, U.S. SURVEY FFFT



1400 EVERMAN PARKWAY, Ste. 197 • FT. WORTH, TEXAS 76140

TELEPHONE: (817) 744-7512 • FAX (817) 744-7548

2903 NORTH BIG SPRING • MIDLAND, TEXAS 79705

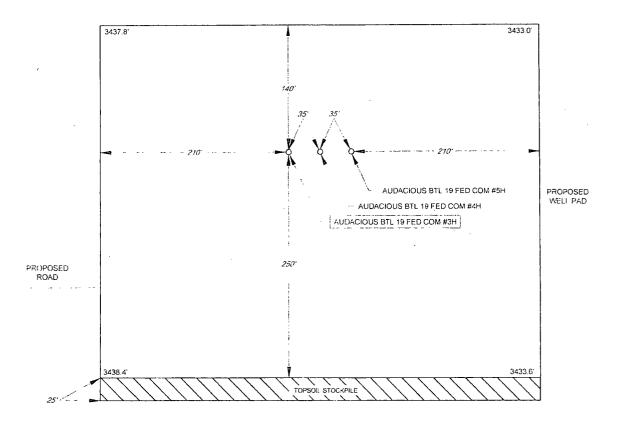
TELEPHONE: (432) 682-1653 OR (800) 767-1653 • FAX (432) 682-1743

WWW.TOPOGRAPHIC.COM



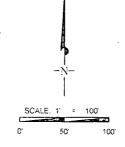
SECTION 19, TOWNSHIP 25-S, RANGE 33-E, N.M.P.M. LEA COUNTY. NEW MEXICO

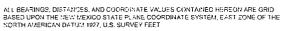
DETAIL VIEW SCALE: 1" = 100"



 LEASE NAME & WELL NO.:
 AUDACIOUS BTL 19 FED COM #3H

 #3H LATITUDE
 N 32.1158259
 #3H LONGITUDE
 W 103.6055670





THIS PROPOSED PAD SITE LOCATION SHOWN HEREON HAS BEEN SURVEYED ON THE GROUND UNDER MY SUPERVISION AND PREPARED ACCORDING TO THE EVIDENCE FOULD AT THE TIME OF SURVEY. AND DATA PROVIDED BY EGG RESOURCES, INC. THIS CERTIFICATION IS MADE AND LIMITED TO THOSE PERSONS OR ENTITIES SHOWN ON THE FACE OF THIS PLAT AND IS NON-TRANSFERABLE. THIS SURVEY IS CERTIFIED FOR THIS TRANSACTION ONLY.



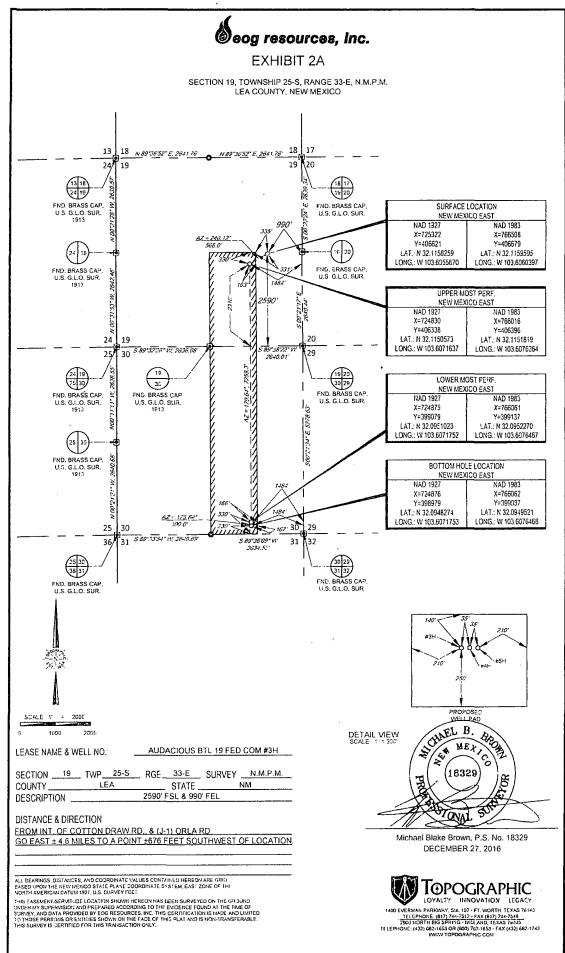
. 1400 EVERMAN PARKWAY, Stc. 197 - FT. WORTH, TEXAS 76140

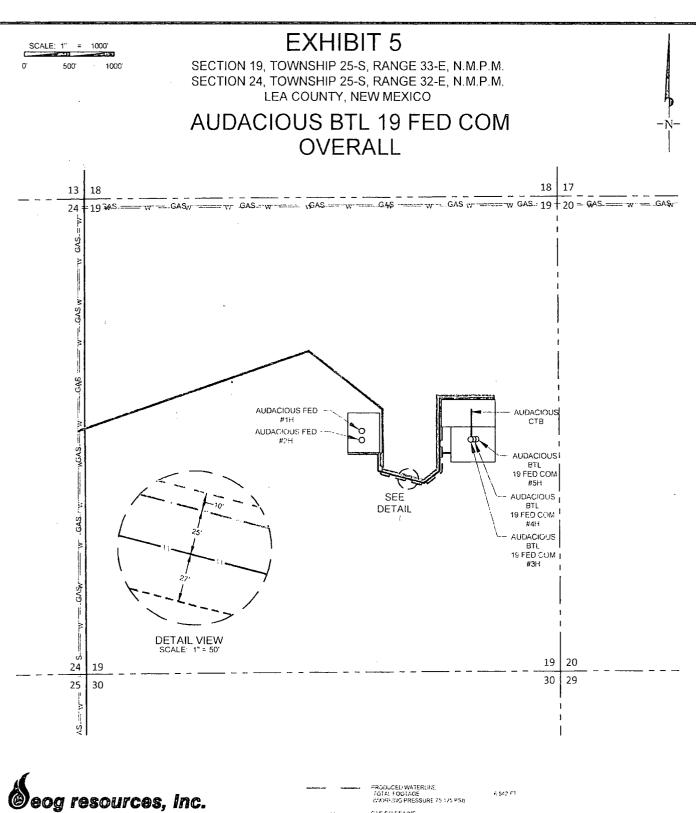
<u>TELEPHONE: (817) 744-7512 - FAX (817) 744-7548</u>

2903 NORTH BIG SPRING - MIDLARD, TEXAS 79705

TELEPHONE: (432) 662-1653 OR (800) 787-1653 - FAX (432) 662-1743

WWW TOPGISRAPHIC COM

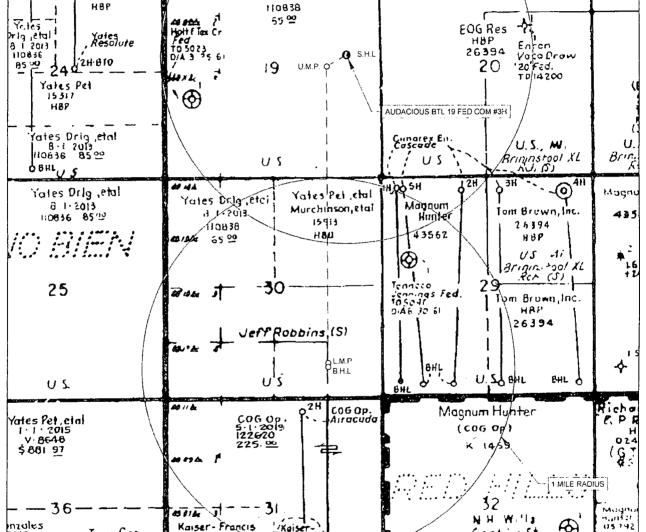




L				
AUDACIOUS BTL	REVISION:			
19 FED COM				
OVERALL				
DATE: 12/28/16				
FILE:SK_AUDACIOUS_BT_19FEDCOM_OVERALL				
DRAWN BY: G.J.U.				
SHEET: 1 OF 1				

-	PRODUCED WATERUNE FOTAL FOOTAGE (WORKING PRESSURE 75-125 PSI)	6 542 FT
Manager (1 Appendix)	GAS SALES LINE TOTAL FOOTAGE (WORKING PRESSURE 75-125 PSI)	6,5u1 F1
	#17 LEZ STEEL FLOWLING #10 E #20 TO CTD	2 693 FT
	4 FULL STEEL FLOWING #3H #4H 5 #2H TO 018	311 17
	PROPOSED LEASE RD TOTAL FOOTAGE	1,595 F7

#### **EXHIBIT 3** eog resources, inc. SECTION 19, TOWNSHIP 25-S, RANGE 33-E, N.M.P.M. LEA COUNTY, NEW MEXICO \* 43 to 1000 2.3Mil ₩ Henkamer 4 B L Boss-Foo 1 1 MILE RADIUS 10 5063 DA 8-3-67 U.Š US Yates Orlg., etal 0 B 1 . 2013 110838 55 20



ALL BEARINGS, DISTANCES, AND COORDINATE VALUES CONTAINED HEREON ARE GRID BASED UPON THE NEW MEXICO STATE PLANE COORDINATE SYSTEM, EAST ZONE OF THE NORTH AMERICAN DATUM 1927, U.S. SURVEY FEET

Tenn Gas

Rich-Boss

inzales 2015 49 1. 93

SCALE: NTS

Patoil

US (6)2H

Union- Fed

T0 4957 D/A 9 16 10

Mobil

15912

THIS EASEMENT/SERVITUDE LOCATION SHOWN HEREON HAS BEEN SURVEYED ON THE GROUND UNDER MY SUPERVISION AND PREPARED ACCORDING TO THE EVIDENCE FOUND AT THE TIME OF SURVEY, AND DATA PROVIDED BY EGG RESOURCES, INC. THIS CERTIFICATION IS MADE AND LIMITED TO THOSE PERSONS OR ENTITIES SHOWN ON THE FACE OF THIS PLAT AND IS NON-TRANSFERABLE. THIS SURVEY IS CERTIFIED FOR THIS TRANSACTION ONLY.

#3H LATITUDE \_

Kaiser - Francis

HBP

15321

N 32.1158259

LEASE NAME & WELL NO .: .

Koiser-

Francis

HBP

\$37

AUDACIOUS BTL 19 FED COM #3H

#3H LONGITUDE \_



**(** 

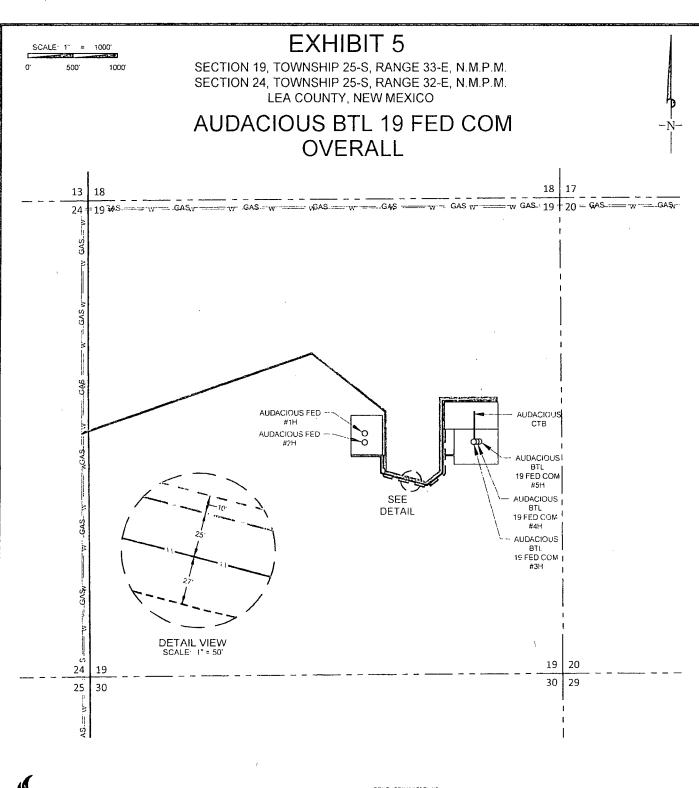
HBU

Cont: 5+

5030

TELEPHONE: (817) 744-7512 · FAX (817) 744-7548 2903 NORTH BIG SPRING · MIDLAND, TEXAS 79705 TELEPHONE: (432) 682-1653 OR (800) 767-1653 • FAX (432) 682-1743 WWW.TOPOGRAPHIC.COM

W 103.6055670



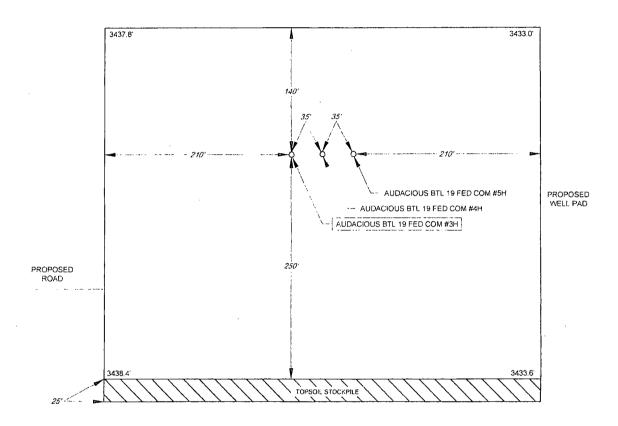
	95. IIIG.	110x1 3x2 1 1100 3x2 1 3 x3					
	<del></del>		GAS SALES LINE TOTAL POUTAGE (MORKING PRESSURE 75 175 PS)	4.561 F1			
AUDACIOUS BTL 19 FED COM	REVISION:		at FIE / SIEFE FLOWLINE =:+-8 =2+ TO CTB	2 698 FT			
OVERALL		<del></del>	4 FLEX STEEL FLOWLINE #3H #4H & #2H TO OTE	311 61			
DATE: 12/28/16			PROPOSED LEASE RD FOTAL FOOTAGE	1,595 #1			
FILE:SK_AUDACIOUS_BT_19FEDCOM_OVERALL							
DRAWN BY: G.J.U.							
SHEET: 1 OF 1							
	7.5	URVEYIEOG_MIÐJARÐFAÐBAÐÐUÐS_BTI_19_	FFD_COM_#3HIFINAL_PRODUCTS\SKETC	HISK_AUDACIOUS_87_197EDCOM_DVERAIT TIWG			

Articleschisches schreibigligen	PRUDUCED WATERUNE TOTAL FOOTAGE -(WORFING PRESSURE 75 125 PSI)	6 547 FT
34.	GAS SALERILINE TOTAL POUTAGE (MORAING PRETSURE 75 175 PS)	6,561 F1
	41 F.L. STEEL FLOWLING #114 & #2H TO CTB	2 698 FT
<del></del> , <del></del> -	4 FLEX STEEL FLOWERS #34 #44 & #24 TO OTE	31157
	PROPOSED LEASE RO FOTAL FOOTAGE	1,595 F1




SECTION 19, TOWNSHIP 25-S, RANGE 33-E, N.M.P.M. LEA COUNTY. NEW MEXICO

DETAIL VIEW SCALE: 1" = 100"



AUDACIOUS BTL 19 FED COM #3H LEASE NAME & WELL NO .: \_ #3H LATITUDE N 32 1158259 W 103.6055670 #3H LONGITUDE \_\_\_\_



ALL BEARINGS, DISTANCES, AND COORDINATE VALUES CONTAINED HEREON ARE GRID BASED UPON THE NEW MEXICO STATE PLANE COORDINATE SYSTEM, EAST ZONE OF THE NORTH AMERICAN DATUM 1927, U.S. SURVEY FEET

THIS PROPOSED PAD SITE LOCATION SHOWN HEREON HAS BEEN SURVEYED ON THE GROUND UNDER LLY SUPERVISION AND PREPARED ACCORDING TO THE EVIDENCE FOUND AT THE TIME OF SURVEY, AND DATA PROVIDED BY EOG RESOURCES, INC. THIS CERTIFICATION IS MADE AND LIMITED TO THOSE PERSONS OR ENTITIES SHOWN ON THE FACE OF THIS PLAT AND IS NON-TRANSFERABLE. THIS SURVEY IS CERTIFIED FOR THIS TRANSACTION ONLY.



1400 EVERMAN PARKWAY, Ste. 197 • FT. WORTH, TEXAS 76140 TELEPHONE: (31) 747-752-752 FAX (817) 747-588
7903 NORTH BIG SPRING - MIDLAND, TEXAS 79705
TELEPHONE: (432) 682-1653 OR (800) 767-1653 - FAX (432) 682-1743
WWW.TOPOGRAPHIC.COM

## EXHIBIT 2 VICINITY MAP

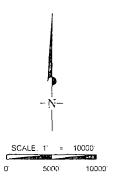
					VIO	ו וואוו							
25			100			1		among,		15			
29	28	27	26	25	30	29	28	21	26	25	Rescu	}∮ ca Ln	
32	33	34	36	36	31		>>0/5	34	35	36	31	32	
5	4 '	ر- ا ا	2	1	Ġ	5	4	3	2	·	6	5	
5	9	10	11	:2	7	8	9	5	12	5	₹. 1   \	8	1
17	1. (1. (1. (1. (1. (1. (1. (1. (1. (1. (		14 Col	13 on Draw Rd	7 TE	17	250	15	14	0	18	/ / 17	
76	255	22	2 Caka k	24		SEE DETAIL	AUDACIOL	US BTL 19 FE	23 COM #3H	7	;9	20	Z Z
25	,	25'		25	30	29	.26	27	26	25	36	29	
	#3H	35' 35' \\\\\\\\\\\\\\\\\\\\\\\\\\\\\\\\\\\\	210'		- 51	32	32	34	35	- To -	Earle Two E	37	
	210	#4F	`#5H ⊣		ë		3 - )	3	2 /		6)	5	
Pinel:		PROPOSED WELL PAD		12	7	8		-10	Dinningtie Rd	17	7	5	
17		DETAIL VIE	00°	:3	18	- 17	266	225	11	:3	19	1	2
/20	26S-	32L	23	24	19	20	200	33L "	23	24	1	20	Z

## Seog resources, inc.

LEASE NAME & WELL NO.:	AUDACIOUS BTL 19 FED COM #3H					
SECTION 19 TWP 25-S COUNTY LEA	RGE 33-E SURVEY N.M.P.M. STATE NM					
DESCRIPTION						
DISTANCE & DIRECTION  FROM INT. OF COTTON DRAW RD & (J-1) ORLA RD.  GO EAST ± 4.6 MILES TO A POINT ±676 FEET SOUTHWEST OF LOCATION.						

THIS EASEMENT UPEN CATION SHOWS HEREDS HAS BEES SURVEYED OF THE GROUDD UNDER MESUPERVISION AND PREPARED ACCORDING TO THE EVIDENCY. FOUND AT THE TIME OF SURVEY, AND DATA PROVISED BY BOS RESOURCES, INC. THIS CERTIFICATION IS MADE AND LIMITED TO THOSE PERSONS OR ENTITIES FROM TON THE FACE OF THIS PLAT AND IS HON-TRANSFERABLE. THIS SURVEY IS CERTIFIED FOR THIS TRANSACTION OBLY.

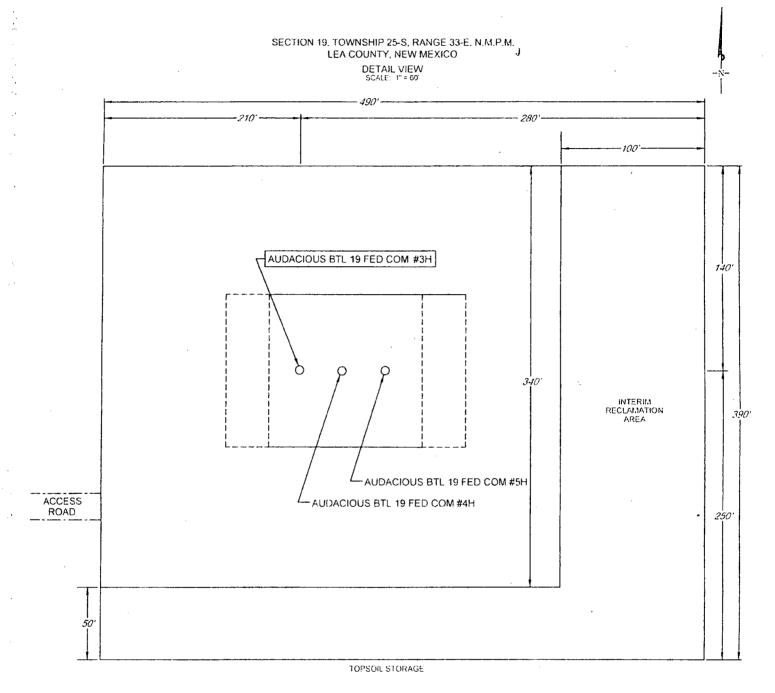
ALL BEARINGS DISTANCES, AND COORDINATE VALUES COLD ARIED HEREON ARE GRID BASED UPON THE REW MEXICO STATE PLANE COOPDINATE SYSTEM EAST ZONE OF THE BORTH AMERICAN DATUM 1927 U.S. SURVEY FEET





1400 EVERMAN PARKWAY, Ste. 197 - FT. WORTH, TEXAS 76140 TELEPHONE: (817) 744-7512 - FAX (817) 744-7548 2903 NORTH BIG SPRING - MIDLAND, TEXAS 79705 TELEPHONE. (437) 682-633 OR (800) 767-1653 - FAX (432) 682-1743 WWW.TOFOGRAPHIC COM:

## EXHIBIT 2C RECLAMATION AND FACILITY DIAGRAM - PRODUCTION FACILITIES DIAGRAM



LEASE NAME & WELL NO.: AUDACIOUS BTL 19 FED COM #3H #3H LATITUDE N 32.1158259 #3H LONGITUDE W 103.6055670