Form 3160-3 (June 2015)		FORM APPROVED OMB No. 1004-0137
UNITED STATES DEPARTMENT OF THE INTE BUREAU OF LAND MANAGE		Expires: January 31, 2018 5. Lease Serial No. NMLC0061873B
APPLICATION FOR PERMIT TO DRIL	L OR REENTER	6. If Indian, Allotee or Tribe Name
1a. Type of work: Image: DRILL 1b. Type of Well: Image: Oil Well Image: Drift Well </td <td>TER</td> <td>7. If Unit or CA Agreement, Name and No. 8. Lease Name and Well No.</td>	TER	7. If Unit or CA Agreement, Name and No. 8. Lease Name and Well No.
Ic. Type of Completion: Hydraulic Fracturing Single	Zone Multiple Zone	CHINCOTEAGUE 8-5 FED COM 233H
2. Name of Operator DEVON ENERGY PRODUCTION COMPANY LP	/	9. API. Well No. 97899
	Phone No. (include area code) ()583-3866	MO-Field and Pool, of Exploratory WO-025 G-06-\$253206M / BONE SPRING
 Location of Well (Report location clearly and in accordance with a At surface SENW / 2314 FNL / 2150 FEL / LAT 32.1457609 At proposed prod. zone LOT 2 / 20 FNL / 2060 FEL / LAT 32. 	9/LONG -103.6955561	11. Sec. T. R. M. of Blk. and Survey or Area SEC 8 / 1255 / R32E / NMP
14. Distance in miles and direction from nearest town or post office*		12. County or Parish 13. State LEA NM
location to nearest	No of acres in lease 17. Spacin 19.31 240	Unit dedicated to this well HOBBS OCD
to nearest well drilling completed	Proposed Depth 20/BLM/ 60 feet / 18256 feet FED: CO	/BIA Bond No. in file MAR 082019 01104 I23 Estimated duration RECEIVED
3439 feet 07/	Approximate date work will start* 6/2019	23. Estimated duration 30 days
	. Attachments	·
The following, completed in accordance with the requirements of Ons (as applicable)	hore Oil and Gas Order No. 1, and the F	Hydraulic Fracturing rule per 43 CFR 3162.3-3
1. Well plat certified by a registered surveyor. 2. A Drilling Plan.	4. Bond to cover the operation Item 20 above).	ns unless covered by an existing bond on file (see
3. A Surface Use Plan (if the location is on National Forest System La SUPO must be filed with the appropriate Forest Service Office)		rmation and/or plans as may be requested by the
25. Signature (Electronic Submission)	Name (Printed/Typed) Linda Good / Ph: (405)552-6558	Date 11/06/2018
Title Regulatory Compliance Professional		
Approved by (Signature) (Electronic Submission)	Name (Printed/Typed) Cody Layton / Ph: (575)234-5959	Date 02/22/2019
Title Assistant Field Manager Lands & Minerals	Office CARLSBAD	
Application approval does not variant or certify that the applicant hol applicant to conduct operations thereon. Conditions of approval, if any are attached.	ds legal or equitable title to those rights	in the subject lease which would entitle the
Title 18 U.S.C. Section 1001 and Title 43 U.S.C. Section 1212, make of the United States any false, fictitious or fraudulent statements or rep		
Gel Rea Azlacha		

03/08/19 -CP-1

APPROVED WITH CONDITIONS

Approval Date: 02/22/2019

03/08/19

*(Instructions on page 2)

(

INSTRUCTIONS

GENERAL: This form is designed for submitting proposals to perform certain well operations, as indicated on Federal and Indian lands and leases for action by appropriate Federal agencies, pursuant to applicable Federal laws and regulations. Any necessary special instructions concerning the use of this form and the number of copies to be submitted, particularly with regard to local, area, or regional procedures and practices, either are shown below or will be issued by, or may be obtained from local Federal offices.

ITEM I: If the proposal is to redrill to the same reservoir at a different subsurface location or to a new reservoir, use this form with appropriate notations. Consult applicable Federal regulations concerning subsequent work proposals or reports on the well.

ITEM 4: Locations on Federal or Indian land should be described in accordance with Federal requirements. Consult local Federal offices for specific instructions.

ITEM 14: Needed only when location of well cannot readily be found by road from the land or lease description. A plat, or plats, separate or on the reverse side, showing the roads to, and the surveyed location of, the wen, and any other required information, should be furnished when required by Federal agency offices.

ITEMS 15 AND 18: If well is to be, or has been directionany drilled, give distances for subsurface location of hole in any present or objective productive zone.

ITEM 22: Consult applicable Federal regulations, or appropriate officials, concerning approval of the proposal before operations are started.

ITEM 24: If the proposal will involve hydraulic fracturing operations, you must comply with 43 CFR 3162.3-3, including providing information about the protection of usable water. Operators should provide the best available information about all formations containing water and their depths. This information could include date and interpretation of resistivity logs run on nearby wells. Information may also be obtained from state or tribal regulatory agencies and from local BLM offices.



The Privacy Act of 1974 and regulation in 43 CFR 2.48(d) provide that you be furnished the following information in connection with information required by this application.

AUTHORITY: 30 U.S.C. 181 et seq., 25 U.S.C. 396; 43 CFR 3160

PRINCIPAL PURPOSES: The information will be used to: (1) process and evaluate your application for a permit to drill a new oil, gas, or service wen or to reenter a plugged and abandoned well; and (2) document, for administrative use, information for the management, disposal and use of National Resource Lands and resources including (a) analyzing your proposal to discover and extract the Federal or Indian resources encountered; (b) reviewing procedures and equipment and the projected impact on the land involved; and (c) evaluating the effects of the proposed operation on the surface and subsurface water and other environmental impacts.

ROUTINE USE: Information from the record and/or the record win be transferred to appropriate Federal, State, and local or foreign agencies, when relevant to civil, criminal or regulatory investigations or prosecution, in connection with congressional inquiries and for regulatory responsibilities.

EFFECT OF NOT PROVIDING INFORMATION: Filing of this application and disclosure of the information is mandatory only if you elect to initiate a drilling or reentry operation on an oil and gas lease.

The Paperwork Reduction Act of 1995 requires us to inform you that:

The BLM conects this information to anow evaluation of the technical, safety, and environmental factors involved with drilling for oil and/or gas on Federal and Indian oil and gas leases. This information will be used to analyze and approve applications. Response to this request is mandatory only if the operator elects to initiate drilling or reentry operations on oil and gas lease. The BLM would like you to know that you do not have to respond to this or any other Federal agency-sponsored information collection unless it displays a currently valid OMB control number.

BURDEN HOURS STATEMENT: Public reporting burden for this form is estimated to average 8 hours per response, including the time for reviewing instructions, gathering and maintaining data, and completing and reviewing the form. Direct comments regarding the burden estimate or any other aspect of this form to U.S. Department of the Interior, Bureau of Land Management (1004-0137), Bureau Information Conection Clearance Officer (WO-630), 1849 C Street, N.W., Mail Stop 401 LS, Washington, D.C. 20240.

Additional Operator Remarks

Location of Well

1. SHL: SENW / 2314 FNL / 2150 FEL / TWSP: 25S / RANGE: 32E / SECTION: 8 / LAT: 32.1457609 / LONG: -103.6955561 (TVD: 0.feet, MD: 0.feet) PPP: SENW / 2544 FNL / 2060 FEL / TWSP: 25S / RANGE: 32E / SECTION: 8 / LAT: 32.145127 / LONG: -103.69527 (TVD: 10237 feet, MD: 10247 feet) BHL: LOT 2 / 20 FNL / 2060 FEL / TWSP: 25S / RANGE: 32E / SECTION: 5 / LAT: 32.1666095 / LONG: -103.695290 (TVD: 10660 feet, MD: 18256 feet)

BLM Point of Contact

Name: Deborah Ham Title: Legal Landlaw Examiner Phone: 5752345965 Email: dham@blm.gov

Review and Appeal Rights

A person contesting a decision shall request a State Director review. This request must be filed within 20 working days of receipt of the Notice with the appropriate State Director (see 43 CFR 3165.3). The State Director review decision may be appealed to the Interior Board of Land Appeals, 801 North Quincy Street, Suite 300, Arlington, VA 22203 (see 43 CFR 3165.4). Contact the above listed Bureau of Land Management office for further information.

PECOS DISTRICT DRILLING CONDITIONS OF APPROVAL

OPERATOR'S NAME:	DEVON ENERGY PRODUCTION COMPANY LP
LEASE NO.:	NMLC0061873B
WELL NAME & NO.:	233H - CHINCOTEAGUE 8-5 FED COM
SURFACE HOLE FOOTAGE:	2314'/N & 2150'/E
BOTTOM HOLE FOOTAGE	20'/N & 2060'/E
LOCATION:	SECTION 08, T25S, R32E, NMPM
COUNTY:	LEA



H2S	C Yes	I € No	
Potash	None	C Secretary	C R-111-P
Cave/Karst Potential	C Low	C Medium	CHigh
Variance	C None	Flex Hose	Other
Wellhead	Conventional	C Multibowl	© Both
Other	☐4 String Area	Capitan Reef	WIPP
Other	Fluid Filled	Cement Squeeze	Pilot Hole
Special Requirements	■ Water Disposal	COM	T Unit

A. HYDROGEN SULFIDE

Hydrogen Sulfide (H2S) monitors shall be installed prior to drilling out the surface shoe. If H2S is detected in concentrations greater than 100 ppm, the Hydrogen Sulfide area shall meet Onshore Order 6 requirements, which includes equipment and personnel/public protection items. If Hydrogen Sulfide is encountered, provide measured values and formations to the BLM.

B. CASING

- 1. The 13-3/8 inch surface casing shall be set at approximately 830 feet (a minimum of 25 feet into the Rustler Anhydrite and above the salt) and cemented to the surface.
 - a. If cement does not circulate to the surface, the appropriate BLM office shall be notified and a temperature survey utilizing an electronic type temperature survey with surface log readout will be used or a cement bond log shall be run to verify the top of the cement. Temperature survey will be run a minimum of six hours after pumping cement and ideally between 8-10 hours after completing the cement job.
 - b. Wait on cement (WOC) time for a primary cement job will be a minimum of <u>8</u> <u>hours</u> or 500 pounds compressive strength, whichever is greater. (This is to include the lead cement)

- c. Wait on cement (WOC) time for a remedial job will be a minimum of 4 hours after bringing cement to surface or 500 pounds compressive strength, whichever is greater.
- d. If cement falls back, remedial cementing will be done prior to drilling out that string.

Intermediate casing must be kept fluid filled to meet BLM minimum collapse requirement.

2. The minimum required fill of cement behind the 9-5/8 inch intermediate casing shall be set at approximately 4642 feet is:

Option 1 (Single Stage):

• Cement to surface. If cement does not circulate see B.1.a, c-d above. Cement excess is less than 25%, more cement might be required.

Option 2:

Operator has proposed a DV tool, the depth may be adjusted as long as the cement is changed proportionally. The DV tool may be cancelled if cement circulates to surface on the first stage.

- a. First stage to DV tool: Cement to circulate. If cement does not circulate off the DV tool, contact the appropriate BLM office before proceeding with second stage cement job.
- b. Second stage above DV tool:
 - Cement to surface. If cement does not circulate, contact the appropriate BLM office.
 - Cement excess is less than 25%, more cement might be required.
- 3. The minimum required fill of cement behind the 5-1/2 inch production casing is:
 - Cement should tie-back at least 200 feet into previous casing string. Operator shall provide method of verification. Cement excess is less than 25%, more cement might be required.

C. PRESSURE CONTROL

1. Variance approved to use flex line from BOP to choke manifold. Manufacturer's specification to be readily available. No external damage to flex line. Flex line to be installed as straight as possible (no hard bends).'

2.

Option 1:

- a. Minimum working pressure of the blowout preventer (BOP) and related equipment (BOPE) required for drilling below the surface casing shoe shall be **3000 (3M)** psi.
- b. Minimum working pressure of the blowout preventer (BOP) and related equipment (BOPE) required for drilling below the intermediate casing shoe shall be **5000 (5M)** psi.

Option 2:

- 1. Operator has proposed a multi-bowl wellhead assembly. This assembly will only be tested when installed on the surface casing. Minimum working pressure of the blowout preventer (BOP) and related equipment (BOPE) required for drilling below the surface casing shoe shall be **5000 (5M)** psi.
 - a. Wellhead shall be installed by manufacturer's representatives, submit documentation with subsequent sundry.
 - b. If the welding is performed by a third party, the manufacturer's representative shall monitor the temperature to verify that it does not exceed the maximum temperature of the seal.
 - c. Manufacturer representative shall install the test plug for the initial BOP test.
 - d. If the cement does not circulate and one inch operations would have been possible with a standard wellhead, the well head shall be cut off, cementing operations performed and another wellhead installed.
 - e. Whenever any seal subject to test pressure is broken, all the tests in OOGO2.III.A.2.i must be followed.

D. SPECIAL REQUIREMENT (S)

Communitization Agreement

• The operator will submit a Communitization Agreement to the Carlsbad Field Office, 620 E Greene St. Carlsbad, New Mexico 88220, at least 90 days before the anticipated date of first production from a well subject to a spacing order issued by the New Mexico Oil Conservation Division. The Communitization Agreement will include the signatures of all working interest owners in all Federal and Indian leases subject to the Communitization Agreement (i.e., operating rights owners and lessees

Page 3 of 9

of record), or certification that the operator has obtained the written signatures of all such owners and will make those signatures available to the BLM immediately upon request.

- If the operator does not comply with this condition of approval, the BLM may take enforcement actions that include, but are not limited to, those specified in 43 CFR 3163.1.
- In addition, the well sign shall include the surface and bottom hole lease numbers. <u>When the Communitization Agreement number is known, it shall also be</u> <u>on the sign.</u>

Page 4 of 9

GENERAL REQUIREMENTS

The BLM is to be notified in advance for a representative to witness:

- a. Spudding well (minimum of 24 hours)
- b. Setting and/or Cementing of all casing strings (minimum of 4 hours)
- c. BOPE tests (minimum of 4 hours)
 - Chaves and Roosevelt Counties Call the Roswell Field Office, 2909 West Second St., Roswell NM 88201. During office hours call (575) 627-0272. After office hours call (575)
 - Eddy County Call the Carlsbad Field Office, 620 East Greene St., Carlsbad, NM 88220, (575) 361-2822
 - Lea County Call the Hobbs Field Station, 414 West Taylor, Hobbs NM 88240, (575) 393-3612
- 1. Unless the production casing has been run and cemented or the well has been properly plugged, the drilling rig shall not be removed from over the hole without prior approval.
 - a. In the event the operator has proposed to drill multiple wells utilizing a skid/walking rig. Operator shall secure the wellbore on the current well, after installing and testing the wellhead, by installing a blind flange of like pressure rating to the wellhead and a pressure gauge that can be monitored while drilling is performed on the other well(s).
 - b. When the operator proposes to set surface casing with Spudder Rig
 - Notify the BLM when moving in and removing the Spudder Rig.
 - Notify the BLM when moving in the 2nd Rig. Rig to be moved in within 90 days of notification that Spudder Rig has left the location.
 - BOP/BOPE test to be conducted per Onshore Oil and Gas Order No. 2 as soon as 2nd Rig is rigged up on well.
- 2. Floor controls are required for 3M or Greater systems. These controls will be on the rig floor, unobstructed, readily accessible to the driller and will be operational at all times during drilling and/or completion activities. Rig floor is defined as the area immediately around the rotary table; the area immediately above the substructure on which the draw works are located, this does not include the dog house or stairway area.

Page 5 of 9

- 3. The record of the drilling rate along with the GR/N well log run from TD to surface (horizontal well vertical portion of hole) shall be submitted to the BLM office as well as all other logs run on the borehole 30 days from completion. If available, a digital copy of the logs is to be submitted in addition to the paper copies. The Rustler top and top and bottom of Salt are to be recorded on the Completion Report.
- A. CASING
- 1. Changes to the approved APD casing program need prior approval if the items substituted are of lesser grade or different casing size or are Non-API. The Operator can exchange the components of the proposal with that of superior strength (i.e. changing from J-55 to N-80, or from 36# to 40#). Changes to the approved cement program need prior approval if the altered cement plan has less volume or strength or if the changes are substantial (i.e. Multistage tool, ECP, etc.). The initial wellhead installed on the well will remain on the well with spools used as needed.
- <u>Wait on cement (WOC) for Potash Areas:</u> After cementing but before commencing any tests, the casing string shall stand cemented under pressure until both of the following conditions have been met: 1) cement reaches a minimum compressive strength of 500 psi for all cement blends, 2) until cement has been in place at least <u>24</u> hours. WOC time will be recorded in the driller's log.
- <u>Wait on cement (WOC) for Water Basin:</u> After cementing but before commencing any tests, the casing string shall stand cemented under pressure until both of the following conditions have been met: 1) cement reaches a minimum compressive strength of 500 psi at the shoe, 2) until cement has been in place at least <u>8 hours</u>. WOC time will be recorded in the driller's log. See individual casing strings for details regarding lead cement slurry requirements.
- 4. Provide compressive strengths including hours to reach required 500 pounds compressive strength prior to cementing each casing string. Have well specific cement details onsite prior to pumping the cement for each casing string.
- 5. No pea gravel permitted for remedial or fall back remedial without prior authorization from the BLM engineer.
- 6. On that portion of any well approved for a 5M BOPE system or greater, a pressure integrity test of each casing shoe shall be performed. Formation at the shoe shall be tested to a minimum of the mud weight equivalent anticipated to control the formation pressure to the next casing depth or at total depth of the well. This test shall be performed before drilling more than 20 feet of new hole.
- 7. If hardband drill pipe is rotated inside casing, returns will be monitored for metal. If metal is found in samples, drill pipe will be pulled and rubber protectors which have a larger diameter than the tool joints of the drill pipe will be installed prior to continuing drilling operations.

Page 6 of 9

8. Whenever a casing string is cemented in the R-111-P potash area, the NMOCD requirements shall be followed.

B. PRESSURE CONTROL

- 1. All blowout preventer (BOP) and related equipment (BOPE) shall comply with well control requirements as described in Onshore Oil and Gas Order No. 2 and API RP 53 Sec. 17.
- 2. If a variance is approved for a flexible hose to be installed from the BOP to the choke manifold, the following requirements apply: Check condition of flexible line from BOP to choke manifold, replace if exterior is damaged or if line fails test. Line to be as straight as possible with no hard bends and is to be anchored according to Manufacturer's requirements. The flexible hose can be exchanged with a hose of equal size and equal or greater pressure rating. Anchor requirements, specification sheet and hydrostatic pressure test certification matching the hose in service, to be onsite for review. These documents shall be posted in the company man's trailer and on the rig floor.
- 3. 5M or higher system requires an HCR valve, remote kill line and annular to match. The remote kill line is to be installed prior to testing the system and tested to stack pressure.
- 4. If the operator has proposed a multi-bowl wellhead assembly in the APD. The following requirements must be met:
 - a. Wellhead shall be installed by manufacturer's representatives, submit documentation with subsequent sundry.
 - b. If the welding is performed by a third party, the manufacturer's representative shall monitor the temperature to verify that it does not exceed the maximum temperature of the seal.
 - c. Manufacturer representative shall install the test plug for the initial BOP test.
 - d. Whenever any seal subject to test pressure is broken, all the tests in OOGO2.III.A.2.i must be followed.
 - e. If the cement does not circulate and one inch operations would have been possible with a standard wellhead, the well head shall be cut off, cementing operations performed and another wellhead installed.
- 5. The appropriate BLM office shall be notified a minimum of 4 hours in advance for a representative to witness the tests.
 - a. In a water basin, for all casing strings utilizing slips, these are to be set as soon as the crew and rig are ready and any fallback cement remediation has been done. The casing cut-off and BOP installation can be initiated four hours after installing the slips, which will be approximately six hours after bumping the

plug. For those casing strings not using slips, the minimum wait time before cut-off is eight hours after bumping the plug. BOP/BOPE testing can begin after cut-off or once cement reaches 500 psi compressive strength (including lead when specified), whichever is greater. However, if the float does not hold, cut-off cannot be initiated until cement reaches 500 psi compressive strength (including lead when specified).

- b. In potash areas, for all casing strings utilizing slips, these are to be set as soon as the crew and rig are ready and any fallback cement remediation has been done. For all casing strings, casing cut-off and BOP installation can be initiated at twelve hours after bumping the plug. However, **no tests** shall commence until the cement has had a minimum of 24 hours setup time.
- c. The tests shall be done by an independent service company utilizing a test plug not a cup or J-packer. The operator also has the option of utilizing an independent tester to test without a plug (i.e. against the casing) pursuant to Onshore Order 2 with the pressure not to exceed 70% of the burst rating for the casing. Any test against the casing must meet the WOC time for water basin (8 hours) or potash (24 hours) or 500 pounds compressive strength, whichever is greater, prior to initiating the test (see casing segment as lead cement may be critical item).
- d. The test shall be run on a 5000 psi chart for a 2-3M BOP/BOP, on a 10000 psi chart for a 5M BOP/BOPE and on a 15000 psi chart for a 10M BOP/BOPE. If a linear chart is used, it shall be a one hour chart. A circular chart shall have a maximum 2 hour clock. If a twelve hour or twenty-four hour chart is used, tester shall make a notation that it is run with a two hour clock.
- e. The results of the test shall be reported to the appropriate BLM office.
- f. All tests are required to be recorded on a calibrated test chart. A copy of the BOP/BOPE test chart and a copy of independent service company test will be submitted to the appropriate BLM office.
- g. The BOP/BOPE test shall include a low pressure test from 250 to 300 psi. The test will be held for a minimum of 10 minutes if test is done with a test plug and 30 minutes without a test plug. This test shall be performed prior to the test at full stack pressure.
- h. BOP/BOPE must be tested by an independent service company within 500 feet of the top of the Wolfcamp formation if the time between the setting of the intermediate casing and reaching this depth exceeds 20 days. This test does not exclude the test prior to drilling out the casing shoe as per Onshore Order No. 2.
- C. DRILLING MUD

Mud system monitoring equipment, with derrick floor indicators and visual and audio alarms, shall be operating before drilling into the Wolfcamp formation, and shall be used until production casing is run and cemented.

D. WASTE MATERIAL AND FLUIDS

All waste (i.e. drilling fluids, trash, salts, chemicals, sewage, gray water, etc.) created as a result of drilling operations and completion operations shall be safely contained and disposed of properly at a waste disposal facility. No waste material or fluid shall be disposed of on the well location or surrounding area.

Porto-johns and trash containers will be on-location during fracturing operations or any other crew-intensive operations.

PECOS DISTRICT SURFACE USE CONDITIONS OF APPROVAL

OPERATOR'S NAME:	DEVON ENERGY PRODUCTION COMPANY LP
LEASE NO.:	
WELL NAME & NO.:	233H - CHINCOTEAGUE 8-5 FED COM
SURFACE HOLE FOOTAGE:	2314'/N & 2150'/E
BOTTOM HOLE FOOTAGE	20'/N & 2060'/E
LOCATION:	SECTION 08, T25S, R32E, NMPM
COUNTY:	LEA

TABLE OF CONTENTS

Standard Conditions of Approval (COA) apply to this APD. If any deviations to these standards exist or special COAs are required, the section with the deviation or requirement will be checked below.

Per Ar No	neral Provisions rmit Expiration chaeology, Paleontology, and Historical Sites xious Weeds ecial Requirements Lesser Prairie-Chicken Timing Stipulations Below Ground-level Abandoned Well Marker
	Range
Co	nstruction
	Notification
	Topsoil
	Closed Loop System
	Federal Mineral Material Pits
	Well Pads
	Roads
Ro	ad Section Diagram
	oduction (Post Drilling)
	Well Structures & Facilities
	Pipelines
	Electric Lines

Interim Reclamation

Final Abandonment & Reclamation

I. GENERAL PROVISIONS

The approval of the Application For Permit To Drill (APD) is in compliance with all applicable laws and regulations: 43 Code of Federal Regulations 3160, the lease terms, Onshore Oil and Gas Orders, Notices To Lessees, New Mexico Oil Conservation Division (NMOCD) Rules, National Historical Preservation Act As Amended, and instructions and orders of the Authorized Officer. Any request for a variance shall be submitted to the Authorized Officer on Form 3160-5, Sundry Notices and Report on Wells.

II. PERMIT EXPIRATION

If the permit terminates prior to drilling and drilling cannot be commenced within 60 days after expiration, an operator is required to submit Form 3160-5, Sundry Notices and Reports on Wells, requesting surface reclamation requirements for any surface disturbance. However, if the operator will be able to initiate drilling within 60 days after the expiration of the permit, the operator must have set the conductor pipe in order to allow for an extension of 60 days beyond the expiration date of the APD. (Filing of a Sundry Notice is required for this 60 day extension.)

III. ARCHAEOLOGICAL, PALEONTOLOGY & HISTORICAL SITES

Any cultural and/or paleontological resource discovered by the operator or by any person working on the operator's behalf shall immediately report such findings to the Authorized Officer. The operator is fully accountable for the actions of their contractors and subcontractors. The operator shall suspend all operations in the immediate area of such discovery until written authorization to proceed is issued by the Authorized Officer. An evaluation of the discovery shall be made by the Authorized Officer to determine the appropriate actions that shall be required to prevent the loss of significant cultural or scientific values of the discovery. The operator shall be held responsible for the cost of the proper mitigation measures that the Authorized Officer assesses after consultation with the operator on the evaluation and decisions of the discovery. Any unauthorized collection or disturbance of cultural or paleontological resources may result in a shutdown order by the Authorized Officer.

IV. NOXIOUS WEEDS

The operator shall be held responsible if noxious weeds become established within the areas of operations. Weed control shall be required on the disturbed land where noxious weeds exist, which includes the roads, pads, associated pipeline corridor, and adjacent land affected by the establishment of weeds due to this action. The operator shall consult with the Authorized Officer for acceptable weed control methods, which include following EPA and BLM requirements and policies.

Page 2 of 19

V. SPECIAL REQUIREMENT(S)

Timing Limitation Stipulation / Condition of Approval for lesser prairie-chicken:

Oil and gas activities including 3-D geophysical exploration, and drilling will not be allowed in lesser prairie-chicken habitat during the period from March 1st through June 15th annually. During that period, other activities that produce noise or involve human activity, such as the maintenance of oil and gas facilities, pipeline, road, and well pad construction, will be allowed except between 3:00 am and 9:00 am. The 3:00 am to 9:00 am restriction will not apply to normal, around-the-clock operations, such as venting, flaring, or pumping, which do not require a human presence during this period. Additionally, no new drilling will be allowed within up to 200 meters of leks known at the time of permitting. Normal vehicle use on existing roads will not be restricted. Exhaust noise from pump jack engines must be muffled or otherwise controlled so as not to exceed 75 db measured at 30 feet from the source of the noise.

<u>Timing Limitation Exceptions:</u>

The Carlsbad Field Office will publish an annual map of where the LPC timing and noise stipulations and conditions of approval (Limitations) will apply for the identified year (between March 1 and June 15) based on the latest survey information. The LPC Timing Area map will identify areas which are Habitat Areas (HA), Isolated Population Area (IPA), and Primary Population Area (PPA). The LPC Timing Area map will also have an area in red crosshatch. The red crosshatch area is the only area where an operator is required to submit a request for exception to the LPC Limitations. If an operator is operating outside the red crosshatch area, the LPC Limitations do not apply for that year and an exception to LPC Limitations is not required.

• Power lines shall be constructed and designed in accordance to standards outlined in "Suggested Practices for Avian Protection on Power lines: The State of the Art in 2006" Edison Electric Institute, APLIC, and the California Energy Commission 2006. The holder shall assume the burden and expense of proving that pole designs not shown in the above publication deter raptor perching, roosting, and nesting. Such proof shall be provided by a raptor expert approved by the Authorized Officer. The BLM reserves the right to require modification or additions to all power line structures placed on this right-of-way, should they be necessary to ensure the safety of large perching birds. The holder without liability or expense shall make such modifications and/or additions to the United States.

Below Ground-level Abandoned Well Marker to avoid raptor perching: Upon the plugging and subsequent abandonment of the well, the well marker will be installed at ground level on a plate containing the pertinent information for the plugged well. For more installation details, contact the Carlsbad Field Office at 575-234-5972.

Tank battery locations will be lined and bermed. A 20 mil permanent liner will be installed with a 4 oz. felt backing to prevent tears or punctures. Tank battery berms must be large enough to contain 1 ¹/₂ times the content of the largest tank or 24 hour production, whichever is greater. Automatic shut off, check valves, or similar systems will be installed for tanks to minimize the effects of catastrophic line failures used in production or drilling.

Livestock Watering Requirement

Any damage to structures that provide water to livestock throughout the life of the well, caused by operations from the well site, must be immediately corrected by the operator. The operator must notify the BLM office (575-234-5972) and the private surface landowner or the grazing allotment holder if any damage occurs to structures that provide water to livestock.

Fence Requirement

Where entry is granted across a fence line, the fence must be braced and tied off on both sides of the passageway with H-braces prior to cutting. Once the work is completed, the fence will be restored to its prior condition, or better. The operator shall notify the private surface landowner or the grazing allotment holder prior to crossing any fence(s).

The operator must contact the allotment holder prior to construction to identify the location of the pipeline. The operator must take measures to protect the pipeline from compression or other damages. If the pipeline is damaged or compromised in any way near the proposed project as a result of oil and gas activity, the operator is responsible for repairing the pipeline immediately. The operator must notify the BLM office (575-234-5972) and the private surface landowner or the grazing allotment holder if any damage occurs to structures that provide water to livestock.

During construction, the proponent shall minimize disturbance to existing fences, water lines, troughs, windmills, and other improvements on public lands. The proponent is required to promptly repair improvements to at least their former state. Functional use of these improvements will be maintained at all times. The holder will contact the grazing permittee/allottee prior to disturbing any range improvement projects. When necessary to pass through a fence line, the fence shall be braced on both sides of the passageway prior to cutting of the fence. No permanent gates will be allowed unless approved by the Authorized Officer.

Page 4 of 19

Page 5 of 19

VI. CONSTRUCTION

A. NOTIFICATION

The BLM shall administer compliance and monitor construction of the access road and well pad. Notify the Carlsbad Field Office at (575) 234-5909 at least 3 working days prior to commencing construction of the access road and/or well pad.

When construction operations are being conducted on this well, the operator shall have the approved APD and Conditions of Approval (COA) on the well site and they shall be made available upon request by the Authorized Officer.

B. TOPSOIL

The operator shall strip the top portion of the soil (root zone) from the entire well pad area and stockpile the topsoil along the edge of the well pad as depicted in the APD. The root zone is typically six (6) inches in depth. All the stockpiled topsoil will be redistributed over the interim reclamation areas. Topsoil shall not be used for berming the pad or facilities. For final reclamation, the topsoil shall be spread over the entire pad area for seeding preparation.

Other subsoil (below six inches) stockpiles must be completely segregated from the topsoil stockpile. Large rocks or subsoil clods (not evident in the surrounding terrain) must be buried within the approved area for interim and final reclamation.

C. CLOSED LOOP SYSTEM

Tanks are required for drilling operations: No Pits.

The operator shall properly dispose of drilling contents at an authorized disposal site.

D. FEDERAL MINERAL MATERIALS PIT

Payment shall be made to the BLM prior to removal of any federal mineral materials. Call the Carlsbad Field Office at (575) 234-5972.

E. WELL PAD SURFACING

Surfacing of the well pad is not required.

If the operator elects to surface the well pad, the surfacing material may be required to be removed at the time of reclamation. The well pad shall be constructed in a manner which creates the smallest possible surface disturbance, consistent with safety and operational needs.

F. EXCLOSURE FENCING (CELLARS & PITS)

Page 6 of 19

Exclosure Fencing

The operator will install and maintain exclosure fencing for all open well cellars to prevent access to public, livestock, and large forms of wildlife before and after drilling operations until the pit is free of fluids and the operator initiates backfilling. (For examples of exclosure fencing design, refer to BLM's Oil and Gas Gold Book, Exclosure Fence Illustrations, Figure 1, Page 18.)

G. ON LEASE ACCESS ROADS

Road Width

The access road shall have a driving surface that creates the smallest possible surface disturbance and does not exceed fourteen (14) feet in width. The maximum width of surface disturbance, when constructing the access road, shall not exceed twenty-five (25) feet.

Surfacing

Surfacing material is not required on the new access road driving surface. If the operator elects to surface the new access road or pad, the surfacing material may be required to be removed at the time of reclamation.

Where possible, no improvements should be made on the unsurfaced access road other than to remove vegetation as necessary, road irregularities, safety issues, or to fill low areas that may sustain standing water.

The Authorized Officer reserves the right to require surfacing of any portion of the access road at any time deemed necessary. Surfacing may be required in the event the road deteriorates, erodes, road traffic increases, or it is determined to be beneficial for future field development. The surfacing depth and type of material will be determined at the time of notification.

Crowning

Crowning shall be done on the access road driving surface. The road crown shall have a grade of approximately 2% (i.e., a 1" crown on a 14' wide road). The road shall conform to Figure 1; cross section and plans for typical road construction.

Ditching

Ditching shall be required on both sides of the road.

Turnouts

Vehicle turnouts shall be constructed on the road. Turnouts shall be intervisible with interval spacing distance less than 1000 feet. Turnouts shall conform to Figure 1; cross section and plans for typical road construction.

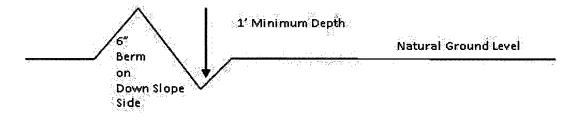
Drainage

Page 7 of 19

Drainage control systems shall be constructed on the entire length of road (e.g. ditches, sidehill outsloping and insloping, lead-off ditches, culvert installation, and low water crossings).

A typical lead-off ditch has a minimum depth of 1 foot below and a berm of 6 inches above natural ground level. The berm shall be on the down-slope side of the lead-off ditch.

Cross Section of a Typical Lead-off Ditch



All lead-off ditches shall be graded to drain water with a 1 percent minimum to 3 percent maximum ditch slope. The spacing interval are variable for lead-off ditches and shall be determined according to the formula for spacing intervals of lead-off ditches, but may be amended depending upon existing soil types and centerline road slope (in %);

Formula for Spacing Interval of Lead-off Ditches

Example - On a 4% road slope that is 400 feet long, the water flow shall drain water into a lead-off ditch. Spacing interval shall be determined by the following formula:

400 foot road with 4% road slope: 400' + 100' = 200' lead-off ditch interval 4%

Cattle guards

An appropriately sized cattle guard sufficient to carry out the project shall be installed and maintained at fence/road crossings. Any existing cattle guards on the access road route shall be repaired or replaced if they are damaged or have deteriorated beyond practical use. The operator shall be responsible for the condition of the existing cattle guards that are in place and are utilized during lease operations.

Fence Requirement

Where entry is granted across a fence line, the fence shall be braced and tied off on both sides of the passageway prior to cutting. The operator shall notify the private surface landowner or the grazing allotment holder prior to crossing any fences.

Public Access

Public access on this road shall not be restricted by the operator without specific written approval granted by the Authorized Officer.

Page 8 of 19

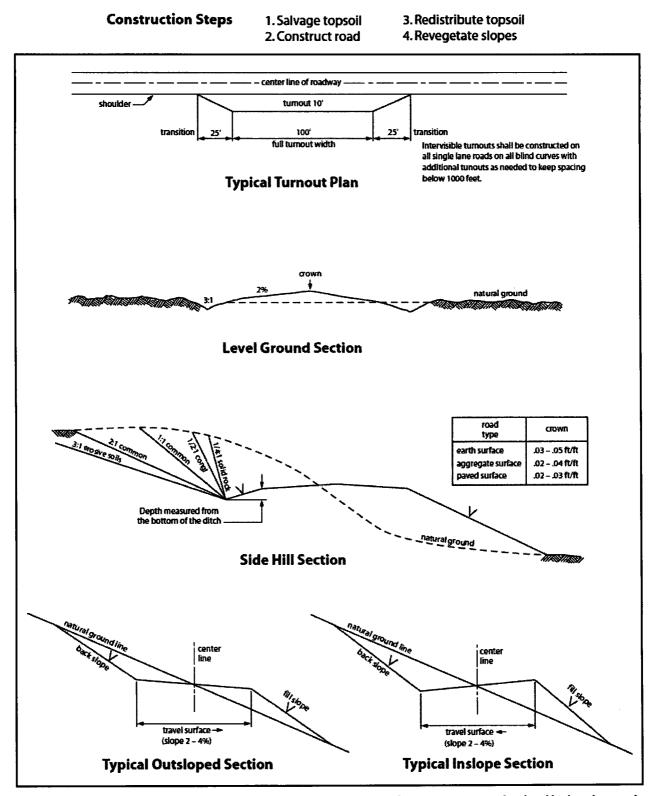


Figure 1. Cross-sections and plans for typical road sections representative of BLM resource or FS local and higher-class roads.

Page 9 of 19

VII. PRODUCTION (POST DRILLING)

A. WELL STRUCTURES & FACILITIES

Placement of Production Facilities

Production facilities should be placed on the well pad to allow for maximum interim recontouring and revegetation of the well location.

Exclosure Netting (Open-top Tanks)

Immediately following active drilling or completion operations, the operator will take actions necessary to prevent wildlife and livestock access, including avian wildlife, to all open-topped tanks that contain or have the potential to contain salinity sufficient to cause harm to wildlife or livestock, hydrocarbons, or Resource Conservation and Recovery Act of 1976-exempt hazardous substances. At a minimum, the operator will net, screen, or cover open-topped tanks to exclude wildlife and livestock and prevent mortality. If the operator uses netting, the operator will cover and secure the open portion of the tank to prevent wildlife entry. The operator will net, screen, or cover the tanks until the operator removes the tanks from the location or the tanks no longer contain substances that could be harmful to wildlife or livestock. Use a maximum netting mesh size of 1 ½ inches. The netting must not be in contact with fluids and must not have holes or gaps.

Chemical and Fuel Secondary Containment and Exclosure Screening

The operator will prevent all hazardous, poisonous, flammable, and toxic substances from coming into contact with soil and water. At a minimum, the operator will install and maintain an impervious secondary containment system for any tank or barrel containing hazardous, poisonous, flammable, or toxic substances sufficient to contain the contents of the tank or barrel and any drips, leaks, and anticipated precipitation. The operator will dispose of fluids within the containment system that do not meet applicable state or U. S. Environmental Protection Agency livestock water standards in accordance with state law; the operator must not drain the fluids to the soil or ground. The operator will design, construct, and maintain all secondary containment systems to prevent wildlife and livestock exposure to harmful substances. At a minimum, the operator will install effective wildlife and livestock exclosure systems such as fencing, netting, expanded metal mesh, lids, and grate covers. Use a maximum netting mesh size of 1 ½ inches.

Open-Vent Exhaust Stack Exclosures

The operator will construct, modify, equip, and maintain all open-vent exhaust stacks on production equipment to prevent birds and bats from entering, and to discourage perching, roosting, and nesting. (*Recommended exclosure structures on open-vent exhaust stacks are in the shape of a cone.*) Production equipment includes, but may not be limited to, tanks, heater-treaters, separators, dehydrators, flare stacks, in-line units, and compressor mufflers.

Containment Structures

Page 10 of 19

Proposed production facilities such as storage tanks and other vessels will have a secondary containment structure that is constructed to hold the capacity of 1.5 times the largest tank, plus freeboard to account for precipitation, unless more stringent protective requirements are deemed necessary.

Painting Requirement

All above-ground structures including meter housing that are not subject to safety requirements shall be painted a flat non-reflective paint color, <u>Shale Green</u> from the BLM Standard Environmental Color Chart (CC-001: June 2008).

B. PIPELINES

BURIED PIPELINE STIPULATIONS

A copy of the application (Grant, APD, or Sundry Notice) and attachments, including conditions of approval, survey plat and/or map, will be on location during construction. BLM personnel may request to you a copy of your permit during construction to ensure compliance with all stipulations.

Holder agrees to comply with the following stipulations to the satisfaction of the Authorized Officer:

1. The Holder shall indemnify the United States against any liability for damage to life or property arising from the occupancy or use of public lands under this grant.

2. The Holder shall comply with all applicable Federal laws and regulations existing or hereafter enacted or promulgated. In any event, the holder shall comply with the Toxic Substances Control Act of 1976 as amended, 15 USC 2601 <u>et seq.</u> (1982) with regards to any toxic substances that are used, generated by or stored on the right-of-way or on facilities authorized under this right-of-way grant. (See 40 CFR Part 702-799 and especially, provisions on polychlorinated biphenyls, 40 CFR 761.1-761.193.) Additionally, any release of toxic substances (leaks, spills, etc.) in excess of the reportable quantity established by 40 CFR Part 117 shall be reported as required by the Comprehensive Environmental Response, Compensation, and Liability Act, section 102b. A copy of any report required or requested by any Federal agency or State government as a result of a reportable release or spill of any toxic substances shall be furnished to the authorized officer concurrent with the filing of the reports to the involved Federal agency or State government.

3. The holder agrees to indemnify the United States against any liability arising from the release of any hazardous substance or hazardous waste (as these terms are defined in the Comprehensive Environmental Response, Compensation and Liability Act of 1980, 42 U.S.C. 9601, <u>et seq</u>. or the Resource Conservation and Recovery Act, 42 U.S.C.6901, <u>et seq</u>.) on the Right-of-Way (unless the release or threatened release is wholly unrelated to the Right-of-Way holder's activity on the Right-of-Way), or resulting from the activity of the Right-of-Way holder on the Right-of-Way. This agreement applies without regard to whether a release is caused by the holder, its agent, or unrelated third parties.

Page 11 of 19

4. If, during any phase of the construction, operation, maintenance, or termination of the pipeline, any oil or other pollutant should be discharged from the pipeline system, impacting Federal lands, the control and total removal, disposal, and cleaning up of such oil or other pollutant, wherever found, shall be the responsibility of holder, regardless of fault. Upon failure of holder to control, dispose of, or clean up such discharge on or affecting Federal lands, or to repair all damages resulting therefrom, on the Federal lands, the Authorized Officer may take such measures as he deems necessary to control and clean up the discharge and restore the area, including where appropriate, the aquatic environment and fish and wildlife habitats, at the full expense of the holder. Such action by the Authorized Officer shall not relieve holder of any responsibility as provided herein.

5. All construction and maintenance activity will be confined to the authorized right-of-way.

6. The pipeline will be buried with a minimum cover of $\underline{36}$ inches between the top of the pipe and ground level.

- 7. The maximum allowable disturbance for construction in this right-of-way will be $\underline{30}$ feet:
 - Blading of vegetation within the right-of-way will be allowed: maximum width of blading operations will not exceed **20** feet. The trench is included in this area. (*Blading is defined as the complete removal of brush and ground vegetation.*)
 - Clearing of brush species within the right-of-way will be allowed: maximum width of clearing operations will not exceed <u>30</u> feet. The trench and bladed area are included in this area. (*Clearing is defined as the removal of brush while leaving ground vegetation (grasses, weeds, etc.) intact. Clearing is best accomplished by holding the blade 4 to 6 inches above the ground surface.*)
 - The remaining area of the right-of-way (if any) shall only be disturbed by compressing the vegetation. (*Compressing can be caused by vehicle tires, placement of equipment, etc.*)

8. The holder shall stockpile an adequate amount of topsoil where blading is allowed. The topsoil to be stripped is approximately $__{6}$ inches in depth. The topsoil will be segregated from other spoil piles from trench construction. The topsoil will be evenly distributed over the bladed area for the preparation of seeding.

9. The holder shall minimize disturbance to existing fences and other improvements on public lands. The holder is required to promptly repair improvements to at least their former state. Functional use of these improvements will be maintained at all times. The holder will contact the owner of any improvements prior to disturbing them. When necessary to pass through a fence line, the fence shall be braced on both sides of the passageway prior to cutting of the fence. No permanent gates will be allowed unless approved by the Authorized Officer.

10. Vegetation, soil, and rocks left as a result of construction or maintenance activity will be randomly scattered on this right-of-way and will not be left in rows, piles, or berms, unless otherwise approved by the Authorized Officer. The entire right-of-way shall be recontoured to match the surrounding landscape. The backfilled soil shall be compacted and a 6 inch berm will be left over the ditch line to allow for settling back to grade.

11. In those areas where erosion control structures are required to stabilize soil conditions, the holder will install such structures as are suitable for the specific soil conditions being encountered and which are in accordance with sound resource management practices.

Page 13 of 19

12. The holder will reseed all disturbed areas. Seeding will be done according to the attached seeding requirements, using the following seed mix.

() seed mixture 1	() seed mixture 3
() seed mixture 2	() seed mixture 4
(X) seed mixture 2/LPC	() Aplomado Falcon Mixture

13. All above-ground structures not subject to safety requirements shall be painted by the holder to blend with the natural color of the landscape. The paint used shall be color which simulates "Standard Environmental Colors" – Shale Green, Munsell Soil Color No. 5Y 4/2.

14. The pipeline will be identified by signs at the point of origin and completion of the right-ofway and at all road crossings. At a minimum, signs will state the holder's name, BLM serial number, and the product being transported. All signs and information thereon will be posted in a permanent, conspicuous manner, and will be maintained in a legible condition for the life of the pipeline.

15. The holder shall not use the pipeline route as a road for purposes other than routine maintenance as determined necessary by the Authorized Officer in consultation with the holder before maintenance begins. The holder will take whatever steps are necessary to ensure that the pipeline route is not used as a roadway. As determined necessary during the life of the pipeline, the Authorized Officer may ask the holder to construct temporary deterrence structures.

16. Any cultural and/or paleontological resources (historic or prehistoric site or object) discovered by the holder, or any person working on his behalf, on public or Federal land shall be immediately reported to the Authorized Officer. Holder shall suspend all operations in the immediate area of such discovery until written authorization to proceed is issued by the Authorized Officer. An evaluation of the discovery will be made by the Authorized Officer to determine appropriate actions to prevent the loss of significant cultural or scientific values. The holder will be responsible for the cost of evaluation and any decision as to proper mitigation measures will be made by the Authorized Officer after consulting with the holder.

17. The operator shall be held responsible if noxious weeds become established within the areas of operations. Weed control shall be required on the disturbed land where noxious weeds exist, which includes associated roads, pipeline corridor and adjacent land affected by the establishment of weeds due to this action. The operator shall consult with the Authorized Officer for acceptable weed control methods, which include following EPA and BLM requirements and policies.

18. <u>Escape Ramps</u> - The operator will construct and maintain pipeline/utility trenches that are not otherwise fenced, screened, or netted to prevent livestock, wildlife, and humans from becoming entrapped. At a minimum, the operator will construct and maintain escape ramps, ladders, or

Page 14 of 19

other methods of avian and terrestrial wildlife escape in the trenches according to the following criteria:

- a. Any trench left open for eight (8) hours or less is not required to have escape ramps; however, before the trench is backfilled, the contractor/operator shall inspect the trench for wildlife, remove all trapped wildlife, and release them at least 100 yards from the trench.
- b. For trenches left open for eight (8) hours or more, earthen escape ramps (built at no more than a 30 degree slope and spaced no more than 500 feet apart) shall be placed in the trench.
- 19. Special Stipulations:

Lesser Prairie-Chicken

Oil and gas activities will not be allowed in lesser prairie-chicken habitat during the period from March 1st through June 15th annually. During that period, other activities that produce noise or involve human activity, such as the maintenance of oil and gas facilities, geophysical exploration other than 3-D operations, and pipeline, road, and well pad construction, will be allowed except between 3:00 am and 9:00 am. The 3:00 am to 9:00 am restriction will not apply to normal, around-the-clock operations, such as venting, flaring, or pumping, which do not require a human presence during this period. Normal vehicle use on existing roads will not be restricted. Exhaust noise from pump jack engines must be muffled or otherwise controlled so as not to exceed 75 db measured at 30 ft. from the source of the noise.

C. ELECTRIC LINES

STANDARD STIPULATIONS FOR OVERHEAD ELECTRIC DISTRIBUTION LINES

A copy of the grant and attachments, including stipulations, survey plat and/or map, will be on location during construction. BLM personnel may request to you a copy of your permit during construction to ensure compliance with all stipulations.

Holder agrees to comply with the following stipulations to the satisfaction of the Authorized Officer:

1. The holder shall indemnify the United States against any liability for damage to life or property arising from the occupancy or use of public lands under this grant.

2. The holder shall comply with all applicable Federal laws and regulations existing or hereafter enacted or promulgated. In any event, the holder shall comply with the Toxic Substances Control Act of 1976 as amended, 15 USC 2601 <u>et seq</u>. (1982) with regards to any toxic substances that are used, generated by or stored on the right-of-way or on facilities authorized under this right-of-way grant. (See 40 CFR, Part 702-799 and especially, provisions on polychlorinated biphenyls, 40 CFR 761.1-761.193.) Additionally, any release of toxic substances (leaks, spills, etc.) in excess of the reportable quantity established by 40 CFR, Part 117 shall be reported as required by the Comprehensive Environmental Response, Compensation, and Liability Act, section 102b.

Page 15 of 19

A copy of any report required or requested by any Federal agency or State government as a result of a reportable release or spill of any toxic substances shall be furnished to the authorized officer concurrent with the filing of the reports to the involved Federal agency or State government.

3. The holder agrees to indemnify the United States against any liability arising from the release of any hazardous substance or hazardous waste (as these terms are defined in the Comprehensive Environmental Response, Compensation and Liability Act of 1980, 42 U.S.C. 9601, <u>et seq</u>. or the Resource Conservation and Recovery Act, 42 U.S.C. 6901, <u>et seq</u>.) on the Right-of-Way (unless the release or threatened release is wholly unrelated to the Right-of-Way holder's activity on the Right-of-Way), or resulting from the activity of the Right-of-Way holder on the Right-of-Way. This agreement applies without regard to whether a release is caused by the holder, its agent, or unrelated third parties.

4. There will be no clearing or blading of the right-of-way unless otherwise agreed to in writing by the Authorized Officer.

5. Power lines shall be constructed and designed in accordance to standards outlined in "Suggested Practices for Avian Protection on Power lines: The State of the Art in 2006" Edison Electric Institute, APLIC, and the California Energy Commission 2006. The holder shall assume the burden and expense of proving that pole designs not shown in the above publication deter raptor perching, roosting, and nesting. Such proof shall be provided by a raptor expert approved by the Authorized Officer. The BLM reserves the right to require modification or additions to all powerline structures placed on this right-of-way, should they be necessary to ensure the safety of large perching birds. Such modifications and/or additions shall be made by the holder without liability or expense to the United States.

Raptor deterrence will consist of but not limited to the following: triangle perch discouragers shall be placed on each side of the cross arms and a nonconductive perching deterrence shall be placed on all vertical poles that extend past the cross arms.

6. The holder shall minimize disturbance to existing fences and other improvements on public lands. The holder is required to promptly repair improvements to at least their former state. Functional use of these improvements will be maintained at all times. The holder will contact the owner of any improvements prior to disturbing them. When necessary to pass through a fence line, the fence shall be braced on both sides of the passageway prior to cutting the fence. No permanent gates will be allowed unless approved by the Authorized Officer.

7. The BLM serial number assigned to this authorization shall be posted in a permanent, conspicuous manner where the power line crosses roads and at all serviced facilities. Numbers will be at least two inches high and will be affixed to the pole nearest the road crossing and at the facilities served.

8. Upon cancellation, relinquishment, or expiration of this grant, the holder shall comply

Page 16 of 19

with those abandonment procedures as prescribed by the Authorized Officer.

9. All surface structures (poles, lines, transformers, etc.) shall be removed within 180 days of abandonment, relinquishment, or termination of use of the serviced facility or facilities or within 180 days of abandonment, relinquishment, cancellation, or expiration of this grant, whichever comes first. This will not apply where the power line extends service to an active, adjoining facility or facilities.

10. Any cultural and/or paleontological resource (historic or prehistoric site or object) discovered by the holder, or any person working on his behalf, on public or Federal land shall be immediately reported to the Authorized Officer. Holder shall suspend all operations in the immediate area of such discovery until written authorization to proceed is issued by the Authorized Officer. An evaluation of the discovery will be made by the Authorized Officer to determine appropriate actions to prevent the loss of significant cultural or scientific values. The holder will be responsible for the cost of evaluation and any decision as to proper mitigation measures will be made by the Authorized Officer after consulting with the holder.

11. Special Stipulations:

- For reclamation remove poles, lines, transformer, etc. and dispose of properly.
- Fill in any holes from the poles removed.

Timing Limitation Stipulation/Condition of Approval for Lesser Prairie-Chicken:

Oil and gas activities including 3-D geophysical exploration, and drilling will not be allowed in lesser prairie-chicken habitat during the period from March 1st through June 15th annually. During that period, other activities that produce noise or involve human activity, such as the maintenance of oil and gas facilities, geophysical exploration other than 3-D operations, and pipeline, road, and well pad construction, will be allowed except between 3:00 am and 9:00 am. The 3:00 am to 9:00 am restriction will not apply to normal, around-the-clock operations, such as venting, flaring, or pumping, which do not require a human presence during this period. Additionally, no new drilling will be allowed within up to 200 meters of leks known at the time of permitting. Normal vehicle use on existing roads will not be restricted. Exhaust noise from pump jack engines must be muffled or otherwise controlled so as not to exceed 75 db measured at 30 ft. from the source of the noise.

VIII. INTERIM RECLAMATION

During the life of the development, all disturbed areas not needed for active support of production operations should undergo interim reclamation in order to minimize the environmental impacts of development on other resources and uses.

Within six (6) months of well completion, operators should work with BLM surface management specialists (Jim Amos: 575-234-5909) to devise the best strategies to reduce

Page 17 of 19

the size of the location. Interim reclamation should allow for remedial well operations, as well as safe and efficient removal of oil and gas.

During reclamation, the removal of caliche is important to increasing the success of revegetating the site. Removed caliche that is free of contaminants may be used for road repairs, fire walls or for building other roads and locations. In order to operate the well or complete workover operations, it may be necessary to drive, park and operate on restored interim vegetation within the previously disturbed area. Disturbing revegetated areas for production or workover operations will be allowed. If there is significant disturbance and loss of vegetation, the area will need to be revegetated. Communicate with the appropriate BLM office for any exceptions/exemptions if needed.

All disturbed areas after they have been satisfactorily prepared need to be reseeded with the seed mixture provided below.

Upon completion of interim reclamation, the operator shall submit a Sundry Notices and Reports on Wells, Subsequent Report of Reclamation (Form 3160-5).

IX. FINAL ABANDONMENT & RECLAMATION

At final abandonment, well locations, production facilities, and access roads must undergo "final" reclamation so that the character and productivity of the land are restored.

Earthwork for final reclamation must be completed within six (6) months of well plugging. All pads, pits, facility locations and roads must be reclaimed to a satisfactory revegetated, safe, and stable condition, unless an agreement is made with the landowner or BLM to keep the road and/or pad intact.

After all disturbed areas have been satisfactorily prepared, these areas need to be revegetated with the seed mixture provided below. Seeding should be accomplished by drilling on the contour whenever practical or by other approved methods. Seeding may need to be repeated until revegetation is successful, as determined by the BLM.

Operators shall contact a BLM surface protection specialist prior to surface abandonment operations for site specific objectives (Jim Amos: 575-234-5909).

Below Ground-level Abandoned Well Marker to avoid raptor perching: Upon the plugging and subsequent abandonment of the well, the well marker will be installed at ground level on a plate containing the pertinent information for the plugged well.

Page 18 of 19

Seed Mixture for LPC Sand/Shinnery Sites

Holder shall seed all disturbed areas with the seed mixture listed below. The seed mixture shall be planted in the amounts specified in pounds of pure live seed (PLS)* per acre. There shall be <u>no</u> primary or secondary noxious weeds in the seed mixture. Seed will be tested and the viability testing of seed shall be done in accordance with State law(s) and within nine (9) months prior to purchase. Commercial seed shall be either certified or registered seed. The seed container shall be tagged in accordance with State law(s) and available for inspection by the Authorized Officer.

Seed will be planted using a drill equipped with a depth regulator to ensure proper depth of planting where drilling is possible. The seed mixture will be evenly and uniformly planted over the disturbed area (smaller/heavier seeds have a tendency to drop the bottom of the drill and are planted first). Holder shall take appropriate measures to ensure this does not occur. Where drilling is not possible, seed will be broadcast and the area shall be raked or chained to cover the seed. When broadcasting the seed, the pounds per acre are to be doubled. Seeding shall be repeated until a satisfactory stand is established as determined by the Authorized Officer. Evaluation of growth may not be made before completion of at least one full growing season after seeding.

Species to be planted in pounds of pure live seed* per acre:

Species	<u>lb/acre</u>
Plains Bristlegrass	5lbs/A
Sand Bluestem	5lbs/A
Little Bluestem	3lbs/A
Big Bluestem	6lbs/A
Plains Coreopsis	2lbs/A
Sand Dropseed	11bs/A

*Pounds of pure live seed:

Pounds of seed x percent purity x percent germination = pounds pure live seed

FMSS

U.S. Department of the Interior BUREAU OF LAND MANAGEMENT

Operator Certification

I hereby certify that I, or someone under my direct supervision, have inspected the drill site and access route proposed herein; that I am familiar with the conditions which currently exist; that I have full knowledge of state and Federal laws applicable to this operation; that the statements made in this APD package are, to the best of my knowledge, true and correct; and that the work associated with the operations proposed herein will be performed in conformity with this APD package and the terms and conditions under which it is approved. I also certify that I, or the company I represent, am responsible for the operations conducted under this application. These statements are subject to the provisions of 18 U.S.C. 1001 for the filing of false statements.

NAME: Linda Good **Title: Regulatory Compliance Professional** Street Address: 333 West Sheridan Avenue Zip: 73102 City: Oklahoma City State: OK Phone: (405)552-6558 Email address: Linda.Good@dvn.com **Field Representative** Representative Name: Ray Vaz Street Address: 333 West Sheridan Ave.

City: Oklahoma City State: OK Phone: (405)552-4902

Email address: ray.vaz@dvn.com

Zip: 73102

Signed on: 11/06/2018

Operator Certification Data Report

02/25/2019

FMSS

U.S. Department of the Interior BUREAU OF LAND MANAGEMENT

Application Data Report

02/25/2019

APD ID: 1 Operator I	I/06/2018 Highlighted data reflects the most recent changes		
Well Nam	e: CHINCOTEAGUE 8-5 FED COM	W Well Number: 233H	the second se
Well Type	: OIL WELL	Well Work Type: Dril	1
	Section 1 - General		
		Tie to previous NOS?	"

Is the first lease penetrated for production Federal or Indian? FED

Reservation:

Lease Acres: 1759.31

Allotted?

Federal or Indian agreement:

Agreement number: Agreement name:

Federal/Indian APD: FED

Agreement in place? NO

Lease number: NMLC0061873B

Surface access agreement in place?

Keep application confidential? YES

Permitting Agent? NO

Operator letter of designation:

APD Operator: DEVON ENERGY PRODUCTION COMPANY LP

Operator Info

Operator Organization Name: DEVON ENERGY PRODUCTION CO	OMPANY LP
Operator Address: 333 West Sheridan Avenue	Zip: 73102
Operator PO Box:	Zip. 73102
Operator City: Oklahoma City State: OK	
Operator Phone: (800)583-3866	
Operator Internet Address:	

Section 2 - Well Information

Well in Master Development Plan? NO	Mater Development Plan name	a.
weil in Master Development Flan? NO	water Development Flan hand	5.
Well in Master SUPO? NO	Master SUPO name:	
Well in Master Drilling Plan? NO	Master Drilling Plan name:	
Well Name: CHINCOTEAGUE 8-5 FED COM	Well Number: 233H	Well API Number:
Field/Pool or Exploratory? Field and Pool	Field Name: WC-025 G-06 S253206M	Pool Name: BONE SPRING

Operator Name: DEVON ENERGY PRODUCTION COMPANY LP Well Name: CHINCOTEAGUE 8-5 FED COM Well Number: 233H

Is the	propo	osed v	vell in	an are	ea cor	ntainin	g othe	er miner	al resource	es? NATU	RAL G/	AS,OIL						
Desc	ribe ot	her m	ineral	s:														
Is the	propo	osed v	vell in	a Heli	um pr	oduct	ion ar	ea? N	Use E	xisting We	II Pad?	NO	Ne	w s	urface di	sturba	nce?	
Туре	of We	II Pad	: MUL	TIPLE	EWEL	.L				le Well Pa			Nu	mb	er: 2			
Well	Class:	HOR	IZON	FAL						COTEAGU		AD.					Ê	
Well	Work ⁻	Гуре:	Drill								· 	Ange Marine Angelan				en de la companya de De seconda de la companya de la comp	r	
Weil	Туре:		VELL													1.50		
Desc	ribe W	/ell Ty	pe:							i.	ê în c							
Weli	sub-Ty	/pe: II	NFILL								, VC,S.,							
Desc	ribe sı	ıb-typ	e:						» «م			s Fria						
Dista	nce to	town	:				Dist	ance to	nearest we	ell: 2515 F	r C	Dista	ance to	lea	ise line: 2	2150 F	Т	
Rese	rvoir v	vell sp	acing	assig	ned a	cres N	leasu	rement:	240 Acres									
Weli	plat:	Ch	incote	ague_	_8_5_	Fed_0	Com_:	233H_C	_102_sign	ed_20181	030044	1642.pc	ft					
		Ch	incote	ague_	_8_5_	Fed_(Com_	233 <u>H</u> A	dditional_r	points_201	81030	044649	.pdf					
Well	work s	start D	ate: 0	7/16/2	019	1			Durat	ion: 30 DA	YS							
e lart	•		•			<u></u>												
	Sec	tion	3 - V	Vell	Loca	ition	Tat			¢*								
Surve	еу Тур	e: RE	CTAN	GULA	R		\$7,83,89° \$2,125 \$2,125	er Seren	1999 B									
Desc	ribe Si	urvey	Туре:			18- 18-												
Datur	n: NAI	D83	ر بار میں دیکھیں بر بر میں کاری کر کی میں					3.	Vertic	al Datum: I	NAVD8	88						
Surve	ey num	nber: (3007	9 (JA)	n in the second se	ميندي - المراجع - المرجعة												_
	NS-Foot	NS Indicator	EW-Foot	EW Indicator	Twsp	Range	Section	Aliquot/Lot/Tract	Latitude	Longitude	County	State	Meridian	Lease Type	Lease Number	Elevation	QW	DVT
SHL	231	FNL	215	FEL	25S	32E	8	Aliquot	32.14576		LEA	NEW	NEW	F	NMLC0		0	0
Leg #1	4		0					SENW	09	103.6955 561		MEXI CO	CO		061873 B	9		
KOP	256	FNL	206	FEL	25S	32E	8	Aliquot	32.14507		LEA		NEW	F	NMLCO	-	100	100
Leg	4		0					SENW	2	103.6952 7		MEXI CO	MEXI CO		061873 B	664 8	94	87
#1 PPP	254	FNL	206	FEL	259	32E	8	Aliquot	32.14512		LEA		NEW	F	NMLCO	-	102	102
Leg	204 4		200		200	JZE	0	SENW		103.6952		MEXI	MEXI		061873			37
#1										7		co	со		В	8		

Operator Name: DEVON ENERGY PRODUCTION COMPANY LP Well Name: CHINCOTEAGUE 8-5 FED COM Well Number: 233H

	NS-Foot	NS Indicator	EW-Foot	EW Indicator	Twsp	Range	Section	Aliquot/Lot/Tract	Latitude	Longitude	County	State	Meridian	Lease Type	Lease Number	Elevation	Ш	DVT
EXIT Leg	100	FNL	206 0	FEL	25S	32E	5	Lot 2	32.16639	- 103.6952	LEA	NEW MEXI	NEW MEXI	F	NMLC0 061863		181 77	106 60
#1								2		99			со	sh the	A	1		
BHL	20	FNL	206	FEL	25S	32E	5	Lot	32.16660	-	LEA	NEW	1 1 1 1 1 1 1 1 1 1 1 1 1 1 1 1 1 1 1	F	NMLC0	-	182	106
Leg			0					2	95	103.6952		MEXI		N		722	56	60
#1]			99		CO	CO		A.	1 .		

AFMSS

U.S. Department of the Interior **BUREAU OF LAND MANAGEMENT**

Drilling Plan Data Report 02/25/2019

APD ID: 10400035679 Submission Date: 11/06/2018 Highlighted data reflects the most Operator Name: DEVON ENERGY PRODUCTION COMPANY LP recent changes Well Name: CHINCOTEAGUE 8-5 FED COM Well Number: 233H Show Final Text Well Type: OIL WELL Well Work Type: Drill

Section 1 - Geologic Formations

Formation ID	Formation Name	Elevation	True Vertical Depth	Measured Depth	Lithologies	Mineral Resources	Producing Formation
1	UNKNOWN	3438	0	0	ALLUVIUM	NONE	No
2	RUSTLER	2676	762	762	SALT	NONE	No
3	BASE OF SALT	-1074	4512	4512	SALT	NONE	No
4	DELAWARE	-1104	4542	4542	SANDSTONE	NATURAL GAS, OIL	No
5	BONE SPRING	-5034	8472	8472	LIMESTONE	NATURAL GAS,OIL	No
6	BONE SPRING 2ND	-7182	10620	18120	SANDSTONE	NATURAL GAS,OIL	Yes

Section 2 - Blowout Prevention

Pressure Rating (PSI): 3M

Rating Depth: 4642

Equipment: BOP/BOPE will be installed per Onshore Oil & Gas Order #2 requirements prior to drilling below surface casing, a 13-5/8" BOP/BOPE system with a minimum rating of 3M will be installed on the wellhead system. BOP/BOPE will be tested by an independent service company per Onshore Oil & Gas Order #2 requirements and MASP (Maximum Anticipated Surface Pressure) calculations. If the system is upgraded, all the components installed will be functional and tested. **Requesting Variance? YES**

Variance request: A variance is requested for the use of a flexible choke line from the BOP stack to the choke manifold. See attached for specs for hydrostatic test chart.

Testing Procedure: A multibowl wellhead may be used. The BOP will be tested per Onshore Order #2 after installation on the surface casing which will cover testing requirements for a maximum of 30 days. If any seal subject to test pressure is broken the system must be tested.

Choke Diagram Attachment:

Chincoteague_8_5_Fed_Com_233H_3M_BOPE_CK_20181029080215.pdf

BOP Diagram Attachment:

Chincoteague 8 5 Fed Com 233H 3M BOPE_CK_20181029080223.pdf

Operator Name: DEVON ENERGY PRODUCTION COMPANY LP

Well Name: CHINCOTEAGUE 8-5 FED COM

Well Number: 233H

Pressure Rating (PSI): 5M

Rating Depth: 10660

Equipment: BOP/BOPE will be installed per Onshore Oil & Gas Order #2 requirements prior to drilling below surface casing, a 13-5/8" BOP/BOPE system with a minimum rating of 3M will be installed on the wellhead system. BOP/BOPE will be tested by an independent service company per Onshore Oil & Gas Order #2 requirements and MASP (Maximum Anticipated Surface Pressure) calculations. If the system is upgraded, all the components installed will be functional and tested. Requesting Variance? YES

Variance request: A variance is requested for the use of a flexible choke line from the BOP stack to the choke manifold. See attached for specs for hydrostatic test chart.

Testing Procedure: A multibowl wellhead may be used. The BOP will be tested per Onshore Order #2 after installation on the surface casing which will cover testing requirements for a maximum of 30 days. If any seal subject to test pressure is broken the system must be tested.

Choke Diagram Attachment:

Chincoteague_8_5_Fed_Com_233H_5M_BOPE__CK_20181029080252.pdf

BOP Diagram Attachment:

Chincoteague_8_5_Fed_Com_233H_5M_BOPE__CK_20181029080307.pdf

Section 3 - Casing

Casing ID	String Type	Hole Size	Csg Size	Condition	Standard	Tapered String	Top Set MD	Bottom Set MD	Top Set TVD	Bottom Set TVD	See a	Bottom Set MSL	Calculated casing length MD	Grade	Weight	Joint Type	Collapse SF	Burst SF	Joint SF Type	Joint SF	Body SF Type	Body SF
1	SURFACE	17.5	13.375	NEW	API	N	0	787 ි	0	787			787	H-40	48	STC	1.12 5	1	BUOY	1.6	BUOY	1.6
		12.2 5	9.625	NEW	API	N	0	4642	0	4642			4642	J-55	40	LTC	1.12 5	1	BUOY	1.6	BUOY	1.6
	PRODUCTI ON	8.75	5.5	NEW	API	N	0	18256	0	10660			18256	P- 110		OTHER - BTC	1.12 5	1	BUOY	1.6	BUOY	1.6
					•	4																

Casing Attachments

Operator Name: DEVON ENERGY PRODUCTION COMPANY LP Well Name: CHINCOTEAGUE 8-5 FED COM Well Number: 233H

Casing ID: 1 String Type:SURFACE	
Inspection Document:	
Spec Document:	
Tapered String Spec:	
Casing Design Assumptions and Worksheet(s):	
Chincoteague_8_5_Fed_Com_233H_Surf_Csg_Ass_201810290804	10.pdf
Casing ID: 2 String Type: INTERMEDIATE	
Inspection Document:	
Spec Document:	
Spec Document.	
Tapered String Spec:	
Casing Design Assumptions and Worksheet(s):	_
Chincoteague_8_5_Fed_Com_233H_Int_Csg_Ass_2018102908050	2.pdf
Casing ID: 3 String Type:PRODUCTION	
Inspection Document:	
Spec Document:	
Spec Document.	
Tapered String Spec:	
Casing Design Assumptions and Worksheet(s):	
Chincoteague_8_5_Fed_Com_233H_Surf_Csg_Ass_201810290805	553.pdf

Section 4 - Cement

Operator Name: DEVON ENERGY PRODUCTION COMPANY LP Well Name: CHINCOTEAGUE 8-5 FED COM Well

Well Number: 233H

String Type	Lead/Tail	Stage Tool Depth	Top MD	Bottom MD	Quantity(sx)	Yield	Density	Cu Ft	Excess%	Cement type	Additives
SURFACE	Lead		0	787	822	1.33	13.2	1093	100	С	Class C + adds

INTERMEDIATE	Lead	0	4142	780	1.94	9	1514	50	C	Class C + adds
INTERMEDIATE	Tail	4142	4642	197	1.33	13.2	262	50	С	Class C + adds
PRODUCTION	Lead	4142	1009 4	464.6	3.57	9	1658. 3	<u>í</u> 10	TUNED	Class C + adds
PRODUCTION	Tail	1009 4	1825 6	1424. 6	1.46	13.2	2080	10	H	(50:50) Clas H Cement: Poz (Fly Ash) + 0.5% bwoc HALAD-344 + 0.4% bwoc CFR-3 + 0.2% BWOC HR-601 + 2% bwoc Bentonite

Section 5 - Circulating Medium

Mud System Type: Closed

Will an air or gas system be Used? NO

Description of the equipment for the circulating system in accordance with Onshore Order #2:

Diagram of the equipment for the circulating system in accordance with Onshore Order #2:

Describe what will be on location to control well or mitigate other conditions: Sufficient mud materials to maintain mud properties and meet minimum lost circulation and weight increase requirements will be kept on location at all times.

Describe the mud monitoring system utilized: PVT/Pason/Visual Monitoring

	Circ	ulating Mediu	ım Ta	able		, 					
Top Depth	Bottom Depth	Mud Type	Min Weight (lbs/gal)	Max Weight (Ibs/gal)	Density (lbs/cu ft)	Gel Strength (lbs/100 sqft)	На	Viscosity (CP)	Salinity (ppm)	Filtration (cc)	Additional Characteristics
0	787	WATER-BASED MUD	8.5	9							

Operator Name: DEVON ENERGY PRODUCTION COMPANY LP

Well Name: CHINCOTEAGUE 8-5 FED COM

Well Number: 233H

Top Depth	Bottom Depth	Mud Type	Min Weight (Ibs/gal)	Max Weight (Ibs/gal)	Density (lbs/cu ft)	Gel Strength (lbs/100 sqft)	Hd	Viscosity (CP)	Salinity (ppm)	Filtration (cc)	Additional Characteristics
787	4642	SALT SATURATED	10	10.5							
4642	1009 4	WATER-BASED MUD	8.5	9							

Section 6 - Test, Logging, Coring

List of production tests including testing procedures, equipment and safety measures:

Will run GRMWD from TD to from KOP. Cement bond logs will be run in vertical to determine top of cement. Stated logs run will be in the Completion Report and submitted to the BLM. List of open and cased hole logs run in the well:

CALIPER,CBL,DS,GR,MUDLOG

Coring operation description for the well: N/A

Section 7 - Pressure

Anticipated Bottom Hole Pressure: 4989

Anticipated Surface Pressure: 2643.8

Anticipated Bottom Hole Temperature(F): 171

Anticipated abnormal pressures, temperatures, or potential geologic hazards? NO

Describe:

1.8862

Contingency Plans geoharzards description:

Contingency Plans geohazards attachment:

Hydrogen Sulfide drilling operations plan required? YES

Hydrogen sulfide drilling operations plan:

Chincoteague_8_5_Fed_Com_233H_H2S_Plan_20181030045055.pdf

Operator Name: DEVON ENERGY PRODUCTION COMPANY LP

Well Name: CHINCOTEAGUE 8-5 FED COM

Well Number: 233H

Section 8 - Other Information

Proposed horizontal/directional/multi-lateral plan submission:

Chincoteague_8_5_Fed_Com_233H_Dir_Plan_20181030045114.pdf Chincoteague_8_5_Fed_Com_233H_Plot_20181030045127.pdf Chincoteague_8_5_Fed_Com_233H_Permit_Plan_20181030045141.pdf Chincoteague_8_5_Fed_Com_233H_AC_Rpt_20181030045150.pdf

Other proposed operations facets description:

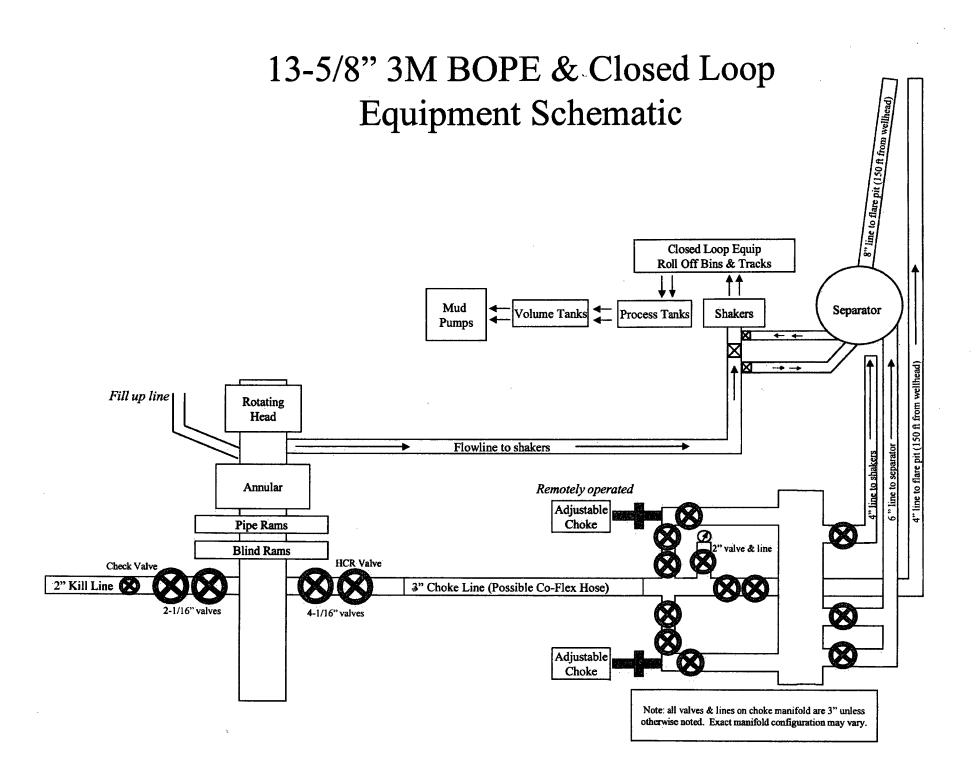
CLOSED LOOP DESIGN MB VERB MB WELLHEAD GAS CAPTURE PLAN DRILLING PLAN	

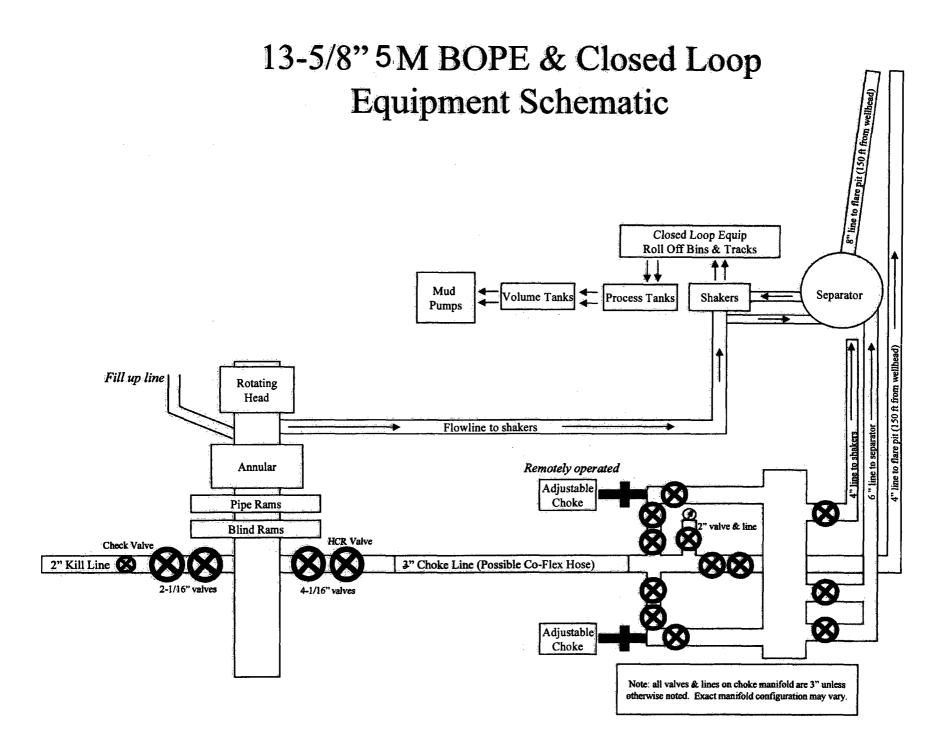
Other proposed operations facets attachment:

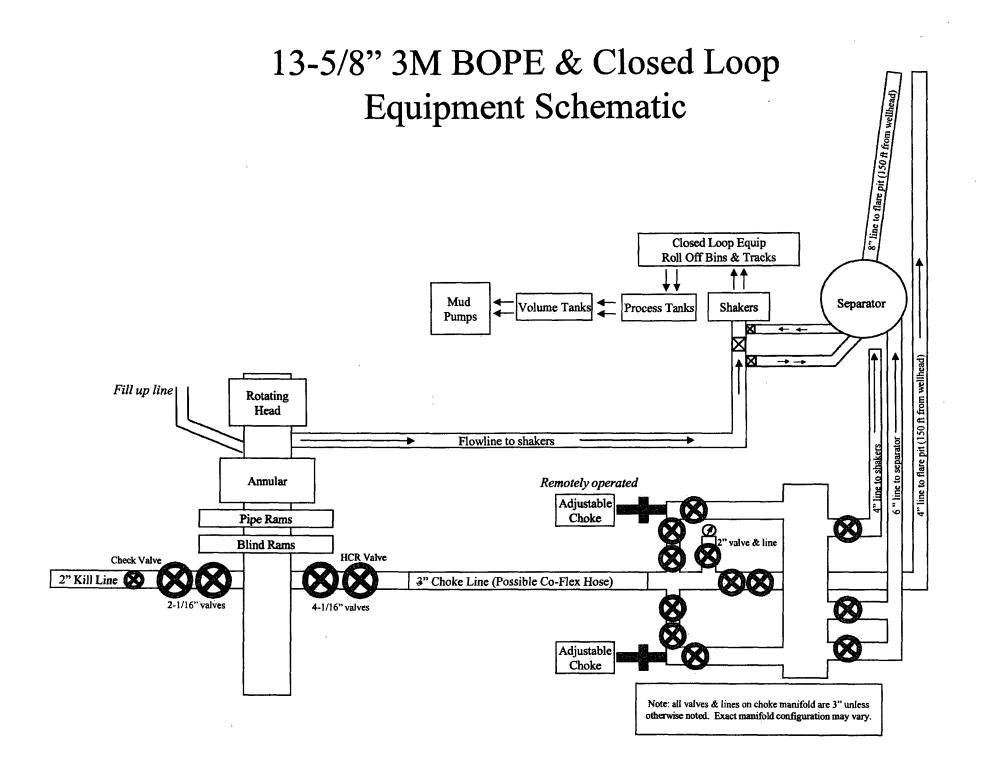
Chincoteague_8_5_Fed_Com_233H_Closed_Loop_20181030045220.pdf Chincoteague_8_5_Fed_Com_233H_MB_Verb_20181030045221.pdf Chincoteague_8_5_Fed_Com_233H_MB_Wellhd_20181030045222.pdf Chincoteague_8_5_Fed_Com_233H_Drilling_Plan_Rev1_20190131123639.pdf

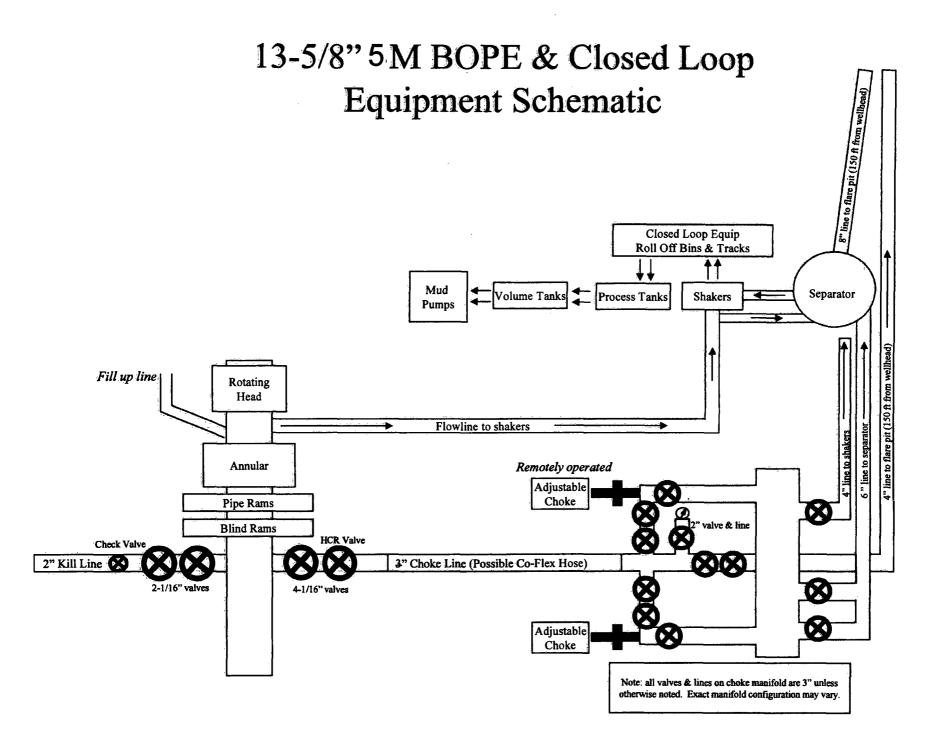
Other Variance attachment:

Chincoteague_8_5_Fed_Com_233H_Co_flex_20181030045240.pdf









Surface

All casing design assumptions were ran in Stress Check to determine safety factor which meet or exceed both Devon Energy and BLM minimum requirements. All casing strings will be filled while running in hole in order to not exceed collapse rating of the pipe.

Surface Casing Burst Design						
Load Case	External Pressure	Internal Pressure				
Pressure Test	Formation Pore Pressure	Max mud weight of next hole- section plus Test psi				
Drill Ahead	Formation Pore Pressure	Max mud weight of next hole section				
Displace to Gas	Formation Pore Pressure	Dry gas from next casing point				

Surface Casing Collapse Design						
Load Case	External Pressure	Internal Pressure				
Full Evacuation	Water gradient in cement, mud above TOC	None				
Cementing	Wet cement weight	Water (8.33ppg)				

Surface Casing Tension Design					
Load Case	Assumptions				
Overpull	100kips				
Runing in hole	3 ft/s				
Service Loads	N/A				

Casing Assumptions and Load Cases

Intermediate

All casing design assumptions were ran in Stress Check to determine safety factor which meet or exceed both Devon Energy and BLM minimum requirements. All casing strings will be filled while running in hole in order to not exceed collapse rating of the pipe.

Intermediate Casing Burst Design							
Load Case External Pressure Internal Pressure							
Pressure Test	Formation Pore Pressure	Max mud weight of next hole- section plus Test psi					
Drill Ahead	Formation Pore Pressure	Max mud weight of next hole section					
Fracture @ Shoe	Formation Pore Pressure	Dry gas					

Intermediate Casing Collapse Design						
Load Case External Pressure Internal Pressure						
Full Evacuation	Water gradient in cement, mud above TOC	None				
Cementing	Wet cement weight	Water (8.33ppg)				

Intermediate Casing Tension Design					
Load Case Assumptions					
Overpull	100kips				
Runing in hole	2 ft/s				
Service Loads	N/A				

Casing Assumptions and Load Cases

Surface

All casing design assumptions were ran in Stress Check to determine safety factor which meet or exceed both Devon Energy and BLM minimum requirements. All casing strings will be filled while running in hole in order to not exceed collapse rating of the pipe.

Surface Casing Burst Design						
Load Case External Pressure Internal Pressure						
Pressure Test	Formation Pore Pressure	Max mud weight of next hole- section plus Test psi				
Drill Ahead	Formation Pore Pressure	Max mud weight of next hole section				
Displace to Gas	Formation Pore Pressure	Dry gas from next casing point				

Surface Casing Collapse Design							
Load Case	External Pressure	Internal Pressure					
Full Evacuation	Water gradient in cement, mud above TOC	None					
Cementing	Wet cement weight	Water (8.33ppg)					

Surface Casing Tension Design					
Load Case Assumptions					
Overpull	100kips				
Runing in hole	3 ft/s				
Service Loads	N/A				



Devon Energy Center 333 West Sheridan Avenue Oklahoma City, Oklahoma 73102-5015

Hydrogen Sulfide (H₂S) Contingency Plan


For

Chincoteague 8-5 Fed Com 233H

Sec-8 T-25S R-32E 2314' FNL & 2150' FEL LAT. = 32.1457609' N (NAD83) LONG = 103.6955561' W

Lea County NM

Devon Energy Corp. Cont Plan. Page 1



Escape

Crews shall escape upwind of escaping gas in the event of an emergency release of gas. Escape can be facilitated from the location entrance road. Crews should then block the entrance to the location from the lease road so as not to allow anyone traversing into a hazardous area. The blockade should be at a safe distance outside of the ROE. <u>There are no homes or buildings in or near the ROE</u>.

Assumed 100 ppm ROE = 3000'

100 ppm H₂S concentration shall trigger activation of this plan.

Emergency Procedures

In the event of a release of gas containing H₂S, the first responder(s) must

- Isolate the area and prevent entry by other persons into the 100 ppm ROE.
- Evacuate any public places encompassed by the 100 ppm ROE.
- Be equipped with H₂S monitors and air packs in order to control the release.
- Use the "buddy system" to ensure no injuries occur during the response
- Take precautions to avoid personal injury during this operation.
- Contact operator and/or local officials to aid in operation. See list of phone numbers attached.
- Have received training in the
 - \circ Detection of H₂S, and
 - Measures for protection against the gas,
 - Equipment used for protection and emergency response.

Ignition of Gas Source

Should control of the well be considered lost and ignition considered, take care to protect against exposure to Sulfur Dioxide (SO₂). Intentional ignition must be coordinated with the NMOCD and local officials. Additionally the NM State Police may become involved. NM State Police shall be the Incident Command on scene of any major release. Take care to protect downwind whenever there is an ignition of the gas

Common	Chemical	Specific	Threshold	Hazardous	Lethal		
Name	Formula	Gravity	Limit	Limit	Concentration		
Hydrogen Sulfide	H ₂ S	1.189 Air = 1	10 ppm	100 ppm/hr	600 ppm		
Sulfur Dioxide	SO ₂	2.21 Air = 1	2 ppm	N/A	1000 ppm		

Characteristics of H₂S and SO₂

Contacting Authorities

Devon Energy Corp. personnel must liaison with local and state agencies to ensure a proper response to a major release. Additionally, the OCD must be notified of the release as soon as possible but no later than 4 hours. Agencies will ask for information such as type and volume of release, wind direction, location of release, etc. Be prepared with all information available. The following call list of essential and potential responders has been prepared for use during a release. Devon Energy Corp. Company response must be in coordination with the State of New Mexico's 'Hazardous Materials Emergency Response Plan' (HMER)

WCDSC Permian NM

Lea County (NAD83 New Mexico East) Sec 08-T25S-R32E Chincoteague 8-5 Fed Com 233H

Wellbore #1

Plan: Permit Plan 1

Standard Planning Report - Geographic

24 October, 2018

Database: Company: Project: Site: Well: Wellbore: Design:	Sec 08-T25S-F	ian NM AD83 New Mexi		TVD Refer MD Refer North Ref	once:	RI RI G	fell Chincoteague KB @ 3463.60ft KB @ 3463.60ft rid inimum Curvature	¥	m 233H
Geo Datum:	Lea County (NA US State Plane 1 North American D New Mexico East	Datum 1983	o East)≫	System Dat	tium:	Mea	n Sea Level		
Site	Sec 08-T25S-R	32E			· · ·	· *			
Site Position: From: Position Uncertainty:	Мар	E	orthing: asting: lot Radius:		,551.49 usft La	atitude: ongitude: rid Converge	nce:		32.152087 -103.705780 0.33 °
Well	Chincoteague 8-	-5 Fed Com 233	H			- · · · ·			1
Well Position	+N/-S +E/-W	0.00 ft 0.00 ft	Northing: Easting:	-	417,347.87 us 738,729.22 us	sft Long	itude:		32.145761 -103.695556
Position Uncertainty		0.50 ft	Wellhead Eleva	ation:		Grou	nd Level:		3,438.60 ft
Wellbore	Wellbore #1						9		
Magnetics	Model Nam IGRF	ie Sa 	mple Date 10/24/2018	Declina (°)	·····	Dip An (°)		(r	trength 11) 39.48478636
Design	Permit Plan 1								
Audit Notes:				_					
Version:			hase:	PROTOTYPE		n Depth:	0.(
Vertical Section:		Depth From (ft)		+N/-S (ft)	+E/-V (ft)	C	Direct (°)	Construction and the country	
		0.00		0.00	0.00)	0.26	8	
Plan Survey Tool Pro Depth From (ft)	Depth To	Date 10/24/20 survey (Wellbore		Tool Name		Remarks			
1 0.00	18,256.92 P	ermit Plan 1 (We	libore #1)	MWD+HDGN					
				OWSG MWD	+ HDGM				
Plan Sections Measured Depth Inclin (ft) (*	1214 1278 million 1277 1277 1277 1277 1277 1277 1277 127	(ft)		+E/-W - (ft)	Dogleg Rats (*/100usft)	Build Rate (?/100usft)	Tum Rate (*/100ustt)	TFO (°)	Target
0.00 5,000.00		0.00 0. 0.00 5,000.	00 0.00 00 0.00		0.00 0.00	0.00 0.00	0.00 0.00	0.00 0.00	
5,271.03		6.00 5,000. 60.20 5,270.		2.71	1.25	1.25	0.00	160.20	
9,518.86		0.20 9,511.			0.00	0.00	0.00	0.00	
9,744.71 10,094.75		0.00 9,737. 0.00 10,087.			1.50 0.00	-1.50 0.00	0.00 0.00	180.00 0.00	
10,994.75		i9.60 10,660.			10.00	10.00	0.00		PBHL - Chincoteague

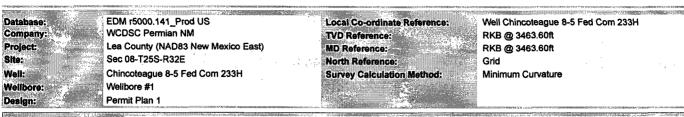
Database	•	EDM	r5000.141
Company			SC Permi
Project:		Lea (County (NA
Site:		Sec (08-T25S-R
Well:			coteague 8
Wellbore			xore #1
Design:		Perm	it Plan 1

M r5000.141_Prod US CDSC Permian NM a *County (*NAD83 New Mexico East) c 08-T25S-R32E incoteague 8-5 Fed Com 233H illoore #1 Local Co-ordinate Reference; TVD Reference; MD Reference; North Reference; Survey Calculation Method; Well Chincoteague 8-5 Fed Com 233H RKB @ 3463.60ft RKB @ 3463.60ft Grid Minimum Curvature

ഷ്ഥ

Planned Survey				98) (jet og j			ASIS SHARE	acteritistica a	
Measured			Vertical			Мар	Мар		
Depth	Inclination	Azimuth	Depth	+N/-S	+E/-W	Northing	Easting		
(ft)	(°)	(°)	(ft)	(ft)	(ft)	(usft)	(usft)	Latitude	Longitude
0.00	0.00	0.00	0.00	0.00	0.00	417,347.87	738,729.22	32.145761	-103.695556
100.00	0.00	0.00	100.00	0.00	0.00	417,347.87	738,729.22	32.145761	-103.695556
200.00	0.00	0.00	200.00	0.00	0.00	417,347.87	738,729.22	32.145761	-103.695556
300.00	0.00	0.00	300.00	0.00	0.00	417,347.87	738,729.22	32.145761	-103.695556
400.00	0.00	0.00	400.00	0.00	0.00	417,347.87	738,729.22	32.145761	-103.695556
500.00 600.00	0.00	0.00	500.00	0.00	0.00	417,347.87	738,729.22	32.145761	-103.695556
700.00	0.00 0.00	0.00 0.00	600.00 700.00	0.00 0.00	0.00 0.00	417,347.87	738,729.22	32.145761	-103.695556
800.00	0.00	0.00	800.00	0.00	0.00	417,347.87 417,347.87	738,729.22 738,729.22	32.145761 32.145761	-103.695556 -103.695556
900.00	0.00	0.00	900.00	0.00	0.00	417,347.87	738,729.22	32.145761	-103.695556
1,000.00	0.00	0.00	1,000.00	0.00	0.00	417,347.87	738,729.22	32.145761	-103.695556
1,100.00	0.00	0.00	1,100.00	0.00	0.00	417,347.87	738,729.22	32.145761	-103.695556
1,200.00	0.00	0.00	1,200.00	0.00	0.00	417,347.87	738,729.22	32.145761	-103.695556
1,300.00	0.00	0.00	1,300.00	0.00	0.00	417,347.87	738,729.22	32.145761	-103.695556
1,400.00	0.00	0.00	1,400.00	0.00	0.00	417,347.87	738,729.22	32.145761	-103.695556
1,500.00	0.00	0.00	1,500.00	0.00	0.00	417,347.87	738,729.22	32.145761	-103.695556
1,600.00	0.00	0.00	1,600.00	0.00	0.00	417,347.87	738,729.22	32.145761	~103.695556
1,700.00	0.00	0.00	1,700.00	0.00	0.00		738,729.22	32.145761	-103.695556
1,800.00	0.00	0.00	1,800.00	0.00	0.00	417,347.87	738,729.22	32.145761	-103.695556
1,900.00	0.00	0.00	1,900.00	0.00	0.00	417,347.87	738,729.22	32.145761	~103.695556
2,000.00	0.00	0.00	2,000.00	0.00	0.00	417,347.87	738,729.22	32.145761	-103.695556
2,100.00	0.00	0.00	2,100.00	0.00	0.00	417,347.87	738,729.22	32.145761	-103.695556
2,200.00	0.00	0.00	2,200.00	0.00	0.00	417,347.87	738,729.22	32.145761	-103.695556
2,300.00	0.00 0.00	0.00 0.00	2,300.00	0.00	0.00	417,347.87	738,729.22	32.145761	-103.695556
2,400.00 2,500.00	0.00	0.00	2,400.00 2,500.00	0.00 0.00	0.00 0.00	417,347.87 417,347.87	738,729.22 738,729.22	32.145761 32.145761	-103.695556 -103.695556
2,600.00	0.00	0.00	2,500.00	0.00	0.00	417,347.87	738,729.22	32.145761	-103.695556
2,700.00	0.00	0.00	2,700.00	0.00	0.00	417,347.87	738,729.22	32.145761	-103.695556
2,800.00	0.00	0.00	2,800.00	0.00	0.00	417,347.87	738,729.22	32.145761	-103.695556
2,900.00	0.00	0.00	2,900.00	0.00	0.00	417,347.87	738,729.22	32.145761	-103.695556
3,000.00	0.00	0.00	3,000.00	0.00	0.00	417,347.87	738,729.22	32.145761	-103.695556
3,100.00	0.00	0.00	3,100.00	0.00	0.00	417,347.87	738,729.22	32.145761	-103.695556
3,200.00	0.00	0.00	3,200.00	0.00	0.00	417,347.87	738,729.22	32.145761	-103.695556
3,300.00	0.00	0.00	3,300.00	0.00	0.00	417,347.87	738,729.22	32.145761	-103.695556
3,400.00	0.00	0.00	3,400.00	0.00	0.00	417,347.87	738,729.22	32.145761	-103.695556
3,500.00	0.00	0.00	3,500.00	0.00	0.00	417,347.87	738,729.22	32.145761	-103.695556
3,600.00	0.00	0.00	3,600.00	0.00	0.00	417,347.87	738,729.22	32.145761	-103.695556
3,700.00	0.00	0.00	3,700.00	0.00	0.00	417,347.87	738,729.22	32.145761	-103.695556
3,800.00	0.00	0.00	3,800.00	0.00	0.00	417,347.87	738,729.22	32.145761	-103.695556
3,900.00 4,000.00	0.00 0.00	0.00 0.00	3,900.00	0.00	0.00	417,347.87	738,729.22	32.145761 32.145761	-103.695556 -103.695556
4,000.00	0.00	0.00	4,000.00 4,100.00	0.00 0.00	0.00 0.00	417,347.87 417 347 87	738,729.22 738,729.22	32.145761	-103.695556
4,100.00	0.00	0.00	4,100.00	0.00	0.00	417,347.87 417,347.87	738,729.22	32.145761	-103.695556
4,300.00	0.00	0.00	4,200.00	0.00	0.00	417,347.87	738,729.22	32.145761	-103.695556
4,400.00	0.00	0.00	4,400.00	0.00	0.00	417,347.87	738,729.22	32.145761	-103.695556
4,500.00	0.00	0.00	4,500.00	0.00	0.00	417,347.87	738,729.22	32.145761	-103.695556
4,600.00	0.00	0.00	4,600.00	0.00	0.00	417,347.87	738,729.22	32,145761	-103.695556
4,700.00	0.00	0.00	4,700.00	0.00	0.00	417,347.87	738,729.22	32,145761	-103.695556
4,800.00	0.00	0.00	4,800.00	0.00	0.00	417,347.87	738,729.22	32.145761	-103.695556
4,900.00	0.00	0.00	4,900.00	0.00	0.00	417,347.87	738,729.22	32.145761	-103.695556
5,000.00	0.00	0.00	5,000.00	0.00	0.00	417,347.87	738,729.22	32.145761	-103.695556
5,100.00	1.25	160.20	5,099.99	-1.03	0.37	417,346.84	738,729.59	32.145758	-103.695555
5,200.00	2.50	160.20	5,199.94	-4.10	1.48	417,343.76	738,730.69	32.145750	-103.695552
5,271.03	3.39	160.20	5,270.87	-7.54	2.71	417,340.33	738,731.93	32.145740	-103.695548
5,300.00	3.39	160.20	5,299.79	-9.15	3.29	417,338.72	738,732.51	32.145736	-103.695546

COMPASS 5000.14 Build 85



Planned Survey

Measured			Vertical			Мар	Map		
Depth (ft)	Inclination (°)	Azimuth (°)	Depth (ft)	+N/-S (ft)	+E/-W (ft)	Northing (usft)	Easting (usft)	Latitude	Longitude
		21137870 0							Ŧ
5,400.00	3.39	160.20	5,399.62	-14.71	5.29	417,333.16	738,734.51	32.145720	-103.695
5,500.00	3.39	160.20	5,499.44 5.599.27	-20.27	7.30	417,327.60	738,736.51	32.145705	-103.69 -103.69
5,600.00	3.39	160.20	•	-25.83	9.30	417,322.04	738,738.51	32.145690	
5,700.00	3.39	160.20	5,699.09	-31.39 -36.95	11.30	417,316.48	738,740.52	32.145675	-103.69 -103.69
5,800.00	3.39 3.39	160.20 160.20	5,798.92 5,898.74	-36.95 -42.51	13.30 15.30	417,310.92	738,742.52 738,744.52	32.145659 32.145644	-103.69
5,900.00 6,000.00	3.39	160.20	5,998.57 5,998.57	-42.51	15.30	417,305.36 417,299.80	738,746.52	32.145629	-103.69
6,100.00	3.39	160.20	5,998.37 6.098.39	-48.07 -53.63	17.30		738,748.52	32.145613	-103.69
6,200.00	3.39	160.20	6,198,22	-59.19	21.31	417,294.24 417,288.68	738,750.52	32.145598	-103.69
6,300.00	3.39	160.20	6,298.04	-64.75	23.31	417,283.12	738,752.53	32.145583	-103.69
6,400.00	3.39	160.20	6,397.87	-70.31	25.31	417,277.56	738,754.53	32.145567	-103.69
6,400.00 6,500.00	3.39	160.20	6,497.69	-75.87	25.31	417,272.00	738,756.53	32.145552	-103.69
6,600.00	3.39	160.20	6,597.52	-81.43	29.31	417,266.44	738,758.53	32.145537	-103.69
6,700.00	3.39	160.20	6,697.35	-86.99	31.32	417,260.88	738,760.53	32.145521	-103.69
6,800.00	3.39	160.20	6,797.17	-92.55	33.32	417,255.32	738,762.53	32.145506	-103.69
6,900.00	3.39	160.20	6,897.00	-98.11	35.32	417,249.76	738,764.54	32.145491	-103.69
7,000.00	3.39	160.20	6,996.82	-103.67	37.32	417,244.20	738,766.54	32.145475	-103.69
7,100.00	3.39	160.20	7,096.65	-109.23	39.32	417,238.64	738,768.54	32.145460	-103.69
7,200.00	3.39	160.20	7,196.47	-114.79	41.32	417,233.08	738,770.54	32.145445	-103.69
7,300.00	3.39	160.20	7,296.30	-120.35	43.33	417,227.52	738,772.54	32.145429	-103.69
7,400.00	3.39	160.20	7,396.12	-125.91	45.33	417,221.96	738,774.54	32.145414	-103.69
7,500.00	3.39	160.20	7,495.95	-131.47	47.33	417,216.40	738,776.55	32.145399	-103.69
7,600.00	3.39	160.20	7,595.77	-137.03	49.33	417,210.84	738,778.55	32.145384	-103.69
7,700.00	3.39	160.20	7,695.60	-142.59	51.33	417,205.28	738,780.55	32.145368	-103.69
7,800.00	3.39	160.20	7,795.42	-148.15	53.33	417,199.72	738,782.55	32.145353	-103.69
7,900.00	3.39	160.20	7,895.25	-153.71	55.34	417,194.16	738,784.55	32.145338	-103.69
8,000.00	3.39	160.20	7,995.07	-159.27	57.34	417,188.60	738,786.55	32.145322	-103.69
8,100.00	3.39	160.20	8,094.90	-164.83	59.34	417,183.04	738,788.56	32.145307	-103.69
8,200.00	3.39	160.20	8,194.72	-170.39	61.34	417,177.48	738,790.56	32.145292	-103.69
8,300.00	3.39	160.20	8,294.55	-175.95	63.34	417,171.92	738,792.56	32.145276	-103.69
8,400.00	3.39	160.20	8,394.37	-181.51	65.34	417,166.36	738,794.56	32.145261	-103.69
8,500.00	3.39	160.20	8,494.20	-187.07	67.35	417,160.80	738,796.56	32.145246	-103.69
8,600.00	3.39	160.20	8,594.02	-192.63	69.35	417,155.24	738,798.56	32.145230	-103.69
8,700.00	3.39	160.20	8,693.85	-198.19	71.35	417,149.68	738,800.56	32.145215	-103.69
8,800.00	3.39	160.20	8,793.68	-203.75	73.35	417,144.12	738,802.57	32.145200	-103.69
8,900.00	3.39	160.20	8,893.50	-209.31	75.35	417,138.56	738,804.57	32.145184	-103.69
9,000.00	3.39	160.20	8,993.33	-214.87	77.35	417,133.00	738,806.57	32.145169	-103.69
9,100.00	3.39	160.20	9,093.15	-220.43	79.35	417,127.44	738,808.57	32.145154	-103.69
9,200.00	3.39	160.20	9,192.98	-225.99	81.36	417,121.88	738,810.57	32.145138	-103.69
9,300.00	3.39	160.20	9,292.80	-231.55	83.36	417,116.32	738,812.57	32.145123	-103.69
9,400.00	3.39	160.20	9,392.63	-237.11	85.36	417,110.76	738,814.58	32.145108	-103.69
9,500.00	3.39	160.20	9,492.45	-242.67	87.36	417,105.20	738,816.58	32.145093	-103.69
9,518.86	3.39	160.20	9,511.28	-243.72	87.74	417,104.15	738,816.96	32.145090	-103.69
9,600.00	2.17	160.20	9,592.32	-247.42	89.07	417,100.45	738,818.29	32.145079	-103.69
9,700.00	0.67	160.20	9,692.29	-249.75	89.91	417,098.12	738,819.13	32.145073	-103.69
9,744.71	0.00	0.00	9,737.00	-250.00	90.00	417,097.87	738,819.22	32.145072	-103.69
9,800.00	0.00	0.00	9,792.29	-250.00	90.00	417,097.87	738,819.22	32.145072	-103.69
9,900.00	0.00	0.00	9,892.29	-250.00	90.00	417,097.87	738,819.22	32.145072	-103.69
10,000.00	0.00	0.00	9,992.29	-250.00	90.00	417,097.87	738,819.22	32.145072	-103.69
10,094.75	0.00	0.00	10,087.04	-250.00	90.00	417,097.87	738,819.22	32.145072	-103.69
KOP @ 1	0095' MD, 25	64' FNL, 2060	FEL	. ² .	1997 - 19	service in the service of the servic	e There is	dy in the second	
10,100.00	0.52	359.60	10,092.29	-249.98	90.00	417,097.89	738,819.22	32.145072	-103.69
10,200.00	10.52	359.60	10,191.70	-240.36	89.93	417,107.51	738,819.15	32.145099	-103.69


200300000000000000000000000000000000000			
Database:	EDM r5000.141_Prod US	Local Co-ordinate Reference:	Well Chincoteague 8-5 Fed Com 233H
Company:	WCDSC Permian NM	TVD Reference:	RKB @ 3463.60ft
Project:	Lea County (NAD83 New Mexico East)	MD Reference:	RKB @ 3463.60ft
Site:	Sec 08-T25S-R32E	North Reference:	Grid
Well:	Chincoteague 8-5 Fed Com 233H	Survey Calculation Method:	Minimum Curvature
Wellbore:	Wellbore #1		
Design:	Permit Plan 1		
Planned Survey		an nga nga nga nga nga nga nga nga nga n	
			polo de calego de la companya de la Companya de la companya de la company

Measured			Vertical			Мар	Мар		
Depth	Inclination	Azimuth	Depth	+N/-S	+E/-W	Northing	Easting		
(ft)	(?)	(°)	(ft)	(ft)	(ft)	(usft)	(usft)	Latitude	Longitude
10,246.59	15.18	359.60	10,237.11	-230.00	89.86	417,117.87	738,819.07	32.145127	-103.69527
FTP @ 1	0247' MD, 254	14' FNL, 2060	FEL						and the second
10,300.00	20.52	359.60	10,287.93	-213.63	89.74	417,134.24	738,818.96	32.145172	-103.69527
10,400.00	30.52	359.60	10,378.05	-170.60	89.44	417,177.27	738,818.66	32.145291	-103.69527
10,500.00	40.52	359.60	10,459.33	-112.57	89.03	417,235.30	738,818.24	32.145450	-103.69527
10,600.00	50.52	359.60	10,529.31	-41.30	88.52	417,306.57	738,817.74	32.145646	-103.69527
10,700.00	60.52	359.60	10,585.84	41.03	87.94	417,388.90	738,817.16	32.145872	-103.69527
10,800.00	70.52	359.60	10,627.22	131.92	87.30	417,479.79	738,816.52	32.146122	-103.69527
10,900.00	80.52 90.00	359.60	10,652.18	228.62	86.62	417,576.49 417,670.81	738,815.83	32.146388	-103.69527 -103.69527
10,994.75 11,000.00	90.00	359.60 359.60	10,660.00 10,660.00	322.94 328.19	85.95 85.91	417,676.06	738,815.17 738,815.13	32.146647 32.146662	-103.69527
11,100.00	90.00	359.60	10,660.00	428.19	85.21	417,776.06	738,814.42	32.146937	-103.69527
11,200.00	90.00	359.60	10,660.00	528.18	84.50	417,876.05	738,813.72	32.147211	-103.69527
11,300.00	90.00	359.60	10,660.00	628.18	83.79	417,976.05	738,813.01	32.147486	-103.69527
11,400.00	90.00	359.60	10,660.00	728.18	83.09	418,076.05	738,812.30	32.147761	-103.69527
11,500.00	90.00	359.60	10,660.00	828.18	82.38	418,176.05	738,811.60	32.148036	-103.69527
11,600.00		359.60	10,660.00	928.17	81.67	418,276.04	738,810.89	32.148311	-103.6952
11,700.00		359.60	10,660.00	1,028.17	80.97	418,376.04	738,810.18	32.148586	-103.6952
11,800.00		359.60	10,660.00	1,128.17	80.26	418,476.04	738,809.47	32.148861	-103.6952
11,900.00		359.60	10,660.00	1,228.17	79.55	418,576.03	738,808.77	32.149136	-103.6952
12,000.00		359.60	10,660.00	1,328.16	78.84	418,676.03	738,808.06	32.149411	-103.6952
12,100.00		359.60	10,660.00	1,428.16	78.14	418,776.03	738,807.35	32.149685	-103.6952
12,200.00	90.00	359.60	10,660.00	1,528.16	77.43	418,876.03	738,806.65	32.149960	-103.6952
12,300.00	90.00	359.60	10,660.00	1,628.16	76.72	418,976.02	738,805.94	32.150235	-103.6952
12,400.00	90.00	359.60	10,660.00	1,728.15	76.02	419,076.02	738,805.23	32.150510	-103.6952
12,500.00	90.00	359.60	10,660.00	1,828.15	75.31	419,176.02	738,804.53	32.150785	-103.6952
12,600.00	90.00	359.60	10,660.00	1,928.15	74.60	419,276.02	738,803.82	32.151060	-103.6952
12,700.00	90.00	359.60	10,660.00	2,028.15	73.90	419,376.01	738,803.11	32.151335	-103.6952
12,800.00	90.00	359.60	10,660.00	2,128.14	73.19	419,476.01	738,802.41	32.151610	-103.6952
12,900.00	90.00	359.60	10,660.00	2,228.14	72.48	419,576.01	738,801.70	32.151884	-103.6952
12,985.86	90.00	359.60	10,660.00	2,314.00	71.88	419,661.86	738,801.09	32.152120	-103.6952
Cross S	ection @ 1298	36' MD, 0' FSI	L, 2060' FEL						
13,000.00	90.00	359.60	10,660.00	2,328.14	71.78	419,676.00	738,800.99	32.152159	-103.6952
13,100.00	90.00	359.60	10,660.00	2,428.14	71.07	419,776.00	738,800.29	32.152434	-103.6952
13,200.00	90.00	359.60	10,660.00	2,528.13	70.36	419,876.00	738,799.58	32.152709	-103.6952
13,300.00	90.00	359.60	10,660.00	2,628.13	69.66	419,976.00	738,798.87	32.152984	-103.6952
13,400.00		359.60	10,660.00	2,728.13	68.95	420,075.99	738,798.17	32.153259	-103.6952
13,500.00		359.60	10,660.00	2,828.13	68.24	420,175.99	738,797.46	32.153534	-103.6952
13,600.00		359.60	10,660.00	2,928.12	67.54	420,275.99	738,796.75	32.153809	-103.6952
13,700.00		359.60	10,660.00	3,028.12	66.83	420,375.99	738,796.05	32.154084	-103.6952
13,800.00		359.60	10,660.00	3,128.12	66.12	420,475.98	738,795.34	32.154358	-103.6952
13,900.00		359.60	10,660.00	3,228.12	65.42	420,575.98	738,794.63	32.154633	-103.6952
14,000.00		359.60	10,660.00	3,328.11	64.71	420,675.98	738,793.93	32.154908	-103.6952
14,100.00		359.60	10,660.00	3,428.11	64.00	420,775.97	738,793.22	32.155183	-103.6952
14,200.00		359.60	10,660.00	3,528.11	63.30	420,875.97	738,792.51	32.155458	-103.6952
14,300.00			10,660.00	3,628.11	62.59	420,975.97	738,791.80	32.155733	-103.6952
14,400.00			10,660.00	3,728.10	61.88	421,075.97	738,791.10	32.156008	-103.6952
14,500.00		359.60	10,660.00	3,828.10	61.17	421,175.96	738,790.39	32.156283	-103.6952
14,600.00		359.60	10,660.00	3,928.10	60.47 50.76	421,275.96	738,789.68	32.156557	-103.695
14,700.00		359.60	10,660.00	4,028.10	59.76 50.05	421,375.96	738,788.98	32.156832	-103.6952
14,800.00			10,660.00	4,128.09	59.05	421,475.96	738,788.27	32.157107	-103.6952
14,900.00			10,660.00	4,228.09	58.35	421,575.95	738,787.56	32.157382	-103.6952
15,000.00			10,660.00	4,328.09	57.64	421,675.95	738,786.86	32.157657	-103.6952
15,100.00	90.00	359.60	10,660.00	4,428.09	56.93	421,775.95	738,786.15	32.157932	-103.6952

ntabase: opect: te: ell: ellbore: vsign:	WCD Lea C Sec 0 Chinc Wellb	8-T25S-R32E	IM 3 New Mexico I		TVD Refe MD Refe North Re	rence:	Well Chin RKB @ 3 RKB @ 3 Grid Minimum	463.60ft	233H
lanned Survey	•						***************************************	. ⁵	
						NECO			
Measured			Vertical			Map	Map		
Depth (ft)	Inclination (°)	Azimuth (°)	Depth (ft)	+N/-S (ft)	+E/-W (ft)	Northing (usft)	Easting (usft)	Latitude	Longitude
15,200.00	90.00	359.60	10,660.00	4,528.09	56.23	421,875.95	738,785.44	32.158207	-103.6952
15,300.00	90.00	359.60	10,660.00	4,628.08	55.52	421,975.94	738,784.74	32.158482	-103.6952
15,400.00	90.00	359.60	10,660.00	4,728.08	54.81	422,075.94	738,784.03	32.158756	-103.6952
15,500.00	90.00	359.60	10,660.00	4,828.08	54.11	422,175.94	738,783.32	32.159031	-103.6952
15,600.00	90.00	359.60	10,660.00	4,928.08	53.40	422,275.93	738,782.62	32.159306	-103.6952
15,700.00	90.00	359.60	10,660.00	5,028.07	52.69	422,375.93	738,781.91	32.159581	-103.6952
15,800.00	90.00	359.60	10,660.00	5,128.07	51.99	422,475.93	738,781.20	32.159856	-103.6952
15,900.00	90.00	359.60	10,660.00	5,228.07	51.28	422,575.93	738,780.50	32.160131	-103.6952
16,000.00	90.00	359.60	10,660.00	5,328.07	50.57	422,675.92	738,779.79	32.160406	-103.6952
16,100.00	90.00	359.60	10,660.00	5,428.06	49.87	422,775.92	738,779.08	32.160681	-103.6952
16,200.00	90.00	359.60	10,660.00	5,528.06	49.16	422,875.92	738,778.38	32.160956	-103.6952
16,300.00	90.00	359.60	10,660.00	5,628.06	48.45	422,975.92	738,777.67	32,161230	-103.6952
16,400.00	90.00	359.60	10,660.00	5,728.06	47.75	423,075.91	738,776.96	32.161505	-103.6952
16,500.00	90.00	359.60	10,660.00	5,828.05	47.04	423,175.91	738,776.25	32,161780	-103.6952
16,600.00	90.00	359.60	10,660.00	5,928.05	46.33	423,275.91	738,775.55	32.162055	-103.6952
16,700.00	90.00	359.60	10,660.00	6,028.05	45.62	423,375.90	738,774.84	32.162330	-103.6952
16,800.00	90.00	359.60	10,660.00	6,128.05	44.92	423,475.90	738,774.13	32.162605	-103.6952
16,900.00	90.00	359.60	10,660.00	6,228.04	44.21	423,575.90	738,773.43	32.162880	-103.6952
17,000.00	90.00	359.60	10,660.00	6,328.04	43.50	423,675.90	738,772.72	32.163155	-103.6952
17,100.00	90.00	359.60	10,660.00	6,428.04	42.80	423,775.89	738,772.01	32.163429	-103.6952
17,200.00	90.00	359.60	10,660.00	6,528.04	42.09	423,875.89	738,771.31	32.163704	-103.6952
17,300.00	90.00	359.60	10,660.00	6,628.03	41.38	423,975.89	738,770.60	32.163979	-103.6952
17,400.00	90.00	359.60	10,660.00	6,728.03	40.68	424,075.89	738,769.89	32.164254	-103.695
17,500.00	90.00	359.60	10,660.00	6,828.03	39.97	424,175.88	738,769.19	32.164529	-103.6952
17,600.00	90.00	359.60	10,660.00	6,928.03	39.26	424,275.88	738,768.48	32.164804	-103.6952
17,700.00	90.00	359.60	10,660.00	7,028.02	38.56	424,375.88	738,767.77	32.165079	-103.695
17,800.00	90.00	359.60	10,660.00	7,128.02	37.85	424,475.88	738,767.07	32.165354	-103.695
17,900.00	90.00	359.60	10,660.00	7,228.02	37.14	424,575.87	738,766.36	32.165628	-103.695
18,000.00	90.00	359.60	10,660.00	7,328.02	36.44	424,675.87	738,765.65	32.165903	-103.695
18,100.00	90.00	359.60	10,660.00	7,428.01	35.73	424,775.87	738,764.95	32.166178	-103.695
18,176.92	90.00	359.60	10,660.00	7,504.93	35.19	424,852.79	738,764.40	32.166390	-103.695
LTP @ 1	8177' MD, 100	' FNL, 2060' F	EL •	er -				1. S. F.	· .
18,200.00	90.00	359.60	10,660.00	7,528.01	35.02	424,875.86	738,764.24	32.166453	-103.695
18,256.91	90.00	359.60	10,660.00	7,584.92	34.62	424,932.77	738,763.84	32.166610	-103.695
PBHL; 2	0' FNL, 2060'	FEL					and the second	n ann an tha an tha	
18,256.92	90.00	359.60	10,660.00	7,584.93	34.62	424,932.78	738,763.84	32.166610	-103.695

- Point			•	, ,	•				
 plan misses target cente 	r by 7585.00	oft at 0.00ft	MD (0.00 T	IVD, 0.00 N, 0.	00 E)				
PBHL - Chincoteague 8-	0.00	0.00	0.00	7,584.93	34.62	424,932.78	738,763.84	32.166610	-103.695299
and the second	and shares the same as	p Dir. (°)	TVD (ft)	+N/-S (ft)	+E/-W (ft)	Northing (usft)	Easting (usft)	Latitude	Longitude

Database; Company; Project: Site: Well: Well: Wellbore: Design:	WCDS Lea Co Sec 08 Chinco Wellbo	EDM r5000.141_Prod US WCDSC Permian NM Lea County (NAD83 New Mexico East) Sec 08-T25S-R32E Chincoteague 8-5 Fed Com 233H Wellbore #1 Permit Plan 1		TVD Refe MD Refe North Re	rence:	Well Chincoteague 8-5 Fed Com 233H RKB @ 3463.60ft RKB @ 3463.60ft Grid Minimum Curvature		
Plan Annotati	ions Measured Depth (ft)	Vertical Depth (ft)	Local Coord +N/-S (ft)	linates +E/-W (ft)	Comment			
	10,094.75 10,246.59 12,985.86 18,176.92	10,087.04 10,237.11 10,660.00 10,660.00	-250.00 -230.00 2,314.00 7,504.93	90.00 89.86 71.88 35.19	KOP @ 10095' MD, 250 FTP @ 10247' MD, 254 Cross Section @ 12986 LTP @ 18177' MD, 100	14' FNL, 2060' FEL 5' MD, 0' FSL, 2060' FEL	антарияния и на	



WCDSC Permian NM Chincoteague 8-5 Fed Com 233H - Permit Plan 1

Lea County (NAD83 New Mexico East) Sec 08-T25S-R32E Your Ref:

Measured Depth (ft)	inci.	Azim.	Vertie Dept (ft)		Northings (ft)	Eastings (ft)	Vertical Section (ft)	Dogleg Rate (°/100ft)
0	. (0 0	0	0	0)	0	0	0
100	. () (0	100	0)	0	0	0
200	. () (0	200	0)	0	0	0
300		D (0	300	0)	0	0	0
400	. (D (0	400	0)	0	0	0
500	(D (0	500	0	ł	0	0	0
600	. (0 0	0	600	0)	0	0	0
700		0 0	0	700	0)	0	0	0
800	. (0 (0	800	0)	0	0	0
900	. (0 0	0	900	0	1	0	0	0
1000		0 0	0	1000	0)	0	0	0
1100		D (0	1100	0)	0	0	0
1200		D (0	1200	0)	0	0	0
1300		0 0	0	1300	0)	0	0	0
1400	. (0	0	1400	0)	0	0	0
1500			0	1500	0)	0	0	0
1600		0 0	0	1600	0)	0	0	0
1700			0	1700	0		0	0	0
1800			0	1800	0		0	0	0
1900			0	1900	0		0	0	0
2000			0	2000	0		0	0	0
2100			0	2100	0		0	0	0
2200			0	2200	0		0	0	0
2300			0	2300	0		0	0	0
2400		0	0	2400	0)	0	0	0
2500			0	2500	0		0	0	0
2600	() (0	2600	0)	0	0	0
2700	() (0	2700	0)	0	0	0
2800	() (0	2800	0)	0	0	0
2900	(0	0	2900	0)	0	0	0
3000	() (0	3000	0)	0	0	0
3100	(D	0	3100	C)	0	0	0

3200	0	0	3200	0	0	0	0
3300	0	0	3300	0	0	0	0
3400	0	0	3400	0	0	0	0
3500	0	0	3500	0	0	0	0
3600	0	0	3600	0	0	0	0
3700	0	0	3700	0	0	0	0
3800	0	0	3800	0	0	0	0
3900	0	0	3900	0	0	0	0
4000	0	0	4000	0	0	0	0
4100	0	0	4100	0	0	0	0
4200	0	0	4200	0	0	0	0
4300	0	0	4300	0	0	0	0
4400	0	0	4400	0	0	0	0
4500	0	0	4500	0	0	0	0
4600	0	0	4600	0	0	0	0
4700	0	0	4700	0	0	0	0
4800	0	0	4800	0	0	0	0
4900	0	0	4900	0	0	0	0
5000	0	0	5000	0	0	0	0
5100	1.25	160.201	5099.99	-1.03	0.37	-1.02	1.25
5200	2.5	160.201	5199.94	-4.1	1.48	-4.1	1.25
5271.02	3.388	160.201	5270.87	-7.54	2.71	-7.52	1.25
5300	3.388	160.201	5299.79	-9.15	3.29	-9.13	0
5400	3.388	160.201	5399.62	-14.71	5.29	-14.68	0
5500	3.388	160.201	5499.44	-20.27	7.3	-20.23	0
5600	3.388	160.201	5599.27	-25.83	9.3	-25.79	0
5700	3.388	160.201	5699.09	-31.39	11.3	-31.34	0
5800	3.388	160.201	5798.92	-36.95	13.3	-36.89	0
5900	3.388	160.201	5898.74	-42.51	15.3	-42.44	0
6000	3.388	160.201	5998.57	-48.07	17.3	-47.99	0
6100	3.388	160.201	6098.39	-53.63	19.31	-53.54	0
6200	3.388	160.201	6198.22	-59.19	21.31	-59.09	0
6300	3.388	160.201	6298.04	-64.75	23.31	-64.64	0
6400	3.388	160.201	6397.87	-70.31	25.31	-70.19	0
6500	3.388	160.201	6497.69	-75.87	27.31	-75.74	0
6600	3.388	160.201	6597.52	-81.43	29.31	-81.29	0
6700	3.388	160.201	6697.34	-86.99	31.32	-86.84	0
6800	3.388	160.201	6797.17	-92.55	33.32	-92.4	0
6900	3.388	160.201	6897	-98.11	35.32	-97.95	0
7000	3.388	160.201	6996.82	-103.67	37.32	-103.5	0
7100	3.388	160.201	7096.65	-109.23	39.32	-109.05	0
7200	3.388	160.201	7196.47	-114.79	41.32	-114.6	0
7300	3.388	160.201	7296.3	-120.35	43.33	-120.15	0
7400	3.388	160.201	7396.12	-125.91	45.33	-125.7	0
7500	3.388	160.201	7495.95	-131.47	47.33	-131.25	0
7600	3.388	160.201	7595.77	-137.03	49.33	-136.8	0
7700	3.388	160.201	7695.6	-142.59	51.33	-142.35	0

7800 3.388 160.201 7795.42 -148.15 53.33 -147.9 7900 3.388 160.201 7895.25 -153.71 55.34 -154.56 8000 3.388 160.201 8094.9 -164.83 59.34 -164.56 8200 3.388 160.201 8294.55 -175.95 63.34 -175.66 8400 3.388 160.201 8294.55 -175.95 63.34 -186.76 8600 3.388 160.201 8494.2 -192.63 69.35 -192.31 8700 3.388 160.201 8693.85 -198.19 71.35 -203.41 8800 3.388 160.201 893.33 -214.87 77.35 -220.42 9000 3.388 160.201 993.15 -220.43 79.35 -220.07 9200 3.388 160.201 992.8 -231.55 83.66 -231.17 9400 3.388 160.201 992.92 -244.67 87.64 -242.27 9500 3.388 160.201 952.32 -244.72 89.7								
8000 3.388 160.201 795.07 -159.27 57.34 -159.01 8100 3.388 160.201 8094.9 -164.83 59.34 -175.66 8200 3.388 160.201 8294.55 -175.95 63.34 -175.66 8400 3.388 160.201 8594.02 -187.07 67.35 -186.76 8600 3.388 160.201 8594.02 -192.63 69.35 -197.86 8700 3.388 160.201 8793.67 -203.75 73.35 -203.41 8900 3.388 160.201 8993.33 -214.87 77.35 -214.52 9100 3.388 160.201 992.8 -231.55 83.36 -231.17 9400 3.388 160.201 922.8 -231.55 83.36 -242.77 9518.86 3.388 160.201 952.32 -247.42 89.07 -247.01 9700 0.671 160.201 952.29 -249.75 89.91 -249.34	7800	3.388	160.201	7795.42	-148.15	53.33	-147.9	0
8100 3.388 160.201 8094.9 -164.83 59.34 -164.55 8200 3.388 160.201 8194.72 -170.39 61.34 -170.11 8300 3.388 160.201 8294.55 -175.95 63.34 -175.66 8400 3.388 160.201 8394.37 -181.51 65.34 -181.57 8600 3.388 160.201 8494.2 -192.63 69.35 -192.31 8700 3.388 160.201 8693.85 -198.19 71.35 -208.46 8800 3.388 160.201 8933.5 -209.31 75.35 -208.96 9000 3.388 160.201 8933.3 -214.87 77.35 -214.52 9100 3.388 160.201 992.8 -221.99 81.36 -225.62 9300 3.388 160.201 932.63 -237.11 85.36 -236.72 9500 0.671 160.201 9592.29 -240.75 89.91 -249.27	7900	3.388	160.201	7895.25	-153.71	55.34	-153.46	0
8200 3.388 160.201 8194.72 -170.39 61.34 -170.11 8300 3.388 160.201 8294.55 -175.95 63.34 -175.66 8400 3.388 160.201 8394.37 -181.51 65.34 -181.21 8500 3.388 160.201 8594.02 -192.63 69.35 -192.31 8600 3.388 160.201 8793.67 -203.75 73.35 -208.96 9000 3.388 160.201 8993.33 -214.87 77.35 -216.52 9100 3.388 160.201 9192.98 -225.99 81.36 -221.07 9200 3.388 160.201 912.92 -224.97 83.36 -231.17 9400 3.388 160.201 932.63 -237.11 85.36 -236.72 9500 3.388 160.201 951.23 -247.26 87.74 -243.32 9600 2.171 160.201 952.29 -250 90 -249.59 <td>8000</td> <td>3.388</td> <td>160.201</td> <td>7995.07</td> <td>-159.27</td> <td>57.34</td> <td>-159.01</td> <td>0</td>	8000	3.388	160.201	7995.07	-159.27	57.34	-159.01	0
8300 3.388 160.201 8294.55 -175.95 63.34 -175.66 8400 3.388 160.201 8394.37 -181.51 65.34 -181.21 8500 3.388 160.201 8794.02 -197.06 69.35 -197.35 8600 3.388 160.201 8693.85 -198.19 71.35 -197.86 8800 3.388 160.201 893.5 -203.75 73.35 -203.41 8900 3.388 160.201 893.33 -214.87 77.35 -214.52 9100 3.388 160.201 9192.98 -225.92 91.36 -225.62 9300 3.388 160.201 9392.63 -237.11 85.36 -231.17 9400 3.388 160.201 9492.45 -242.67 87.36 -242.27 9518.86 3.388 160.201 9692.29 -249.75 89.91 -249.34 9744.71 0 0 9737 -250 90 -249.59	8100	3.388	160.201	8094.9	-164.83	59.34	-164.56	0
8400 3.388 160.201 8394.37 -181.51 65.34 -181.21 8500 3.388 160.201 8594.02 -192.63 69.35 -192.31 8700 3.388 160.201 8693.85 -198.19 71.35 -197.86 8800 3.388 160.201 8893.35 -203.75 73.35 -203.41 8900 3.388 160.201 8993.33 -214.87 77.35 -214.52 9100 3.388 160.201 919.28 -225.99 81.36 -225.62 9300 3.388 160.201 932.63 -231.15 83.36 -231.17 9400 3.388 160.201 932.63 -231.15 83.36 -242.27 9500 3.388 160.201 952.32 -247.42 89.07 -247.01 9700 0.671 160.201 952.29 -240.75 89.91 -249.59 9800 0 972.29 -250 90 -249.59 9900 <td>8200</td> <td>3.388</td> <td>160.201</td> <td>8194.72</td> <td>-170.39</td> <td>61.34</td> <td>-170.11</td> <td>0</td>	8200	3.388	160.201	8194.72	-170.39	61.34	-170.11	0
8500 3.388 160.201 8494.2 -187.07 67.35 -186.76 8600 3.388 160.201 8594.02 -192.63 69.35 -192.31 8700 3.388 160.201 8693.85 -198.19 71.35 -197.86 8800 3.388 160.201 893.33 -203.75 73.35 -203.41 8900 3.388 160.201 993.33 -214.87 77.35 -214.52 9100 3.388 160.201 912.98 -225.99 81.36 -225.62 9300 3.388 160.201 932.63 -231.15 83.36 -231.71 9400 3.388 160.201 9492.45 -242.72 87.74 -242.32 9500 3.388 160.201 9511.28 -243.72 87.74 -243.32 9600 2.171 160.201 952.32 -247.42 89.07 -249.59 9000 0 972.29 -250 90 -249.59 9000 <td></td> <td>3.388</td> <td>160.201</td> <td>8294.55</td> <td>-175.95</td> <td>63.34</td> <td>-175.66</td> <td>0</td>		3.388	160.201	8294.55	-175.95	63.34	-175.66	0
8600 3.388 160.201 8594.02 -192.63 69.35 -192.31 8700 3.388 160.201 8693.85 -198.19 71.35 -197.86 8800 3.388 160.201 8793.67 -203.75 73.35 -203.41 8900 3.388 160.201 8993.5 -209.31 77.35 -214.52 9100 3.388 160.201 903.33 -214.87 77.35 -226.62 9300 3.388 160.201 992.8 -231.55 83.36 -231.17 9400 3.388 160.201 922.45 -242.67 87.36 -242.27 9500 3.388 160.201 952.29 -247.74 89.07 -249.34 9700 0.671 160.201 952.29 -240.75 89.91 -249.59 9800 0 0 972.29 -250 90 -249.59 9800 0 0 982.29 -250 90 -249.59 10004 </td <td></td> <td></td> <td></td> <td></td> <td>-181.51</td> <td>65.34</td> <td>-181.21</td> <td>0</td>					-181.51	65.34	-181.21	0
8700 3.388 160.201 8693.85 -198.19 71.35 -197.86 8800 3.388 160.201 8793.67 -203.75 73.35 -203.41 8900 3.388 160.201 8993.33 -214.87 77.35 -214.52 9100 3.388 160.201 993.15 -220.43 79.35 -220.07 9200 3.388 160.201 912.98 -225.99 81.36 -225.62 9300 3.388 160.201 922.8 -231.55 83.36 -236.72 9500 3.388 160.201 922.8 -247.42 89.07 -247.01 9500 2.171 160.201 9502.32 -247.42 89.07 -247.01 9700 0.671 160.201 9502.29 -250 90 -249.59 9800 0 0 9737 -250 90 -249.59 9800 0 0 972.29 -250 90 -249.59 9900								0
8800 3.388 160.201 8793.67 -203.75 73.35 -203.41 8900 3.388 160.201 8993.33 -214.87 77.35 -214.52 9100 3.388 160.201 993.33 -214.87 77.35 -220.07 9200 3.388 160.201 9129.98 -225.99 81.36 -225.62 9300 3.388 160.201 932.63 -237.11 85.36 -236.72 9500 3.388 160.201 9492.45 -242.67 87.36 -242.27 9518.86 3.388 160.201 9492.45 -247.42 89.07 -247.01 9700 0.671 160.201 9502.29 -249.75 89.91 -249.34 9744.71 0 0 9737 -250 90 -249.59 9800 0 0 9892.29 -250 90 -249.59 10000 0.525 359.595 10087.04 -250 90 -249.59 1								0
8900 3.388 160.201 8893.5 -209.31 75.35 -208.96 9000 3.388 160.201 8993.33 -214.87 77.35 -214.52 9100 3.388 160.201 903.15 -220.43 79.35 -220.07 9200 3.388 160.201 912.98 -225.99 81.36 -225.62 9300 3.388 160.201 9392.63 -237.11 85.36 -246.72 9500 3.388 160.201 9512.82 -243.72 87.74 -243.32 9600 2.171 160.201 9592.29 -249.75 89.91 -249.34 9744.71 0 0 9737 -250 90 -249.59 9800 0 0 9892.29 -250 90 -249.59 10004.75 0 0 1087.04 -250 90 -249.59 10100 0.525 359.595 10191.7 -240.36 89.93 -239.95 10200								0
90003.388160.2018993.33-214.8777.35-214.5291003.388160.2019093.15-220.4379.35-220.0792003.388160.2019192.98-225.9981.36-225.6293003.388160.2019292.8-231.5583.36-231.1794003.388160.2019492.45-242.6787.36-242.279518.863.388160.2019512.28-247.4287.74-243.3296002.171160.2019592.29-249.7589.91-249.349744.71009737-25090-249.599800009892.29-25090-249.599900009892.29-25090-249.59100040.525359.59510092.29-249.3890-249.59100000.525359.59510092.29-249.3890-249.59100000.525359.5951007.4-25090-249.59100000.525359.5951007.33-113.6389.74-213.221040030.525359.59510191.7-240.3689.93-239.951030020.525359.5951028.73-112.6789.03-112.161060050.525359.5951052.31-41.388.52-40.91070060.525359.59510660328.1985.91323.331080070.52535								0
91003.388160.2019093.15-220.4379.35-220.0792003.388160.2019192.98-225.9981.36-225.6293003.388160.2019392.63-237.1185.36-236.7295003.388160.2019492.45-242.6787.36-242.279518.863.388160.2019511.28-243.7287.74-243.3296002.171160.2019592.32-247.4289.07-249.349744.71009737-25090-249.59980000972.29-25090-249.59990000982.29-25090-249.59990000992.29-25090-249.5910094.750010087.04-25090-249.59101000.525359.59510191.7-240.3689.93-239.951030020.525359.59510287.93-171.689.44-170.191050040.525359.59510583.8441.0387.7441.431060050.525359.59510529.31-41.388.52-40.91070060.525359.59510529.31-41.388.52-40.91070060.525359.59510529.31-41.388.52-23.331100090359.59510660328.1985.91328.581110090359.59510660328.								0
92003.388160.2019192.98-225.9981.36-225.6293003.388160.2019392.63-231.5583.36-231.1794003.388160.2019492.45-242.6787.36-242.2795003.388160.2019511.28-243.7287.74-243.3296002.171160.2019592.32-247.4289.07-247.0197000.671160.2019592.29-249.7589.91-249.349744.71009737-25090-249.599800009792.29-25090-249.599900009892.29-25090-249.5910094.750010087.04-25090-249.5910094.750010087.04-25090-249.59100000.525359.59510191.7-240.3689.93-239.95103002.525359.59510287.93-112.6189.44-170.191050040.525359.59510287.93-112.5789.03-112.161060050.525359.5951052.31-41.388.52-40.91070060.525359.59510660322.9485.95323.331100090359.59510660328.1985.91328.581110090359.59510660328.1883.09728.551120090359.59510660628								0
93003.388160.2019292.8-231.5583.36-231.1794003.388160.2019392.63-237.1185.36-242.2795003.388160.2019492.45-242.6787.36-242.279518.863.388160.2019591.22-247.4289.07-247.0197000.671160.2019692.29-249.7589.91-249.349744.71009737-25090-249.59980000982.29-25090-249.59990000992.29-25090-249.5910094.750010087.04-25090-249.59100000.525359.59510092.29-249.8890-249.59101000.525359.59510287.93-213.6389.74-213.221030020.525359.59510287.93-170.689.44-170.191050040.525359.5951059.31-41.388.52-40.91070060.525359.59510660328.1985.91323.331100090359.59510660328.1985.91328.581110090359.59510660328.1985.21428.571130090359.5951066028.1883.79628.561140090359.59510660628.1883.79628.561140090359.59510660628.18 </td <td></td> <td></td> <td></td> <td></td> <td></td> <td></td> <td></td> <td>0</td>								0
94003.388160.2019392.63-237.1185.36-236.7295003.388160.2019492.45-242.6787.36-242.279518.863.388160.2019511.28-243.7287.74-243.3296002.171160.2019592.32-247.4289.07-247.0197000.671160.2019692.29-249.7589.91-249.349744.71009737-25090-249.59980000982.29-25090-249.599000009892.29-25090-249.5910094.750010087.04-25090-249.59101000.525359.59510092.29-249.8890-249.59101000.525359.59510191.7-240.3689.93-239.951030020.525359.59510287.93-213.6388.74-213.221040030.525359.59510287.93-112.5789.03-112.161060050.525359.5951059.31-41.388.52-40.91070060.525359.59510667.22131.9287.3132.321090080.525359.59510660328.1985.91328.581110090359.59510660328.1985.21428.571130090359.59510660528.1883.79628.561140090359.5951066								0
95003.388160.2019492.45-242.6787.36-242.279518.863.388160.2019511.28-243.7287.74-243.3296002.171160.2019592.32-247.4289.07-247.0197000.671160.2019692.29-249.7589.91-249.349744.71009737-25090-249.599800009792.29-25090-249.599900009992.29-25090-249.5910000009992.29-25090-249.5910094.750010087.04-25090-249.591009010.525359.59510092.29-249.3890-249.59101000.525359.59510092.29-249.9890-249.591030020.525359.59510092.29-249.9890-249.591030020.525359.59510287.93-116.689.93-239.951030020.525359.59510287.93-112.5789.03-112.161060050.525359.59510529.31-41.388.52-40.91070060.525359.59510660328.1985.91328.581090080.525359.59510660328.1985.91328.581100090359.59510660328.1985.91328.581110090359.595106602								0
9518.863.388160.2019511.28-243.7287.74-243.3296002.171160.2019592.32-247.4289.07-247.0197000.671160.2019692.29-249.7589.91-249.349744.71009737-25090-249.599800009792.29-25090-249.599900009892.29-25090-249.5910000009992.29-25090-249.5910094.750010087.04-25090-249.5910094.75001092.29-249.3890-249.59101000.525359.59510191.7-240.3689.93-239.951030020.525359.59510287.93-213.6389.74-213.221040030.525359.59510287.93-112.5789.03-112.161060050.525359.59510529.31-41.388.52-40.91070060.525359.59510627.22131.9287.3132.321090080.525359.59510660328.1985.91328.581100090359.59510660328.1985.91328.581110090359.59510660328.1883.79628.561130090359.59510660528.1883.79628.561140090359.59510660628.1883								0
96002.171160.2019592.32-247.4289.07-247.0197000.671160.2019692.29-249.7589.91-249.349744.71009737-25090-249.599800009792.29-25090-249.599900009892.29-25090-249.5910000009992.29-25090-249.5910094.750010087.04-25090-249.59101000.525359.59510092.29-249.8890-249.561020010.525359.59510191.7-240.3689.93-239.951030020.525359.59510287.93-213.6389.74-213.221040030.525359.5951078.05-170.689.44-170.191050040.525359.59510529.31-41.388.52-40.91070060.525359.59510627.22131.9287.3132.321090080.525359.59510660328.1985.91328.581100090359.59510660328.1985.91328.581110090359.59510660528.1884.5528.571130090359.59510660728.1883.09728.551150090359.59510660728.1883.09728.551150090359.59510660828.1882.38								0
97000.671160.2019692.29-249.7589.91-249.349744.71009737-25090-249.599800009892.29-25090-249.599900009992.29-25090-249.5910000009992.29-25090-249.5910094.750010087.04-25090-249.5910094.750010087.04-25090-249.59101000.525359.59510092.29-249.9890-249.561020010.525359.59510191.7-240.3689.93-239.951030020.525359.59510287.93-213.6389.74-213.221040030.525359.59510378.05-170.689.44-170.191050040.525359.59510529.31-41.388.52-40.91070060.525359.59510527.21131.9287.3132.321090080.525359.59510660322.9485.95323.331100090359.59510660328.1985.21428.571130090359.59510660528.1884.5528.571130090359.59510660728.1883.09728.551150090359.59510660728.1883.09728.551150090359.59510660728.1883.796								0
9744.71009737-25090-249.59980000972.29-25090-249.599900009892.29-25090-249.5910000009992.29-25090-249.5910094.750010087.04-25090-249.59101000.525359.59510092.29-249.9890-249.561020010.525359.59510287.93-213.6389.93-239.951030020.525359.59510287.93-213.6389.74-213.221040030.525359.59510378.05-170.689.44-170.191050040.525359.59510529.31-41.388.52-40.91070060.525359.59510627.22131.9287.3132.321090080.525359.59510660322.9485.95323.331100090359.59510660328.1985.91328.581110090359.59510660528.1883.79628.561130090359.59510660628.1883.79628.561140090359.59510660728.1883.09728.551150090359.59510660928.1781.67928.541160090359.59510660128.1780.971028.531160090359.59510660128.1780.66								1.5
9800009792.29-25090-249.599900009892.29-25090-249.591000409992.29-25090-249.5910094.75010087.04-25090-249.59101000.525359.59510092.29-249.9890-249.561020010.525359.59510191.7-240.3689.93-239.951030020.525359.59510287.93-213.6389.74-213.221040030.525359.59510378.05-170.689.44-170.191050040.525359.59510529.31-41.388.52-40.91060050.525359.59510627.22131.9287.3132.321090080.525359.59510660322.9485.95323.331090080.525359.59510660328.1985.91328.581110090359.59510660328.1985.21428.571130090359.59510660728.1883.09728.551150090359.59510660728.1883.09728.551150090359.59510660928.1781.67928.541160090359.59510660128.1780.971028.531160090359.59510660128.1780.971028.531160090359.59510660128.1780.971028.								1.5 1.5
9900009892.29-25090-249.5910000009992.29-25090-249.5910094.750010087.04-25090-249.59101000.525359.59510092.29-249.9890-249.561020010.525359.59510191.7-240.3689.93-239.951030020.525359.59510287.93-213.6389.74-213.221040030.525359.59510378.05-170.689.44-170.191050040.525359.59510529.31-41.388.52-40.91060050.525359.59510529.31-41.388.52-40.91070060.525359.59510627.22131.9287.3132.321090080.525359.59510660328.1985.91328.581100090359.59510660328.1985.91328.581110090359.59510660528.1884.5528.571130090359.59510660728.1883.09728.551150090359.59510660828.1882.38828.541160090359.59510660928.1781.67928.541160090359.595106601228.1780.971028.531160090359.595106601228.1780.971028.531160090359.5951066012								1.5
10000009992.29-25090-249.5910094.750010087.04-25090-249.59101000.525359.59510092.29-249.9890-249.561020010.525359.59510191.7-240.3689.93-239.951030020.525359.59510287.93-213.6389.74-213.221040030.525359.59510378.05-170.689.44-170.191050040.525359.59510529.31-41.388.52-40.91060050.525359.59510529.31-41.388.52-40.91070060.525359.59510627.22131.9287.3132.321080070.525359.59510660328.1985.91328.581100090359.59510660328.1985.91328.581110090359.59510660528.1884.5528.571130090359.59510660528.1883.09728.551150090359.59510660828.1882.38828.541160090359.59510660928.1781.67928.541170090359.595106601228.1780.971028.531180090359.595106601228.1780.971028.531180090359.595106601228.1780.971028.531180090359.5951066								0
10094.750010087.04-25090-249.59101000.525359.59510092.29-249.9890-249.561020010.525359.59510191.7-240.3689.93-239.951030020.525359.59510287.93-213.6389.74-213.221040030.525359.59510378.05-170.689.44-170.191050040.525359.59510459.33-112.5789.03-112.161060050.525359.59510529.31-41.388.52-40.91070060.525359.59510627.22131.9287.3132.321090080.525359.59510660322.9485.95323.331100090359.59510660328.1985.21428.571120090359.59510660528.1884.5528.571130090359.59510660628.1883.79628.561140090359.59510660728.1883.09728.551150090359.59510660828.1882.38828.541160090359.59510660928.1781.67928.541170090359.595106601028.1780.971028.531180090359.595106601128.1780.261128.521190090359.595106601228.1779.551228.52								0
101000.525359.59510092.29-249.9890-249.561020010.525359.59510191.7-240.3689.93-239.951030020.525359.59510287.93-213.6389.74-213.221040030.525359.59510378.05-170.689.44-170.191050040.525359.59510459.33-112.5789.03-112.161060050.525359.59510529.31-41.388.52-40.91070060.525359.59510627.22131.9287.3132.321090080.525359.59510660322.9485.95323.331100090359.59510660328.1985.21428.571120090359.59510660528.1884.5528.571130090359.59510660728.1883.09728.551150090359.59510660828.1882.38828.541160090359.59510660928.1781.67928.541170090359.595106601028.1780.971028.531180090359.59510660128.1780.971028.531180090359.59510660128.1780.971028.531180090359.59510660128.1780.971028.531180090359.59510660128.1780.971028.53118009035								0
1020010.525359.59510191.7-240.3689.93-239.951030020.525359.59510287.93-213.6389.74-213.221040030.525359.59510378.05-170.689.44-170.191050040.525359.59510459.33-112.5789.03-112.161060050.525359.59510529.31-41.388.52-40.91070060.525359.59510627.22131.9287.3132.321090080.525359.59510652.18228.6286.62229.0210994.7590359.59510660328.1985.91328.581110090359.59510660428.1985.21428.571120090359.59510660528.1884.5528.571130090359.59510660628.1883.79628.561140090359.59510660828.1882.38828.541150090359.59510660928.1781.67928.541160090359.595106601028.1780.971028.531180090359.595106601128.1780.261128.521190090359.595106601228.1779.551228.52								10
1030020.525359.59510287.93-213.6389.74-213.221040030.525359.59510378.05-170.689.44-170.191050040.525359.59510459.33-112.5789.03-112.161060050.525359.59510529.31-41.388.52-40.91070060.525359.59510529.31-41.388.52-40.91070060.525359.59510627.22131.9287.3132.321090080.525359.59510660322.9485.95323.331100090359.59510660328.1985.21428.571120090359.59510660528.1884.5528.571130090359.59510660628.1883.79628.561140090359.59510660728.1883.09728.551150090359.59510660828.1882.38828.541160090359.59510660928.1781.67928.541170090359.595106601028.1780.971028.531180090359.595106601128.1780.261128.521190090359.595106601228.1779.551228.52								10
1040030.525359.59510378.05-170.689.44-170.191050040.525359.59510459.33-112.5789.03-112.161060050.525359.59510529.31-41.388.52-40.91070060.525359.59510585.8441.0387.9441.431080070.525359.59510627.22131.9287.3132.321090080.525359.59510652.18228.6286.62229.0210994.7590359.59510660322.9485.95323.331100090359.59510660328.1985.21428.571120090359.59510660528.1884.5528.571130090359.59510660628.1883.79628.561140090359.59510660728.1883.09728.551150090359.59510660828.1882.38828.541160090359.59510660928.1781.67928.541170090359.595106601028.1780.971028.531180090359.595106601128.1780.261128.521190090359.595106601228.1779.551228.52								10
1050040.525359.59510459.33-112.5789.03-112.161060050.525359.59510529.31-41.388.52-40.91070060.525359.59510585.8441.0387.9441.431080070.525359.59510627.22131.9287.3132.321090080.525359.59510652.18228.6286.62229.0210994.7590359.59510660322.9485.95323.331100090359.59510660428.1985.21428.571120090359.59510660528.1884.5528.571130090359.59510660628.1883.79628.561140090359.59510660828.1883.09728.551150090359.59510660828.1882.38828.541160090359.59510660928.1781.67928.541170090359.595106601028.1780.971028.531180090359.595106601128.1780.261128.521190090359.595106601228.1779.551228.52			359.595					10
1060050.525359.59510529.31-41.388.52-40.91070060.525359.59510585.8441.0387.9441.431080070.525359.59510627.22131.9287.3132.321090080.525359.59510652.18228.6286.62229.0210994.7590359.59510660322.9485.95323.331100090359.59510660328.1985.91328.581110090359.59510660428.1985.21428.571120090359.59510660528.1884.5528.571130090359.59510660628.1883.09728.551150090359.59510660728.1883.09728.551150090359.59510660928.1781.67928.541160090359.595106601028.1780.971028.531180090359.595106601128.1780.261128.521190090359.595106601228.1779.551228.52	10500							10
1080070.525359.59510627.22131.9287.3132.321090080.525359.59510652.18228.6286.62229.0210994.7590359.59510660322.9485.95323.331100090359.59510660328.1985.91328.581110090359.59510660428.1985.21428.571120090359.59510660528.1884.5528.571130090359.59510660628.1883.79628.561140090359.59510660728.1883.09728.551150090359.59510660828.1882.38828.541160090359.59510660928.1781.67928.541170090359.595106601028.1780.971028.531180090359.595106601128.1780.261128.521190090359.595106601228.1779.551228.52	10600	50.525	359.595	10529.31	-41.3	88.52	-40.9	10
1090080.525359.59510652.18228.6286.62229.0210994.7590359.59510660322.9485.95323.331100090359.59510660328.1985.91328.581110090359.59510660428.1985.21428.571120090359.59510660528.1884.5528.571130090359.59510660628.1883.79628.561140090359.59510660728.1883.09728.551150090359.59510660828.1882.38828.541160090359.59510660928.1781.67928.541170090359.595106601028.1780.971028.531180090359.595106601128.1780.261128.521190090359.595106601228.1779.551228.52	10700	60.525	359.595	10585.84	41.03	87.94	41.43	10
10994.7590359.59510660322.9485.95323.331100090359.59510660328.1985.91328.581110090359.59510660428.1985.21428.571120090359.59510660528.1884.5528.571130090359.59510660628.1883.79628.561140090359.59510660728.1883.09728.551150090359.59510660828.1882.38828.541160090359.59510660928.1781.67928.541170090359.595106601028.1780.971028.531180090359.595106601128.1780.261128.521190090359.595106601228.1779.551228.52	10800	70.525	359.595	10627.22	131.92	87.3	132.32	10
1100090359.59510660328.1985.91328.581110090359.59510660428.1985.21428.571120090359.59510660528.1884.5528.571130090359.59510660628.1883.79628.561140090359.59510660728.1883.09728.551150090359.59510660828.1882.38828.541160090359.59510660928.1781.67928.541170090359.595106601028.1780.971028.531180090359.595106601128.1780.261128.521190090359.595106601228.1779.551228.52	10900	80.525	359.595	10652.18	228.62	86.62	229.02	10
1110090359.59510660428.1985.21428.571120090359.59510660528.1884.5528.571130090359.59510660628.1883.79628.561140090359.59510660728.1883.09728.551150090359.59510660828.1882.38828.541160090359.59510660928.1781.67928.541170090359.595106601028.1780.971028.531180090359.595106601128.1780.261128.521190090359.595106601228.1779.551228.52	10994.75	90	359.595	10660	322.94	85.95	323.33	10
1120090359.59510660528.1884.5528.571130090359.59510660628.1883.79628.561140090359.59510660728.1883.09728.551150090359.59510660828.1882.38828.541160090359.59510660928.1781.67928.541170090359.595106601028.1780.971028.531180090359.595106601128.1780.261128.521190090359.595106601228.1779.551228.52		90	359.595	10660	328.19	85.91	328.58	0
1130090359.59510660628.1883.79628.561140090359.59510660728.1883.09728.551150090359.59510660828.1882.38828.541160090359.59510660928.1781.67928.541170090359.595106601028.1780.971028.531180090359.595106601128.1780.261128.521190090359.595106601228.1779.551228.52			359.595	10660			428.57	0
1140090359.59510660728.1883.09728.551150090359.59510660828.1882.38828.541160090359.59510660928.1781.67928.541170090359.595106601028.1780.971028.531180090359.595106601128.1780.261128.521190090359.595106601228.1779.551228.52			359.595	10660		84.5	528.57	0
1150090359.59510660828.1882.38828.541160090359.59510660928.1781.67928.541170090359.595106601028.1780.971028.531180090359.595106601128.1780.261128.521190090359.595106601228.1779.551228.52								0
1160090359.59510660928.1781.67928.541170090359.595106601028.1780.971028.531180090359.595106601128.1780.261128.521190090359.595106601228.1779.551228.52								0
1170090359.595106601028.1780.971028.531180090359.595106601128.1780.261128.521190090359.595106601228.1779.551228.52								0
1180090359.595106601128.1780.261128.521190090359.595106601228.1779.551228.52								0
11900 90 359.595 10660 1228.17 79.55 1228.52								0
								0
12000 90 359 595 10660 1328 16 78 84 1328 51								0
	12000	90	359.595	10660	1328.16	78.84	1328.51	0

12100	90	359.595	10660	1428.16	78.14	1428.5	0
12200	90	359.595	10660	1528.16	77.43	1528.5	0
12300	90	359.595	10660	1628.16	76.72	1628.49	0
12400	90	359.595	10660	1728.15	76.02	1728.48	0
12500	90	359.595	10660	1828.15	75.31	1828.48	0
12600	90	359.595	10660	1928.15	74.6	1928.47	0
12700	90	359.595	10660	2028.15	73.9	2028.46	0
12800	90	359.595	10660	2128.14	73.19	2128.46	0
12900	90	359.595	10660	2228.14	72.48	2228.45	0
13000	90	359.595	10660	2328.14	71.78	2328.44	0
13100	90	359.595	10660	2428.14	71.07	2428.44	0
13200	90	359.595	10660	2528.13	70.36	2528.43	0
13300	90	359.595	10660	2628.13	69.66	2628.42	0
13400	90	359.595	10660	2728.13	68.95	2728.42	0
13500	90	359.595	10660	2828.13	68.24	2828.41	0
13600	90	359.595	10660	2928.12	67.54	2928.4	0
13700	90	359.595	10660	3028.12	66.83	3028.4	0
13800	90	359.595	10660	3128.12	66.12	3128.39	0
13900	90	359.595	10660	3228.12	65.42	3228.38	0
14000	90	359.595	10660	3328.11	64.71	3328.38	0
14100	90	359.595	10660	3428.11	64	3428.37	0
14200	90	359.595	10660	3528.11	63.3	3528.36	0
14300	90	359.595	10660	3628.11	62.59	3628.36	0
14400	90	359.595	10660	3728.1	61.88	3728.35	0
14500	90	359.595	10660	3828.1	61.17	3828.34	0
14600	90	359.595	10660	3928.1	60.47	3928.33	0
14700	90	359.595	10660	4028.1	59.76	4028.33	0
14800	90	359.595	10660	4128.09	59.05	4128.32	0
14900	90	359.595	10660	4228.09	58.35	4228.31	0
15000	90	359.595	10660	4328.09	57.64	4328.31	0
15100	90	359.595	10660	4428.09	56.93	4428.3	0
15200	90	359.595	10660	4528.08	56.23	4528.29	0
15300	90	359.595	10660	4628.08	55.52	4628.29	0
15400	90	359.595	10660	4728.08	54.81	4728.28	0
15500	90	359.595	10660	4828.08	54.11	4828.27	0
15600	90	359.595	10660	4928.07	53.4	4928.27	0
15700	90	359.595	10660	5028.07	52.6 9	5028.26	0
15800	90	359.595	10660	5128.07	51.99	5128.25	0
15900	90	359.595	10660	5228.07	51.28	5228.25	0
16000	90	359.595	10660	5328.06	50.57	5328.24	0
16100	90	359.595	10660	5428.06	49.87	5428.23	0
16200	90	359.595	10660	5528.06	49.16	5528.23	0
16300	90	359.595	10660	5628.06	48.45	5628.22	0
16400	90	359.595	10660	5728.05	47.75	5728.21	0
16500	90	359.595	10660	5828.05	47.04	5828.21	0
16600	90	359.595	10660	5928.05	46.33	5928.2	0
16700	90	359.595	10660	6028.05	45.62	6028.19	0

.

16800	90	359.595	10660	6128.04	44.92	6128.19	0
16900	90	359.595	10660	6228.04	44.21	6228.18	0
17000	90	359.595	10660	6328.04	43.5	6328.17	0
17100	90	359.595	10660	6428.04	42.8	6428.17	0
17200	90	359.595	10660	6528.03	42.09	6528.16	0
17300	90	359.595	10660	6628.03	41.38	6628.15	0
17400	90	359.595	10660	6728.03	40.68	6728.15	0
17500	90	359.595	10660	6828.03	39.97	6828.14	0
17600	90	359.595	10660	6928.02	39.26	6928.13	0
17700	90	359.595	10660	7028.02	38.56	7028.13	0
17800	90	359.595	10660	7128.02	37.85	7128.12	0
17900	90	359.595	10660	7228.02	37.14	7228.11	0
18000	90	359.595	10660	7328.01	36.44	7328.1	0
18100	90	359.595	10660	7428.01	35.73	7428.1	0
18200	90	359.595	10660	7528.01	35.02	7528.09	0
18256.92	90	359.595	10660	7584.93	34.62	7585	0

All data are in feet unless otherwise stated. Directions and coordinates are relative to Grid North. Vertical depths are relative to RKB. Northings and Eastings are relative to Well.

The Dogleg Severity is in Degrees per 100 feet.

Vertical Section is from Slot and calculated along an Azimuth of 0.262° (Grid).

Coordinate System is North American Datum 1983 US State Plane 1983, New Mexico Eastern Zone. Central meridian is -104.333°.

Grid Convergence at Surface is 0.339°.

Based upon Minimum Curvature type calculations, at a Measured Depth of 18256.92ft., the Bottom Hole Displacement is 7585.00ft., in the Direction of 0.262° (Grid).

Hydrogen Sulfide Drilling Operation Plan

I. HYDROGEN SULFIDE (H₂S) TRAINING

All personnel, whether regularly assigned, contracted, or employed on an unscheduled basis, will receive training from a qualified instructor in the following areas prior to commencing drilling operations on this well:

- 1. The hazards and characteristics of hydrogen sulfide (H₂S)
- 2. The proper use and maintenance of personal protective equipment and life support systems.
- 3. The proper use of H₂S detectors, alarms, warning systems, briefing areas, evacuation procedures, and prevailing winds.
- 4. The proper techniques for first aid and rescue procedures.

In addition, supervisory personnel will be trained in the following areas:

- 1. The effects of H₂S metal components. If high tensile tubulars are to be used, personnel will be trained in their special maintenance requirements.
- 2. Corrective action and shut-in procedures when drilling or reworking a well and blowout prevention and well control procedures.
- 3. The contents and requirements of the H₂S Drilling Operations Plan and Public Protection Plan.

There will be an initial training session just prior to encountering a known or probable H_2S zone (within 3 days or 500 feet) and weekly H_2S and well control drills for all personnel in each crew. The initial training session shall include a review of the site specific H_2S Drilling Operations Plan and the Public Protection Plan.

II. HYDROGEN SULFIDE TRAINING

Note: All H₂S safety equipment and systems will be installed, tested, and operational when drilling reaches a depth of 500 feet above, or three days prior to penetrating the first zone containing or reasonably expected to contain H_2S .

1. Well Control Equipment

- A. Flare line
- B. Choke manifold Remotely Operated
- C. Blind rams and pipe rams to accommodate all pipe sizes with properly sized closing unit
- D. Auxiliary equipment may include if applicable: annular preventer and rotating head.
- E. Mud/Gas Separator

2. Protective equipment for essential personnel:

30-minute SCBA units located at briefing areas, as indicated on well site diagram, with escape units available in the top doghouse. As it may be difficult to communicate audibly while wearing these units, hand signals shall be utilized.

3. H₂S detection and monitoring equipment:

Portable H_2S monitors positioned on location for best coverage and response. These units have warning lights which activate when H_2S levels reach 10 ppm and audible sirens which activate at 15 ppm. Sensor locations:

- Bell nipple
 Possum Belly/Shale shaker
- Rig floor
 - Choke manifold
- Cellar

Visual warning systems:

- A. Wind direction indicators as shown on well site diagram
- B. Caution/ Danger signs shall be posted on roads providing direct access to locations. Signs will be painted a high visibility yellow with black lettering of sufficient size to be reasonable distance from the immediate location. Bilingual signs will be used when appropriate.

4. Mud program:

The mud program has been designed to minimize the volume of H₂S circulated to surface. Proper mud weight, safe drilling practices and the use of H₂S scavengers will minimize hazards when penetrating H₂S bearing zones.

5. Metallurgy:

- A. All drill strings, casings, tubing, wellhead, blowout preventer, drilling spool, kill lines, choke manifold lines, and valves shall be H₂S trim.
- B. All elastomers used for packing and seals shall be H₂S trim.

6. Communication:

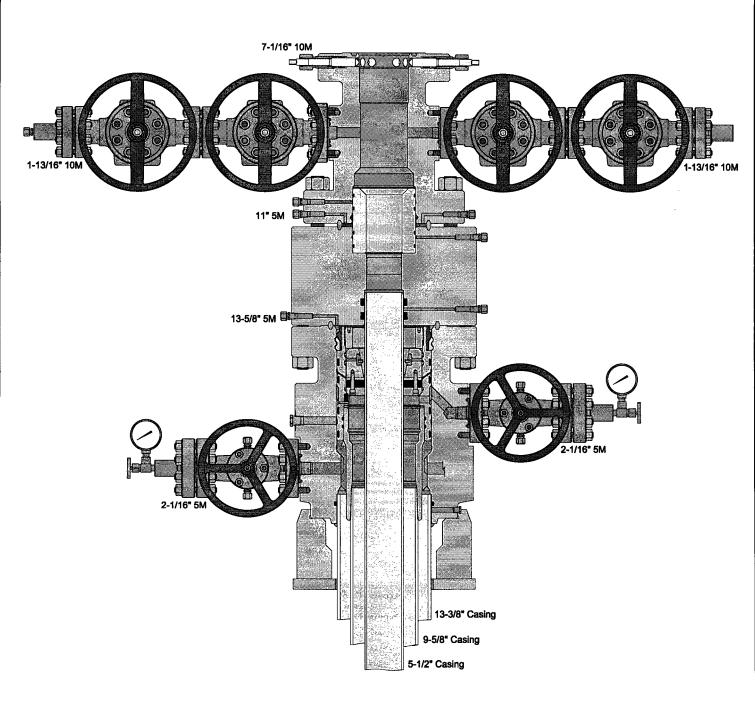
- A. Company personnel have/use cellular telephones in the field.
- B. Land line (telephone) communications at Office

7. Well testing:

- A. Drill stem testing will be performed with a minimum number of personnel in the immediate vicinity, which are necessary to safety and adequately conduct the test. The drill stem testing will be conducted during daylight hours and formation fluids will not be flowed to the surface. All drill-stem-testing operations conducted in an H₂S environment will use the closed chamber method of testing.
- B. There will be no drill stem testing.

EHS Professional – Laura Wright 405-439-812 Agency Call List	Drillina Su	ipervisor – Basin – Mark Kramer	405-823-4796
Agency Call List Lea Hobbs County Lea County Communication Authority 393-398 (575) State Police 392-558 City Police 397-920 Sheriff's Office 393-251 Ambulance 91 Fire Department 397-930 LEPC (Local Emergency Planning Committee) 393-816 US Bureau of Land Management 393-381 Country State Police 885-313 City Police 885-211 Sheriff's Office 885-313 City Police 885-313 City Police 885-312 LEPC (Local Emergency Planning Committee) 887-375 Ambulance 91 Fire Department 885-312 LEPC (Local Emergency Planning Committee) 887-379 US Bureau of Land Management 887-379 US Bureau of Land Management 887-654 NM Emergency Response Conter (605) 476-960 24 HR (505) 827-912 National Pollution Control Center: Direct (703) 872-600 For Oil Spills (800) 280-711 Em	3.00		400-020-4700
Lea Hobbs County Lea County Communication Authority 393-398 (575) State Police 392-558 City Police 397-926 Sheriff's Office 393-287 Ambulance 91 Fire Department 393-287 NMOCD 393-616 US Bureau of Land Management 393-381 Eddy Carlsbad County State Police 885-313 (ET5) State Police 885-313 City Police 885-312 LEPC (Local Emergency Planning Committee) 887-375 Ambulance 91 Fire Department 885-312 LEPC (Local Emergency Planning Committee) 887-379 US Bureau of Land Management 887-319 Vis Bureau of Land Management 887-319 US Direency Response Center (800) 424-880	EHS Profe	essional – Laura Wright	405-439-8129
County Lea County Communication Authority 393-398 (575) State Police 392-558 City Police 397-926 Sheriff's Office 393-257 Ambulance 91 Fire Department 397-930 LEPC (Local Emergency Planning Committee) 393-267 NMOCD 393-616 US Bureau of Land Management 393-361 State Police 885-313 City Police 885-313 City Police 885-313 City Police 885-312 LEPC (Local Emergency Planning Committee) 885-312 LEPC (Local Emergency Planning Committee) 885-312 LEPC (Local Emergency Planning Committee) 887-379 US Bureau of Land Management 887-379 US Bureau of Land Management 887-357 NM Emergency Response Context (505) 827-912 National Pollution Control Center: Direct (703) 872-600 Vational Pollution Control Center: Direct (703) 872-600 Vild Well Control (281) 784-470 Cudd Pressure Control (915) 699- <	Agency	<u>v Call List</u>	
(575) State Police 392-558 City Police 397-926 Sheriff's Office 397-926 Sheriff's Office 397-926 Sheriff's Office 397-926 Ambulance 91 Fire Department 397-930 LEPC (Local Emergency Planning Committee) 393-861 US Bureau of Land Management 393-361 Eddy Carlsbad 393-361 County State Police 885-313 (575) City Police 885-313 City Police 885-313 City Police 885-312 LEPC (Local Emergency Planning Committee) 887-379 US Bureau of Land Management 885-312 LEPC (Local Emergency Planning Committee) 887-379 US Bureau of Land Management 887-554 NM Emergency Response Center (800) 424-480 National Emergency Response Center (800) 424-480 National Pollution Control Center: Direct (703) 872-600 For Oil Spills (800) 243-480 Cudd Pressure Control (915) 699-			
City Police 397-926 Sheriff's Office 393-251 Ambulance 91 Fire Department 397-930 LEPC (Local Emergency Planning Committee) 393-287 NMOCD 393-61 US Bureau of Land Management 393-361 Eddy Carlsbad County State Police State Police 885-313 City Police 885-211 Sheriff's Office 887-755 Ambulance 91 Fire Department 885-312 LEPC (Local Emergency Planning Committee) 887-379 US Bureau of Land Management 887-654 NM Emergency Response Commission (Santa Fe) (505) 476-960 24 HR (506) 827-912 National Emergency Response Center (800) 424-880 National Pollution Control Center: Direct (703) 872-600 For Oil Spills (800) 280-711 Emergency Services 91 Wild Well Control (281) 784-470 Cudd Pressure Control (915) 699- 0139 1139			393-3981
Sheriff's Office 393-251 Ambulance 91 Fire Department 397-930 LEPC (Local Emergency Planning Committee) 393-287 NMOCD 393-616 US Bureau of Land Management 393-361 Eddy Carlsbad Carlsbad 2000 State Police 885-313 City Police 885-312 Sheriff's Office 887-375 Ambulance 91 Fire Department 885-312 LEPC (Local Emergency Planning Committee) 887-379 US Bureau of Land Management 887-354 NM Emergency Response Commission (Santa Fe) (505) 476-980 24 HR (505) 827-912 National Emergency Response Center (800) 424-880 National Pollution Control Center: Direct (703) 872-600 For Oil Spills (800) 280-711 Emergency Services (575) 746-275 B. J. Services (575) 746-363 Give Native Air – Emergency Helicopter – Hobbs (575) 392-642 GPS Flight For Life - Lubbock, TX (80	(575)		392-5588
Ambulance 91 Fire Department 397-930 LEPC (Local Emergency Planning Committee) 393-287 NMOCD 393-616 US Bureau of Land Management 393-361 Eddy Carlsbad 393-361 Eddy Carlsbad 393-361 Gounty State Police 885-313 City Police 885-312 City Police 885-312 Sheriff's Office 887-375 Ambulance 91 Fire Department 885-312 LEPC (Local Emergency Planning Committee) 887-379 US Bureau of Land Management 887-379 US Bureau of Land Management 887-379 US Bureau of Land Management 887-654 NM Emergency Response Commission (Santa Fe) (505) 827-912 National Emergency Response Conter: Direct (703) 872-600 For Oil Spills (800) 240-711 Emergency Services (915) 699- Wild Well Control (281) 784-470 Cudd Pressure Control (915) 699- 0139 (575) 746-275			
Fire Department 397-930 LEPC (Local Emergency Planning Committee) 393-287 NMOCD 393-616 US Bureau of Land Management 393-361 US Bureau of Land Management 393-361 Eddy County State Police 885-313 (575) Carlsbad 885-313 City Police 885-312 Sheriff's Office 885-312 LEPC (Local Emergency Planning Committee) 887-755 Ambulance 91 Fire Department 885-312 LEPC (Local Emergency Planning Committee) 887-379 US Bureau of Land Management 887-654 NM Emergency Response Commission (Santa Fe) (505) 476-960 24 HR (505) 827-912 National Emergency Response Center (800) 424-880 National Pollution Control Center: Direct (703) 872-600 For Oil Spills (800) 280-711 Emergency Services (915) 699- Wild Well Control (915) 699- O139 (139) Halliburton (575) 746-275 B. J. Services			the second s
LEPC (Local Emergency Planning Committee) 393-287 NMOCD 393-616 US Bureau of Land Management 393-361 State Police 885-313 (575) Carlsbad State Police 885-211 Sheriff's Office 887-755 Ambulance 91 Fire Department 885-312 LEPC (Local Emergency Planning Committee) 887-679 US Bureau of Land Management 887-679 National Emergency Response Center (800) 424-880 National Emergency Response Center (800) 424-880 National Pollution Control Center: Direct (703) 872-600 For Oil Spills (800) 280-711 Emergency Services 10139 Wild Well Control (281) 784-470 Old Pressure Control (915) 699- 0139 1411burton (575) 746-275 B. J. Services (575) 392-642 GPS Flight For Life -			911
NMOCD 393-616 US Bureau of Land Management 393-361 State Police 885-313 (575) Carlsbad State Police 885-211 Sheriff's Office 887-755 Ambulance 91 Fire Department 885-312 LEPC (Local Emergency Planning Committee) 887-654 NM Emergency Response Commission (Santa Fe) (505) 476-960 24 HR (505) 827-912 National Emergency Response Center (800) 424-880 National Emergency Response Center (800) 424-880 National Pollution Control Center: Direct (703) 872-600 For Oil Spills (800) 280-711 Emergency Services Wild Well Control Vild Well Control (281) 784-470 Cudd Pressure Control (915) 699- 0139 Halliburton Halliburton (575) 746-275 B. J. Services (575) 392-642 GPS Flight For Life - Lubbock, TX Med Flight Air Amb - Albuquerque, NM (575) 842-443 Lifeguard Air Med Svc. Albuquerque, NM (575) 27			
Eddy County Carlsbad 393-361 Eddy County State Police 885-313 (575) City Police 885-211 Sheriff's Office 887-755 Ambulance 91 Fire Department 885-312 LEPC (Local Emergency Planning Committee) 887-379 US Bureau of Land Management 887-379 US Bureau of Land Management 887-654 NM Emergency Response Commission (Santa Fe) (505) 476-960 24 HR (505) 827-912 National Emergency Response Center (800) 424-880 National Pollution Control Center: Direct (703) 872-600 For Oil Spills (800) 280-711 Emergency Services 10139 Wild Well Control (281) 784-470 Cudd Pressure Control (915) 669- 0139 0139 Halliburton (575) 746-275 B. J. Services (575) 746-356 GPS Flight For Life - Lubbock, TX Aerocare - Lubbock, TX (806) 747-892 Flight For Life - Lubbock, TX (806) 747-892 <			
Eddy County Carlsbad State Police 885-313 (575) City Police 885-211 Sheriff's Office 887-755 Ambulance 91 Fire Department 885-312 LEPC (Local Emergency Planning Committee) 887-379 US Bureau of Land Management 887-654 NM Emergency Response Commission (Santa Fe) (505) 476-960 24 HR (505) 827-912 National Emergency Response Center (800) 424-880 National Pollution Control Center: Direct (703) 872-600 For Oil Spills (800) 280-711 Emergency Services (800) 280-711 Wild Well Control (281) 784-470 Cudd Pressure Control (915) 699- 0139 (915) 563-335 0139 Halliburton Halliburton (575) 746-275 B. J. Services (575) 746-326 GPS Flight For Life - Lubbock, TX Position: Aerocare - Lubbock, TX Aerocare - Lubbock, TX (806) 743-991 Poison Control (24/7) (575) 272-311 <td></td> <td></td> <td>393-6161</td>			393-6161
County State Police 885-313 (575) City Police 885-211 Sheriff's Office 887-755 Ambulance 91 Fire Department 885-312 LEPC (Local Emergency Planning Committee) 887-379 US Bureau of Land Management 887-654 NM Emergency Response Commission (Santa Fe) (505) 476-960 24 HR (505) 827-912 National Emergency Response Center (800) 424-880 National Pollution Control Center: Direct (703) 872-600 For Oil Spills (800) 280-711 Emergency Services (800) 280-711 Wild Well Control (281) 784-470 Cudd Pressure Control (915) 699- 0139 (575) 746-275 B. J. Services (575) 392-642 GPS Flight For Life - Lubbock, TX (806) 743-991 position: Aerocare - Lubbock, TX (806) 743-991 Aerocare - Lubbock, TX (806) 747-892 Med Flight Air Amb - Albuquerque, NM (575) 842-443 Lifeguard Air Med Svc. Albuquerque, NM (800) 222-122		US Bureau of Land Management	393-3612
(575) City Police 885-211 Sheriff's Office 887-755 Ambulance 91 Fire Department 885-312 LEPC (Local Emergency Planning Committee) 887-379 US Bureau of Land Management 887-654 NM Emergency Response Commission (Santa Fe) (505) 476-960 24 HR (505) 827-912 National Emergency Response Center (800) 424-880 National Pollution Control Center: Direct (703) 872-600 For Oil Spills (800) 280-711 Emergency Services Wild Well Control Wild Well Control (281) 784-470 Cudd Pressure Control (915) 699- 0139 0139 Halliburton (575) 746-356 Give Native Air – Emergency Helicopter – Hobbs (575) 392-642 GPS Flight For Life - Lubbock, TX (806) 743-991 position: Aerocare - Lubbock, TX (806) 743-991 Aerocare - Lubbock, TX (806) 743-991 Med Flight Air Amb - Albuquerque, NM (575) 842-443 Lifeguard Air Med Svc. Albuquerque, NM (575) 842-443 <td>Eddy</td> <td>Carlsbad</td> <td>· · · · · · · · · · · · · · · · · · ·</td>	Eddy	Carlsbad	· · · · · · · · · · · · · · · · · · ·
Sheriff's Office 887-755 Ambulance 91 Fire Department 885-312 LEPC (Local Emergency Planning Committee) 887-379 US Bureau of Land Management 887-654 NM Emergency Response Commission (Santa Fe) (505) 476-960 24 HR (505) 827-912 National Emergency Response Center (800) 424-880 National Pollution Control Center: Direct (703) 872-600 For Oil Spills (800) 280-711 Emergency Services (800) 280-711 Wild Well Control (281) 784-470 Cudd Pressure Control (915) 699- 0139 (915) 563-335 O139 (575) 746-275 B. J. Services (575) 746-366 Give Native Air – Emergency Helicopter – Hobbs (575) 392-642 GPS Flight For Life - Lubbock, TX (806) 743-991 position: Aerocare - Lubbock, TX (806) 747-892 Med Flight Air Amb - Albuquerque, NM (575) 842-443 Lifeguard Air Med Svc. Albuquerque, NM (800) 222-122 Poison Control (24/7) (575) 272-311 <		State Police	885-3137
Ambulance 91 Fire Department 885-312 LEPC (Local Emergency Planning Committee) 887-379 US Bureau of Land Management 887-654 NM Emergency Response Commission (Santa Fe) (505) 476-960 24 HR (505) 827-912 National Emergency Response Center (800) 424-880 National Pollution Control Center: Direct (703) 872-600 For Oil Spills (800) 280-711 Emergency Services (800) 280-711 Wild Well Control (281) 784-470 Cudd Pressure Control (915) 699- 0139 (915) 563-335 Halliburton (575) 746-275 B. J. Services (575) 746-356 Give Native Air – Emergency Helicopter – Hobbs (575) 392-642 GPS Flight For Life - Lubbock, TX (806) 743-991 position: Aerocare - Lubbock, TX (806) 747-892 Med Flight Air Amb - Albuquerque, NM (575) 842-443 Lifeguard Air Med Svc. Albuquerque, NM (800) 222-122 Poison Control (24/7) (575) 272-311 Oil & Gas Pipeline 24 Hour Service (80	<u>(575)</u>	City Police	885-211
Fire Department 885-312 LEPC (Local Emergency Planning Committee) 887-379 US Bureau of Land Management 887-654 NM Emergency Response Commission (Santa Fe) (505) 476-960 24 HR (505) 827-912 National Emergency Response Center (800) 424-880 National Pollution Control Center: Direct (703) 872-600 For Oil Spills (800) 280-711 Emergency Services (281) 784-470 Viid Well Control (281) 784-470 Cudd Pressure Control (915) 699- 0139 (575) 746-275 B. J. Services (575) 392-642 GPS Flight For Life - Lubbock, TX (806) 743-991 position: Aerocare - Lubbock, TX (806) 747-892 Med Flight Air Amb - Albuquerque, NM (575) 842-443 Lifeguard Air Med Svc. Albuquerque, NM (575) 272-311 Oil & Gas		Sheriff's Office	887-755 ⁻
LEPC (Local Emergency Planning Committee) 887-379 US Bureau of Land Management 887-654 NM Emergency Response Commission (Santa Fe) (505) 476-960 24 HR (505) 827-912 National Emergency Response Center (800) 424-880 National Pollution Control Center: Direct (703) 872-600 For Oil Spills (800) 280-711 Emergency Services (800) 280-711 Wild Well Control (281) 784-470 Cudd Pressure Control (915) 699- 0139 (575) 746-275 B. J. Services (575) 746-275 B. J. Services (575) 746-356 GPS Flight For Life - Lubbock, TX (806) 743-991 position: Aerocare - Lubbock, TX (806) 747-892 Med Flight Air Amb - Albuquerque, NM (575) 842-443 Lifeguard Air Med Svc. Albuquerque, NM (800) 222-122 Poison Control (24/7) (575) 272-311 Oil & Gas Pipeline 24 Hour Service (800) 364-436		Ambulance	91 [.]
US Bureau of Land Management 887-654 NM Emergency Response Commission (Santa Fe) (505) 476-960 24 HR (505) 827-912 National Emergency Response Center (800) 424-880 National Pollution Control Center: Direct (703) 872-600 For Oil Spills (800) 280-711 Emergency Services (800) 280-711 Wild Well Control (281) 784-470 Cudd Pressure Control (915) 699- 0139 (575) 746-275 B. J. Services (575) 746-356 Give Native Air – Emergency Helicopter – Hobbs (575) 392-642 GPS Flight For Life - Lubbock, TX (806) 743-991 position: Aerocare - Lubbock, TX (806) 747-892 Med Flight Air Amb - Albuquerque, NM (575) 842-443 Lifeguard Air Med Svc. Albuquerque, NM (800) 222-122 Poison Control (24/7) (575) 272-311 Oil & Gas Pipeline 24 Hour Service (800) 364-436			885-312
NM Emergency Response Commission (Santa Fe) (505) 476-960 24 HR (505) 827-912 National Emergency Response Center (800) 424-880 National Pollution Control Center: Direct (703) 872-600 For Oil Spills (800) 280-711 Emergency Services (800) 280-711 Wild Well Control (281) 784-470 Cudd Pressure Control (915) 699- 0139 (575) 746-275 B. J. Services (575) 746-356 GPS Flight For Life - Lubbock, TX Position: (806) 747-892 Med Flight Air Amb - Albuquerque, NM (575) 842-443 Lifeguard Air Med Svc. Albuquerque, NM (800) 222-122 Poison Control (24/7) (575) 272-311 Oil & Gas Pipeline 24 Hour Service (800) 364-436			887-3798
24 HR (505) 827-912 National Emergency Response Center (800) 424-880 National Pollution Control Center: Direct (703) 872-600 For Oil Spills (800) 280-711 Emergency Services (800) 280-711 Wild Well Control (281) 784-470 Cudd Pressure Control (915) 699- 0139 Halliburton (575) 746-275 B. J. Services (575) 746-356 Give Native Air – Emergency Helicopter – Hobbs (575) 392-642 GPS Flight For Life - Lubbock, TX (806) 743-991 position: Aerocare - Lubbock, TX (806) 747-892 Med Flight Air Amb - Albuquerque, NM (575) 842-443 Lifeguard Air Med Svc. Albuquerque, NM (800) 222-122 Poison Control (24/7) (575) 272-311 Oil & Gas Pipeline 24 Hour Service (800) 364-436			887-6544
National Emergency Response Center (800) 424-880 National Pollution Control Center: Direct (703) 872-600 For Oil Spills (800) 280-711 Emergency Services (800) 280-711 Wild Well Control (281) 784-470 Cudd Pressure Control (915) 699- 0139 Halliburton (575) 746-275 B. J. Services (575) 746-356 Give Native Air – Emergency Helicopter – Hobbs (575) 392-642 GPS Flight For Life - Lubbock, TX (806) 743-991 position: Aerocare - Lubbock, TX (806) 747-892 Med Flight Air Amb - Albuquerque, NM (575) 842-443 Lifeguard Air Med Svc. Albuquerque, NM (800) 222-122 Poison Control (24/7) (575) 272-311 Oil & Gas Pipeline 24 Hour Service (800) 364-436		NM Emergency Response Commission (Santa Fe)	(505) 476-9600
National Pollution Control Center: Direct (703) 872-600 For Oil Spills (800) 280-711 Emergency Services (281) 784-470 Wild Well Control (281) 784-470 Cudd Pressure Control (915) 699- 0139 (575) 746-275 B. J. Services (575) 746-356 Give Native Air – Emergency Helicopter – Hobbs (575) 392-642 GPS Flight For Life - Lubbock, TX (806) 743-991 position: Aerocare - Lubbock, TX (806) 747-892 Med Flight Air Amb - Albuquerque, NM (575) 842-443 Lifeguard Air Med Svc. Albuquerque, NM (800) 222-122 Poison Control (24/7) (575) 272-311 Oil & Gas Pipeline 24 Hour Service (800) 364-436		24 HR	(505) 827-9126
For Oil Spills (800) 280-711 Emergency Services Wild Well Control (281) 784-470 Cudd Pressure Control (915) 699- 0139 (915) 563-335 Halliburton (575) 746-275 B. J. Services (575) 746-356 GPS Flight For Life - Lubbock, TX (806) 743-991 position: Aerocare - Lubbock, TX (806) 747-892 Med Flight Air Amb - Albuquerque, NM (575) 842-443 Lifeguard Air Med Svc. Albuquerque, NM (800) 222-122 Poison Control (24/7) (575) 272-311 Oil & Gas Pipeline 24 Hour Service (800) 364-436		National Emergency Response Center	(800) 424-8802
Emergency Services Wild Well Control (281) 784-470 Cudd Pressure Control (915) 699- 0139 Halliburton (575) 746-275 B. J. Services (575) 746-356 Give Native Air – Emergency Helicopter – Hobbs GPS Flight For Life - Lubbock, TX position: Aerocare - Lubbock, TX Med Flight Air Amb - Albuquerque, NM (575) 842-443 Lifeguard Air Med Svc. Albuquerque, NM (800) 222-122 Poison Control (24/7) (575) 272-311 Oil & Gas Pipeline 24 Hour Service (800) 364-436		National Pollution Control Center: Direct	(703) 872-6000
Wild Well Control (281) 784-470 Cudd Pressure Control (915) 699- 0139 (915) 563-335 Halliburton (575) 746-275 B. J. Services (575) 746-356 GPS Flight For Life - Lubbock, TX (806) 743-991 position: Aerocare - Lubbock, TX (806) 747-892 Med Flight Air Amb - Albuquerque, NM (575) 842-443 Lifeguard Air Med Svc. Albuquerque, NM (800) 222-122 Poison Control (24/7) (575) 272-311 Oil & Gas Pipeline 24 Hour Service (800) 364-436		For Oil Spills	(800) 280-7118
Wild Well Control (281) 784-470 Cudd Pressure Control (915) 699- 0139 (915) 563-335 Halliburton (575) 746-275 B. J. Services (575) 746-356 GPS Flight For Life - Lubbock, TX (806) 743-991 position: Aerocare - Lubbock, TX (806) 747-892 Med Flight Air Amb - Albuquerque, NM (575) 842-443 Lifeguard Air Med Svc. Albuquerque, NM (800) 222-122 Poison Control (24/7) (575) 272-311 Oil & Gas Pipeline 24 Hour Service (800) 364-436		Emergency Services	
Cudd Pressure Control (915) 699- 0139 (915) 563-335 Halliburton (575) 746-275 B. J. Services (575) 746-356 Give Native Air – Emergency Helicopter – Hobbs (575) 392-642 GPS Flight For Life - Lubbock, TX (806) 743-991 position: Aerocare - Lubbock, TX (806) 747-892 Med Flight Air Amb - Albuquerque, NM (575) 842-443 Lifeguard Air Med Svc. Albuquerque, NM (800) 222-122 Poison Control (24/7) (575) 272-311 Oil & Gas Pipeline 24 Hour Service (800) 364-436		Wild Well Control	(281) 784-4700
Halliburton (575) 746-275 B. J. Services (575) 746-356 Give Native Air – Emergency Helicopter – Hobbs (575) 392-642 GPS Flight For Life - Lubbock, TX (806) 743-991 position: Aerocare - Lubbock, TX (806) 747-892 Med Flight Air Amb - Albuquerque, NM (575) 842-443 Lifeguard Air Med Svc. Albuquerque, NM (800) 222-122 Poison Control (24/7) (575) 272-311 Oil & Gas Pipeline 24 Hour Service (800) 364-436		Cudd Pressure Control (915) 699-	(915) 563-3350
Give GPSNative Air – Emergency Helicopter – Hobbs(575) 392-642GPS position:Flight For Life - Lubbock, TX(806) 743-991Aerocare - Lubbock, TX(806) 747-892Med Flight Air Amb - Albuquerque, NM(575) 842-443Lifeguard Air Med Svc. Albuquerque, NM(800) 222-122Poison Control (24/7)(575) 272-311Oil & Gas Pipeline 24 Hour Service(800) 364-436		Halliburton	(575) 746-275
GPS Flight For Life - Lubbock, TX (806) 743-991 position: Aerocare - Lubbock, TX (806) 747-892 Med Flight Air Amb - Albuquerque, NM (575) 842-443 Lifeguard Air Med Svc. Albuquerque, NM (800) 222-122 Poison Control (24/7) (575) 272-311 Oil & Gas Pipeline 24 Hour Service (800) 364-436			(575) 746-356
position: Aerocare - Lubbock, TX (806) 747-892 Med Flight Air Amb - Albuquerque, NM (575) 842-443 Lifeguard Air Med Svc. Albuquerque, NM (800) 222-122 Poison Control (24/7) (575) 272-311 Oil & Gas Pipeline 24 Hour Service (800) 364-436			(575) 392-642
Med Flight Air Amb - Albuquerque, NM(575) 842-443Lifeguard Air Med Svc. Albuquerque, NM(800) 222-122Poison Control (24/7)(575) 272-311Oil & Gas Pipeline 24 Hour Service(800) 364-436			(806) 743-991
Lifeguard Air Med Svc. Albuquerque, NM (800) 222-122 Poison Control (24/7) (575) 272-311 Oil & Gas Pipeline 24 Hour Service (800) 364-436	position:		
Poison Control (24/7) (575) 272-311 Oil & Gas Pipeline 24 Hour Service (800) 364-436			
Oil & Gas Pipeline 24 Hour Service (800) 364-436			
			(575) 272-311
			(800) 364-436

Prepared in conjunction with Dave Small



Devon Energy - Chincoteague 8-5 Fed Com 233H

1. Geologic Formations

TVD of target	10660	Pilot hole depth	N/A
MD at TD:	18256	Deepest expected fresh water:	

Basin

Formation	Depth (TVD) from KB	Water/Mineral Bearing/ Target Zone?	Hazards*
Rustler	762		
Salado	1107		
Base of Salt	4512		_
Delaware	4542		
L Brushy Canyon	8202		
Bone Spring	8472		
Leonard 'A'	8592		
Leonard 'B'	8972		
Leonard 'C'	9212		
1st BSPG Sand	9492		
2nd BSPG Sand	10092		
L 2nd BSPG Sand	10552		

*H2S, water flows, loss of circulation, abnormal pressures, etc.

2. Casing Program

Hole Size	Casing Interval		- Csg, Size	Weight	Grade	Conn.
HUIC SIZE	From	To	- Csg. Size	(PPF)	Graue	Coun.
17.5"	0	787	13.375"	48	H-40	STC
12.25"	0	4642	9.625"	40	J-55	BTC
8.75"	0	TD	5.5"	17	P-110	BTC
В	SLM Minimu	m Safety Fac	tor	Collapse: 1.125	Burst: 1.00	Tension: 1.6 Dry 1.8 Wet

• All casing strings will be tested in accordance with Onshore Oil and Gas Order #2 III.B.1.h Must have table for contingency casing

• Rustler top will be validated via drilling parameters (i.e. reduction in ROP) and surface casing setting depth revised accordingly if needed.

- Variance is requested for collapse rating on intermediate casing. Operator will keep pipe full while running casing. No losses are expected in subsequent hole section.
- Int casing shoe will be selected based on drilling data, gamma, and flows experienced while drilling. Setting depth with be revised accordingly if needed.
- A variance is requested to wave the centralizer requirement for the intermediate and production casing strings if drilling conditions dictate

Devon Energy - Chincoteague 8-5 Fed Com 233H

	Y or N				
Is casing new? If used, attach certification as required in Onshore Order #1					
Does casing meet API specifications? If no, attach casing specification sheet.					
Is premium or uncommon casing planned? If yes attach casing specification sheet.					
Does the above casing design meet or exceed BLM's minimum standards? If not provide justification (loading assumptions, casing design criteria).					
Will the intermediate pipe be kept at a minimum 1/3 fluid filled to avoid approaching the collapse pressure rating of the casing?					
Is well located within Capitan Reef?	N				
If yes, does production casing cement tie back a minimum of 50' above the Reef?					
Is well within the designated 4 string boundary.					
	10 - 11 - 11 - 11 - 11 - 11 - 11 - 11 -				
Is well located in SOPA but not in R-111-P?	N				
If yes, are the first 2 strings cemented to surface and 3 rd string cement tied back 500' into previous casing?					
Is well located in R-111-P and SOPA?	<u>N</u>				
If yes, are the first three strings cemented to surface?					
Is 2 nd string set 100' to 600' below the base of salt?					
Is well located in high Cave/Karst?	N				
If yes, are there two strings cemented to surface?					
(For 2 string wells) If yes, is there a contingency casing if lost circulation occurs?					
Is well located in critical Cave/Karst?	N				
If yes, are there three strings cemented to surface?					

3. Cementing Program (3-String Primary Design)

Casing	# Sks	тос	Wt. (lb/gal)	H ₂ 0 (gal/sk)	Yld (ft3/sack)	Slurry Description
Surface	822	Surf	13.2	6.33	1.33	Lead: Class C Cement + additives
	780	Surf	9	20.6	1.94	Lead: Class C Cement + additives
Int	196	500' above shoe	13.2	6.42	1.33	Tail: Class H / C + additives
Production	464	500' tieback	9	20.6	3.569	Lead: Class H / C + additives
rioduction	1424	КОР	13.2	5.31	1.46	Tail: Class H / C + additives

If a DV tool is ran the depth(s) will be adjusted based on hole conditions and cement volumes will be adjusted proportionally. Slurry weights will be adjusted based on estimated fracture gradient of the formation. DV tool will be set a minimum of 50 feet below previous casing and a minimum of 200 feet

2 Drilling Plan

Devon Energy – Chincoteague 8-5 Fed Com 233H

above current shoe. If cement is not returned to surface during the primary cement job on the surface casing string, a planned top job will be conducted immediately after completion of the primary job.

Casing String	% Excess
Surface	100%
Intermediate	50%
Production	10%

4. Pressure Control Equipment

BOP installed and tested before drilling which hole?	Size?	Min. Required WP	Туре		 A 100 million A 100 million A 100 million 	Tested to:
			An	nular	x	50% of rated working pressure
Int 1	13-5/8"	3M	Blin	d Ram		
IIIU I	13-3/0		Pipe	e Ram		3M
			Doub	le Ram	X	5141
			Other*			
			An	nular	x	50% of rated working pressure
			Blin	d Ram		
Production	13-5/8"	' 5M	Pipe Ram Double Ram			
					X	5M
		Other *				
			An	nular		
			Blin	d Ram		
			Pipe	e Ram		
			Double Ram			
			Other *			

5. Mud Program

6. I	Depth	Tana	Weight	Vis	Water Loss
From	То	Туре	(ppg)	V 18	water Loss
0	787	FW	8.5 - 9.0	28-34	N/C
787	4642	Brine	10 - 10.5	28-34	N/C
4642	TD	WBM	8.5 - 9.0	28-34	N/C

Sufficient mud materials to maintain mud properties and meet minimum lost circulation and weight increase requirements will be kept on location at all times.

What will be used to monitor the loss	or gain of fluid?	PVT/Pason/Visual Monitoring
what will be used to monitor the loss	s of gain of fluid.	

Devon Energy – Chincoteague 8-5 Fed Com 233H

6. Logging and Testing Procedures

Logg	ing, Coring and Testing.
X	Will run GR/CNL from TD to surface (horizontal well - vertical portion of hole). Stated logs
	run will be in the Completion Report and submitted to the BLM.
	No Logs are planned based on well control or offset log information.
	Drill stem test? If yes, explain
	Coring? If yes, explain

Add	itional logs planned	Interval
	Resistivity	
	Density	
X	CBL	Production casing
X	Mud log	KOP to TD
٧		

7. Drilling Conditions

Abnormal Temperature	No
BH Pressure at deepest TVD	4989 psi
Condition	Specify what type and where?

Mitigation measure for abnormal conditions. Describe. Lost circulation material/sweeps/mud scavengers.

Hyd	Hydrogen Sulfide (H2S) monitors will be installed prior to drilling out the surface shoe. If H2S is		
dete	detected in concentrations greater than 100 ppm, the operator will comply with the provisions of		
Ons	Onshore Oil and Gas Order #6. If Hydrogen Sulfide is encountered, measured values and formations		
will	be provided to the BLM.		
N	H2S is present		
Y	H2S Plan attached		

8. Other facets of operation

Is this a walking operation? Potentially

- 1. If operator elects, drilling rig will batch drill the surface holes and run/cement surface casing; walking the rig to next wells on the pad.
- 2. The drilling rig will then batch drill the intermediate sections and run/cement intermediate casing; the wellbore will be isolated with a blind flange and pressure gauge installed for monitoring the well before walking to the next well.
- 3. The drilling rig will then batch drill the production hole sections on the wells with OBM, run/cement production casing, and install TA caps or tubing heads for completions.

NOTE: During batch operations the drilling rig will be moved from well to well however, it will not be removed from the pad until all wells have production casing run/cemented.

Will be pre-setting casing? Potentially

1. Spudder rig will move in and drill surface hole.

4 Drilling Plan

Devon - Internal

Devon Energy – Chincoteague 8-5 Fed Com 233H

- a. Rig will utilize fresh water based mud to drill surface hole to TD. Solids control will be handled entirely on a closed loop basis.
- 2. After drilling the surface hole section, the spudder rig will run casing and cement following all of the applicable rules and regulations (OnShore Order 2, all COAs and NMOCD regulations).
- 3. The wellhead will be installed and tested once the surface casing is cut off and the WOC time has been reached.
- 4. A blind flange with the same pressure rating as the wellhead will be installed to seal the wellbore. Pressure will be monitored with a pressure gauge installed on the wellhead.
- 5. Spudder rig operations is expected to take 4-5 days per well on a multi well pad.
- 6. The NMOCD will be contacted and notified 24 hours prior to commencing spudder rig operations.
- 7. Drilling operations will be performed with the drilling rig. At that time an approved BOP stack will be nippled up and tested on the wellhead before drilling operations commences on each well.
 - a. The NMOCD will be contacted / notified 24 hours before the drilling rig moves back on to the pad with the pre-set surface casing.

Attachments

x Directional Plan

____ Other, describe

Devon - Internal

Well Name: CHINCOTEAGUE 8-5 FED COM

Well Number: 233H

Water source use type: STIMULATION

Describe type:

Source latitude:

Source datum:

Water source permit type: OTHER

Source land ownership: FEDERAL

Water source transport method: PIPELINE

Source transportation land ownership: FEDERAL

Water source volume (barrels): 172500

Source volume (gal): 7245000

Water source type: RECYCLED

Source longitude:

Source volume (acre-feet): 22.234058

Water source and transportation map:

Chincoteague_8_5_Fed_Com_233H_Wtr_Xfr_Map_20181030045341.pdf

Water source comments: The attached Water Transfer Map is a proposal only and the final route and documentation will be provided by a Devon contractor prior to installation. When available Devon will always follow existing disturbance. New water well? NO

New Water Well In	fo
Well latitude:	Well Longitude: Well datum:
Well target aquifer:	
Est. depth to top of aquifer(ft):	Est thickness of aquifer:
Aquifer comments:	
Aquifer documentation:	
Well depth (ft):	Well casing type:
Well casing outside diameter (in.):	Well casing inside diameter (in.):
New water well casing?	Used casing source:
Drilling method:	Drill material:
Grout material:	Grout depth:
Casing length (ft.):	Casing top depth (ft.):
Well Production type:	Completion Method:

Water well additional information:

State appropriation permit:

Additional information attachment:

Well Name: CHINCOTEAGUE 8-5 FED COM

Well Number: 233H

Section 6 - Construction Materials

Construction Materials description: Dirt fill and caliche will be used to construct well pad. See attached map.

Construction Materials source location attachment:

Chincoteague_8_5_Fed_Com_233H_Caliche_Pit_20181030045405.pdf

Section 7 - Methods for Handling Waste

Waste type: DRILLING

Waste content description: WATER BASED CUTTINGS

Amount of waste: 1810 barrels

Waste disposal frequency : Daily

Safe containment description: N/A

Safe containmant attachment:

Waste disposal type: HAUL TO COMMERCIAL FACILITY Disposal type description:

Disposal location ownership: COMMERCIAL

Reserve pit volume (cu. yd.)

Disposal location description: ALL CUTTINGS WILL BE DISPOSED OF AT R360, SUNDANCE, OR EQUIVALENT.

Reserve Pit

Reserve Pit being used? NO

Temporary disposal of produced water into reserve pit?

Reserve pit length (ft.) Reserve pit width (ft.)

Reserve pit depth (ft.)

Jebiu (ir.)

Is at least 50% of the reserve pit in cut?

Reserve pit liner

Reserve pit liner specifications and installation description

Cuttings Area

Cuttings Area being used? NO Are you storing cuttings on location? NO Description of cuttings location Cuttings area length (ft.) Cuttings area depth (ft.) Cuttings area depth (ft.) Is at least 50% of the cuttings area in cut?

Well Name: CHINCOTEAGUE 8-5 FED COM

Well Number: 233H

WCuttings area liner

Cuttings area liner specifications and installation description

Section 8 - Ancillary Facilities

Are you requesting any Ancillary Facilities?: NO

Ancillary Facilities attachment:

Comments:

Section 9 - Well Site Layout

Well Site Layout Diagram:

Chincoteague_8_5_Fed_Com_233H_Rig_Layout_20181030045503.pd

Comments:

Section 10 - Plans for Surface Reclamation

Type of disturbance: New Surface Disturbance Multiple Well Pad Name: CHINCOTEAGUE 8 PAD

Multiple Well Pad Number: 2

Recontouring attachment:

Chincoteague_8_5_Fed_Com_233H_Reclamation_20181106065623.pdf

Drainage/Erosion control construction: All areas disturbed shall be reclaimed as early and as nearly as practicable to their original condition or their final land use and shall be maintained to control dust and minimize erosion to the extent practicable. Drainage/Erosion control reclamation: Topsoils and subsoils shall be replaced to their original relative positions and contoured so as to achieve erosion control, long-term stability and preservation of surface water flow patterns. The disturbed area then shall be reseeded in the first favorable growing season.

Well pad proposed disturbance (acres):	Well pad interim reclamation (acres):	Well pad long term disturbance (acres):
3.223	1.715	1.508
Road proposed disturbance (acres): 1.56	Road interim reclamation (acres): 0	Road long term disturbance (acres): 1.56
Powerline proposed disturbance (acres):	Powerline interim reclamation (acres): 0	Powerline long term disturbance (acres):
0.751	Pipeline interim reclamation (acres): 0	0.751
Pipeline proposed disturbance (acres):	ripeline interim reclamation (acres). U	Pipeline long term disturbance (acres):
1.782	Other interim reclamation (acres): 0	1.782
Other proposed disturbance (acres): 5.74	· · ·	Other long term disturbance (acres): 5.74
	Total interim reclamation: 1.715	-
Total proposed disturbance: 13.056		Total long term disturbance: 11.341

Disturbance Comments:

Reconstruction method: Operator will use Best Management Practices"BMP" to mechanically recontour to obtain the desired outcome.

Topsoil redistribution: Topsoils shall be replaced to their original relative positions and contoured so as to achieve erosion control, long-term stability and preservation of surface water flow patterns.

Well Name: CHINCOTEAGUE 8-5 FED COM

Well Number: 233H

Soil treatment: Topsoils shall be replaced to their original relative positions and contoured so as to achieve erosion control, long-term stability and preservation of surface water flow patterns. Existing Vegetation at the well pad:

Existing Vegetation at the well pad attachment:

Existing Vegetation Community at the road:

Existing Vegetation Community at the road attachment:

Existing Vegetation Community at the pipeline:

Existing Vegetation Community at the pipeline attachment:

Existing Vegetation Community at other disturbances:

Existing Vegetation Community at other disturbances attachment:

Non native seed used? NO

Non native seed description:

Seedling transplant description:

Will seedlings be transplanted for this project? NO

Seedling transplant description attachment:

Will seed be harvested for use in site reclamation? NO Seed harvest description:

Seed harvest description attachment:

Seed Management

Seed Table

Seed type: Seed name:

Source name:

Source phone:

Seed cultivar:

Seed use location:

PLS pounds per acre:

Total pounds/Acre:

Seed source:

Source address:

Proposed seeding season:

Seed Summary

Well Name: CHINCOTEAGUE 8-5 FED COM

Well Number: 233H

Last Name: Ochoa

Email: jacob.ochoa@dvn.com

Seed Type Pounds/Acre

Seed reclamation attachment:

Operator Contact/Responsible Official Contact Info

First Name: Jacob

Phone: (575)748-9934

Seedbed prep:

Seed BMP:

Seed method:

Existing invasive species? NO

Existing invasive species treatment description:

Existing invasive species treatment attachment:

Weed treatment plan description: Maintain weeds on an as need basis

Weed treatment plan attachment:

Monitoring plan description: Monitor as needed.

Monitoring plan attachment:

Success standards: N/A

Pit closure description: N/A

Pit closure attachment:

Section 11 - Surface Ownership

Disturbance type: NEW ACCESS ROAD Describe: Surface Owner: BUREAU OF LAND MANAGEMENT Other surface owner description: BIA Local Office: BOR Local Office: COE Local Office: DOD Local Office: NPS Local Office: State Local Office: Military Local Office:

Operator Name: DEVON ENERGY PRODUCTION COMPANY LP Well Name: CHINCOTEAGUE 8-5 FED COM

Well Number: 233H

USFWS Local Office:

Other Local Office:

USFS Region:

USFS Forest/Grassland:

USFS Ranger District:

Disturbance type: EXISTING ACCESS ROAD

Describe:

Surface Owner: BUREAU OF LAND MANAGEMENT

Other surface owner description:

BIA Local Office:

BOR Local Office:

COE Local Office:

DOD Local Office:

NPS Local Office:

State Local Office:

Military Local Office:

USFWS Local Office:

Other Local Office:

USFS Region:

USFS Forest/Grassland:

USFS Ranger District:

Disturbance type: WELL PAD

Describe:

Surface Owner: BUREAU OF LAND MANAGEMENT

Other surface owner description:

BIA Local Office:

BOR Local Office:

COE Local Office:

DOD Local Office:

Operator Name: DEVON ENERGY PRODUCTION COMPANY LP Well Name: CHINCOTEAGUE 8-5 FED COM Well Number: 233H

USFS Ranger District:
AGEMENT
USFS Ranger District:

Section 12 - Other Information

Right of Way needed? NO

Use APD as ROW?

ROW Type(s):

ROW Applications

Operator Name: DEVON ENERGY PRODUCTION COMPANY LP Well Name: CHINCOTEAGUE 8-5 FED COM Well Number: 233H

SUPO Additional Information: CTB Electric Flowline Use a previously conducted onsite? YES Previous Onsite information: 10/4/2018

Other SUPO Attachment

Chincoteague_8_5_Fed_Com_233H_CTB_2_20181102091025.pdf Chincoteague_8_5_Fed_Com_233H_Electric_Plats_20181106070127.pdf Chincoteague_8_5_Fed_Com_233H_Flowline_20181106070128.pdf



U.S. Department of the Interior BUREAU OF LAND MANAGEMENT

Section 1 - General

Would you like to address long-term produced water disposal? NO

Section 2 - Lined Pits

Would you like to utilize Lined Pit PWD options? NO

Produced Water Disposal (PWD) Location:

PWD surface owner:

Lined pit PWD on or off channel:

Lined pit PWD discharge volume (bbl/day):

Lined pit specifications:

Pit liner description:

Pit liner manufacturers information:

Precipitated solids disposal:

Decribe precipitated solids disposal:

Precipitated solids disposal permit:

Lined pit precipitated solids disposal schedule:

Lined pit precipitated solids disposal schedule attachment:

Lined pit reclamation description:

Lined pit reclamation attachment:

Leak detection system description:

Leak detection system attachment:

Lined pit Monitor description:

Lined pit Monitor attachment:

Lined pit: do you have a reclamation bond for the pit?

Is the reclamation bond a rider under the BLM bond?

Lined pit bond number:

Lined pit bond amount:

Additional bond information attachment:

PWD disturbance (acres):

Section 3 - Unlined Pits

Would you like to utilize Unlined Pit PWD options? NO

Produced Water Disposal (PWD) Location:

PWD surface owner:

Unlined pit PWD on or off channel:

Unlined pit PWD discharge volume (bbl/day):

Unlined pit specifications:

Precipitated solids disposal:

Decribe precipitated solids disposal:

Precipitated solids disposal permit:

Unlined pit precipitated solids disposal schedule:

Unlined pit precipitated solids disposal schedule attachment:

Unlined pit reclamation description:

Unlined pit reclamation attachment:

Unlined pit Monitor description:

Unlined pit Monitor attachment:

Do you propose to put the produced water to beneficial use?

Beneficial use user confirmation:

Estimated depth of the shallowest aquifer (feet):

Does the produced water have an annual average Total Dissolved Solids (TDS) concentration equal to or less than that of the existing water to be protected?

TDS lab results:

Geologic and hydrologic evidence:

State authorization:

Unlined Produced Water Pit Estimated percolation:

Unlined pit: do you have a reclamation bond for the pit?

Is the reclamation bond a rider under the BLM bond?

Unlined pit bond number:

Unlined pit bond amount:

Additional bond information attachment:

Section 4 - Injection

Would you like to utilize Injection PWD options? NO

Produced Water Disposal (PWD) Location:

PWD surface owner:

Injection PWD discharge volume (bbl/day):

Injection well mineral owner:

PWD disturbance (acres):

PWD disturbance (acres):

Injection well type:

Injection well number:

Assigned injection well API number?

Injection well new surface disturbance (acres):

Minerals protection information:

Mineral protection attachment:

Underground Injection Control (UIC) Permit?

UIC Permit attachment:

Section 5 - Surface Discharge

Would you like to utilize Surface Discharge PWD options? NO

Produced Water Disposal (PWD) Location: PWD surface owner: Surface discharge PWD discharge volume (bbl/day): Surface Discharge NPDES Permit? Surface Discharge NPDES Permit attachment: Surface Discharge site facilities information: Surface discharge site facilities map:

Section 6 - Other

Would you like to utilize Other PWD options? NO

Produced Water Disposal (PWD) Location:

PWD surface owner:

Other PWD discharge volume (bbl/day):

Other PWD type description:

Other PWD type attachment:

Have other regulatory requirements been met?

Other regulatory requirements attachment:

Injection well name:

Injection well API number:

PWD disturbance (acres):

PWD disturbance (acres):

FMSS

U.S. Department of the Interior BUREAU OF LAND MANAGEMENT

Bond Information

Federal/Indian APD: FED

BLM Bond number: CO1104

BIA Bond number:

Do you have a reclamation bond? NO

Is the reclamation bond a rider under the BLM bond?

and the second second

Bond Info Data Report

02/25/2019

Is the reclamation bond BLM or Forest Service?

BLM reclamation bond number:

Forest Service reclamation bond number:

Forest Service reclamation bond attachment:

Reclamation bond number:

Reclamation bond amount:

Reclamation bond rider amount:

Additional reclamation bond information attachment: