District I 1625 N. French Dr., Hobbs, NM 88240 Phone: (575) 393-6161 Fax: (575) 393-0720 District II 811 S. First St., Artesia, NM 88210 Phone: (575) 748-1283 Fax: (575) 748-9720 District III 1000 Rio Brazos Road, Aztec, NM 87410 Phone: (505) 334-6178 Fax: (505) 334-6170 District IV 1220 S. St. Francis Dr., Santa Fe, NM 87505 Phone: (505) 476-3460 Fax: (505) 476-3462

#### State of New Mexico Energy, Minerals & Natural Resources Department OIL CONSERVATION DIVISION 1220 South St. Francis Dr. Santa Fe, NM 87505

Form C-102 Revised A ugust 1, 2011 Submit one copy to appropriate District Office

AMENDED REPORT


#### WELL LOCATION AND ACREAGE DEDICATION PLAT

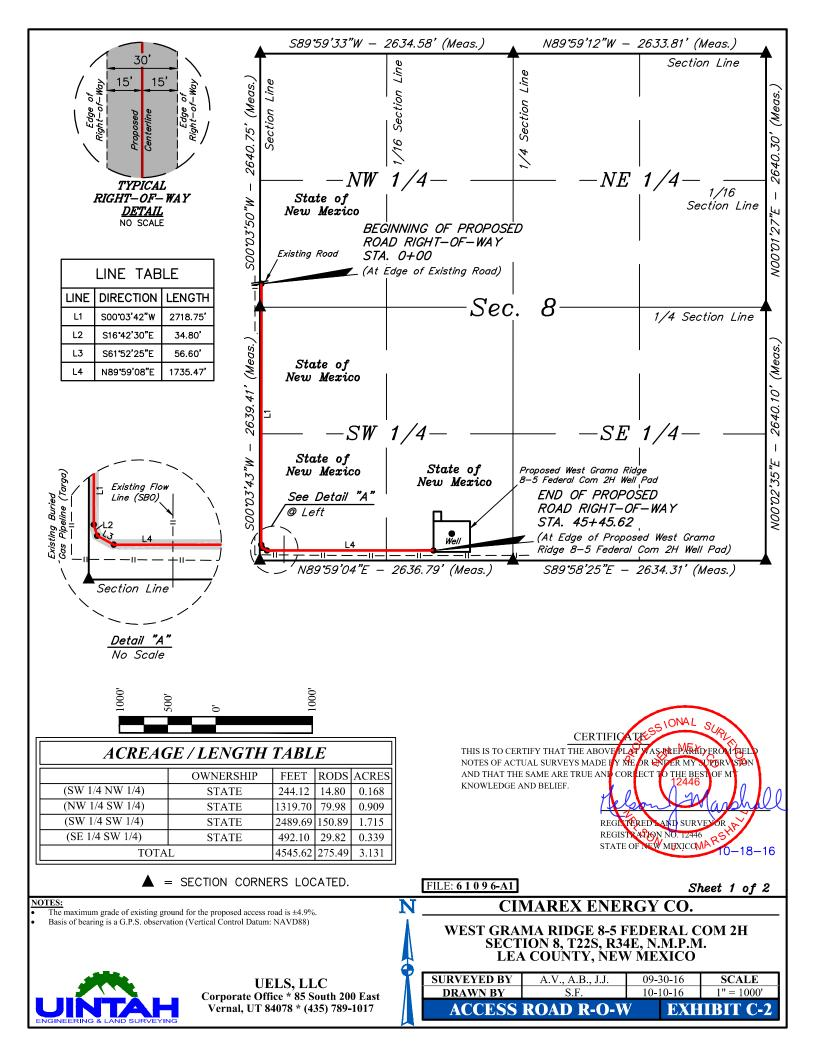
| <sup>1</sup> API Number<br>30-025-43554 | <sup>2</sup> Pool Code<br>28432 Grama Ridge; Bone Sprin |                        | ng, West |
|---|---|------------------------|----------|
| 4 Property Code                         | <sup>5</sup> Propert                                    | 6 Well Number          |          |
| 317301                                  | WEST GRAMMA RI  | 2H                     |          |
| 7 OGRID No.                             | <sup>8</sup> OpeGa                                      | <sup>9</sup> Elevation |          |
| 215099 CIMAREX ENERGY CO. 3531.0        |   |                        |          |
|   | 10 Surfac   | e Location             | •        |

| UL or lot no.<br>N                              | Section<br>8 | Township<br>22S | Range<br>34E | Lot Id n | Feet from the 280 | North/South line<br>SOUTH | Feet from the 2000 | East/West line<br>WEST | County<br>LEA |
|---|--------------|-----------------|--------------|----------|-------------------|---------------------------|--------------------|------------------------|---------------|
| "Bottom Hole Location If Different From Surface |              |                 |              |          |                   |                           |                    |                        |               |

| UL or lot no.<br>LOT 3               | Section<br>5 | Township<br>22S | Range<br>34E | Lot Idn        | Feet from the 330       | North/South line<br>NORTH | Feet from the<br>1880 | East/West line<br>WEST | County<br>LEA |
|--------------------------------------|--------------|-----------------|--------------|----------------|-------------------------|---------------------------|-----------------------|------------------------|---------------|
| <sup>12</sup> Dedicated Acr<br>320.6 | es 13        | Joint or Infill | 14 Cons      | olidation Code | <sup>15</sup> Order No. | 2                         |                       |                        | 1.4           |

No allowable will be assigned to this completion until all interests have been consolidated or a non-standard unit has been approved by the division.





# ROAD RIGHT-OF-WAY DESCRIPTION ON STATE OF NEW MEXICO LANDS

A 30' WIDE RIGHT-OF-WAY 15' ON EACH SIDE OF THE FOLLOWING DESCRIBED CENTERLINE.

BEGINNING AT A POINT IN THE SW 1/4 NW 1/4 OF SECTION 8, T22S, R34E, N.M.P.M., WHICH BEARS N03'34'49"E 244.60' FROM THE WEST 1/4 CORNER OF SAID SECTION 8, THENCE S00'03'42"W 2718.75'; THENCE S16'42'30"E 34.80'; THENCE S61'52'25"E 56.60'; THENCE N89'59'08"E 1735.47' TO A POINT IN THE SE 1/4 SW 1/4 OF SAID SECTION 8, WHICH BEARS N82'47'31"W 832.81' FROM THE SOUTH 1/4 CORNER OF SAID SECTION 8. THE SIDE LINES OF SAID DESCRIBED RIGHT-OF-WAY BEING SHORTENED OR ELONGATED TO MEET THE GRANTOR'S PROPERTY LINES. BASIS OF BEARINGS IS A G.P.S. OBSERVATION. CONTAINS 3.131 ACRES MORE OR LESS.

BEGINNING OF ROAD STA. 0+00 BEARS N03'34'49"E 244.60' FROM THE WEST 1/4 CORNER OF SECTION 8, T22S, R34E, N.M.P.M.

END OF ROAD STA. 45+45.62 BEARS N82'47'31"W 832.80' FROM THE SOUTH 1/4 CORNER OF SECTION 8, T22S, R34E, N.M.P.M.

| WEST GRAMA RIDGE 8-5 FEDERAL COM 2H ACCESS ROAD R-O-W |                          |                   |                    |  |
|---|--------------------------|-------------------|--------------------|--|
| SECTION CORNER  | SECTION CORNER DESC.     | LATITUDE (NAD 83) | LONGITUDE (NAD 83) |  |
| NW COR. SEC. 8, T22S, R34E                            | IRON PIPE WITH BRASS CAP | N 32°24'48.54"    | W 103°30'02.02"    |  |
| N1/4 COR. SEC. 8, T22S, R34E                          | IRON PIPE                | N 32°24'48.52"    | W 103°29'31.29"    |  |
| NE COR. SEC. 8, T22S, R34E                            | IRON PIPE WITH BRASS CAP | N 32°24'48.49"    | W 103°29'00.57"    |  |
| E1/4 COR. SEC. 8, T22S, R34E                          | IRON PIPE WITH BRASS CAP | N 32°24'22.37"    | W 103°29'00.62"    |  |
| SE COR. SEC. 8, T22S, R34E                            | IRON PIPE WITH BRASS CAP | N 32°23'56.25"    | W 103°29'00.67"    |  |
| S1/4 COR. SEC. 8, T22S, R34E                          | IRON PIPE WITH BRASS CAP | N 32°23'56.28"    | W 103°29'31.39"    |  |
| SW COR. SEC. 8, T22S, R34E                            | T-POST                   | N 32°23'56.30"    | W 103°30'02.14"    |  |
| W1/4 COR. SEC. 8, T22S, R34E                          | IRON PIPE WITH BRASS CAP | N 32°24'22.41"    | W 103°30'02.08"    |  |

| WEST GRAMA RIDGE 8-5 FEDERAL COM 2H ACCESS ROAD R-O-W |          |                   |                    |  |
|---|----------|-------------------|--------------------|--|
| NUMBER  | STATION  | LATITUDE (NAD 83) | LONGITUDE (NAD 83) |  |
| BEGIN   | 0+00     | N 32°24'24.83"    | W 103°30'01.90"    |  |
| 1   | 27+18.75 | N 32°23'57.93"    | W 103°30'01.96"    |  |
| 2   | 27+53.55 | N 32°23'57.60"    | W 103°30'01.84"    |  |
| 3   | 28+10.15 | N 32°23'57.34"    | W 103°30'01.26"    |  |
| END   | 45+45.62 | N 32°23'57.33"    | W 103°29'41.02"    |  |

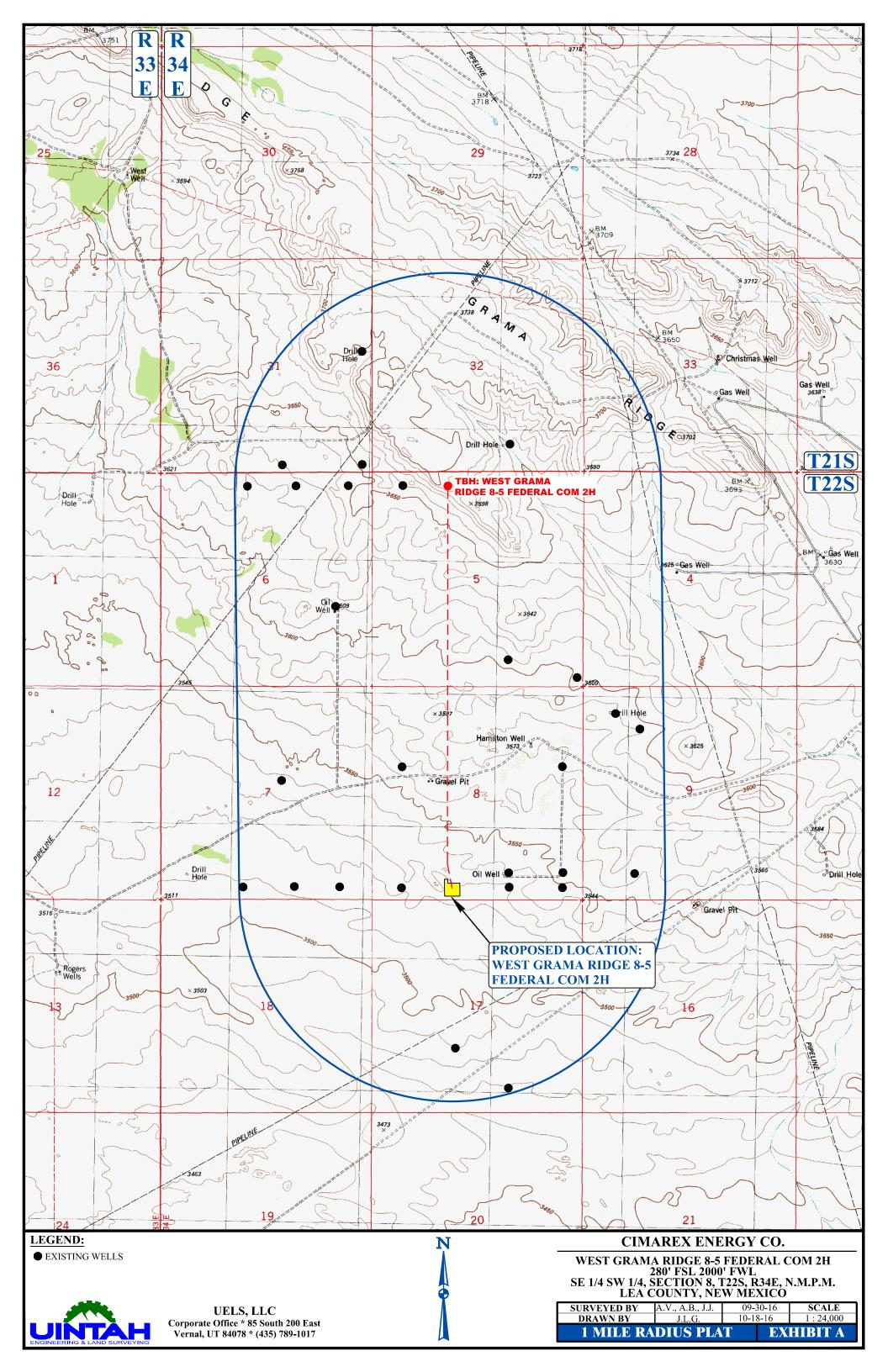
CERTIFICATESS IONAL SUP

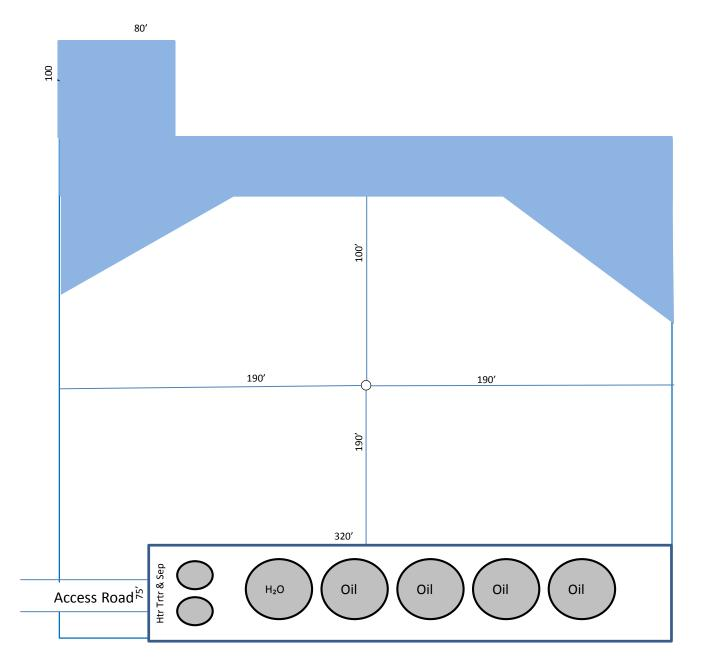
446

THIS IS TO CERTIFY THAT THE ABOVE PLAT WAS REPARED FROM THEL NOTES OF ACTUAL SURVEYS MADE BY ME OR UNDER MY SPORN STON AND THAT THE SAME ARE TRUE AND CORFECT TO THE BEST OF M

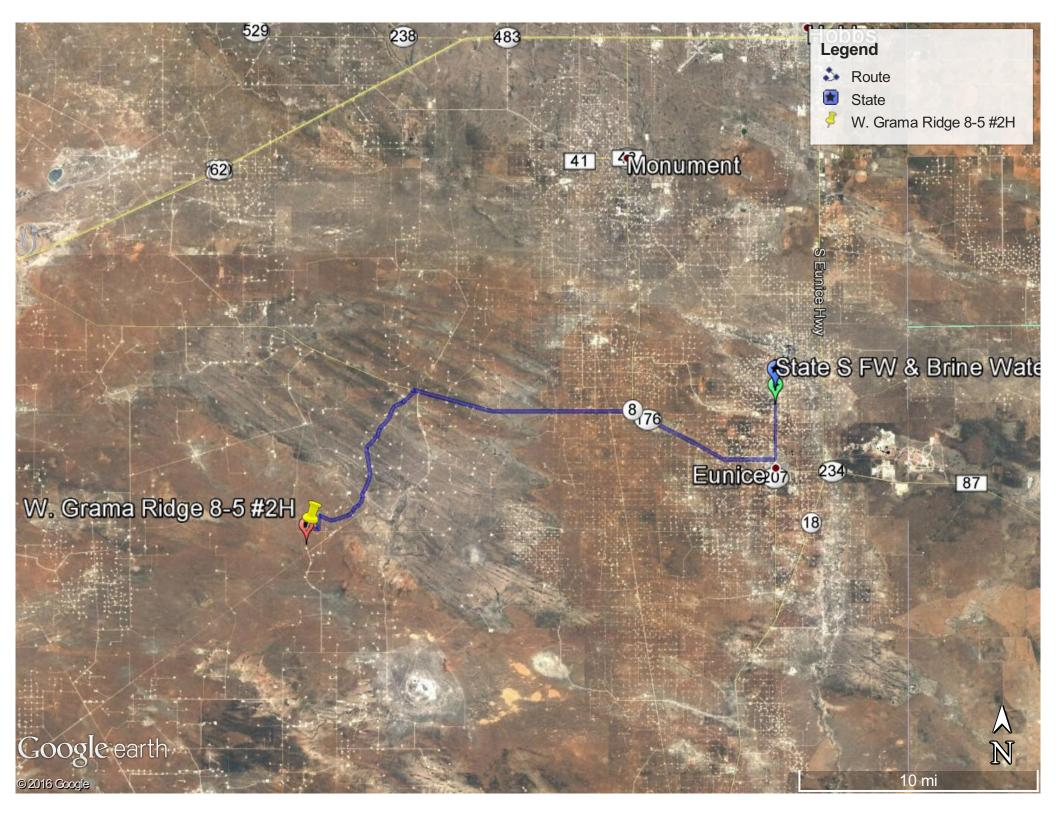
KNOWLEDGE AND BELIEF.

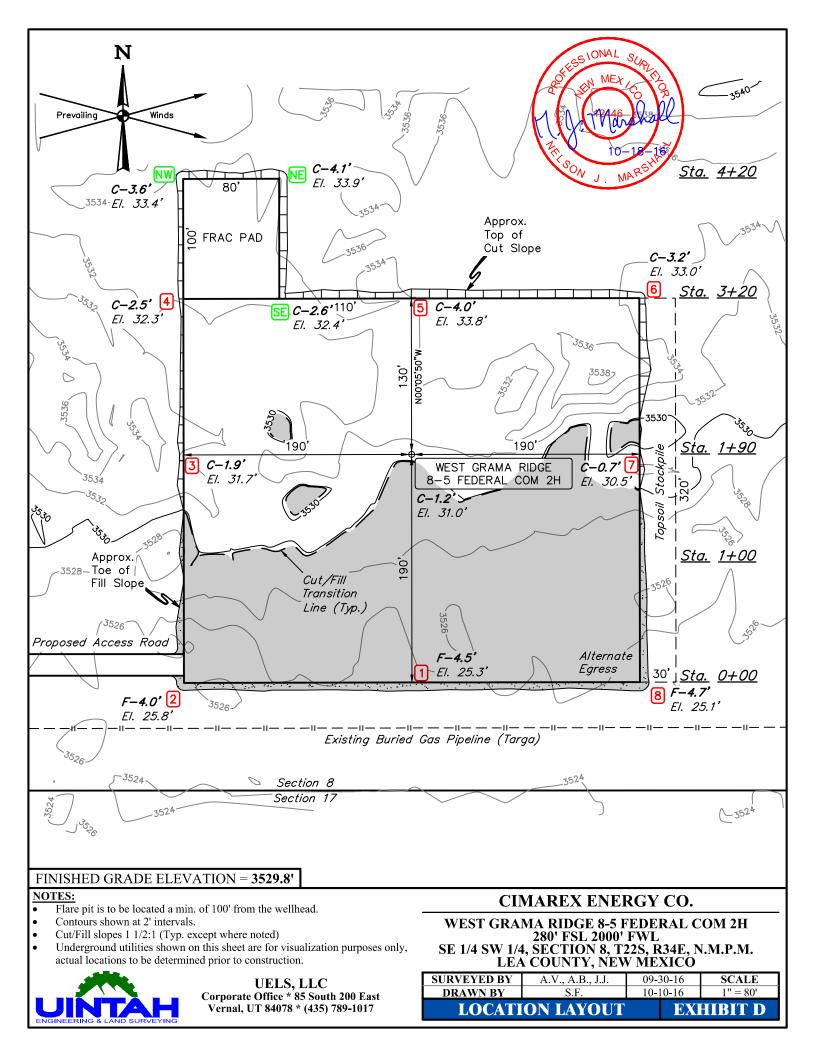
REGISTERED LAND SURVEYOR REGISTRATION NO. 12446 STATE OF NEW MEXICOMA 10-18-16 FILE: 61096-A2 Sheet 2 of 2 N **CIMAREX ENERGY CO.** WEST GRAMA RIDGE 8-5 FEDERAL COM 2H SECTION 8, T22S, R34E, N.M.P.M. LEA COUNTY, NEW MEXICO SURVEYED BY A.V., A.B., J.J. 09-30-16 SCALE **UELS, LLC** 10-10-16 1'' = 1000'DRAWN BY Corporate Office \* 85 South 200 East Vernal, UT 84078 \* (435) 789-1017 ACCESS ROAD R-O-W **EXHIBIT C-2** 

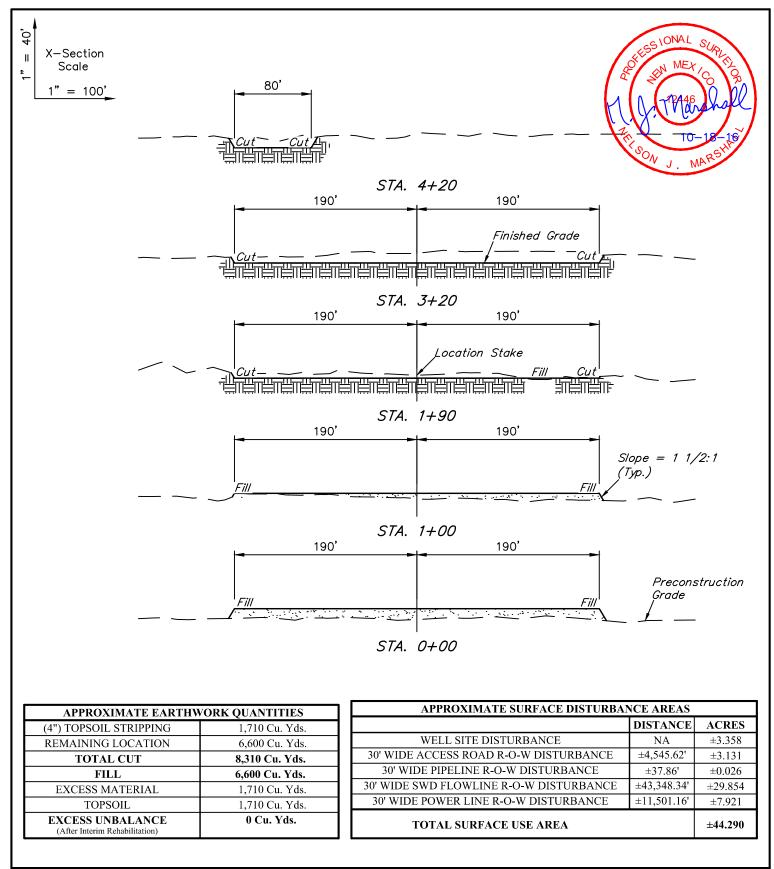




| 0 | Wellbore               | N | Exhibit D-1<br>Interim Reclamation Diagram<br><b>West Grama Ridge 8-5 Federal Com 2H</b><br>Cimarex Energy Co. |
|---|------------------------|---|--|
|   | Interim<br>Reclamation |   | 8-22S-34E<br>Lea County, NM  |
|   |                        |   |  |







#### NOTES:

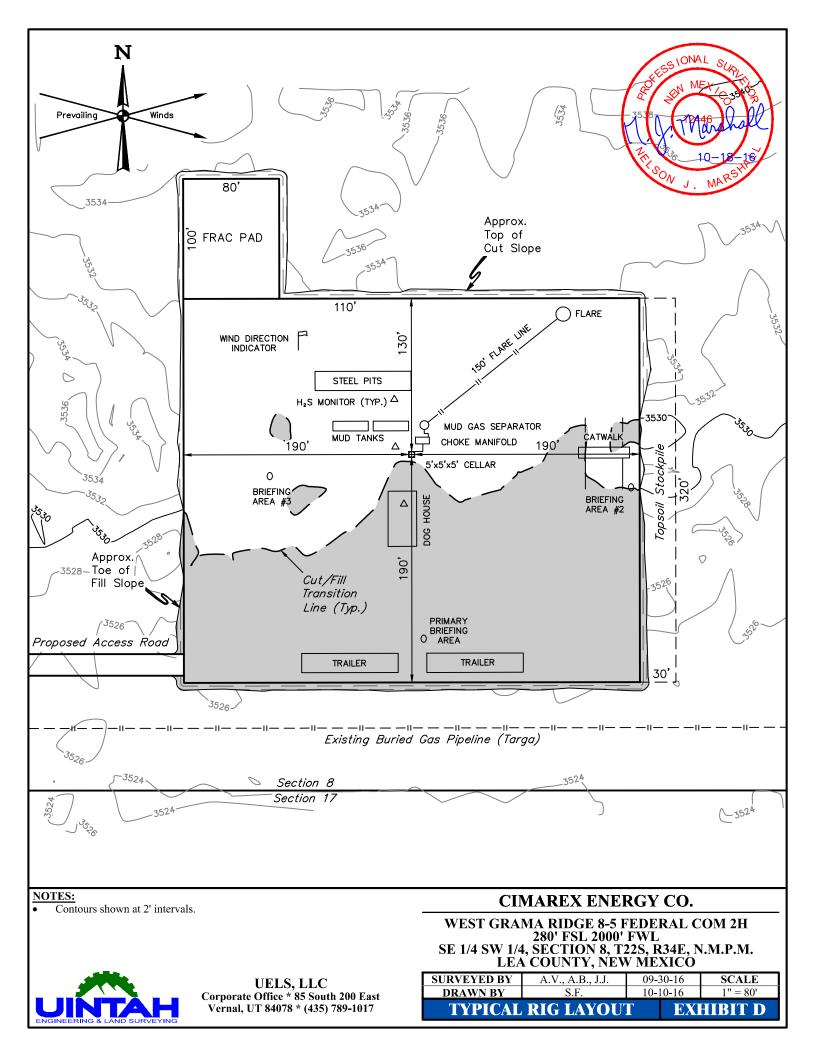
- Fill quantity includes 5% for compaction.
- Cut/Fill slopes 1 1/2:1 (Typ. except where noted)

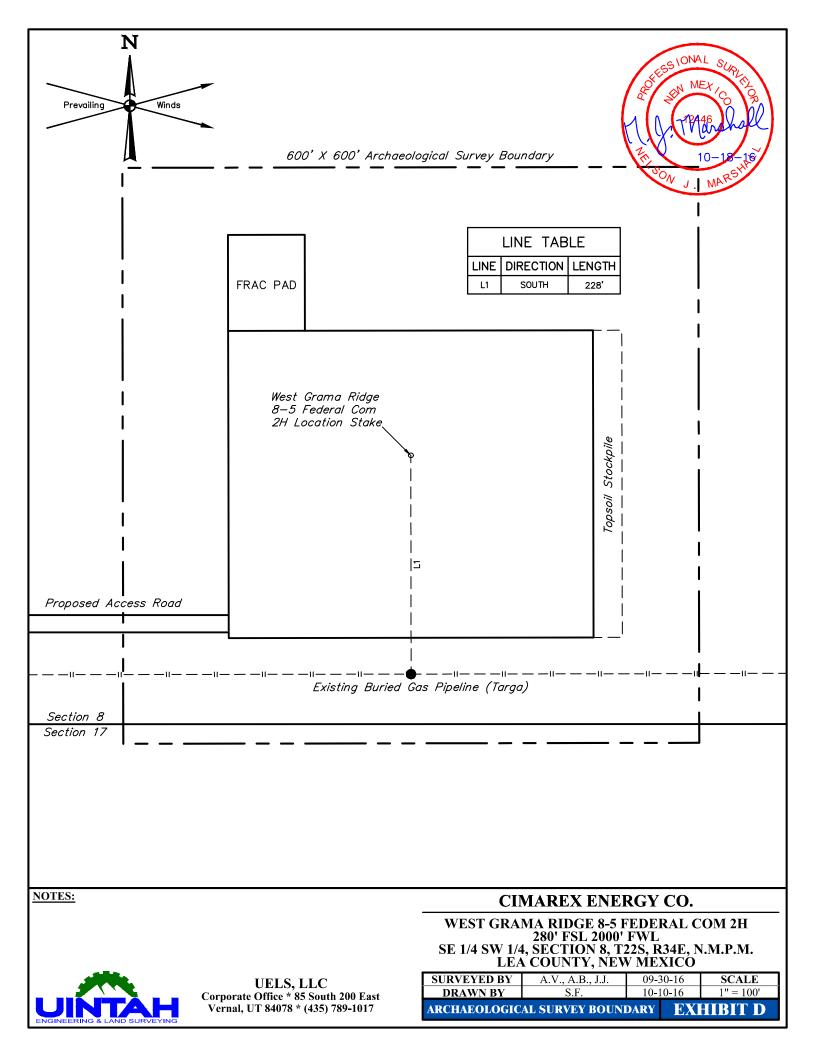


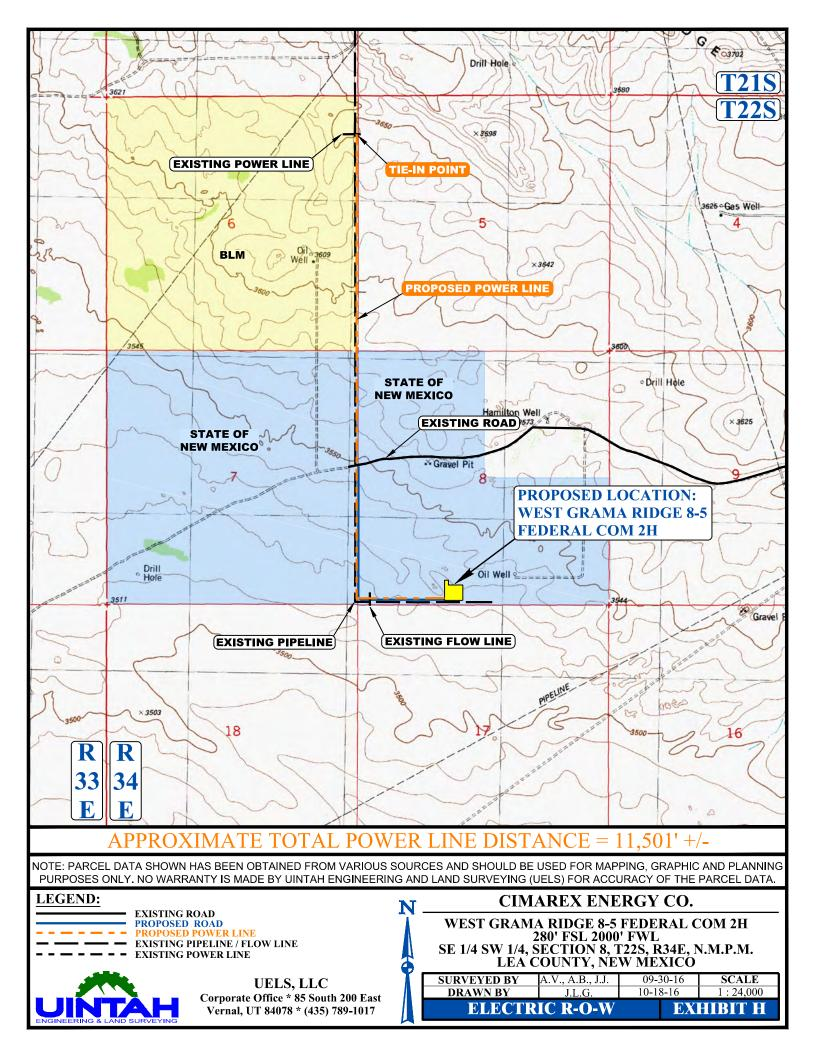
UELS, LLC Corporate Office \* 85 South 200 East Vernal, UT 84078 \* (435) 789-1017 **CIMAREX ENERGY CO.** 

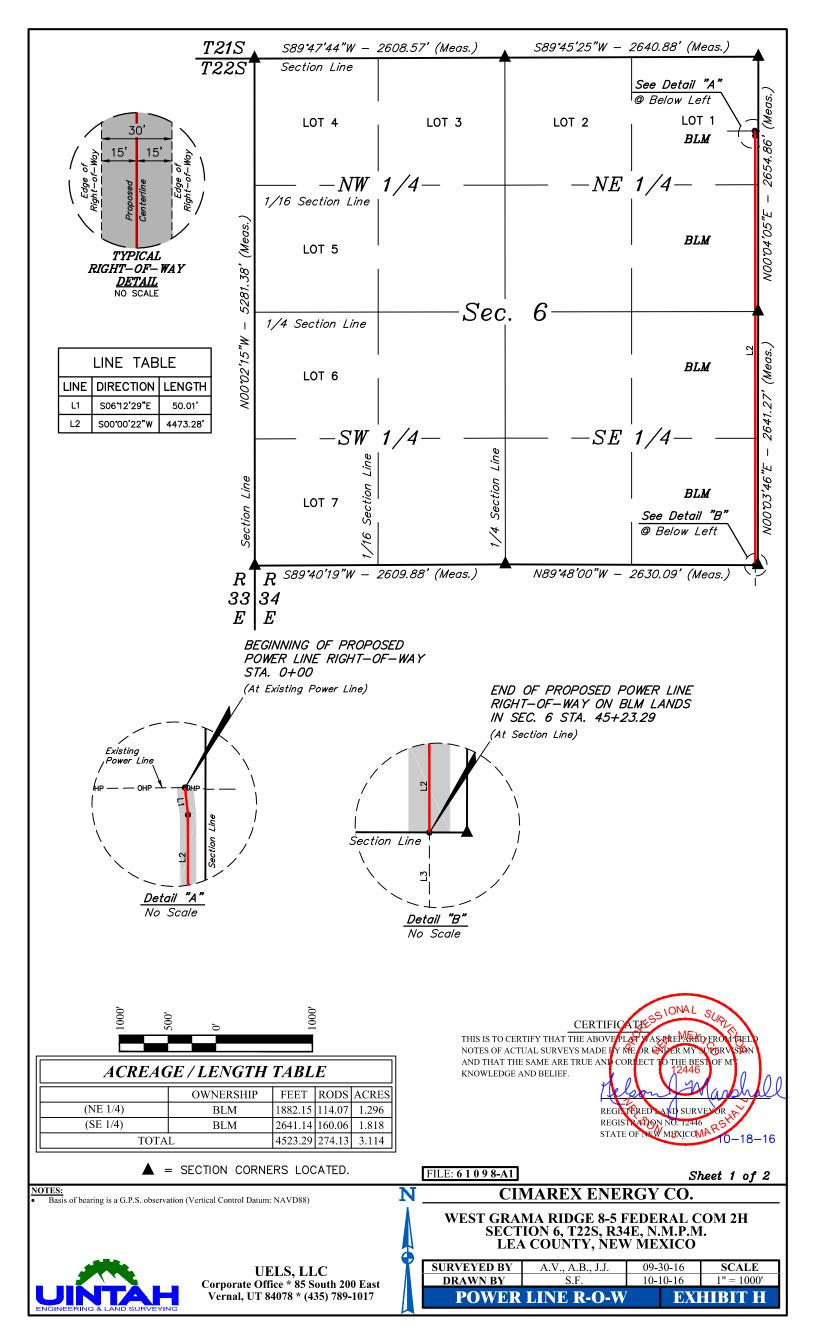
WEST GRAMA RIDGE 8-5 FEDERAL COM 2H 280' FSL 2000' FWL SE 1/4 SW 1/4, SECTION 8, T22S, R34E, N.M.P.M. LEA COUNTY, NEW MEXICO

SURVEYED BYA.V., A.B., J.J.09-30-16SCALEDRAWN BYS.F.10-10-16AS SHOWNTYPICAL CROSS SECTIONSEXHIBIT D









# POWER LINE RIGHT-OF-WAY DESCRIPTION ON BLM LANDS

A 30' WIDE RIGHT-OF-WAY 15' ON EACH SIDE OF THE FOLLOWING DESCRIBED CENTERLINE.

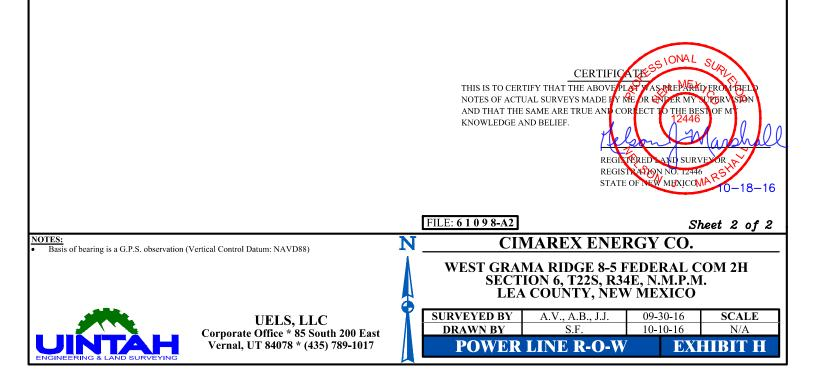
BEGINNING AT A POINT IN LOT 1 OF SECTION 6, T22S, R34E, N.M.P.M., WHICH BEARS S02'48'57"W 773.97' FROM THE NORTHEAST CORNER OF SAID SECTION 6, THENCE S06'12'29"E 50.01'; THENCE S00'00'22"W 4473.28' TO A POINT ON THE SOUTH LINE OF THE SE 1/4 SE 1/4 OF SAID SECTION 6, WHICH BEARS N89'48'00"W 27.06' FROM THE SOUTHEAST CORNER OF SAID SECTION 6. THE SIDE LINES OF SAID DESCRIBED RIGHT-OF-WAY BEING SHORTENED OR ELONGATED TO MEET THE GRANTOR'S PROPERTY LINES. BASIS OF BEARINGS IS A G.P.S. OBSERVATION. CONTAINS 3.114 ACRES MORE OR LESS.


BEGINNING OF POWER LINE STA. 0+00 BEARS S02'48'57"W 773.97' FROM THE NORTHEAST CORNER OF SECTION 6, T22S, R34E, N.M.P.M.

END OF POWER LINE ON BLM LANDS IN SEC. 6 STA. 45+23.29 BEARS N89\*48'00"W 27.06' FROM THE SOUTHEAST CORNER OF SECTION 6, T22S, R34E, N.M.P.M.

| WEST GRAMA RIDGE 8-5 FEDERAL COM 2H POWER LINE R-O-W |                          |                   |                    |  |  |
|--|--------------------------|-------------------|--------------------|--|--|
| SECTION CORNER                                       | SECTION CORNER DESC.     | LATITUDE (NAD 83) | LONGITUDE (NAD 83) |  |  |
| NW COR. SEC. 6, T22S, R34E                           | IRON PIPE WITH BRASS CAP | N 32°25'40.77"    | W 103°31'03.13"    |  |  |
| N1/4 COR. SEC. 6, T22S, R34E                         | IRON PIPE WITH BRASS CAP | N 32°25'40.84"    | W 103°30'32.70"    |  |  |
| NE COR. SEC. 6, T22S, R34E                           | IRON PIPE WITH BRASS CAP | N 32°25'40.93"    | W 103°30'01.90"    |  |  |
| E1/4 COR. SEC. 6, T22S, R34E                         | IRON PIPE WITH BRASS CAP | N 32°25'14.67"    | W 103°30'01.96"    |  |  |
| SE COR. SEC. 6, T22S, R34E                           | IRON PIPE WITH BRASS CAP | N 32°24'48.54"    | W 103°30'02.02"    |  |  |
| S1/4 COR. SEC. 6, T22S, R34E                         | IRON PIPE WITH BRASS CAP | N 32°24'48.65"    | W 103°30'32.69"    |  |  |
| SW COR. SEC. 6, T22S, R34E                           | IRON PIPE WITH BRASS CAP | N 32°24'48.52"    | W 103°31'03.13"    |  |  |

| WEST GRAMA RIDGE 8-5 FEDERAL COM 2H POWER LINE R-O-W |          |                   |                    |  |
|--|----------|-------------------|--------------------|--|
| NUMBER   | STATION  | LATITUDE (NAD 83) | LONGITUDE (NAD 83) |  |
| BEGIN  | 0+00     | N 32°25'33.29"    | W 103°30'02.35"    |  |
| 1  | 0+50.01  | N 32°25'32.79"    | W 103°30'02.29"    |  |
| END  | 45+23.29 | N 32°24'48.54"    | W 103°30'02.33"    |  |





# POWER LINE RIGHT-OF-WAY DESCRIPTION ON STATE OF NEW MEXICO LANDS

A 30' WIDE RIGHT-OF-WAY 15' ON EACH SIDE OF THE FOLLOWING DESCRIBED CENTERLINE.

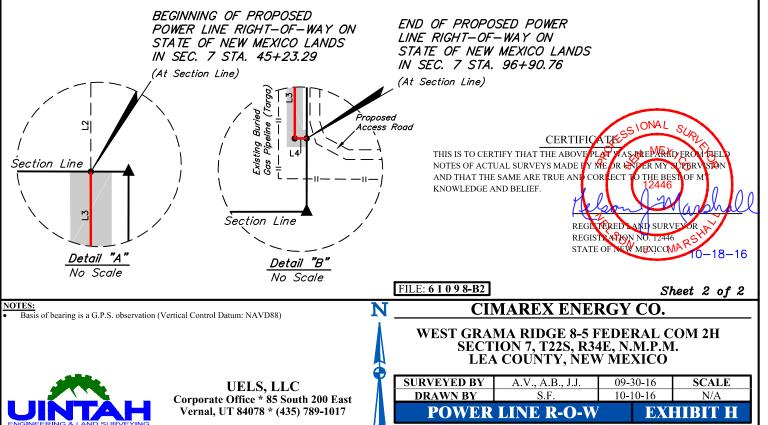
BEGINNING AT A POINT ON THE NORTH LINE OF THE NE 1/4 NE 1/4 OF SECTION 7, T22S, R34E, N.M.P.M., WHICH BEARS N89'48'00"W 27.06' FROM THE NORTHEAST CORNER OF SAID SECTION 7, THENCE S00'00'22"W 5145.50'; THENCE N89'59'06"E 21.97' TO A POINT ON THE EAST LINE OF THE SE 1/4 SE 1/4 OF SAID SECTION 7, WHICH BEARS N00'03'43"E 134.76' FROM THE SOUTHEAST CORNER OF SAID SECTION 7. THE SIDE LINES OF SAID DESCRIBED RIGHT-OF-WAY BEING SHORTENED OR ELONGATED TO MEET THE GRANTOR'S PROPERTY LINES. BASIS OF BEARINGS IS A G.P.S. OBSERVATION. CONTAINS 3.559 ACRES MORE OR LESS.

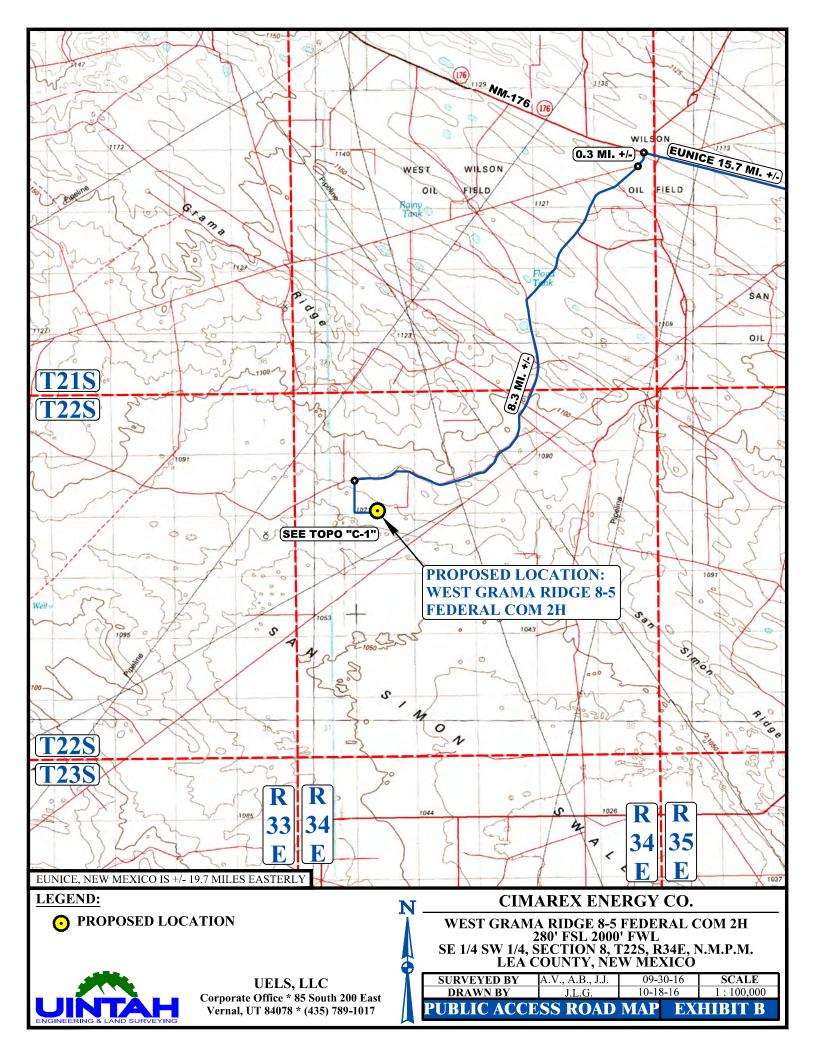
BEGINNING OF POWER LINE ON STATE OF NEW MEXICO LANDS IN SEC. 7 STA. 45+23.29 BEARS N89'48'00"W 27.06' FROM THE NORTHEAST CORNER OF SECTION 7, T22S, R34E, N.M.P.M.

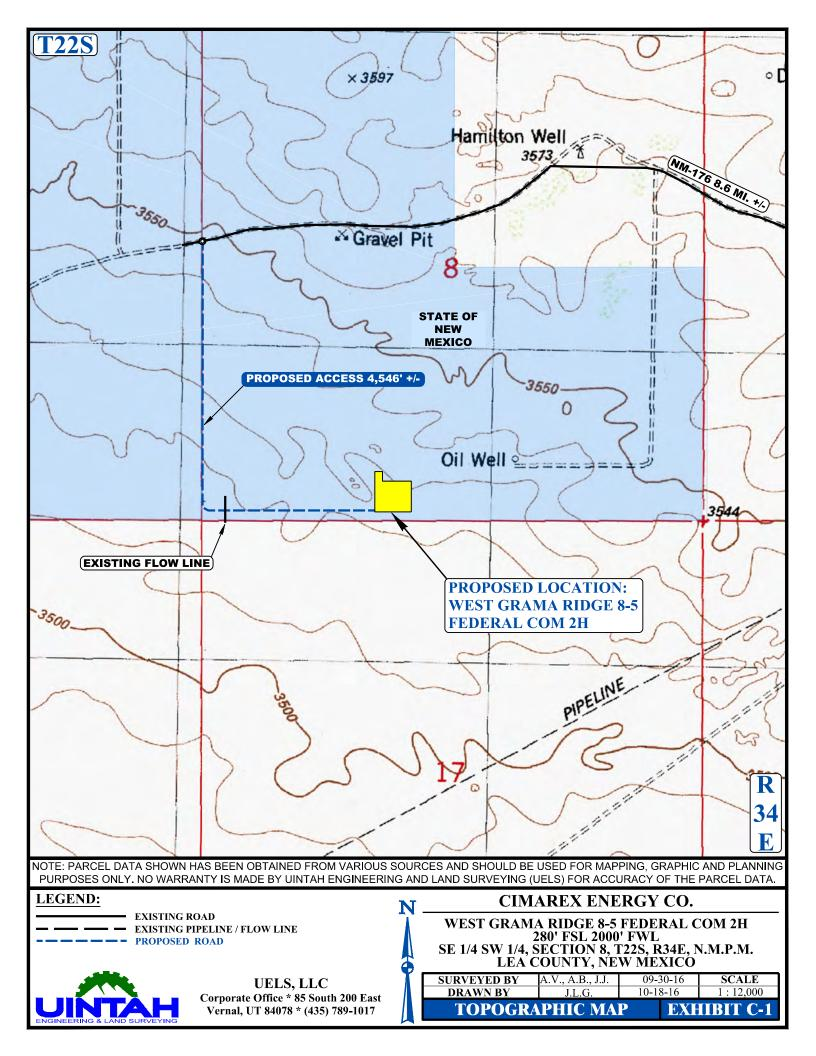
END OF POWER LINE ON STATE OF NEW MEXICO LANDS IN SEC. 7 STA. 96+90.76 BEARS NO0'03'43"E 134.76' FROM THE SOUTHEAST CORNER OF SECTION 7, T22S, R34E, N.M.P.M.

| WEST GRAMA RIDGE 8-5 FEDERAL COM 2H POWER LINE R-O-W |  |                   |                    |  |
|--|--|-------------------|--------------------|--|
| SECTION CORNER                                       | SECTION CORNER DESC.                   | LATITUDE (NAD 83) | LONGITUDE (NAD 83) |  |
| NW COR. SEC. 7, T22S, R34E                           | IRON PIPE WITH BRASS CAP               | N 32°24'48.52"    | W 103°31'03.13"    |  |
| N1/4 COR. SEC. 7, T22S, R34E                         | IRON PIPE WITH BRASS CAP               | N 32°24'48.65"    | W 103°30'32.69"    |  |
| NE COR. SEC. 7, T22S, R34E                           | IRON PIPE WITH BRASS CAP               | N 32°24'48.54"    | W 103°30'02.02"    |  |
| E1/4 COR. SEC. 7, T22S, R34E                         | IRON PIPE WITH BRASS CAP               | N 32°24'22.41"    | W 103°30'02.08"    |  |
| SE COR. SEC. 7, T22S, R34E                           | T-POST                                 | N 32°23'56.30"    | W 103°30'02.14"    |  |
| S1/4 COR. SEC. 7, T22S, R34E                         | T-POST                                 | N 32°23'56.27"    | W 103°30'32.92"    |  |
| SW COR. SEC. 7, T22S, R34E                           | RE-ESTABLISHED BY DOUBLE<br>PROPORTION | N 32°23'56.26"    | W 103°31'03.11"    |  |

| WEST GRAMA RIDGE 8-5 FEDERAL COM 2H POWER LINE R-O-W |          |                   |                    |  |
|--|----------|-------------------|--------------------|--|
| NUMBER   | STATION  | LATITUDE (NAD 83) | LONGITUDE (NAD 83) |  |
| BEGIN  | 45+23.29 | N 32°24'48.54"    | W 103°30'02.33"    |  |
| 1  | 96+68.79 | N 32°23'57.63"    | W 103°30'02.39"    |  |
| END  | 96+90.76 | N 32°23'57.63"    | W 103°30'02.13"    |  |







BEGINNING AT THE INTERSECTION OF NM-176 AND AN EXISTING ROAD TO THE SOUTH (LOCATED IN SECTION 13, T21N, R36E, N.M.P.M.) PROCEED IN A SOUTHERLY DIRECTION APPROXIMATELY 0.3 MILES TO THE JUNCTION OF THIS ROAD AND AN EXISTING ROAD TO THE SOUTHWEST; TURN RIGHT AND PROCEED IN A SOUTHWESTERLY DIRECTION APPROXIMATELY 8.3 MILES TO THE BEGINNING OF THE PROPOSED ACCESS ROAD TO THE SOUTH; FOLLOW ROAD FLAGS IN Α SOUTHERLY, THEN EASTERLY DIRECTION APPROXIMATELY 4,546' TO THE PROPOSED LOCATION.

TOTAL DISTANCE FROM THE INTERSECTION OF NM-176 AND AN EXISTING ROAD TO THE SOUTH (LOCATED IN SECTION 13, T21N, R36E, N.M.P.M.) TO THE PROPOSED WELL LOCATION IS APPROXIMATELY 9.5 MILES.

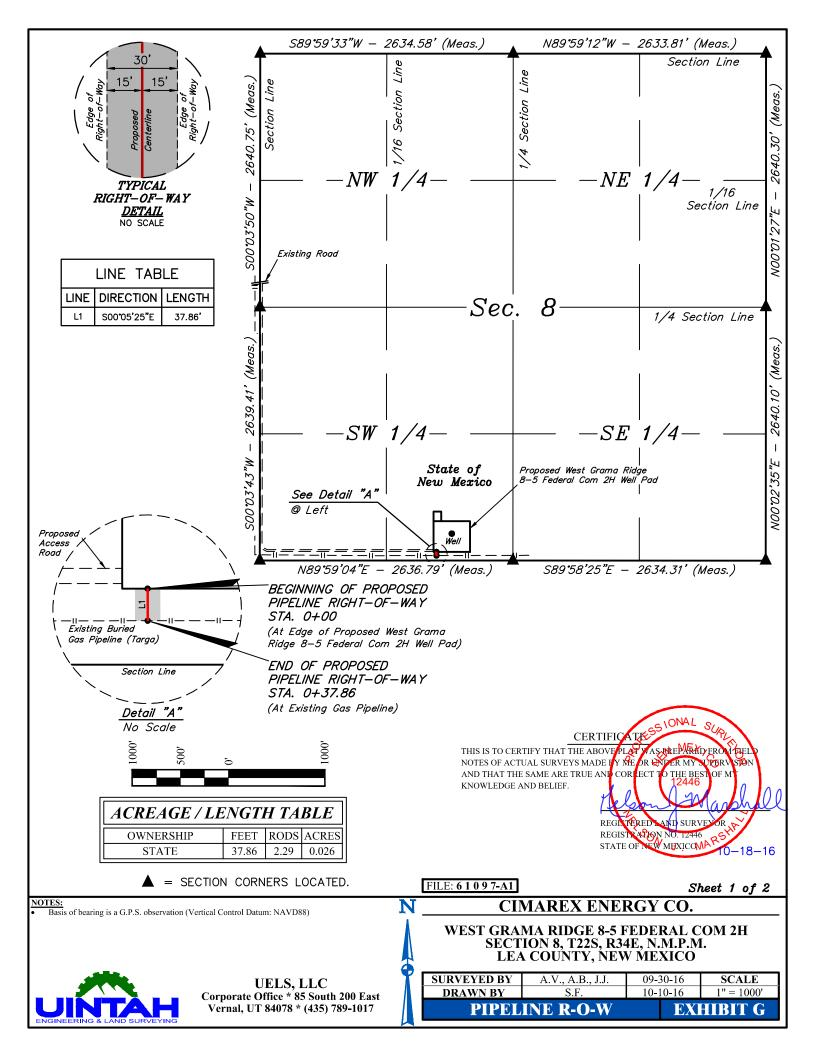
#### **CIMAREX ENERGY CO.**

WEST GRAMA RIDGE 8-5 FEDERAL COM 2H 280' FSL 2000' FWL SE 1/4 SW 1/4, SECTION 8, T22S, R34E, N.M.P.M. LEA COUNTY, NEW MEXICO SURVEYED BY A.V., A.B., J.J. 09-30-16 **DRAWN BY** 



**UELS, LLC Corporate Office \* 85 South 200 East** Vernal, UT 84078 \* (435) 789-1017

10-18-16 J.L.G. **ROAD DESCRIPTION** EXHIBIT



# PIPELINE RIGHT-OF-WAY DESCRIPTION ON STATE OF NEW MEXICO LANDS

A 30' WIDE RIGHT-OF-WAY 15' ON EACH SIDE OF THE FOLLOWING DESCRIBED CENTERLINE.

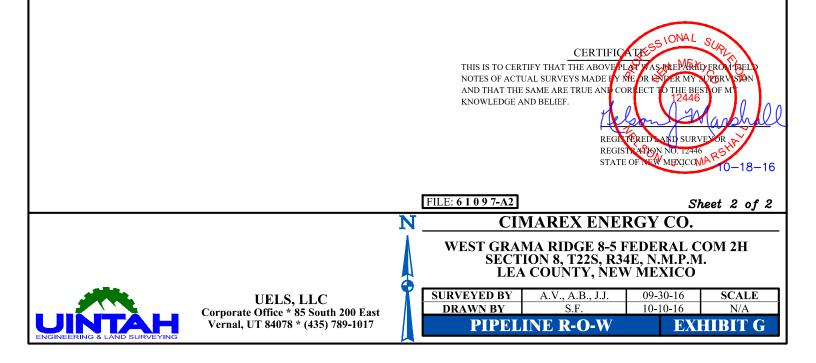
BEGINNING AT A POINT IN THE SE 1/4 SW 1/4 OF SECTION 8, T22S, R34E, N.M.P.M., WHICH BEARS N83'34'56"W 801.20' FROM THE SOUTH 1/4 CORNER OF SAID SECTION 8, THENCE SO0'05'25"E 37.86' TO A POINT IN THE SE 1/4 SW 1/4 OF SAID SECTION 8, WHICH BEARS N86'17'04"W 797.80' FROM THE SOUTH 1/4 CORNER OF SAID SECTION 8. THE SIDE LINES OF SAID DESCRIBED RIGHT-OF-WAY BEING SHORTENED OR ELONGATED TO MEET THE GRANTOR'S PROPERTY LINES. BASIS OF BEARINGS IS A G.P.S. OBSERVATION. CONTAINS 0.026 ACRES MORE OR LESS.

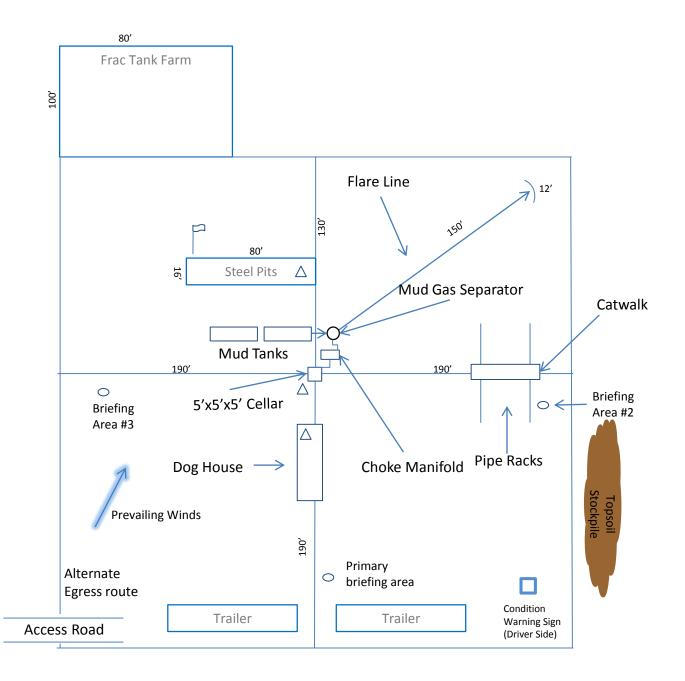
BEGINNING OF PIPELINE STA. 0+00 BEARS N83°34'56"W 801.20' FROM THE SOUTH 1/4 CORNER OF SECTION 8, T22S, R34E, N.M.P.M.

END OF PIPELINE STA. 0+37.86 BEARS N86'17'04"W 797.80' FROM THE SOUTH 1/4 CORNER OF SECTION 8, T22S, R34E, N.M.P.M.

| WEST GRAMA RIDGE 8-5 FEDERAL COM 2H PIPELINE R-O-W |                          |                   |                    |  |
|--|--------------------------|-------------------|--------------------|--|
| SECTION CORNER                                     | SECTION CORNER DESC.     | LATITUDE (NAD 83) | LONGITUDE (NAD 83) |  |
| NW COR. SEC. 8, T22S, R34E                         | IRON PIPE WITH BRASS CAP | N 32°24'48.54"    | W 103°30'02.02"    |  |
| N1/4 COR. SEC. 8, T22S, R34E                       | IRON PIPE                | N 32°24'48.52"    | W 103°29'31.29"    |  |
| NE COR. SEC. 8, T22S, R34E                         | IRON PIPE WITH BRASS CAP | N 32°24'48.49"    | W 103°29'00.57"    |  |
| E1/4 COR. SEC. 8, T22S, R34E                       | IRON PIPE WITH BRASS CAP | N 32°24'22.37"    | W 103°29'00.62"    |  |
| SE COR. SEC. 8, T22S, R34E                         | IRON PIPE WITH BRASS CAP | N 32°23'56.25"    | W 103°29'00.67"    |  |
| S1/4 COR. SEC. 8, T22S, R34E                       | IRON PIPE WITH BRASS CAP | N 32°23'56.28"    | W 103°29'31.39"    |  |
| SW COR. SEC. 8, T22S, R34E                         | T-POST                   | N 32°23'56.30"    | W 103°30'02.14"    |  |
| W1/4 COR. SEC. 8, T22S, R34E                       | IRON PIPE WITH BRASS CAP | N 32°24'22.41"    | W 103°30'02.08"    |  |

| WEST GRAMA RIDGE 8-5 FEDERAL COM 2H PIPELINE R-O-W  |         |                |                 |  |
|---|---------|----------------|-----------------|--|
| NUMBER STATION LATITUDE (NAD 83) LONGITUDE (NAD 83) |         |                |                 |  |
| BEGIN   | 0+00    | N 32°23'57.18" | W 103°29'40.67" |  |
| END   | 0+37.86 | N 32°23'56.80" | W 103°29'40.67" |  |





Ν

 Wind Direction Indicators (wind sock or streamers)

H2S Monitors

Exhibit D-1 – Rig Diagram West Grama Ridge 8-5 Federal Com 2H Cimarex Energy Co. 8-22S-34E Lea County, NM

Briefing Areas

Tr

| United States Department of the Interior<br>Bureau of Land Management                       | Receipt |         |
|---|---------|---------|
| CARLSBAD FIELD OFFICE<br>620 E. GREENE<br>CARLSBAD, NM 88220 -6292<br>Phone: (575) 234-5972 | No:     | 3677543 |
| Transaction #: 3781933<br>Date of Transaction: 10/14/2016                                   |         | j.      |
| CUSTOMER:   |         |         |
|   |         |         |

CIMAREX ENERGY CO 202 S CHEYENNE AVE STE 1000 TULSA, OK 74103-3001 US

| LINE<br># | QTY | DESCRIPTION  | REMARKS                            | UNI<br>PRIC |    | TOTAL    |
|-----------|-----|--|------------------------------------|-------------|----|----------|
| 1         |     | OIL & GAS / APPLICATION FOR<br>PERMIT TO DRILL (APD) / APD FEE | WEST GRAMA RIDGE<br>8 5 FEDERAL 2H | 9610.00     |    | 9610.00  |
| TOTAL:    |     |  |                                    |             | \$ | 9,610.00 |

|   |           | PAYMENT INFORMATION  |                 |            |
|---|-----------|--|-----------------|------------|
| 1 | AMOUNT:   | 9610.00  | POSTMARKED: N/A |            |
|   | TYPE:     | CHECK  | RECEIVED:       | 10/14/2016 |
|   | CHECK NO: | 1685072  |                 |            |
|   | NAME:     | CIMAREX ENERGY CO<br>202 S CHEYENNE AVE STE 1000<br>TULSA OK 74103-3001 US |                 |            |

### REMARKS

This receipt was generated by the automated BLM Collections and Billing System and is a paper representation of a portion of the official electronic record contained therein.