Form 3160-5 (June 2015)

## UNITED STATES DEPARTMENT OF THE INTERIOR BUREAU OF LAND MANAGEMENT

MAR 0 9 202

FORM APPROVED OMB NO. 1004-0137

Expires: January 31, 2018

## 5. Lease Serial No. SUNDRY NOTICES AND REPORTS ON WELLS AND DEPARTMENTMENT 12941

abandoned we	6. If Indian, Allotte	e or Tribe Name				
SUBMIT IN	7. If Unit or CA/Ag	reement, Name and/or No.				
Type of Well		8. Well Name and No. COBBER 21-33 FED COM 8H				
Name of Operator     DEVON ENERGY PRODUCT	Contact: TON CONTRAM: Rebecca.D	REBECCA DEAL Deal@dvn.com	9. API Well No. 30-025-46900	-00-X1		
3a. Address 333 WEST SHERIDAN AVEN OKLAHOMA CITY, OK 73102		3b. Phone No. (include area code) Ph: 405-228-8429	10. Field and Pool of WC-025 G09	or Exploratory Area S263619C-WOLFCAMP		
<ol> <li>Location of Well (Footage, Sec., T Sec 21 T26S R34E NENE 38: 32.035137 N Lat, 103.467972</li> </ol>	3FNL 520FEL	OCD - HOBBS 03/30/2020 RECEIVED	11. County or Parisi			
12. CHECK THE A	PPROPRIATE BOX(ES)	TO INDICATE NATURE OF	F NOTICE, REPORT, OR O	THER DATA		
TYPE OF SUBMISSION	TYPE OF ACTION					
<ul><li>☑ Notice of Intent</li><li>☐ Subsequent Report</li><li>☐ Final Abandonment Notice</li></ul>	☐ Acidize ☐ Alter Casing ☐ Casing Repair ☐ Change Plans ☐ Convert to Injection	☐ Deepen ☐ Hydraulic Fracturing ☐ New Construction ☐ Plug and Abandon ☐ Plug Back	☐ Production (Start/Resume) ☐ Reclamation ☐ Recomplete ☐ Temporarily Abandon ☐ Water Disposal	□ Water Shut-Off □ Well Integrity ☑ Other Change to Original A PD		
13. Describe Proposed or Completed Ope If the proposal is to deepen directions Attach the Bond under which the wor following completion of the involved testing has been completed. Final Abdetermined that the site is ready for fit Devon Energy Production Co.  BHL change from 2618 FNL &	retation: Clearly state all pertine ally or recomplete horizontally, k will be performed or provide operations. If the operation recondonment Notices must be fil and inspection.  L.P. respectfully request	nt details, including estimated starting give subsurface locations and measur the Bond No. on file with BLM/BIA. sults in a multiple completion or recorded only after all requirements, including the following changes to the	date of any proposed work and appred and true vertical depths of all per. Required subsequent reports must impletion in a new interval, a Form 3 ng reclamation, have been completed approved APD:	tinent markers and zones. be filed within 30 days 160-4 must be filed once		

TVD/MD change from 12,777'/20,398' to 12,777'/25,549'

Name change from Cobber 21-28 Fed 8H to Cobber 21-33 Fed Com 8H.

Please see attached revised C-102, drilling & directional plan.

NEW PROP-ID 327351

Carlsbad Field Office **Operator Copy** 

14. I hereby certify that the	ne foregoing is true and correct. Electronic Submission #504842 verifie For DEVON ENERGY PRODUCTI Committed to AFMSS for processing by PRI	ON COL	/IPAN, sent to the Hobbs	
Name (Printed/Typed)	REBECCA DEAL	Title	REGULATORY COMPLIANCE PROFESS	SI
Signature	(Electronic Submission)	Date	02/27/2020	2
	THIS SPACE FOR FEDERA	L OR	STATE OFFICE USE	*
_Approved By _LONG_V	0	TitleF	ETROLEUM ENGINEER	Date 03/02/2020
certify that the applicant hol	ny, are attached. Approval of this notice does not warrant or ds legal or equitable title to those rights in the subject lease licant to conduct operations thereon.	Office	Hobbs	
Title 18 U.S.C. Section 100	1 and Title 43 U.S.C. Section 1212, make it a crime for any pe	erson kno	wingly and willfully to make to any department or ag	ency of the United

States any false, fictitious or fraudulent statements or representations as to any matter within its jurisdiction.

## PECOS DISTRICT DRILLING CONDITIONS OF APPROVAL

**Devon Energy Production Company LP** OPERATOR'S NAME: NMNM112941 LEASE NO.: LOCATION: Section 21, T.26 S., R.34 E., NMPM COUNTY: Lea County, New Mexico Cobber 21-33 Fed Com 5H WELL NAME & NO.: SURFACE HOLE FOOTAGE: 234'/N & 1502'/W **BOTTOM HOLE FOOTAGE** 20'/S & 1010'/W WELL NAME & NO.: Cobber 21-33 Fed Com 7H SURFACE HOLE FOOTAGE: 216'/N & 1323'/E **BOTTOM HOLE FOOTAGE** 20'/S & 1980'/E WELL NAME & NO.: Cobber 21-33 Fed Com 8H 383'/N & 520'/E SURFACE HOLE FOOTAGE: **BOTTOM HOLE FOOTAGE** 20'/S & 1010'/E WELL NAME & NO.: Cobber 21-33 Fed Com 10H SURFACE HOLE FOOTAGE: 234'/N & 646'/W **BOTTOM HOLE FOOTAGE** 20'/S & 460'/W Cobber 21-33 Fed Com 13H WELL NAME & NO.: 216'/N & 1353'/E SURFACE HOLE FOOTAGE: BOTTOM HOLE FOOTAGE 20'/S & 2300'/E

COA

H2S	C Yes	© No	
Potash	None None	C Secretary	CR-111-P
Cave/Karst Potential	<b>©</b> Low	C Medium	C High
Cave/Karst Potential	Critical		
Variance	C None	E Flex Hose	C Other
Wellhead	Conventional	<b>☑</b> Multibowl	□ Both
Other	☐ 4 String Area	Capitan Reef	WIPP
Other	Fluid Filled	Cement Squeeze	Filot Hole
Special Requirements		₩ COM	Unit

#### All Previous COAs Still Apply

#### A. CASING

Intermediate casing must be kept fluid filled to meet BLM minimum collapse requirement.

- 1. The minimum required fill of cement behind the 8-5/8 inch intermediate casing is:
  - Cement to surface. If cement does not circulate see B.1.a, c-d above.

Operator has proposed to pump down 13-3/8" X 8-5/8" annulus. Operator must run a CBL from TD of the 8-5/8" casing to surface. Submit results to BLM.

Production casing must be kept fluid filled to meet BLM minimum collapse requirement.

- 2. The minimum required fill of cement behind the 5-1/2 inch production casing is:
  - Cement should tie-back at least 200 feet into previous casing string.
     Operator shall provide method of verification.
     Cement excess is less than 25%, more cement might be required.

#### **B. PRESSURE CONTROL**

- 1. Operator has proposed a multi-bowl wellhead assembly. This assembly will only be tested when installed on the surface casing. Minimum working pressure of the blowout preventer (BOP) and related equipment (BOPE) required for drilling below the surface casing shoe shall be 10,000 (10M) psi. Variance is approved to use a 5000 (5M) Annular which shall be tested to 5000 (5M) psi.
  - a. Wellhead shall be installed by manufacturer's representatives, submit documentation with subsequent sundry.
  - b. If the welding is performed by a third party, the manufacturer's representative shall monitor the temperature to verify that it does not exceed the maximum temperature of the seal.
  - c. Manufacturer representative shall install the test plug for the initial BOP test.
  - d. If the cement does not circulate and one inch operations would have been possible with a standard wellhead, the well head shall be cut off, cementing operations performed and another wellhead installed.
  - e. Whenever any seal subject to test pressure is broken, all the tests in OOGO2.III.A.2.i must be followed.

#### C. SPECIAL REQUIREMENT (S)

#### **Communitization Agreement**

- The operator will submit a Communitization Agreement to the Santa Fe Office, 301 Dinosaur Trail Santa Fe, New Mexico 87508, at least 90 days before the anticipated date of first production from a well subject to a spacing order issued by the New Mexico Oil Conservation Division. The Communitization Agreement will include the signatures of all working interest owners in all Federal and Indian leases subject to the Communitization Agreement (i.e., operating rights owners and lessees of record), or certification that the operator has obtained the written signatures of all such owners and will make those signatures available to the BLM immediately upon request.
- If the operator does not comply with this condition of approval, the BLM may take enforcement actions that include, but are not limited to, those specified in 43 CFR 3163.1.
- In addition, the well sign shall include the surface and bottom hole lease numbers. When the Communitization Agreement number is known, it shall also be on the sign.

## **GENERAL REQUIREMENTS**

The BLM is to be notified in advance for a representative to witness:

- a. Spudding well (minimum of 24 hours)
- b. Setting and/or Cementing of all casing strings (minimum of 4 hours)
- c. BOPE tests (minimum of 4 hours)
  - Eddy County
    Call the Carlsbad Field Office, 620 East Greene St., Carlsbad, NM 88220, (575) 361-2822
  - ∠ Lea County
     Call the Hobbs Field Station, 414 West Taylor, Hobbs NM 88240, (575)
     393-3612
- 1. Unless the production casing has been run and cemented or the well has been properly plugged, the drilling rig shall not be removed from over the hole without prior approval.
  - a. In the event the operator has proposed to drill multiple wells utilizing a skid/walking rig. Operator shall secure the wellbore on the current well, after installing and testing the wellhead, by installing a blind flange of like pressure rating to the wellhead and a pressure gauge that can be monitored while drilling is performed on the other well(s).
  - b. When the operator proposes to set surface casing with Spudder Rig
    - Notify the BLM when moving in and removing the Spudder Rig.
    - Notify the BLM when moving in the 2<sup>nd</sup> Rig. Rig to be moved in within 90 days of notification that Spudder Rig has left the location.
    - BOP/BOPE test to be conducted per Onshore Oil and Gas Order No. 2 as soon as 2nd Rig is rigged up on well.
- 2. Floor controls are required for 3M or Greater systems. These controls will be on the rig floor, unobstructed, readily accessible to the driller and will be operational at all times during drilling and/or completion activities. Rig floor is defined as the area immediately around the rotary table; the area immediately above the substructure on which the draw works are located, this does not include the dog house or stairway area.
- 3. The record of the drilling rate along with the GR/N well log run from TD to surface (horizontal well vertical portion of hole) shall be submitted to the BLM office as well as all other logs run on the borehole 30 days from completion. If available, a digital copy of the logs is to be submitted in addition to the paper copies. The Rustler top and top and bottom of Salt are to be recorded on the Completion Report.

#### A. CASING

- 1. Changes to the approved APD casing program need prior approval if the items substituted are of lesser grade or different casing size or are Non-API. The Operator can exchange the components of the proposal with that of superior strength (i.e. changing from J-55 to N-80, or from 36# to 40#). Changes to the approved cement program need prior approval if the altered cement plan has less volume or strength or if the changes are substantial (i.e. Multistage tool, ECP, etc.). The initial wellhead installed on the well will remain on the well with spools used as needed.
- 2. Wait on cement (WOC) for Potash Areas: After cementing but before commencing any tests, the casing string shall stand cemented under pressure until both of the following conditions have been met: 1) cement reaches a minimum compressive strength of 500 psi for all cement blends, 2) until cement has been in place at least 24 hours. WOC time will be recorded in the driller's log. The casing intergrity test can be done (prior to the cement setting up) immediately after bumping the plug.
- 3. Wait on cement (WOC) for Water Basin: After cementing but before commencing any tests, the casing string shall stand cemented under pressure until both of the following conditions have been met: 1) cement reaches a minimum compressive strength of 500 psi at the shoe, 2) until cement has been in place at least 8 hours. WOC time will be recorded in the driller's log. See individual casing strings for details regarding lead cement slurry requirements. The casing intergrity test can be done (prior to the cement setting up) immediately after bumping the plug.
- 4. Provide compressive strengths including hours to reach required 500 pounds compressive strength prior to cementing each casing string. Have well specific cement details onsite prior to pumping the cement for each casing string.
- 5. No pea gravel permitted for remedial or fall back remedial without prior authorization from the BLM engineer.
- 6. On that portion of any well approved for a 5M BOPE system or greater, a pressure integrity test of each casing shoe shall be performed. Formation at the shoe shall be tested to a minimum of the mud weight equivalent anticipated to control the formation pressure to the next casing depth or at total depth of the well. This test shall be performed before drilling more than 20 feet of new hole.
- 7. If hardband drill pipe is rotated inside casing, returns will be monitored for metal. If metal is found in samples, drill pipe will be pulled and rubber protectors which have a larger diameter than the tool joints of the drill pipe will be installed prior to continuing drilling operations.
- 8. Whenever a casing string is cemented in the R-111-P potash area, the NMOCD requirements shall be followed.
- B. PRESSURE CONTROL

- All blowout preventer (BOP) and related equipment (BOPE) shall comply with well control requirements as described in Onshore Oil and Gas Order No. 2 and API RP 53 Sec. 17.
- 2. If a variance is approved for a flexible hose to be installed from the BOP to the choke manifold, the following requirements apply: The flex line must meet the requirements of API 16C. Check condition of flexible line from BOP to choke manifold, replace if exterior is damaged or if line fails test. Line to be as straight as possible with no hard bends and is to be anchored according to Manufacturer's requirements. The flexible hose can be exchanged with a hose of equal size and equal or greater pressure rating. Anchor requirements, specification sheet and hydrostatic pressure test certification matching the hose in service, to be onsite for review. These documents shall be posted in the company man's trailer and on the rig floor.
- 3. 5M or higher system requires an HCR valve, remote kill line and annular to match. The remote kill line is to be installed prior to testing the system and tested to stack pressure.
- 4. If the operator has proposed a multi-bowl wellhead assembly in the APD. The following requirements must be met:
  - a. Wellhead shall be installed by manufacturer's representatives, submit documentation with subsequent sundry.
  - b. If the welding is performed by a third party, the manufacturer's representative shall monitor the temperature to verify that it does not exceed the maximum temperature of the seal.
  - c. Manufacturer representative shall install the test plug for the initial BOP test.
  - d. Whenever any seal subject to test pressure is broken, all the tests in OOGO2.III.A.2.i must be followed.
  - e. If the cement does not circulate and one inch operations would have been possible with a standard wellhead, the well head shall be cut off, cementing operations performed and another wellhead installed.
- 5. The appropriate BLM office shall be notified a minimum of 4 hours in advance for a representative to witness the tests.
  - a. In a water basin, for all casing strings utilizing slips, these are to be set as soon as the crew and rig are ready and any fallback cement remediation has been done. The casing cut-off and BOP installation can be initiated four hours after installing the slips, which will be approximately six hours after bumping the plug. For those casing strings not using slips, the minimum wait time before cut-off is eight hours after bumping the plug. BOP/BOPE testing can begin after cut-off or once cement reaches 500 psi compressive strength (including lead when specified), whichever is greater. However, if the float does not

- hold, cut-off cannot be initiated until cement reaches 500 psi compressive strength (including lead when specified).
- b. In potash areas, for all casing strings utilizing slips, these are to be set as soon as the crew and rig are ready and any fallback cement remediation has been done. For all casing strings, casing cut-off and BOP installation can be initiated at twelve hours after bumping the plug. However, no tests shall commence until the cement has had a minimum of 24 hours setup time, except the casing pressure test can be initiated immediately after bumping the plug (only applies to single stage cement jobs).
- c. The tests shall be done by an independent service company utilizing a test plug not a cup or J-packer. The operator also has the option of utilizing an independent tester to test without a plug (i.e. against the casing) pursuant to Onshore Order 2 with the pressure not to exceed 70% of the burst rating for the casing. Any test against the casing must meet the WOC time for water basin (8 hours) or potash (24 hours) or 500 pounds compressive strength, whichever is greater, prior to initiating the test (see casing segment as lead cement may be critical item).
- d. The test shall be run on a 5000 psi chart for a 2-3M BOP/BOP, on a 10000 psi chart for a 5M BOP/BOPE and on a 15000 psi chart for a 10M BOP/BOPE. If a linear chart is used, it shall be a one hour chart. A circular chart shall have a maximum 2 hour clock. If a twelve hour or twenty-four hour chart is used, tester shall make a notation that it is run with a two hour clock.
- e. The results of the test shall be reported to the appropriate BLM office.
- f. All tests are required to be recorded on a calibrated test chart. A copy of the BOP/BOPE test chart and a copy of independent service company test will be submitted to the appropriate BLM office.
- g. The BOP/BOPE test shall include a low pressure test from 250 to 300 psi. The test will be held for a minimum of 10 minutes if test is done with a test plug and 30 minutes without a test plug. This test shall be performed prior to the test at full stack pressure.
- h. BOP/BOPE must be tested by an independent service company within 500 feet of the top of the Wolfcamp formation if the time between the setting of the intermediate casing and reaching this depth exceeds 20 days. This test does not exclude the test prior to drilling out the casing shoe as per Onshore Order No. 2.

#### Cobber 21-33 Fed Com 8H

#### 1. Geologic Formations

TVD of target	12777	Pilot hole depth	N/A
MD at TD:	25549	Deepest expected fresh water	

#### Basin

Formation	Depth (TVD) from KB	Water/Mineral Bearing/Target Zone?	Hazards*
Rustler	700		
Salt	1100	to the second se	
Base of Salt	5100		
Delaware	5350		
Bone Spring 1st	9650		
Bone Spring 2nd	11150		
Bone Spring 3rd	12250		
Wolfcamp	12650		
		4	

<sup>\*</sup>H2S, water flows, loss of circulation, abnormal pressures, etc.

#### Cobber 21-33 Fed Com 8H

2. Casing Program (Primary Design)

		Wt		100	Casing Interval		Casing Interval	
Hole Size	Csg. Size	(PPF)	Grade	Conn	From (MD)	To (MD)	From (TVD)	To (TVD)
17 1/2	13 3/8	48.0	H40	STC	0	725	0	725
9 7/8	8 5/8	32.0	P110	TLW	0	12250	0	12250
7 7/8	5 1/2	17.0	P110	BTC	0	25549	0	12777

of Filled

3. Cementing Program (Primary Design)

	1.
	DI
m	-

Casing	# Sks	тос	Wt.	Yld (ft3/sack)	Slurry Description
Surface	563	Surf	13.2	1.44	Lead: Class C Cement + additives
	483	Surf	9	3.27	Lead: Class C Cement + additives
Int 1	465	4000' above	13.2	1.44	Tail: Class H / C + additives
Int 1	As Needed	Surf	13.2	1.44	Squeeze Lead: Class C Cement + additives
Intermediate	483	Surf	9	3.27	Lead: Class C Cement + additives
Squeeze	465	4000' above	13.2	1.44	Tail: Class H / C + additives
D 1 4	117	10223	9.0	3.3	Lead: Class H /C + additives
Production	1764	12223	13.2	1.4	Tail: Class H / C + additives

C35010

Casing String	% Excess
Surface	50%
Intermediate 1	30%
Intermediate 1 (Two Stage)	25%
Prod	10%

All casing strings will be tested in accordance with Onshore Oil and Gas Order #2 IILB.1.h Must have table for continengcy casing.

4. Pressure Control Equipment (Three String Design)

BOP installed and tested before drilling which hole?	Size?	Min. Required WP	Т	ype	1	Tested to:																				
			An	nular	Х	50% of rated working pressure																				
Int 1	13-58"	5M	Blin	d Ram	X																					
IIIt I	13-36	J1V1	Pipe	e Ram		5M																				
			Doub	le Ram	X																					
			Other*																							
			Annul	lar (5M)	X	100% of rated working pressure																				
Production	13-5/8"	10M	Blind Ram		X																					
Froduction		, 101/1	101	TOW	TOW	TOW	, 101	TOW	1014	TOW	101	TOW	10101	1014	Pipe	e Ram										
			Double Ram		X																					
			Other*																							
			Annul	lar (5M)																						
			Blin	d Ram																						
			Pipe Ram																							
			Doub	le Ram																						
			Other*																							
A variance is requested for					attached for	schematic.																				
A variance is requested to	run a 5 M a	nnular on a	10M system	1																						

5. Mud Program (Three String Design)

Section	Туре	Weight (ppg)
Surface	FW Gel	8.5-9
Intermediate	DBE / Cut Brine	10-10.5
Production	OBM	10-10.5

Sufficient mud materials to maintain mud properties and meet minimum lost circulation and weight increase requirements will be kept on location at all times.

What will be used to monitor the loss or gain of fluid?	PVT/Pason/Visual Monitoring

6. Logging and Testing Procedures

Logging,	Coring and Testing					
	Will run GR/CNL from TD to surface (horizontal well - vertical portion of hole). Stated logs run will be in the					
X	Completion Report and shumitted to the BLM.					
	No logs are planned based on well control or offset log information.					
	Drill stem test? If yes, explain.					
	Coring? If yes, explain.					

Addition	al logs planned	Interval
	Resistivity	Int. shoe to KOP
	Density	Int. shoe to KOP
X	CBL	Production casing
X	Mud log	Intermediate shoe to TD
	PEX	

7. Drilling Conditions

Condition	Specfiy what type and where?
BH pressure at deepest TVD	6976
Abnormal temperature	No

Mitigation measure for abnormal conditions. Describe. Lost circulation material/sweeps/mud scavengers.

Hydrogren Sulfide (H2S) monitors will be installed prior to drilling out the surface shoe. If H2S is detected in concentrations greater than 100 ppm, the operator will comply with the provisions of Onshore Oil and Gas Order #6. If Hydrogen Sulfide is encountered measured values and formations will be provided to the BLM.

encountere	ed measured values and formations will be provided to the BLM.
N	H2S is present
Y	H2S plan attached.

#### 8. Other facets of operation

Is this a walking operation? Potentially

- 1 If operator elects, drilling rig will batch drill the surface holes and run/cement surface casing; walking the rig to next wells on the pad.
- 2 The drilling rig will then batch drill the intermediate sections and run/cement intermediate casing; the wellbore will be isolated with a blind flange and pressure gauge installed for monitoring the well before walking to the next well
- 3 The drilling rig will then batch drill the production hole sections on the wells with OBM, run/cement production casing, and install TA caps or tubing heads for completions.

NOTE: During batch operations the drilling rig will be moved from well to well however, it will not be removed

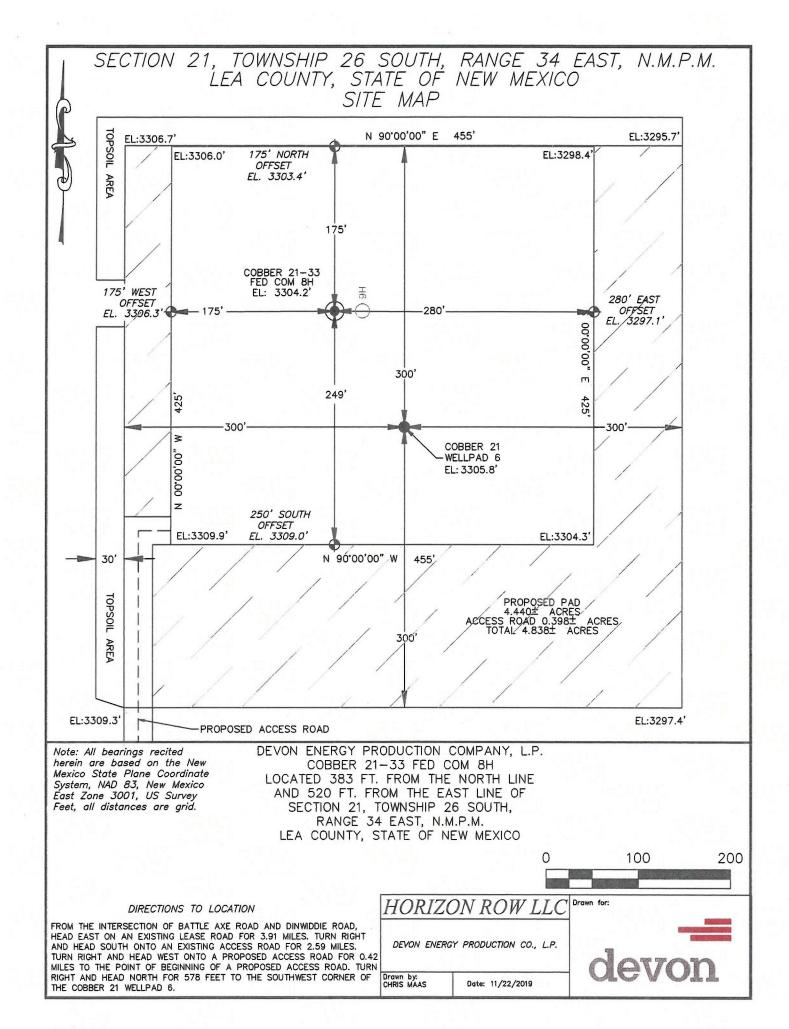
#### Cobber 21-33 Fed Com 8H

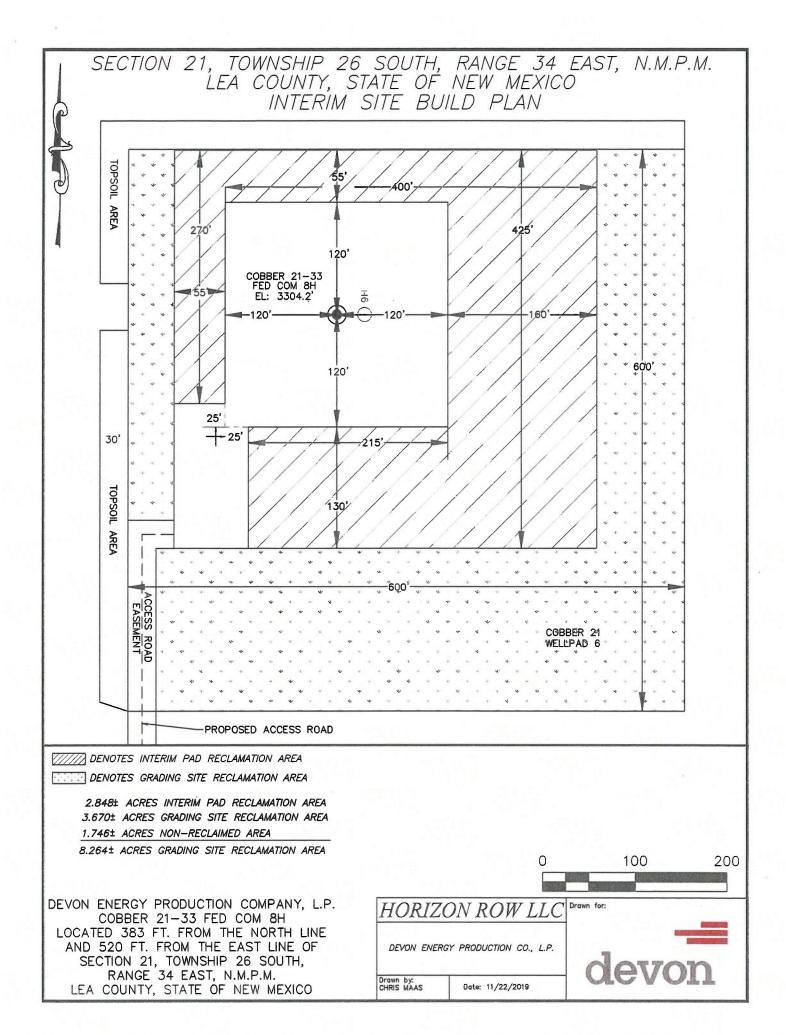
from the pad until all wells have production casing run/cemented.

#### Will be pre-setting casing? Potentially

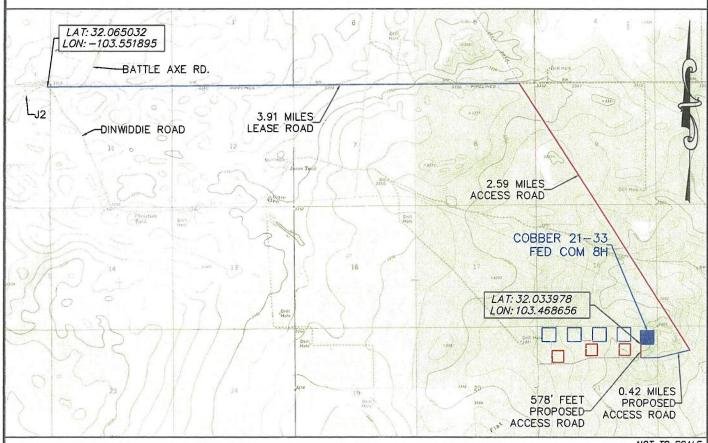
- 1 Spudder rig will move in and batch drill surface hole.
  - a. Rig will utilize fresh water based mud to drill surface hole to TD. Solids control will be handled entirely on a closed loop basis.,
- 2 After drilling the surface hole section, the spudder rig will run casing and cement following all of the applicable rules and regulations (OnShore Order 2, all COAs and NMOCD regulations).
- <sup>3</sup> The wellhead will be installed and tested once the surface casing is cut off and the WOC time has been reached.
- 4 A blind flange with the same pressure rating as the wellhead will be installed to seal the wellbore. Pressure will be monitored with a pressure gauge installed on the wellhead.
- 5 Spudder rig operations is expected to take 4-5 days per well on a multi-well pa.
- 6 The NMOCD will be contacted and notified 24 hours prior to commencing spudder rig operations.
- 7 Drilling operations will be performed with drilling rig. A that time an approved BOP stack will be nippled up and tested on the wellhead before drilling operations commences on each well.
  - a. The NMOCD will be contacted / notified 24 hours before the drilling rig moves back on to the pad with the pre-set surface casing.

Attachr	nents
X	Directional Plan
	Other, describe





## SECTION 21, TOWNSHIP 26 SOUTH, RANGE 34 EAST, N.M.P.M. LEA COUNTY, STATE OF NEW MEXICO VICINITY MAP



NOT TO SCALE

DEVON ENERGY PRODUCTION COMPANY, L.P. COBBER 21-33 FED COM 8H LOCATED 383 FT. FROM THE NORTH LINE AND 520 FT. FROM THE EAST LINE OF SECTION 21, TOWNSHIP 26 SOUTH, RANGE 34 EAST, N.M.P.M. LEA COUNTY, STATE OF NEW MEXICO

DIRECTIONS TO LOCATION
FROM THE INTERSECTION OF BATTLE AXE ROAD AND DINWIDDIE ROAD, HEAD EAST ON AN EXISTING LEASE ROAD FOR 3.91 MILES. TURN RIGHT AND HEAD SOUTH ONTO AN EXISTING ACCESS ROAD FOR 2.59 MILES. TURN RIGHT AND HEAD WEST ONTO A PROPOSED ACCESS ROAD FOR 0.42 MILES TO THE POINT OF BEGINNING OF A PROPOSED ACCESS ROAD. TURN RIGHT AND HEAD NORTH FOR 578 FEET TO THE SOUTHWEST CORNER OF THE COBBER 21 WELLPAD 6.

HORIZON ROW LLC

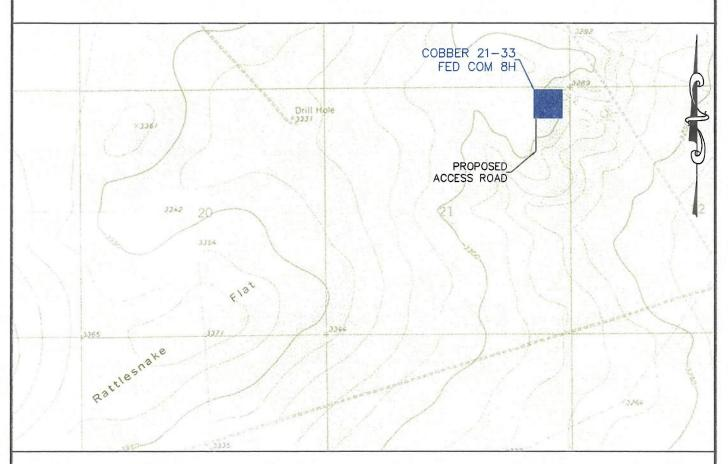
DEVON ENERGY PRODUCTION CO., L.P.

Drawn by: CHRIS MAAS

Date: 11/22/2019



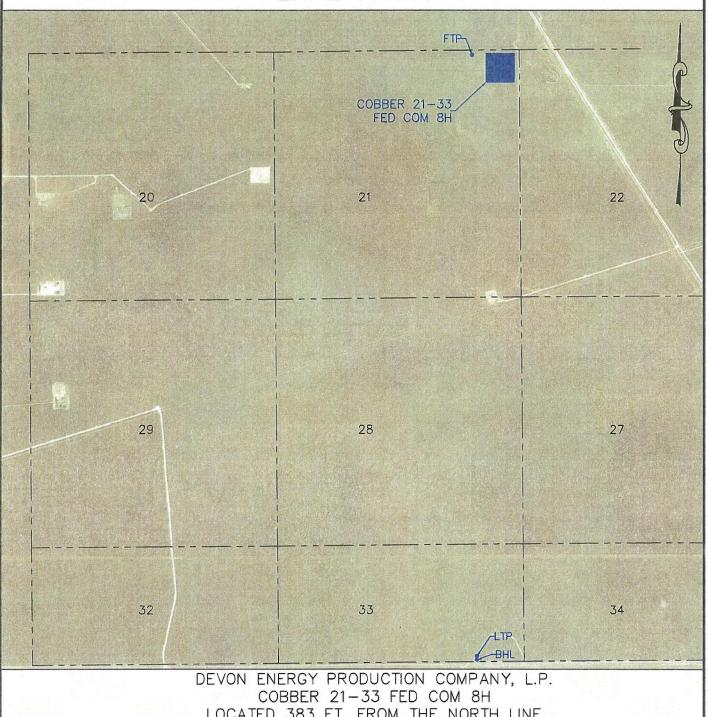
## SECTION 21, TOWNSHIP 26 SOUTH, RANGE 34 EAST, N.M.P.M. LEA COUNTY, STATE OF NEW MEXICO LOCATION VERIFICATION MAP



DEVON ENERGY PRODUCTION COMPANY, L.P. COBBER 21-33 FED COM 8H LOCATED 383 FT. FROM THE NORTH LINE AND 520 FT. FROM THE EAST LINE OF SECTION 21, TOWNSHIP 26 SOUTH, RANGE 34 EAST, N.M.P.M. LEA COUNTY, STATE OF NEW MEXICO



## SECTION 21, TOWNSHIP 26 SOUTH, RANGE 34 EAST, N.M.P.M. LEA COUNTY, STATE OF NEW MEXICO AERIAL PHOTO



DEVON ENERGY PRODUCTION COMPANY, L.P.
COBBER 21-33 FED COM 8H
LOCATED 383 FT. FROM THE NORTH LINE
AND 520 FT. FROM THE EAST LINE OF
SECTION 21, TOWNSHIP 26 SOUTH,
RANGE 34 EAST, N.M.P.M.
LEA COUNTY, STATE OF NEW MEXICO

HORIZON ROW LLC Drawn for:

DEVON ENERGY PRODUCTION CO., L.P.

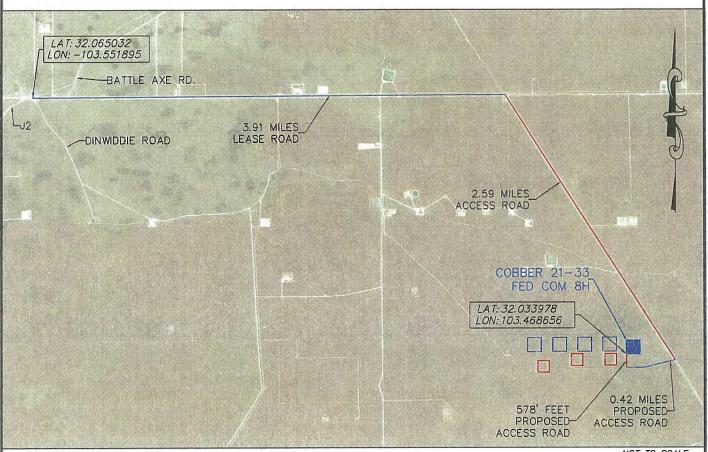
Drawn by: CHRIS MAAS

Date: 11/22/2019



0 2000 4000

# SECTION 21, TOWNSHIP 26 SOUTH, RANGE 34 EAST, N.M.P.M. LEA COUNTY, STATE OF NEW MEXICO AERIAL ACCESS ROUTE MAP



NOT TO SCALE

DEVON ENERGY PRODUCTION COMPANY, L.P. COBBER 21-33 FED COM 8H LOCATED 383 FT. FROM THE NORTH LINE AND 520 FT. FROM THE EAST LINE OF SECTION 21, TOWNSHIP 26 SOUTH, RANGE 34 EAST, N.M.P.M. LEA COUNTY, STATE OF NEW MEXICO

FROM THE INTERSECTION OF BATTLE AXE ROAD AND DINWIDDIE ROAD, HEAD EAST ON AN EXISTING LEASE ROAD FOR 3.91 MILES. TURN RIGHT AND HEAD SOUTH ONTO AN EXISTING ACCESS ROAD FOR 2.59 MILES. TURN RIGHT AND HEAD WEST ONTO A PROPOSED ACCESS ROAD FOR 0.42 MILES TO THE POINT OF BEGINNING OF A PROPOSED ACCESS ROAD. TURN RIGHT AND HEAD NORTH FOR 578 FEET TO THE SOUTHWEST CORNER OF THE COBBER 21 WELLPAD 6.

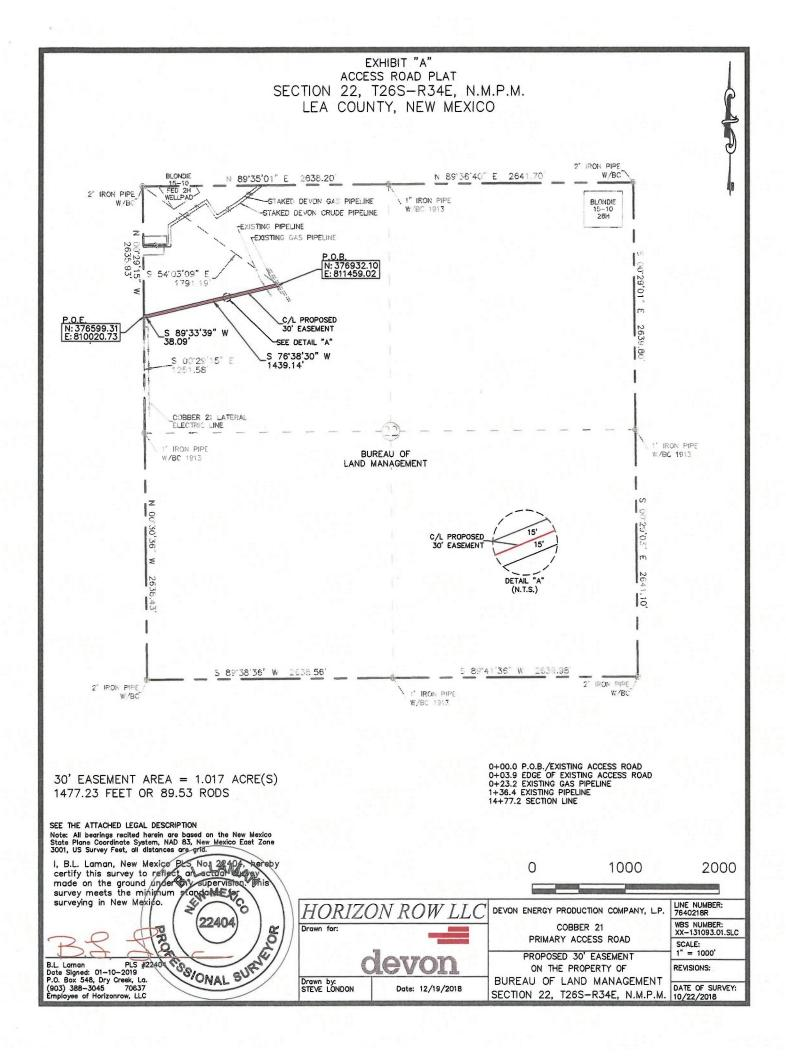
### HORIZON ROW LLC

DEVON ENERGY PRODUCTION CO., L.P.

Drawn by: CHRIS MAAS

Date: 11/22/2019





#### SECTION 22, T26S-R34E, N.M.P.M., LEA COUNTY, NEW MEXICO

#### ACCESS ROAD PLAT

#### LEGAL DESCRIPTION

#### FOR

#### DEVON ENERGY PRODUCTION COMPANY, L.P.

#### BUREAU OF LAND MANAGEMENT

#### 30' EASEMENT DESCRIPTION:

BEING an easement thirty (30) feet in width lying fifteen (15) feet on the right side and fifteen (15) feet on the left side of the survey centerline described below, being out of the northwest quarter (NW ¼) of Section 22, Township 26 South, Range 34 East, N.M.P.M., Lea County, New Mexico, and being out of a parcel of land owned by the Bureau of Land Management. Said centerline of easement being more particularly described as follows:

Commencing from a 2" iron pipe w/BC for the northwest corner of Section 22, T26S-R34E, N.M.P.M., Lea County, New Mexico;

Thence S 54°03'09" E a distance of 1791.19' to the **Point of Beginning** of this easement having coordinates of Northing=376932.10, Easting=811459.02 feet and continuing the following courses;

Thence S 76°38'30" W a distance of 1439.14' to an angle point;

Thence S 89°33'39" W a distance of 38.09' to the **Point of Ending** having coordinates of Northing=376599.31, Easting=810020.73 feet from said point a 1" iron pipe w/BC for the west quarter corner of Section 22, T26S-R34E bears S 00°29'15" E a distance of 1251.58', covering 1477.23' or 89.53 rods and having an area of 1.017 acres.

#### NOTES:

Bearings, distances and coordinates shown herein are based on New Mexico State Plane Coordinate System, NAD 83, East Zone 3001, US Survey Feet, all distances are grid.

I, B.L. Laman, New Mexico PLS No. 22404, hereby certify this survey to reflect an actual survey made on the ground under my supervision. This survey meets the minimum standards for surveying in New Mexico.

B.L. Laman

PLS 22404

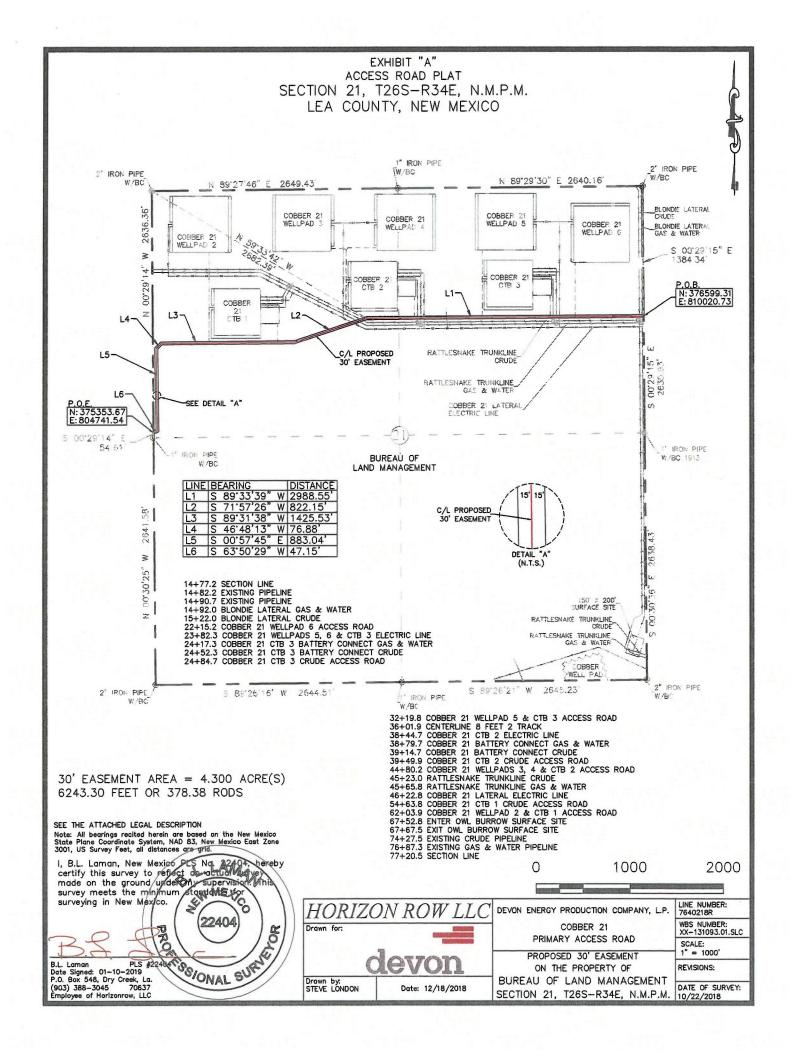
Date Signed: 01/10/2019

Horizon Row, LLC

P.O. Box 548, Dry Creek, La.

(903) 388-3045 70637

Employee of Horizon Row, LLC



#### SECTION 21, T26S-R34E, N.M.P.M., LEA COUNTY, NEW MEXICO

#### ACCESS ROAD PLAT

#### LEGAL DESCRIPTION

#### FOR

#### DEVON ENERGY PRODUCTION COMPANY, L.P.

#### BUREAU OF LAND MANAGEMENT

#### **30' EASEMENT DESCRIPTION:**

BEING an easement thirty (30) feet in width lying fifteen (15) feet on the right side and fifteen (15) feet on the left side of the survey centerline described below, being out of the northeast quarter (NE ¼) and the northwest quarter (NW ¼) of Section 21, Township 26 South, Range 34 East, N.M.P.M., Lea County, New Mexico, and being out of a parcel of land owned by the Bureau of Land Management. Said centerline of easement being more particularly described as follows:

Commencing from a 2" iron pipe w/BC for the northeast corner of Section 21, T26S-R34E, N.M.P.M., Lea County, New Mexico;

Thence S 00°29'15" E a distance of 1384.34' to the **Point of Beginning** of this easement having coordinates of Northing=376599.31, Easting=810020.73 feet and continuing the following courses;

Thence S 89°33'39" W a distance of 2988.55' to an angle point;

Thence S 71°57'26" W a distance of 822.15' to an angle point;

Thence S 89°31'38" W a distance of 1425.53' to an angle point;

Thence S 46°48'13" W a distance of 76.88' to an angle point;

Thence S 00°57'45" E a distance of 883.04' to an angle point;

Thence S 63°50'29" W a distance of 47.15' to the **Point of Ending** having coordinates of Northing=375353.67, Easting=804741.54 feet from said point a 1" iron pipe w/BC for the west quarter corner of Section 21, T26S-R34E bears S 00°29'14" E a distance of 54.61', covering **6243.30' or 378.38 rods** and having an area of **4.300 acres**.

#### NOTES:

Bearings, distances and coordinates shown herein are based on New Mexico State Plane Coordinate System, NAD 83, East Zone 3001, US Survey Feet, all distances are grid.

I, B.L. Laman, New Mexico PLS No. 22404, hereby certify this survey to reflect an actual survey made on the ground under my supervision. This survey meets the minimum standards for surveying in New Mexico.

B.L. Laman

PLS 22404

Date Signed: 01/10/2019

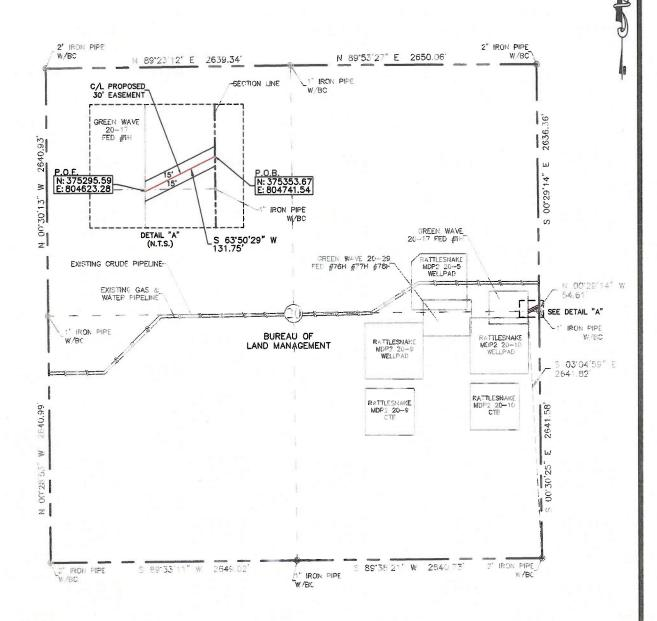
Horizon Row, LLC

P.O. Box 548, Dry Creek, La.

(903) 388-3045 70637

Employee of Horizon Row, LLC

#### EXHIBIT "A" ACCESS ROAD PLAT SECTION 20, T26S-R34E, N.M.P.M. LEA COUNTY, NEW MEXICO



77+20.5 SECTION LINE 78+52.3 P.O.E./GREEN WAVE 20-17 FED #1H

30' EASEMENT AREA = 0.091 ACRE(S) 131.75 FEET OR 7.98 RODS

SEE THE ATTACHED LEGAL DESCRIPTION

Note: All bearings recited herein are based on the New Mexico State Plane Coordinate System, NAD 83, New Mexico East Zone 3001, US Survey Feet, all distances are grid. i, B.L. Laman, New Mexico Pts Na 2200, hereby certify this survey to reflect the actual very made on the ground under the survey meets the minimum stand with the surveying in New Mexico. Stopposite tor PROTE B.L. Laman PLS #2244 TS TONAL SUR PLS #2544 TS TONAL SUR PLS \*2544 T

*HORIZON ROW* 

Drawn by: STEVE LONDON Date: 12/19/2018 DEVON ENERGY PRODUCTION COMPANY, L.P.

0

1000

COBBER 21 PRIMARY ACCESS ROAD PROPOSED 30' EASEMENT

ON THE PROPERTY OF BUREAU OF LAND MANAGEMENT SECTION 20, T26S-R34E, N.M.P.M. 10/22/2018

LINE NUMBER: 7640218R WBS NUMBER: XX-131093.01.SLC SCALE:

2000

1" = 1000' REVISIONS:

#### SECTION 20, T26S-R34E, N.M.P.M., LEA COUNTY, NEW MEXICO

#### ACCESS ROAD PLAT

#### LEGAL DESCRIPTION

#### **FOR**

#### DEVON ENERGY PRODUCTION COMPANY, L.P.

#### BUREAU OF LAND MANAGEMENT

#### 30' EASEMENT DESCRIPTION:

BEING an easement thirty (30) feet in width lying fifteen (15) feet on the right side and fifteen (15) feet on the left side of the survey centerline described below, being out of the northeast quarter (NE ¼) and the southeast quarter (SE 1/4) of Section 20, Township 26 South, Range 34 East, N.M.P.M., Lea County, New Mexico, and being out of a parcel of land owned by the Bureau of Land Management. Said centerline of easement being more particularly described as follows:

Commencing from a 1" iron pipe w/BC for the east quarter corner of Section 20, T26S-R34E, N.M.P.M., Lea County, New Mexico;

Thence N 00°29'14" W a distance of 54.61' to the Point of Beginning of this easement having coordinates of Northing=375353.67, Easting=804741.54 feet and continuing the following course;

Thence S 63°50'29" W a distance of 131.75' to the Point of Ending having coordinates of Northing=375295.59, Easting=804623.28 feet from said point a 2" iron pipe w/BC for the southeast corner of Section 20, T26S-R34E bears S 03°04'59" E a distance of 2641.82', covering 131.75' or 7.98 rods and having an area of 0.091 acres.

#### NOTES:

Bearings, distances and coordinates shown herein are based on New Mexico State Plane Coordinate System, NAD 83, East Zone 3001, US Survey Feet, all distances are grid.

I. B.L. Laman, New Mexico PLS No. 22404, hereby certify this survey to reflect an actual survey made on the ground under my supervision. This survey meets the minimum standards for surveying in New Mexico.

B.L. Laman

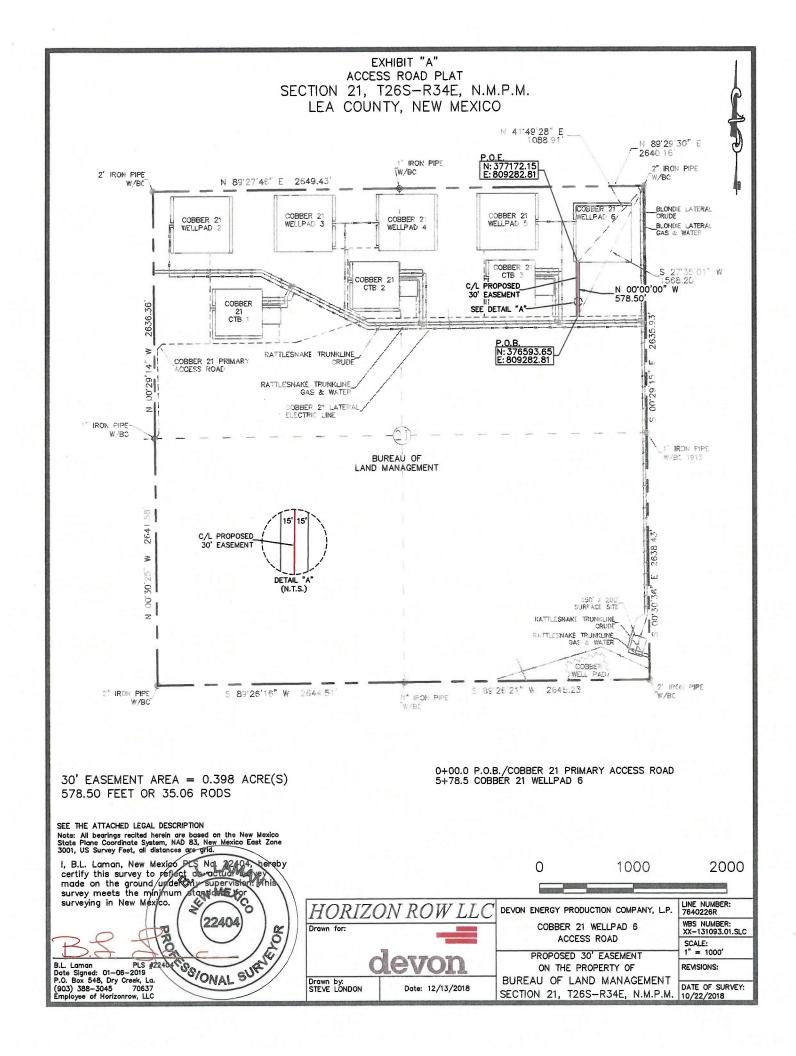
PLS 22404

Date Signed: 01/10/2019 Horizon Row, LLC

P.O. Box 548, Dry Creek, La.

(903) 388-3045 70637

Employee of Horizon Row, LLC



#### SECTION 21, T26S-R34E, N.M.P.M., LEA COUNTY, NEW MEXICO

#### ACCESS ROAD PLAT

#### LEGAL DESCRIPTION

#### **FOR**

#### DEVON ENERGY PRODUCTION COMPANY, L.P.

#### BUREAU OF LAND MANAGEMENT

#### 30' EASEMENT DESCRIPTION:

**BEING** an easement thirty (30) feet in width lying fifteen (15) feet on the right side and fifteen (15) feet on the left side of the survey centerline described below, being out of the northeast quarter (NE ¼) of Section 21, Township 26 South, Range 34 East, N.M.P.M., Lea County, New Mexico, and being out of a parcel of land owned by the Bureau of Land Management. Said centerline of easement being more particularly described as follows:

Commencing from a 2" iron pipe w/BC for the northeast corner of Section 21, T26S-R34E, N.M.P.M., Lea County, New Mexico;

Thence S 27°35'01" W a distance of 1568.20' to the **Point of Beginning** of this easement having coordinates of Northing=376593.65, Easting=809282.81 feet and continuing the following course;

Thence N 00°00'00" W a distance of 578.50' to the **Point of Ending** having coordinates of Northing=377172.15, Easting=809282.81 feet from said point a 2" iron pipe w/BC for the northeast corner of Section 21, T26S-R34E bears N 41°49'28" E a distance of 1088.91', covering **578.50' or 35.06 rods** and having an area of **0.398 acres**.

#### NOTES:

Bearings, distances and coordinates shown herein are based on New Mexico State Plane Coordinate System, NAD 83, East Zone 3001, US Survey Feet, all distances are grid.

I, B.L. Laman, New Mexico PLS No. 22404, hereby certify this survey to reflect an actual survey made on the ground under my supervision. This survey meets the minimum standards for surveying in New Mexico.

B.L. Laman

PLS 22404

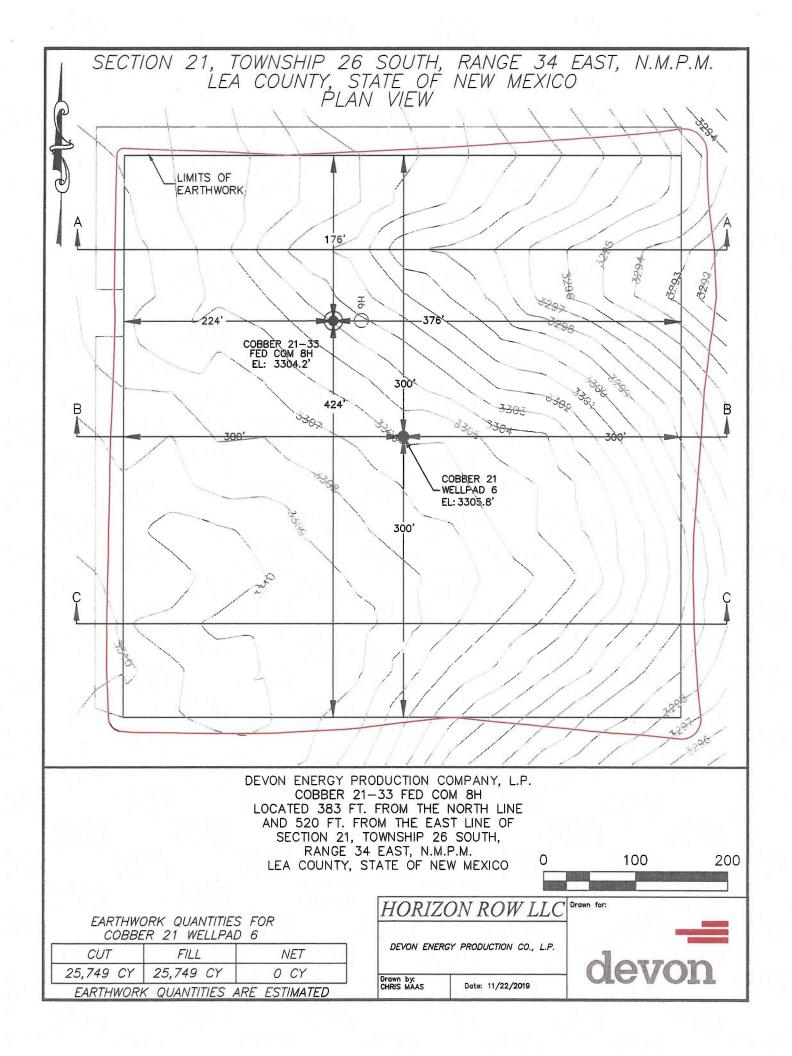
Date Signed: 01/06/2019

Horizon Row, LLC

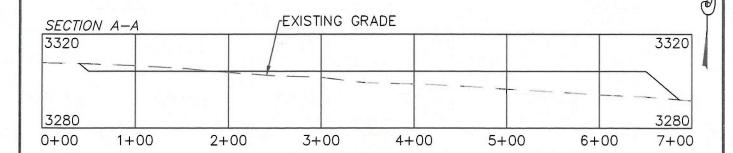
P.O. Box 548, Dry Creek, La.

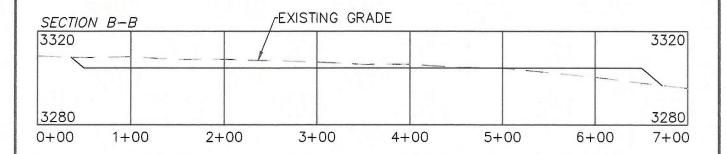
(903) 388-3045 70637

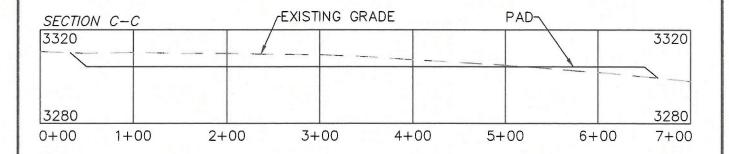
Employee of Horizon Row, LLC



### SECTION 21, TOWNSHIP 26 SOUTH, RANGE 34 EAST, N.M.P.M. LEA COUNTY, STATE OF NEW MEXICO CROSS SECTIONS







DEVON ENERGY PRODUCTION COMPANY, L.P. COBBER 21-33 FED COM 8H LOCATED 383 FT. FROM THE NORTH LINE AND 520 FT. FROM THE EAST LINE OF SECTION 21, TOWNSHIP 26 SOUTH, RANGE 34 EAST, N.M.P.M. LEA COUNTY, STATE OF NEW MEXICO

SCALE 1" = 100' HORIZONTAL SCALE 1" = 40' VERTICAL

## EARTHWORK QUANTITIES FOR COBBER 21 WELLPAD 6

100								
	CUT		FILL			٨	IET	
	25,749	CY	25,749	CY		0	CY	
-	EARTHV	VORK	QUANTI	TIES	ARE	EST	MATED	

DEVON ENERGY PRODUCTION CO., L.P.

HORIZON ROW LLC Drawn for:

Drawn by: CHRIS MAAS Date: 11/22/2019



## **WCDSC Permian NM**

Lea County (NAD83 New Mexico East) Sec 21-T26S-R34E Cobber 21-33 Fed Com 8H

Wellbore #1

Plan: Permit Plan 3

**Standard Planning Report - Geographic** 

05 February, 2020

Database:

EDM r5000.141\_Prod US

Company:

WCDSC Permian NM

Project:

Lea County (NAD83 New Mexico East)

Site: Well: Sec 21-T26S-R34E Cobber 21-33 Fed Com 8H

Wellbore: Design:

Wellbore #1 Permit Plan 3 Local Co-ordinate Reference:

TVD Reference: MD Reference:

North Reference: Survey Calculation Method: Well Cobber 21-33 Fed Com 8H

RKB @ 3329,20ft RKB @ 3329.20ft

Grid

Minimum Curvature

Project

Lea County (NAD83 New Mexico East)

Map System: Geo Datum: Map Zone:

US State Plane 1983 North American Datum 1983 New Mexico Eastern Zone

System Datum:

Mean Sea Level

Site

From:

Sec 21-T26S-R34E

Site Position:

Мар

Northing:

372,767.99 usft

Latitude:

32.021870

Easting: Slot Radius: 809,394.37 usft

Longitude:

-103.468410

Position Uncertainty:

0.00 ft

13-3/16"

Grid Convergence:

0.46°

Well Well Position Cobber 21-33 Fed Com 8H

+N/-S

+E/-W

0.00 ft Northing: 0.00 ft

377.596.00 usft 809,492,23 usft

Latitude: Longitude:

32,035138 -103.467969

**Position Uncertainty** 

0,50 ft

Easting: Wellhead Elevation:

**Ground Level:** 

3,304.20 ft

Wellbore

Wellbore #1

Permit Plan 3

Magnetics

**Model Name** 

Sample Date

Declination (°)

Dip Angle

Field Strength

(nT)

IGRF2015

9/18/2019

Phase:

6.65

59.88

47,606,14086691

Design

Audit Notes:

Version:

Depth From (TVD) Vertical Section:

(ft) 0.00 PROTOTYPE +N/-S (ft)

0.00

Tie On Depth: +E/-W (ft) 0.00

0.00

Direction (°) 181.73

Plan Survey Tool Program

Date 2/5/2020

Depth From (ft)

Depth To (ft)

Survey (Wellbore)

**Tool Name** 

Remarks

0.00

25,549.28 Permit Plan 3 (Wellbore #1)

MWD+HDGM

OWSG MWD + HDGM

Measured			Vertical			Dogleg	Build	Turn		
Depth (ft)	Inclination (°)	Azimuth (°)	Depth (ft)	+N/-S (ft)	+E/-W (ft)	Rate (°/100usft)	Rate (°/100usft)	Rate (°/100usft)	TFO (°)	Target
0.00	0.00	0.00	0.00	0.00	0.00	0.00	0.00	0.00	0.00	
2,500.00	0.00	0.00	2,500.00	0.00	0.00	0.00	0.00	0.00	0.00	
2,874.90	3.75	304,20	2,874.63	6.89	-10.14	1.00	1.00	0.00	304.20	
11,623.24	3.75	304.20	11,604.25	328.41	-483.24	0.00	0.00	0.00	0.00	
11,873.17	0.00	0.00	11,854.00	333.00	-490.00	1.50	-1.50	0.00	180,00	
12,223.21	0.00	0.00	12,204.04	333,00	-490.00	0.00	0.00	0.00	0.00	
13,123.21	90.00	179.52	12,777.00	-239.94	-485.24	10.00	10.00	0.00	179.52	PBHL2 - Cobber 21-
25.549.28	90.00	179.52	12,777,00	-12,665,59	-381,91	0.00	0.00	0.00	0.00	PBHL2 - Cobber 21-

Database: Company: EDM r5000.141\_Prod US WCDSC Permian NM

Project:

Lea County (NAD83 New Mexico East)

Site: Well: Sec 21-T26S-R34E Cobber 21-33 Fed Com 8H

Wellbore: Design:

Wellbore #1 Permit Plan 3

TVD Reference: MD Reference:

North Reference: Survey Calculation Method:

Local Co-ordinate Reference:

Well Cobber 21-33 Fed Com 8H RKB @ 3329,20ft RKB @ 3329.20ft

Grid

Depth   Inclination   Azimuth   Depth   +N/S   +E/AW   Northing   Easting	sured			Vertical			Мар	Map		
(t)		Inclination	Azimuth		+N/-S	+E/-W				
100,00							(usft)	(usft)	Latitude	Longitude
200.00	0.00	0.00	0.00	0.00	0.00	0.00	377,596.00	809,492,23	32,035138	-103,46796
900.00   0.00   0.00   300.00   0.00   0.00   377.596.00   809.492.23   32.035138   -103   500.00   0.00   0.00   0.00   0.00   0.00   0.00   377.596.00   809.492.23   32.035138   -103   500.00   0.00   0.00   0.00   0.00   0.00   0.00   0.00   0.00   377.596.00   809.492.23   32.035138   -103   500.00   0.	100.00	0.00	0.00	100.00	0.00	0.00	377,596.00	809,492.23	32.035138	-103.46796
## ## ## ## ## ## ## ## ## ## ## ## ##	200.00	0.00	0.00	200.00	0.00	0.00	377,596.00	809,492.23	32.035138	-103.4679
500.00         0.00         0.00         500.00         0.00         0.00         377,598.00         809,492.23         32,035138         -103           700.00         0.00         0.00         700.00         0.00         0.00         0.00         377,598.00         809,492.23         32,035138         -103           800.00         0.00         0.00         0.00         0.00         300         377,598.00         809,492.23         32,035138         -103           900.00         0.00         0.00         0.00         377,598.00         809,492.23         32,035138         -103           1,000.00         0.00         0.00         0.00         0.00         809,492.23         32,035138         -103           1,000.00         0.00         0.00         0.00         0.00         809,492.23         32,035138         -103           1,200.00         0.00         0.00         0.00         0.00         809,492.23         32,035138         -103           1,200.00         0.00         0.00         0.00         0.00         809,492.23         32,035138         -103           1,200.00         0.00         0.00         0.00         0.00         809,492.23         32,035138         -	300.00	0.00	0.00	300.00	0.00	0.00	377,596.00	809,492,23	32.035138	-103,4679
BOD   CO	400.00	0.00	0.00	400.00	0.00	0.00	377,596.00	809,492,23	32,035138	-103,4679
100	500,00	0.00	0.00	500.00	0.00	0.00	377,596.00	809,492.23	32.035138	-103.4679
800.00 0.00 0.00 0.00 800.00 0.00 0.00	600.00	0.00	0.00	600.00	0.00	0.00	377,596.00	809,492.23	32.035138	-103.4679
900.00 0.00 0.00 0.00 1.00 0.00 0.00 0.0	700.00	0.00	0.00	700.00	0.00	0.00	377,596.00	809,492.23	32.035138	-103,4679
1,000.00	800.00	0.00	0.00	800,00	0.00	0.00	377,596.00	809,492.23	32,035138	-103.4679
1,000,00	900.00	0.00	0.00	900.00	0.00	0.00	377,596.00	809,492.23	32.035138	-103,4679
1100.00 0.00 0.00 1.100.00 0.00 0.00 377.596.00 809.492.23 32.035138 -103 1,300.00 0.00 0.00 1,300.00 0.00 0.00 377.596.00 809.492.23 32.035138 -103 1,300.00 0.00 0.00 1,400.00 0.00 0.00 377.596.00 809.492.23 32.035138 -103 1,500.00 0.00 0.00 1,500.00 0.00 0.00 377.596.00 809.492.23 32.035138 -103 1,500.00 0.00 0.00 1,500.00 0.00 0.00 377.596.00 809.492.23 32.035138 -103 1,500.00 0.00 0.00 1,500.00 0.00 0.00 377.596.00 809.492.23 32.035138 -103 1,500.00 0.00 0.00 1,500.00 0.00 0.00 377.596.00 809.492.23 32.035138 -103 1,500.00 0.00 0.00 1,500.00 0.00 0.00 377.596.00 809.492.23 32.035138 -103 1,500.00 0.00 0.00 1,500.00 0.00 0.00 377.596.00 809.492.23 32.035138 -103 1,500.00 0.00 0.00 0.00 1,500.00 0.00 0.00 377.596.00 809.492.23 32.035138 -103 1,500.00 0.00 0.00 0.00 1,500.00 0.00 0.00 377.596.00 809.492.23 32.035138 -103 1,500.00 0.00 0.00 0.00 1,500.00 0.00 0.00 377.596.00 809.492.23 32.035138 -103 1,500.00 0.00 0.00 0.00 2,000.00 0.00 0.00				1,000,00	0.00	0.00	377,596.00	809,492.23	32.035138	-103.4679
1200.00						0.00		809,492,23	32.035138	-103.4679
1,300,00 0,00 0,00 1,300,00 0,00 0,00 377,596,00 809,492,23 32,035138 -103 1,800,00 0,00 0,00 1,800,00 0,00 0,00 377,596,00 809,492,23 32,035138 -103 1,800,00 0,00 0,00 1,800,00 0,00 0,00 377,596,00 809,492,23 32,035138 -103 1,800,00 0,00 0,00 1,700,00 0,00 0,00 377,596,00 809,492,23 32,035138 -103 1,800,00 0,00 0,00 1,800,00 0,00 0,00 377,596,00 809,492,23 32,035138 -103 1,800,00 0,00 0,00 1,800,00 0,00 0,00 377,596,00 809,492,23 32,035138 -103 1,800,00 0,00 0,00 1,800,00 0,00 0,00 377,596,00 809,492,23 32,035138 -103 1,800,00 0,00 0,00 0,00 0,00 377,596,00 809,492,23 32,035138 -103 1,800,00 0,00 0,00 0,00 0,00 377,596,00 809,492,23 32,035138 -103 1,800,00 0,00 0,00 0,00 0,00 0,00 0,00								809,492.23	32,035138	-103,4679
1,500,00 0,00 0,00 1,400,00 0,00 0,00 377,596,00 809,492,23 32,035138 1-03 1,500,00 0,00 0,00 1,500,00 0,00 0,00 377,596,00 809,492,23 32,035138 1-03 1,700,00 0,00 0,00 0,00 1,700,00 0,00 0								809,492.23	32.035138	-103.4679
1,500.00										-103.4679
1,600.00										-103.4679
1,700.00 0.00 0.00 1,700.00 0.00 0.00 377,596.00 809,492.23 32.035138 -1.03 1,900.00 0.00 0.00 1,900.00 0.00 0.00 0.00 377,596.00 809,492.23 32.035138 -1.03 2,000.00 0.00 0.00 0.00 0.00 0.00 0.00				•						-103,4679
1,800,00 0,00 0,00 1,800,00 0,00 0,00 0,	•									-103.4679
1,900,00 0,00 0,00 1,900,00 0,00 0,00 0,										-103.4679
2,000.00 0.00 0.00 2,000.00 0.00 0.00 377,596.00 809,492.23 32,035138 -103 2,000.00 0.00 0.00 0.00 0.00 0.00 0.00								The second secon		-103.4679
2,100.00 0.00 0.00 0.00 2,100.00 0.00 0.00 377,596.00 809,492.23 32.035138 -103 2,200.00 0.00 0.00 0.00 2,200.00 0.00 0.	•			•						-103,4679
2,200.00 0,00 0,00 0,00 2,200.00 0,00 0,									•	-103,4679
2,300.00 0.00 0.00 2,300.00 0.00 0.00 377,596.00 809,492.23 32.035138 -103 2,400.00 0.00 0.00 2,400.00 0.00 0.00 377,596.00 809,492.23 32.035138 -103 2,500.00 0.00 0.00 0.00 0.500.00 0.00 0.0										-103,4679
2,400.00 0,00 0,00 2,400.00 0,00 0,00 377,596.00 809,492.23 32,035138 -103 2,500.00 0,00 0,00 2,500.00 0,00 0,00 377,596.00 809,492.23 32,035138 -103 2,600.00 1,00 304.20 2,599.96 0,49 -0.72 377,596.49 809,491.51 32,035140 -103 2,700.00 2,00 304.20 2,699.96 1,96 -2.89 377,597.96 809,489.34 32,035144 -103 2,870.00 3,00 304.20 2,799.86 4,41 -6.49 377,600.41 809,485.73 32,035161 -103 2,874.90 3,75 304.20 2,874.93 6.89 -10.14 377,600.41 809,485.73 32,035161 -103 2,874.90 3,75 304.20 2,899.68 7.81 -11.50 377,603.81 809,480.73 32,035160 -103 3,000.00 3,75 304.20 2,999.46 11.49 -16.91 377,607.49 809,475.32 32,035160 -103 3,100.00 3,75 304.20 3,099.25 15.16 -22.31 377,611.48 809,489.91 32,035181 -103 3,200.00 3,75 304.20 3,998.82 15.16 -22.31 377,611.48 809,489.91 32,035181 -103 3,200.00 3,75 304.20 3,398.81 26.19 38,240.91 32,035181 -103 3,300.00 3,75 304.20 3,398.81 26.19 -38.54 99,484.81 32,035191 -103 3,300.00 3,75 304.20 3,989.82 22.51 -33.13 377,618.51 809,459.11 32,035191 -103 3,500.00 3,75 304.20 3,498.39 29.86 43.95 377,625.86 809,448.28 32,035211 -103 3,500.00 3,75 304.20 3,498.39 29.86 43.95 377,625.86 809,448.28 32,035212 -103 3,500.00 3,75 304.20 3,598.18 33.54 49.35 377,625.86 809,442.87 32,035232 -103 3,600.00 3,75 304.20 3,598.18 33.54 49.35 377,625.86 809,442.87 32,035232 -103 3,600.00 3,75 304.20 3,599.79 37.22 -54.76 377,633.61 809,437.47 32,035242 -103 3,800.00 3,75 304.20 3,897.97 37.22 -54.76 377,633.61 809,437.47 32,035242 -103 3,800.00 3,75 304.20 3,897.93 37.22 -54.76 377,636.89 809,432.06 32,035232 -103 3,800.00 3,75 304.20 3,897.93 37.22 -54.76 377,636.89 809,432.06 32,035232 -103 3,800.00 3,75 304.20 3,897.93 37.22 -54.76 377,636.89 809,432.06 32,035232 -103 3,800.00 3,75 304.20 3,897.33 48.24 -70.98 377,640.56 809,442.67 32,035242 -103 3,800.00 3,75 304.20 3,897.93 37.22 -57.63 9 377,640.56 809,442.67 32,035242 -103 3,800.00 3,75 304.20 3,897.53 34.82 4 -70.98 377,661.59 809,437.47 32,035242 -103 4,200.00 3,75 304.20 4,995.19 809,437 400.00 3,76 304.20 4,996.69 59.27 -87.21 377,655.68 809,4										-103.4679
2,500.00 0.00 0.00 2,500.00 0.00 0.00 377,596.00 809,492,23 32,035138 -103 2,600.00 1.00 304.20 2,599.99 0.49 -0.72 377,596.49 809,491.51 32,035144 -103 2,800.00 3.00 304.20 2,699.96 1.96 -2.89 377,597.96 809,489.34 32,035144 -103 2,800.00 3.00 304.20 2,799.86 4.41 -6.49 377,600.41 809,485.73 32,035151 -103 2,874.90 3.75 304.20 2,874.63 6.89 -10.14 377,602.89 809,482.09 32,035158 -103 3,000.00 3.75 304.20 2,899.68 7.81 -11.50 377,603.81 809,480.73 32,035160 -103 3,000.00 3.75 304.20 2,999.46 11.49 -16.91 377,607.49 809,475.32 32,035170 -103 3,100.00 3.75 304.20 3,099.25 15.16 -22.31 377,611.16 809,489.91 32,035181 -103 3,200.00 3.75 304.20 3,998.82 22.51 33.13 377,611.16 809,489.91 32,035181 -103 3,200.00 3.75 304.20 3,398.61 26.19 -38.54 377,622.19 809,453.69 32,035201 -103 3,400.00 3.75 304.20 3,398.61 26.19 -38.54 377,622.19 809,453.69 32,035201 -103 3,500.00 3.75 304.20 3,398.61 26.19 -38.54 377,622.19 809,453.69 32,035211 -103 3,600.00 3.75 304.20 3,598.18 33.54 -49.35 377,625.86 809,448.28 32,035222 -103 3,600.00 3.75 304.20 3,598.18 33.54 -49.35 377,629.54 809,442.87 32,035232 -103 3,700.00 3.75 304.20 3,697.97 37.22 -54.76 377,633.21 809,437.47 32,035242 -103 3,800.00 3.75 304.20 3,897.54 44.57 -65.58 377,625.86 809,442.87 32,035232 -103 3,900.00 3.75 304.20 3,897.54 44.57 -65.58 377,629.54 809,422.4 32,035252 -103 3,900.00 3.75 304.20 3,897.54 44.57 -65.58 377,629.54 809,428.7 32,035232 -103 3,900.00 3.75 304.20 3,997.33 48.24 -70.98 377,647.91 809,437.47 32,035242 -103 3,900.00 3.75 304.20 3,997.33 48.24 -70.98 377,647.91 809,437.47 32,035242 -103 3,900.00 3.75 304.20 3,997.33 48.24 -70.98 377,649.56 809,420.66 32,035252 -103 3,900.00 3.75 304.20 3,997.33 48.24 -70.98 377,649.98 809,432.06 32,035252 -103 4,000.00 3.75 304.20 4,096.66 59.27 -87.21 377,655.80 809,420.66 32,035252 -103 4,000.00 3.75 304.20 4,096.66 59.27 -87.21 377,655.90 809,430.00 32,55 304.20 4,096.66 59.27 -87.21 377,655.90 809,430.00 32,55 304.20 4,996.60 60.62 40.92 40.92 40.92 40.92 40.92 40.92 40.92 40.92 40.92 40.92 40.92 40.92										-103,4679
2,600.00								•		-103,4679
2,700.00							· ·			-103,4679
2,800.00										-103,4679
2,874,90										
2,900,00										-103,4679
3,000.00 3.75 304.20 2,999.46 11.49 -16.91 377,607.49 809,475.32 32.035170 -103 3,100.00 3.75 304.20 3,099.25 15.16 -22.31 377,611.16 809,469.91 32.035181 -103 3,200.00 3.75 304.20 3,199.04 18.84 -27.72 377,614.84 809,464.51 32.035191 -103 3,300.00 3.75 304.20 3,298.82 22.51 -33.13 377,618.51 809,459.10 32.035201 -103 3,400.00 3.75 304.20 3,398.61 26.19 -38.54 377,622.19 809,453.69 32.035211 -103 3,500.00 3.75 304.20 3,498.39 29.86 -43.95 377,625.86 809,448.28 32.035222 -103 3,600.00 3.75 304.20 3,697.97 37.22 -54.76 377,633.21 809,437.47 32.035242 -103 3,800.00 3.75 304.20 3,697.97 37.22 -54.76 377,633.21 809,437.47 32.035242 -103 3,900.00 3.75 304.20 3,897.54 44.57 -65.58 377,640.56 809,426.65 32.035252 -103 4,000.00 3.75 304.20 3,897.33 48.24 -70.98 377,644.24 809,421.24 32.035273 -103 4,100.00 3.75 304.20 4,097.11 51.92 -76.39 377,651.59 809,410.43 32.035293 -103 4,200.00 3.75 304.20 4,196.90 55.59 -81.80 377,655.26 809,400.00 3.75 304.20 4,296.68 59.27 -87.21 377,655.26 809,400.00 3.75 304.20 4,296.68 59.27 -87.21 377,655.26 809,400.00 3.75 304.20 4,396.47 62.94 -92.62 377,658.94 809,399.61 32.035334 -103 4,300.00 3.75 304.20 4,396.47 62.94 -92.62 377,658.94 809,399.61 32.035334 -103 4,500.00 3.75 304.20 4,396.47 62.94 -92.62 377,668.99 809,388.80 32.035334 -103 4,500.00 3.75 304.20 4,396.67 62.94 -92.62 377,668.91 809,399.61 32.035344 -103 4,500.00 3.75 304.20 4,596.04 70.29 -103.43 377,666.29 809,388.80 32.035334 -103 4,500.00 3.75 304.20 4,596.04 70.29 -103.43 377,666.29 809,388.80 32.035334 -103 4,800.00 3.75 304.20 4,596.04 70.29 -103.43 377,666.29 809,388.80 32.035334 -103 4,800.00 3.75 304.20 4,596.04 70.29 -103.43 377,666.29 809,388.80 32.035334 -103 4,800.00 3.75 304.20 4,596.04 70.29 -103.43 377,666.29 809,388.80 32.035334 -103 4,800.00 3.75 304.20 4,596.04 70.29 -103.43 377,666.29 809,388.80 32.035334 -103 4,800.00 3.75 304.20 4,596.04 70.29 -103.43 377,668.99 809,387.99 32.035334 -103 4,800.00 3.75 304.20 4,596.04 70.29 -103.43 377,668.69 809,383.39 32.035334 -103 4,800.00 3.75 304.20 4,596.04				•						-103,4680
3,100,00 3,75 304,20 3,099,25 15,16 -22,31 377,611,16 809,469,91 32,035181 -103 3,200,00 3,75 304,20 3,199,04 18,84 -27,72 377,614,84 809,464,51 32,035191 -103 3,300,00 3,75 304,20 3,298,82 22,51 -33,13 377,618,51 809,459,10 32,035201 -103 3,400,00 3,75 304,20 3,398,61 26,19 -38,54 377,622,19 809,453,69 32,035221 -103 3,600,00 3,75 304,20 3,498,39 29,86 -43,95 377,625,86 809,448,28 32,035222 -103 3,600,00 3,75 304,20 3,598,18 33,54 -49,35 377,629,54 809,442,87 32,035232 -103 3,700,00 3,75 304,20 3,697,97 37,22 -54,76 377,633,21 809,437,47 32,035242 -103 3,800,00 3,75 304,20 3,897,54 40,89 -60,17 377,636,89 809,432,06 32,035252 -103 3,900,00 3,75 304,20 3,897,54 44,57 -55,58 377,640,56 809,426,65 32,035262 -103 4,000,00 3,75 304,20 3,997,33 48,24 -70,98 377,647,91 809,415,84 32,035273 -103 4,200,00 3,75 304,20 4,196,90 55,59 -81,80 377,651,59 809,410,43 32,035283 -103 4,200,00 3,75 304,20 4,196,90 55,59 -81,80 377,651,59 809,410,43 32,035283 -103 4,300,00 3,75 304,20 4,396,47 62,94 -92,62 377,652,66 809,399,61 32,035303 -103 4,500,00 3,75 304,20 4,396,47 62,94 -92,62 377,652,66 809,399,61 32,035344 -103 4,500,00 3,75 304,20 4,996,68 59,27 -87,21 377,655,26 809,490,20 32,035303 -103 4,500,00 3,75 304,20 4,996,68 59,27 -87,21 377,652,66 809,399,61 32,035344 -103 4,500,00 3,75 304,20 4,996,68 59,27 -87,21 377,652,66 809,399,61 32,035344 -103 4,500,00 3,75 304,20 4,996,68 66,62 -88,02 377,662,61 809,394,20 32,035344 -103 4,500,00 3,75 304,20 4,996,68 73,97 -108,84 377,666,29 809,388,80 32,035334 -103 4,500,00 3,75 304,20 4,996,68 73,97 -108,84 377,669,96 809,383,39 32,0353344 -103 4,500,00 3,75 304,20 4,995,61 77,64 -114,25 377,673,64 809,377,98 32,035355 -103 5,000,00 3,75 304,20 4,995,61 84,99 -125,06 377,680,99 809,361,76 32,035355 -103 5,000,00 3,75 304,20 4,995,91 84,99 -125,06 377,680,99 809,361,76 32,035355 -103 5,000,00 3,75 304,20 4,995,91 84,99 -125,06 377,680,99 809,361,76 32,035355 -103 5,000,00 3,75 304,20 5,094,97 88,67 -130,47 377,684,67 809,361,76 32,035355 -103				•						-103.4680
3,200.00 3,75 304.20 3,199.04 18.84 -27.72 377,614.84 809,464.51 32.035191 -103 3,300.00 3,75 304.20 3,298.82 22.51 -33.13 377,618.51 809,459.10 32.035201 -103 3,400.00 3,75 304.20 3,398.61 26.19 -38.54 377,622.19 809,453.69 32.035211 -103 3,500.00 3,75 304.20 3,498.39 29.86 -43.95 377,625.86 809,448.28 32.035222 -103 3,600.00 3,75 304.20 3,598.18 33.54 -49.35 377,629.54 809,442.87 32.035232 -103 3,700.00 3,75 304.20 3,697.97 37.22 -54.76 37,633.21 809,437.47 32.035242 -103 3,800.00 3,75 304.20 3,797.75 40.89 -60.17 377,636.89 809,432.06 32.035252 -103 3,900.00 3,75 304.20 3,897.54 44.57 -65.58 377,640.56 809,426.65 32.035262 -103 4,000.00 3,75 304.20 3,997.33 48.24 -70.98 377,644.24 809,421.24 32.035283 -103 4,100.00 3,75 304.20 4,097.11 51.92 -76.39 377,647.91 809,415.84 32.035283 -103 4,200.00 3,75 304.20 4,196.90 55.59 -81.80 377,651.59 809,410.43 32.035293 -103 4,300.00 3,75 304.20 4,296.68 59.27 -87.21 377,655.26 809,405.02 32.035303 -103 4,400.00 3,75 304.20 4,396.47 62.94 -92.62 377,658.94 809,399.61 32.035314 -103 4,500.00 3,75 304.20 4,496.26 66.62 -98.02 377,665.29 809,388.80 32.035334 -103 4,500.00 3,75 304.20 4,596.04 70.29 -103.43 377,665.26 809,399.61 32.035344 -103 4,600.00 3,75 304.20 4,696.83 73.97 -108.84 377,665.69 809,383.39 32.035344 -103 4,800.00 3,75 304.20 4,596.04 70.29 -103.43 377,665.26 809,383.39 32.035344 -103 4,800.00 3,75 304.20 4,596.04 70.29 -103.43 377,665.69 809,388.80 32.035334 -103 4,800.00 3,75 304.20 4,596.04 70.29 -103.43 377,665.69 809,388.80 32.035334 -103 4,800.00 3,75 304.20 4,596.04 70.29 -103.43 377,669.96 809,388.30 32.035355 -103 5,000.00 3,75 304.20 4,995.61 77,64 -114.25 377,673.64 809,377.98 32.035365 -103 5,000.00 3,75 304.20 4,995.19 84.99 -125.06 377,680.99 809,367.16 32.035385 -103 5,000.00 3,75 304.20 4,995.19 84.99 -125.06 377,680.99 809,367.16 32.035385 -103 5,000.00 3,75 304.20 4,995.19 84.99 -125.06 377,680.99 809,367.16 32.035385 -103 5,000.00 3,75 304.20 5,004.97 88.67 -130.47 377,684.67 809,361.76 32.035385 -103				•				the state of the s		-103.4680
3,300.00 3,75 304.20 3,298.82 22.51 -33.13 377,618.51 809,459.10 32.035201 -103,400.00 3,75 304.20 3,398.61 26.19 -38.54 377,622.19 809,453.69 32.035211 -103,500.00 3,75 304.20 3,498.39 29.86 -43.95 377,625.86 809,448.28 32.035222 -100,3,700.00 3,75 304.20 3,598.18 33.54 -49.35 377,625.86 809,442.87 32.035232 -103,3,700.00 3,75 304.20 3,697.97 37.22 -54.76 377,633.21 809,437.47 32.035242 -103,800.00 3,75 304.20 3,897.57 40.89 -60.17 377,636.89 809,432.06 32.035252 -103,900.00 3,75 304.20 3,897.54 44.57 -65.58 377,640.56 809,426.65 32.035262 -103,900.00 3,75 304.20 3,997.33 48.24 -70.98 377,640.56 809,421.24 32.035273 -103,4100.00 3,75 304.20 4,097.11 51.92 -76.39 377,647.91 809,415.84 32.035283 -103,4300.00 3,75 304.20 4,196.90 55.59 -81.80 377,655.26 809,405.02 32.035293 -103,4300.00 3,75 304.20 4,296.68 59.27 -87.21 377,655.26 809,405.02 32.035303 -103,400.00 3,75 304.20 4,396.47 62.94 -92.62 377,658.94 809,399.61 32.035314 -103,400.00 3,75 304.20 4,396.47 62.94 -92.62 377,658.94 809,399.61 32.035314 -103,400.00 3,75 304.20 4,396.47 62.94 -92.62 377,658.94 809,399.61 32.035314 -103,400.00 3,75 304.20 4,396.47 62.94 -92.62 377,658.94 809,399.61 32.035314 -103,400.00 3,75 304.20 4,596.04 70.29 -103.43 377,662.61 809,394.20 32.035334 -103,400.00 3,75 304.20 4,596.04 70.29 -103.43 377,662.61 809,394.20 32.035334 -103,400.00 3,75 304.20 4,596.04 70.29 -103.43 377,662.61 809,394.20 32.035334 -103,400.00 3,75 304.20 4,596.04 70.29 -103.43 377,662.61 809,394.20 32.035334 -103,400.00 3,75 304.20 4,596.04 70.29 -103.43 377,662.61 809,394.20 32.035334 -103,400.00 3,75 304.20 4,596.04 70.29 -103.43 377,662.61 809,393.39 32.035354 -103,400.00 3,75 304.20 4,596.61 70.69 -103.43 377,660.99 809,383.39 32.035354 -103,400.00 3,75 304.20 4,596.61 70.69 -103.43 377,660.99 809,383.39 32.035354 -103,400.00 3,75 304.20 4,596.61 70.69 -103.43 377,660.99 809,383.39 32.035354 -103,400.00 3,75 304.20 4,596.61 77,64 -114.25 377,673.64 809,377.98 32.035365 -103,400.00 3,75 304.20 4,595.49 81.89 -125.06 377,680.99 809,361.76 32.035365 -10								· ·		-103.4680
3,400.00 3,75 304.20 3,98.61 26.19 -38.54 377,622.19 809,453.69 32.035211 -103 3,500.00 3,75 304.20 3,498.39 29.86 -43.95 377,625.86 809,448.28 32.035222 -103 3,600.00 3,75 304.20 3,598.18 33.54 -49.35 377,629.54 809,442.87 32.035232 -103 3,700.00 3,75 304.20 3,697.97 37.22 -54.76 377,633.21 809,437.47 32.035242 -103 3,900.00 3,75 304.20 3,77.75 40.89 -60.17 377,636.89 809,432.06 32.035252 -103 3,900.00 3,75 304.20 3,897.54 44.57 -65.58 377,640.56 809,426.65 32.035262 -103 4,000.00 3,75 304.20 3,997.33 48.24 -70.98 377,644.24 809,421.24 32.035273 -103 4,100.00 3,75 304.20 4,097.11 51.92 -76.39 377,647.91 809,415.84 32.035283 -103 4,200.00 3,75 304.20 4,196.90 55.59 -81.80 377,651.59 809,410.43 32.035293 -103 4,300.00 3,75 304.20 4,296.68 59.27 -87.21 377,655.26 809,405.02 32.035303 -103 4,400.00 3,75 304.20 4,396.47 62.94 -92.62 377,658.94 809,399.61 32.035314 -103 4,500.00 3,75 304.20 4,496.26 66.62 -98.02 377,662.61 809,394.20 32.035334 -103 4,500.00 3,75 304.20 4,695.83 73.97 -108.84 377,669.96 809,383.39 32.035344 -103 4,800.00 3,75 304.20 4,695.83 73.97 -108.84 377,669.96 809,383.39 32.035354 -103 4,900.00 3,75 304.20 4,895.40 81.32 -119.66 377,677.32 809,372.57 32.035365 -103 5,000.00 3,75 304.20 4,995.19 84.99 -125.06 377,680.99 809,367.16 32.035375 -103 5,100.00 3,75 304.20 5,094.97 88.67 -130.47 377,660.99 809,361.76 32.035365 -103 5,100.00 3,75 304.20 5,094.97 88.67 -130.47 377,660.67 809,361.76 32.035365 -103										-103,4680
3,500,00 3,75 304,20 3,498,39 29.86 43.95 377,625.86 809,448,28 32.035222 -103,600,00 3,75 304,20 3,598,18 33,54 49.35 377,629,54 809,442,87 32.035232 -103,700,00 3,75 304,20 3,697,97 37.22 -54,76 377,633,21 809,437,47 32.035242 -103,800,00 3,75 304,20 3,797,75 40,89 -60,17 377,636,89 809,432,06 32.035252 -103,900,00 3,75 304,20 3,897,54 44,57 -65,58 377,640,56 809,426,65 32.035262 -103,400,00 3,75 304,20 4,097,11 51,92 -76,39 377,644,24 809,421,24 32.035273 -103,420,000 3,75 304,20 4,196,90 55,59 -81,80 377,651,59 809,410,43 32.035293 -103,4300,00 3,75 304,20 4,296,68 59,27 -87,21 377,655,26 809,405,02 32.035303 -103,450,00 3,75 304,20 4,396,47 62,94 -92,62 377,658,94 809,399,61 32.035314 -103,450,00 3,75 304,20 4,496,26 66,62 -98,02 377,662,61 809,394,20 32.035334 -103,450,00 3,75 304,20 4,596,04 70,29 -103,43 377,662,61 809,388,80 32.035344 -103,470,000 3,75 304,20 4,596,04 70,29 -103,43 377,662,61 809,388,80 32.035344 -103,470,000 3,75 304,20 4,596,04 70,29 -103,43 377,662,61 809,383,39 32.035344 -103,4700,00 3,75 304,20 4,596,04 70,29 -103,43 377,669,96 809,383,39 32.035344 -103,4700,00 3,75 304,20 4,596,04 70,29 -103,43 377,669,96 809,383,39 32.035344 -103,4700,00 3,75 304,20 4,596,04 70,29 -103,43 377,669,96 809,383,39 32.035354 -103,4700,00 3,75 304,20 4,596,04 70,29 -103,43 377,669,96 809,383,39 32.035354 -103,4700,00 3,75 304,20 4,596,04 70,29 -103,43 377,669,96 809,383,39 32.035354 -103,4700,00 3,75 304,20 4,596,04 70,29 -103,43 377,669,96 809,383,39 32.035354 -103,4700,00 3,75 304,20 4,596,04 70,29 -103,43 377,669,96 809,383,39 32.035354 -103,4700,00 3,75 304,20 4,596,04 70,29 -103,43 377,669,96 809,383,39 32.035354 -103,4700,00 3,75 304,20 4,596,04 81,32 -119,66 377,677,32 809,372,57 32.035365 -103,500,00 3,75 304,20 4,596,10 81,32 -119,66 377,677,32 809,372,57 32.035365 -103,500,00 3,75 304,20 4,596,10 81,32 -119,66 377,677,32 809,372,57 32.035365 -103,500,00 3,75 304,20 4,595,40 81,32 -119,66 377,677,32 809,361,76 32.035375 -103,500,00 3,75 304,20 4,595,40 81,32 -119,66 377,677,32 809,361,76 32.0										-103.4680
3,600,00 3,75 304,20 3,598,18 33,54 49,35 377,629,54 809,442,87 32,035232 -103 3,700,00 3,75 304,20 3,697,97 37.22 -54,76 377,636,89 809,437,47 32,035242 -103 3,800,00 3,75 304,20 3,897,55 40,89 -60,17 377,636,89 809,432,06 32,035252 -103 3,900,00 3,75 304,20 3,897,54 44,57 -65,58 377,640,56 809,426,65 32,035262 -103 4,000,00 3,75 304,20 3,997,33 48,24 -70,98 377,644,24 809,421,24 32,035273 -103 4,100,00 3,75 304,20 4,097,11 51,92 -76,39 377,647,91 809,415,84 32,035283 -103 4,200,00 3,75 304,20 4,196,90 55,59 -81,80 377,651,59 809,410,43 32,035293 -103 4,300,00 3,75 304,20 4,296,68 59,27 -87,21 377,655,26 809,405,02 32,035303 -103 4,400,00 3,75 304,20 4,396,47 62,94 -92,62 377,658,94 809,399,61 32,035314 -103 4,500,00 3,75 304,20 4,496,26 66,62 -98,02 377,662,61 809,394,20 32,035334 -103 4,600,00 3,75 304,20 4,596,04 70,29 -103,43 377,666,29 809,388,80 32,035334 -103 4,700,00 3,75 304,20 4,695,83 73,97 -108,84 377,669,96 809,383,39 32,035344 -103 4,800,00 3,75 304,20 4,695,83 73,97 -108,84 377,669,96 809,383,39 32,035344 -103 4,800,00 3,75 304,20 4,895,40 81,32 -119,66 377,673,64 809,377,98 32,035365 -103 5,000,00 3,75 304,20 4,995,19 84,99 -125,06 377,680,99 809,367,16 32,035385 -103 5,100,00 3,75 304,20 5,094,97 88,67 -130,47 377,684,67 809,361,76 32,035365 -103										-103.4680
3,700,00       3,75       304,20       3,697,97       37.22       -54.76       377,633.21       809,437.47       32.035242       -103         3,800,00       3,75       304.20       3,797.75       40.89       -60.17       377,636.89       809,432.06       32.035252       -103         3,900,00       3,75       304.20       3,897.54       44.57       -65.58       377,640.56       809,426.65       32.035262       -103         4,000,00       3,75       304.20       3,997.33       48.24       -70.98       377,647.91       809,415.84       32.035273       -103         4,100,00       3,75       304.20       4,097.11       51.92       -76.39       377,647.91       809,415.84       32.035283       -103         4,200,00       3,75       304.20       4,196.90       55.59       -81.80       377,651.59       809,410.43       32.035293       -103         4,300,00       3,75       304.20       4,296.68       59.27       -87.21       377,655.26       809,405.02       32.035303       -103         4,400,00       3,75       304.20       4,396.47       62.94       -92.62       377,658.94       809,399.61       32.035314       -103         4,500,00 <td< td=""><td>3,500.00</td><td></td><td></td><td></td><td></td><td></td><td></td><td>· ·</td><td></td><td>-103,468</td></td<>	3,500.00							· ·		-103,468
3,800.00 3.75 304.20 3,797.75 40.89 -60.17 377,636.89 809,432.06 32.035252 -103 3,900.00 3.75 304.20 3,897.54 44.57 -65.58 377,640.56 809,426.65 32.035262 -103 4,000.00 3.75 304.20 3,997.33 48.24 -70.98 377,644.24 809,421.24 32.035273 -103 4,100.00 3.75 304.20 4,097.11 51.92 -76.39 377,647.91 809,415.84 32.035283 -103 4,200.00 3.75 304.20 4,196.90 55.59 -81.80 377,651.59 809,410.43 32.035293 -103 4,300.00 3.75 304.20 4,296.68 59.27 -87.21 377,655.26 809,405.02 32.035303 -103 4,400.00 3.75 304.20 4,396.47 62.94 -92.62 377,658.94 809,399.61 32.035314 -103 4,500.00 3.75 304.20 4,496.26 66.62 -98.02 377,662.61 809,394.20 32.035324 -103 4,600.00 3.75 304.20 4,596.04 70.29 -103.43 377,666.29 809,388.80 32.035334 -103 4,700.00 3.75 304.20 4,695.83 73.97 -108.84 377,669.96 809,383.39 32.035344 -103 4,800.00 3.75 304.20 4,795.61 77.64 -114.25 377,673.64 809,377.98 32.035365 -103 5,000.00 3.75 304.20 4,995.19 84.99 -125.06 377,680.99 809,367.16 32.035365 -103 5,100.00 3.75 304.20 5,094.97 88.67 -130.47 377,684.67 809,361.76 32.035365 -103	3,600.00									-103.4681
3,900,00       3,75       304,20       3,897,54       44,57       -65,58       377,640,56       809,426,65       32,035262       -103         4,000,00       3,75       304,20       3,997,33       48,24       -70,98       377,644,24       809,421,24       32,035273       -103         4,100,00       3,75       304,20       4,097,11       51,92       -76,39       377,647,91       809,415,84       32,035283       -103         4,200,00       3,75       304,20       4,196,90       55,59       -81.80       377,651,59       809,410,43       32,035293       -103         4,300,00       3,75       304,20       4,296,68       59,27       -87,21       377,655,26       809,405,02       32,035303       -103         4,400,00       3,75       304,20       4,396,47       62,94       -92,62       377,658,94       809,399,61       32,035314       -103         4,500,00       3,75       304,20       4,496,26       66,62       -98,02       377,662,61       809,394,20       32,035334       -103         4,600,00       3,75       304,20       4,596,04       70,29       -103,43       377,666,29       809,388,80       32,035334       -103         4,700,00 <t< td=""><td>3,700.00</td><td></td><td></td><td></td><td></td><td></td><td></td><td></td><td></td><td>-103.4681</td></t<>	3,700.00									-103.4681
4,000,00       3.75       304,20       3,997,33       48,24       -70,98       377,644,24       809,421,24       32,035273       -103         4,100,00       3.75       304,20       4,097,11       51,92       -76,39       377,647,91       809,415,84       32,035283       -103         4,200,00       3.75       304,20       4,196,90       55,59       -81,80       377,651,59       809,410,43       32,035293       -103         4,300,00       3.75       304,20       4,296,68       59,27       -87,21       377,655,26       809,405,02       32,035303       -103         4,400,00       3.75       304,20       4,396,47       62,94       -92,62       377,658,94       809,399,61       32,035314       -103         4,500,00       3.75       304,20       4,496,26       66,62       -98,02       377,662,61       809,394,20       32,035324       -103         4,600,00       3.75       304,20       4,596,04       70,29       -103,43       377,666,29       809,388,80       32,035334       -103         4,700,00       3.75       304,20       4,695,83       73,97       -108,84       377,669,96       809,383,39       32,035344       -103         4,800,00       <	3,800.00	3.75	304.20	3,797.75	40.89		377,636.89			-103.4681
4,100,00       3.75       304,20       4,097.11       51.92       -76.39       377,647.91       809,415.84       32.035283       -103         4,200,00       3.75       304.20       4,196.90       55.59       -81.80       377,651.59       809,410.43       32.035293       -103         4,300,00       3.75       304.20       4,296.68       59.27       -87.21       377,655.26       809,405.02       32.035303       -103         4,400,00       3.75       304.20       4,396.47       62.94       -92.62       377,658.94       809,399.61       32.035314       -103         4,500,00       3.75       304.20       4,496.26       66.62       -98.02       377,662.61       809,394.20       32.035324       -103         4,600,00       3.75       304.20       4,596.04       70.29       -103.43       377,666.29       809,388.80       32.035334       -103         4,700,00       3.75       304.20       4,695.83       73.97       -108.84       377,669.96       809,383.39       32.035344       -103         4,800,00       3.75       304.20       4,795.61       77.64       -114.25       377,673.64       809,377.98       32.035365       -103         4,900,00	3,900,00	3.75	304.20	3,897.54	44.57	-65,58	377,640.56	•		-103,4681
4,200,00       3.75       304,20       4,196,90       55,59       -81,80       377,651,59       809,410,43       32,035293       -103         4,300,00       3.75       304,20       4,296,68       59,27       -87,21       377,655,26       809,405,02       32,035303       -103         4,400,00       3.75       304,20       4,396,47       62,94       -92,62       377,658,94       809,399,61       32,035314       -103         4,500,00       3.75       304,20       4,496,26       66,62       -98,02       377,662,61       809,394,20       32,035324       -103         4,600,00       3.75       304,20       4,596,04       70,29       -103,43       377,666,29       809,388,80       32,035334       -103         4,700,00       3.75       304,20       4,695,83       73,97       -108,84       377,669,96       809,383,39       32,035344       -103         4,800,00       3.75       304,20       4,795,61       77,64       -114,25       377,673,64       809,377,98       32,035365       -103         4,900,00       3.75       304,20       4,895,40       81,32       -119,66       377,677,32       809,372,57       32,035365       -103         5,000,00	1,000,00	3.75	304.20	3,997.33	48.24	-70.98	377,644.24	809,421.24	32.035273	-103.4681
4,300,00       3,75       304,20       4,296,68       59,27       -87,21       377,655,26       809,405,02       32,035303       -103         4,400,00       3,75       304,20       4,396,47       62,94       -92,62       377,658,94       809,399,61       32,035314       -103         4,500,00       3,75       304,20       4,496,26       66,62       -98,02       377,662,61       809,394,20       32,035324       -103         4,600,00       3,75       304,20       4,596,04       70,29       -103,43       377,666,29       809,388,80       32,035334       -103         4,700,00       3,75       304,20       4,695,83       73,97       -108,84       377,669,96       809,383,39       32,035344       -103         4,800,00       3,75       304,20       4,795,61       77,64       -114,25       377,673,64       809,377,98       32,035354       -103         4,900,00       3,75       304,20       4,895,40       81,32       -119,66       377,677,32       809,372,57       32,035365       -103         5,000,00       3,75       304,20       4,995,19       84,99       -125,06       377,680,99       809,367,16       32,035365       -103         5,100,00	,100.00	3.75	304.20	4,097.11	51.92	-76.39	377,647.91	809,415.84	32.035283	-103.4682
4,400,00       3,75       304,20       4,396,47       62,94       -92,62       377,658,94       809,399,61       32,035314       -103         4,500,00       3,75       304,20       4,496,26       66,62       -98,02       377,662,61       809,394,20       32,035324       -103         4,600,00       3,75       304,20       4,596,04       70,29       -103,43       377,666,29       809,388,80       32,035334       -103         4,700,00       3,75       304,20       4,695,83       73,97       -108,84       377,669,96       809,383,39       32,035344       -103         4,800,00       3,75       304,20       4,795,61       77,64       -114,25       377,673,64       809,377,98       32,035354       -103         4,900,00       3,75       304,20       4,895,40       81,32       -119,66       377,677,32       809,372,57       32,035365       -103         5,000,00       3,75       304,20       4,995,19       84,99       -125,06       377,680,99       809,367,16       32,035385       -103         5,100,00       3,75       304,20       5,094,97       88,67       -130,47       377,684,67       809,361,76       32,035385       -103	,200.00	3.75	304.20	4,196.90	55.59	-81.80	377,651.59	809,410.43	32.035293	-103.4682
4,500.00       3.75       304.20       4,496.26       66.62       -98.02       377,662.61       809,394.20       32.035324       -103         4,600.00       3.75       304.20       4,596.04       70.29       -103.43       377,666.29       809,388.80       32.035334       -103         4,700.00       3.75       304.20       4,695.83       73.97       -108.84       377,669.96       809,383.39       32.035344       -103         4,800.00       3.75       304.20       4,795.61       77.64       -114.25       377,673.64       809,377.98       32.035354       -103         4,900.00       3.75       304.20       4,895.40       81.32       -119.66       377,677.32       809,372.57       32.035365       -103         5,000.00       3.75       304.20       4,995.19       84.99       -125.06       377,680.99       809,367.16       32.035385       -103         5,100.00       3.75       304.20       5,094.97       88.67       -130.47       377,684.67       809,361.76       32.035385       -103	1,300.00	3.75	304.20	4,296,68	59.27	-87.21	377,655.26	809,405.02	32.035303	-103,4682
4,600,00       3.75       304.20       4,596.04       70.29       -103.43       377,666.29       809,388.80       32.035334       -103         4,700,00       3.75       304.20       4,695.83       73.97       -108.84       377,669.96       809,383.39       32.035344       -103         4,800,00       3.75       304.20       4,795.61       77.64       -114.25       377,673.64       809,377.98       32.035354       -103         4,900,00       3.75       304.20       4,895.40       81.32       -119.66       377,677.32       809,372.57       32.035365       -103         5,000,00       3.75       304.20       4,995.19       84.99       -125.06       377,680.99       809,367.16       32.035375       -103         5,100,00       3.75       304.20       5,094.97       88.67       -130.47       377,684.67       809,361.76       32.035385       -103	4,400.00	3,75	304.20	4,396.47	62.94	-92.62	377,658.94	809,399,61	32,035314	-103,4682
4,600.00       3.75       304.20       4,596.04       70.29       -103.43       377,666.29       809,388.80       32.035334       -103         4,700.00       3.75       304.20       4,695.83       73.97       -108.84       377,669.96       809,383.39       32.035344       -103         4,800.00       3.75       304.20       4,795.61       77.64       -114.25       377,673.64       809,377.98       32.035354       -103         4,900.00       3.75       304.20       4,895.40       81.32       -119.66       377,677.32       809,372.57       32.035365       -103         5,000.00       3.75       304.20       4,995.19       84.99       -125.06       377,680.99       809,367.16       32.035375       -103         5,100.00       3.75       304.20       5,094.97       88.67       -130.47       377,684.67       809,361.76       32.035385       -103			304.20	4,496.26	66.62	-98.02	377,662.61	809,394.20	32.035324	-103.4682
4,700.00       3.75       304.20       4,695.83       73.97       -108.84       377,669.96       809,383.39       32.035344       -103         4,800.00       3.75       304.20       4,795.61       77.64       -114.25       377,673.64       809,377.98       32.035354       -103         4,900.00       3.75       304.20       4,895.40       81.32       -119.66       377,677.32       809,372.57       32.035365       -103         5,000.00       3.75       304.20       4,995.19       84.99       -125.06       377,680.99       809,367.16       32.035375       -103         5,100.00       3.75       304.20       5,094.97       88.67       -130.47       377,684.67       809,361.76       32.035385       -103									32.035334	-103.4683
4,800.00       3.75       304.20       4,795.61       77.64       -114.25       377,673.64       809,377.98       32.035354       -103         4,900.00       3.75       304.20       4,895.40       81.32       -119.66       377,677.32       809,372.57       32.035365       -103         5,000.00       3.75       304.20       4,995.19       84.99       -125.06       377,680.99       809,367.16       32.035375       -103         5,100.00       3.75       304.20       5,094.97       88.67       -130.47       377,684.67       809,361.76       32.035385       -103										-103,4683
4,900.00     3.75     304.20     4,895.40     81.32     -119.66     377,677.32     809,372.57     32.035365     -103       5,000.00     3.75     304.20     4,995.19     84.99     -125.06     377,680.99     809,367.16     32.035375     -103       5,100.00     3.75     304.20     5,094.97     88.67     -130.47     377,684.67     809,361.76     32.035385     -103										-103.468
5,000.00     3.75     304.20     4,995.19     84.99     -125.06     377,680.99     809,367.16     32.035375     -103       5,100.00     3.75     304.20     5,094.97     88.67     -130.47     377,684.67     809,361.76     32.035385     -103										-103.468
5,100,00 3.75 304.20 5,094.97 88.67 -130.47 377,684.67 809,361.76 32.035385 -103										-103.468
										-103.4683
7,2UU,UU 3.73 3U4,2U 7,134.70 32.34 -133.60 317,000.34 003,300.33 32.033335 +103										-103,4684
5,300.00 3.75 304.20 5,294.54 96.02 -141.29 377,692.02 809,350.94 32.035406 -103										-103.4684

Database: Company: EDM r5000.141\_Prod US WCDSC Permian NM

Project:

Lea County (NAD83 New Mexico East)

Site: Well: Sec 21-T26S-R34E Cobber 21-33 Fed Com 8H

Wellbore: Design:

Wellbore #1 Permit Plan 3 Local Co-ordinate Reference:

TVD Reference: MD Reference:

North Reference:

Survey Calculation Method:

Well Cobber 21-33 Fed Com 8H

RKB @ 3329,20ft RKB @ 3329.20ft

Grid

Neasured Depth	Inclination	Azimuth	Vertical Depth	+N/-S	+E/-W	Map Northing	Map Easting		
(ft)	(°)	(°)	(ft)	(ft)	(ft)	(usft)	(usft)	Latitude	Longitude
5,400.00	3.75	304.20	5,394.33	99.69	-146.69	377,695.69	809,345.53	32.035416	-103,4684
5,500.00	3.75	304.20	5,494.12	103.37	-152.10	377,699.37	809,340.13	32.035426	-103.468
5,600.00	3.75	304.20	5,593.90	107.04	-157.51	377,703.04	809,334.72	32.035436	-103.468
5,700.00	3.75	304,20	5,693.69	110.72	-162.92	377,706.72	809,329.31	32.035446	-103,468
5,800.00	3.75	304,20	5,793,47	114.39	-168.33	377,710.39	809,323,90	32.035457	-103,468
5,900.00	3.75	304.20	5,893.26	118.07	-173,73	377,714.07	809.318.49	32.035467	-103,468
6,000.00	3.75	304.20	5,993.05	121.74	-179.14	377,717.74	809,313.09	32.035477	-103.468
6,100.00	3.75	304.20	6,092.83	125.42	-184.55	377,721.42	809,307.68	32.035487	-103,468
6,200.00	3,75	304,20	6,192,62	129.09	-189.96	377,725.09	809,302.27	32,035497	-103,468
6,300.00	3.75	304.20	6,292.40	132.77	-195,37	377,728.77	809,296.86	32,035508	-103,468
6,400.00	3.75	304.20	6,392.19	136.44	-200.77	377,732.44	809,291.45	32.035518	-103,468
6,500.00	3.75	304.20	6,491.98	140.12	-206.18	377,736.12	809,286.05	32.035528	-103.468
6,600.00	3.75	304,20	6,591.76	143.79	-211.59	377,739.79	809,280.64	32,035538	-103,468
6,700.00	3.75	304.20	6,691.55	147.47	-217.00	377,743.47	809,275.23	32.035549	-103.468
6,800.00	3.75	304.20	6,791.33	151.14	-222.41	377,747.14	809.269.82	32.035559	-103.468
6,900.00	3.75	304.20	6,891.12	154.82	-227.81	377,750.82	809,264.42	32.035569	-103.468
7,000.00					-233,22	•			-103,468
	3.75	304.20	6,990.91	158.50		377,754,49 377,758,17	809,259.01	32,035579	
7,100.00	3.75	304.20	7,090.69	162.17	-238.63	•	809,253.60	32.035589	-103.468
7,200.00	3.75	304.20	7,190.48	165.85	-244.04	377,761.84	809,248.19	32.035600	-103.468
7,300.00	3.75	304.20	7,290.26	169.52	-249.44	377,765.52	809,242.78	32.035610	-103.468
7,400.00	3,75	304.20	7,390.05	173.20	-254.85	377,769,19	809,237.38	32.035620	-103.468
7,500.00	3.75	304.20	7,489.84	176.87	-260.26	377,772.87	809,231.97	32,035630	-103,468
7,600.00	3.75	304.20	7,589.62	180.55	-265.67	377,776.54	809,226,56	32.035641	-103.468
7,700.00	3.75	304.20	7,689.41	184.22	-271.08	377,780.22	809,221.15	32.035651	-103.468
7,800,00	3.75	304.20	7,789.19	187,90	-276.48	377,783.89	809,215.74	32,035661	-103,468
7,900.00	3.75	304.20	7,888.98	191.57	-281.89	377,787.57	809,210.34	32,035671	-103.468
8,000.00	3.75	304.20	7,988.77	195.25	-287.30	377,791.24	809,204.93	32.035681	-103,468
8,100,00	3,75	304,20	8,088,55	198.92	-292.71	377,794.92	809,199.52	32.035692	-103,468
8,200.00	3.75	304.20	8,188.34	202.60	-298.12	377,798.59	809,194.11	32.035702	-103.468
8,300.00	3.75	304.20	8,288.12	206,27	-303.52	377,802.27	809,188,71	32,035712	-103,468
8,400.00	3.75	304.20	8,387.91	209.95	-308.93	377,805.95	809,183.30	32,035722	-103.468
8,500.00	3.75	304.20	8,487.70	213.62	-314.34	377,809.62	809,177.89	32.035733	-103.468
8,600.00	3,75	304.20	8,587.48	217.30	-319.75	377,813.30	809,172.48	32.035743	-103,468
8,700.00	3.75	304.20	8,687.27	220.97	-325,15	377,816.97	809,167.07	32.035753	-103,469
8,800.00	3.75	304.20	8,787.05	224.65	-330.56	377,820.65	809,161.67	32.035763	-103.469
8,900.00	3.75	304.20	8,886.84	228.32	-335.97	377,824.32	809,156,26	32.035773	-103.469
9,000,00	3,75	304,20	8,986,63	232.00	-341,38	377,828.00	809,150,85	32,035784	-103,469
9,100.00	3.75	304,20	9,086,41	235,67	-346.79	377,831.67	809,145,44	32.035794	-103,469
9,200.00	3.75	304.20	9,186.20	239.35	-352.19	377,835.35	809,140.03	32.035804	-103,469
9,300.00	3.75	304.20	9,285.98	243.02	-357.60	377,839.02	809,134.63	32.035814	-103.469
9,400,00	3.75	304.20	9,385,77	246.70	-363,01	377,842.70	809,129,22	32.035825	-103.469
9,500.00		304,20	9,485.56	250.37	-368.42	377,846.37	809,123.81	32.035835	-103,469
9,600.00	3.75				-373,83				
•	3.75	304.20	9,585.34	254.05		377,850.05	809,118.40	32.035845	-103.469
9,700.00	3.75	304.20	9,685.13	257.72	-379.23	377,853.72	809,113.00	32.035855	-103.469
9,800.00	3,75	304.20	9,784.91	261.40	-384.64	377,857.40	809,107.59	32.035865	-103.469
9,900.00	3.75	304,20	9,884.70	265,07	-390.05	377,861.07	809,102.18	32,035876	-103,469
10,000.00	3.75	304.20	9,984.49	268.75	-395.46	377,864.75	809,096,77	32.035886	-103.469
10,100.00	3.75	304.20	10,084.27	272.42	-400.86	377,868.42	809,091.36	32.035896	-103.469
10,200.00	3.75	304,20	10,184.06	276.10	-406.27	377,872.10	809,085,96	32.035906	-103,469
10,300.00	3.75	304.20	10,283.84	279.77	-411.68	377,875,77	809,080,55	32.035917	-103.469
10,400.00	3.75	304.20	10,383.63	283.45	-417.09	377,879.45	809,075.14	32.035927	-103.469
10,500.00	3.75	304.20	10,483.42	287.13	-422.50	377,883.12	809,069.73	32.035937	-103,469
10,600.00	3.75	304.20	10,583.20	290.80	-427.90	377,886.80	809,064.32	32.035947	-103,469
10,700.00	3.75	304.20	10,682.99	294.48	-433,31	377,890,47	809,058.92	32,035957	-103.469
10,800.00	3.75	304.20	10,782.77	298.15	-438.72	377,894.15	809,053.51	32.035968	-103.469

Database: Company: EDM r5000.141\_Prod US WCDSC Permian NM

Project:

Lea County (NAD83 New Mexico East)

Site: Well: Sec 21-T26S-R34E Cobber 21-33 Fed Com 8H

Wellbore: Design:

Wellbore #1 Permit Plan 3 Local Co-ordinate Reference:

TVD Reference: MD Reference:

North Reference:

Survey Calculation Method:

Well Cobber 21-33 Fed Com 8H

RKB @ 3329,20ft RKB @ 3329.20ft

Grid

Measured	Control of		Vertical		2	Map	Map Easting		
Depth (ft)	Inclination (°)	Azimuth (°)	Depth (ft)	+N/-S (ft)	+E/-W (ft)	Northing (usft)	(usft)	Latitude	Longitude
10,900.00	3.75	304.20	10,882.56	301.83	-444,13	377,897,82	809.048.10	32.035978	-103,4693
11,000.00	3.75	304.20	10,982.35	305.50	-449.54	377,901.50	809,042.69	32.035988	-103.4694
11,100.00	3.75	304.20	11,082.13	309.18	-454.94	377,905.17	809,037,29	32.035998	-103.4694
11,200.00	3.75	304.20	11,181.92	312.85	-460.35	377,908.85	809,031.88	32,036009	-103,4694
11,300.00	3.75	304.20	11,281.70	316,53	-465.76	377,912.52	809.026.47	32.036019	-103,4694
11,400.00	3.75	304.20	11,381.49	320.20	-471.17	377,916.20	809,021,06	32.036029	-103,4694
11,500.00	3.75	304.20	11,481.28	323.88	-476.58	377,919.87	809,015.65	32.036039	-103.469
11,600.00	3.75	304.20	11,581.06	327.55	-481.98	377,923.55	809,010.25	32,036049	-103,469
11,623,24	3.75	304.20	11,604.25	328,41	-483.24	377,924.40	809,008,99	32.036052	-103,469
11,700.00	2.60	304.20	11,680.89	330.79	-486.75	377,926.79	809,005.47	32.036058	-103,469
11,800.00	1.10	304,20	11,780.84	332.61	-489.42	377,928.60	809,002.81	32,036063	-103,469
11,873.17	0.00	0.00	11,854.00	333.00	-490.00	377,929.00	809,002.23	32.036065	-103.469
11,900.00	0.00	0.00	11,880,83	333.00	-490.00	377,929.00	809,002,23	32.036065	-103.469
12,000.00	0.00	0.00	11,980.83	333.00	-490.00	377,929.00	809,002,23	32.036065	-103.469
12,100.00	0.00	0.00	12,080.83	333.00	-490.00	377,929.00	809,002,23	32.036065	-103.469
12,100.00	0.00	0.00	12,180.83	333.00	-490.00	377,929.00	809,002,23	32.036065	-103,469
12,223.21	0.00	0.00	12,100.03	333.00	-490,00	377,929.00	809,002,23	32.036065	-103,469
				00,000	400.00	071,020.00	500,002.25	02,00000	100,100
	12223' MD, 50'	179.52	12,280.60	327.86	-489.96	377,923.86	809,002.27	32.036050	-103.469
12,300.00 12,400.00	7.68	179.52	12,378.04	305.94	-489.78	377,901.94	809,002.45	32.035990	-103.469
	17.68 24.11	179.52		283.00	-489.58	377,879.00	809,002,64	32,035927	-103,469
12,464.35			12,438.13	263.00	-409.56	377,079.00	309,002,04	32.003327	-105,408
12,500.00	2464' MD, 100 27.68	179.52	12,470.19	267.43	-489.45	377,863,43	809,002,77	32,035884	-103,469
12,600.00	37.68	179.52	12,554.26	213.51	-489.01	377,809.51	809.003.22	32.035736	-103.469
12,700.00	47.68	179,52	12,627.68	145,81	-488,44	377,741.81	809,003.79	32,035550	-103,469
12,800.00	57.68	179.52	12,688.23	66.39	-487.78	377,662.39	809,004.45	32,035332	-103,469
12,900.00	67.68	179.52	12,734.07	-22.34	-487.05	377,573.66	809,005.18	32,035088	-103,469
13,000.00	77.68	179.52	12,763.80	-117.68	-486.25	377,478.32	809,005.98	32,034826	-103,469
13,100.00	87.68	179.52	12,776,53	-216.74	-485.43	377,379,26	809,006,80	32,034553	-103,469
13,123,21	90.00	179,52	12,777.00	-239,94	-485.24	377,356,06	809,006.99	32,034490	-103,469
13,200.00	90.00	179,52	12,777.00	-316.73	-484.60	377,279,27	809,007.63	32,034279	-103,469
13,300.00	90.00	179.52	12,777.00	-416.73	-483,77	377,179.27	809,008,46	32.034004	-103,469
13,400.00	90.00	179.52	12,777.00	-516.72	-482.93	377,079.28	809,009.29	32.033729	-103.469
13,500.00	90,00	179,52	12,777.00	-616.72	-482.10	376,979,28	809,010,13	32,033454	-103,469
13,600.00	90.00	179.52	12,777.00	-716.71	-481.27	376,879.29	809,010.96	32.033179	-103,469
13,700.00	90.00	179.52	12,777.00	-816.71	-480.44	376,779.29	809,011.79	32.032904	-103,469
13,800.00	90,00	179.52	12,777.00	-916.71	-479.61	376,679,29	809,012,62	32,032629	-103.469
13,900.00	90.00	179,52	12,777.00	-1,016.70	-478.78	376,579.30	809,013.45	32,032354	-103,469
14,000.00	90.00	179.52	12,777.00	-1,116.70	-477.95	376,479.30	809,014.28	32,032080	-103,469
14,100.00	90.00	179,52	12,777.00	-1,216.70	-477.11	376,379,30	809,015.12	32,031805	-103,469
14,200.00	90.00	179.52	12,777.00	-1,316.69	-476.28	376,279.31	809,015,95	32,031530	-103,469
14,300.00	90.00	179.52	12,777.00	-1,416.69	-475.45	376,179.31	809,016.78	32,031255	-103.469
14,400.00	90.00	179.52	12,777.00	-1,516.69	-474.62	376,079.31	809,017.61	32.030980	-103.469
14,500.00	90.00	179.52	12,777.00	-1,616.68	-473.79	375,979.32	809,018.44	32.030705	-103.469
14,600.00	90.00	179.52	12,777.00	-1,716.68	-472.96	375,879.32	809,019.27	32.030430	-103.469
14,700.00	90.00	179.52	12,777.00	-1,816.68	-472.12	375,779.33	809,020.10	32.030155	-103,469
14,700.00	90.00	179.52	12,777.00	-1,916.67	-471.29	375,679.33	809,020.94	32.029881	-103.469
14,900.00	90.00	179.52	12,777.00	-2,016.67	-470.46	375,579.33	809,021.77	32.029606	-103.469
		179.52	12,777.00	-2,016.67 -2,116.67	-469.63	375,479.34	809,022,60	32,029331	-103.469
15,000.00	90.00 90.00	179.52	12,777.00	-2,116.67 -2,216.66	-468.80	375,379,34	809,023.43	32,029056	-103,469
15,100.00		179.52		-2,316.66	-467.97	375,279.34	809,024.26	32.028781	-103.469
15,200.00	90.00	179.52	12,777.00 12,777.00	-2,316.66 -2,416.66	-467.14	375,179.35	809,025.09	32,028506	-103.469
15,300.00	90.00				-466.30	375,079.35	809,025.93	32.028231	-103,469
15,400,00 15,500.00	90.00	179.52 179.52	12,777.00 12,777.00	-2,516.65 -2,616.65	-465,47	375,079.35	809,025.93 809,026.76	32,027956	-103.469

Database: Company: EDM r5000.141\_Prod US WCDSC Permian NM

Project:

Lea County (NAD83 New Mexico East)

Site: Well: Sec 21-T26S-R34E Cobber 21-33 Fed Com 8H

Wellbore: Design:

Wellbore #1

Permit Plan 3

Local Co-ordinate Reference:

TVD Reference: MD Reference:

North Reference: Survey Calculation Method: Well Cobber 21-33 Fed Com 8H

RKB @ 3329,20ft RKB @ 3329.20ft

Grid

nned Survey			ISS FISHER HALF WARREN	THE STREET STREET, ST					
						ALC: The			
Measured			Vertical Depth		.5/10/	Map Northing	Map Easting		
Depth (ft)	Inclination (°)	Azimuth (°)	(ft)	+N/-S (ft)	+E/-W (ft)	(usft)	(usft)	Latitude	Longitude
15,600,00	90.00	179,52	12,777.00	-2,716.65	-464,64	374.879.36	809,027,59	32.027682	-103,4695
	90.00				-463.81	374,779.36	809,028.42	32.027407	-103,4695
15,700.00		179.52	12,777.00	-2,816.64		· · · · · · · · · · · · · · · · · · ·			-103.4695
15,800.00	90.00	179.52 179.52	12,777.00	-2,916.64	-462.98 -462.15	374,679.37 374,579.37	809,029.25 809,030.08	32.027132 32.026857	-103,4695
15,900.00	90.00	179.52	12,777.00	-3,016.64	-462.13 -461.31	374,479.37	809.030.91	32.026582	-103,4698
16,000,00	90.00		12,777.00	-3,116.63	-461.31 -460.48	374,379.38	809,030.91	32.026307	-103.469
16,100.00 16,200.00	90.00 90.00	179.52 179.52	12,777.00 12,777.00	-3,216.63 -3,316.62	-459.65	374,279.38	809,032,58	32.026032	-103.469
•	90.00	179.52			-459.65 -458.82	374,279.38	809,033.41	32.025052	-103.469
16,300.00		179.52	12,777.00	-3,416.62 -3,516.62	-456.62 -457.99	374,079.39	809,033.41	32.025/87	-103,469
16,400.00	90.00		12,777.00					32.025208	-103.469
16,500.00	90.00	179.52	12,777.00	-3,616.61	-457.16 456.33	373,979.39	809,035.07		-103,469
16,600.00	90.00	179.52	12,777.00	-3,716.61	-456.33 455.40	373,879.39	809,035.90	32,024933	
16,700.00	90.00	179.52	12,777.00	-3,816.61	-455.49	373,779.40	809,036.73	32.024658	-103.469
16,800,00	90.00	179.52	12,777.00	-3,916.60	-454.66 452.63	373,679.40	809,037.57	32,024383	-103.469
16,900.00	90,00	179,52	12,777.00	-4,016.60	-453.83	373,579.41	809,038.40	32,024108	-103.469
17,000.00	90.00	179.52	12,777.00	-4,116.60	-453.00	373,479.41	809,039.23	32.023833	-103.469
17,100.00	90.00	179.52	12,777.00	-4,216.59	-452.17	373,379.41	809,040.06	32.023558	-103.469
17,200.00	90.00	179.52	12,777.00	-4,316.59	-451.34	373,279.42	809,040.89	32.023284	-103.469
17,300.00	90.00	179.52	12,777.00	-4,416.59	-450.51	373,179.42	809,041.72	32.023009	-103.469
17,400.00	90.00	179.52	12,777.00	-4,516.58	-449.67	373,079.42	809,042,56	32.022734	-103.469
17,500.00	90.00	179.52	12,777.00	-4,616.58	-448.84	372,979.43	809,043.39	32.022459	-103,469
17,600.00	90.00	179.52	12,777.00	-4,716.58	-448.01	372,879.43	809,044.22	32.022184	-103.469
17,700.00	90.00	179.52	12,777.00	-4,816.57	-447.18	372,779.44	809,045.05	32.021909	-103.469
17,778.00	90.00	179.52	12,777.00	-4,894.57	-446.53	372,701.44	809,045.70	32.021695	-103,469
	ction @ 1777		•			070 070 11		00.004004	
17,800,00	90,00	179.52	12,777.00	-4,916.57	-446.35	372,679.44	809,045,88	32.021634	-103,469
17,900.00	90.00	179.52	12,777.00	-5,016.57	-445.52	372,579.44	809,046.71	32.021359	-103.469
18,000.00	90.00	179.52	12,777.00	-5,116.56	-444.68	372,479.45	809,047.54	32.021085	-103,469
18,100.00	90.00	179.52	12,777.00	-5,216.56	-443.85	372,379.45	809,048.38	32.020810	-103.469
18,200.00	90.00	179.52	12,777.00	-5,316.56	-443.02	372,279.45	809,049,21	32,020535	-103.469
18,300.00	90.00	179.52	12,777.00	-5,416.55	-442.19	372,179.46	809,050.04	32.020260	-103.469
18,400.00	90.00	179.52	12,777.00	-5,516.55	-441.36	372,079.46	809,050.87	32.019985	-103.469
18,500.00	90.00	179,52	12,777.00	-5,616.55	-440.53	371,979.46	809,051.70	32.019710	-103,469
18,600.00	90.00	179.52	12,777.00	-5,716.54	-439.70	371,879.47	809,052.53	32.019435	-103,469
18,700.00	90.00	179.52	12,777.00	-5,816.54	-438.86	371,779.47	809,053.37	32.019160	-103.469
18,800.00	90.00	179.52	12,777.00	-5,916.54	-438.03	371,679.48	809,054.20	32.018885	-103.469
18,900.00	90.00	179.52	12,777.00	-6,016.53	-437.20	371,579.48	809,055.03	32.018611	-103.469
19,000.00	90.00	179.52	12,777.00	-6,116.53	-436.37	371,479.48	809,055.86	32,018336	-103,469
19,100.00	90.00	179.52	12,777.00	-6,216.52	-435.54	371,379.49	809,056.69	32.018061	-103.469
19,200.00	90.00	179.52	12,777.00	-6,316.52	-434.71	371,279.49	809,057.52	32.017786	-103.469
19,300.00	90.00	179.52	12,777.00	-6,416.52	-433.87	371,179.49	809,058,35	32.017511	-103.469
19,400.00	90.00	179.52	12,777.00	-6,516.51	-433,04	371,079.50	809,059,19	32,017236	-103,469
19,500.00	90.00	179.52	12,777.00	-6,616.51	-432.21	370,979.50	809,060.02	32.016961	-103.469
19,600.00	90.00	179.52	12,777.00	-6,716.51	-431.38	370,879.50	809,060,85	32.016686	-103.469
19,700.00	90.00	179.52	12,777.00	-6,816.50	-430.55	370,779.51	809,061.68	32.016412	-103.469
19,800.00	90.00	179,52	12,777.00	-6,916.50	-429,72	370,679.51	809,062,51	32,016137	-103,469
19,900.00	90.00	179.52	12,777.00	-7,016.50	-428.89	370,579.52	809,063,34	32,015862	-103,469
20,000.00	90.00	179.52	12,777.00	-7,116.49	-428.05	370,479.52	809,064.17	32.015587	-103,469
20,100.00	90.00	179.52	12,777.00	-7,216.49	-427.22	370,379.52	809,065.01	32.015312	-103.469
20,100.00	90.00	179.52	12,777.00	-7,216.49 -7,316.49	-426.39	370,279.53	809,065,84	32,015037	-103.469
20,200.00	90.00	179,52	12,777.00	-7,416.48	-425.56	370,179,53	809,066,67	32,014762	-103.469
	90.00	179.52		-7,416.48 -7,516.48	-424.73	370,079.53	809,067.50	32.014782	-103.469
20,400.00			12,777.00						
20,500.00	90.00	179.52	12,777.00	-7,616.48	-423.90	369,979.54	809,068.33	32.014213	-103,469
20,600.00	90.00	179.52	12,777.00 12,777.00	-7,716.47 -7,816.47	-423.06 -422.23	369,879.54 369,779.54	809,069,16 809,070,00	32.013938 32.013663	-103,469 -103,469

Database: Company: EDM r5000.141\_Prod US WCDSC Permian NM

Project:

Lea County (NAD83 New Mexico East)

Site: Well: Sec 21-T26S-R34E

Wellbore:

Cobber 21-33 Fed Com 8H

Wellbore #1 Permit Plan 3 Local Co-ordinate Reference:

TVD Reference: MD Reference:

North Reference:

Survey Calculation Method:

Well Cobber 21-33 Fed Com 8H

RKB @ 3329,20ft RKB @ 3329,20ft

Grid

ARTON MANAGEMENT	AND ADDRESS OF	A SECRETARIA DE LA CALIFERICA DE LA CALI	THE RESIDENCE OF THE PARTY OF T	Market Land Land	W. A. SHARING THE I MAN	News treatment attended to the	Medical annual districts and	A CONTRACTOR OF THE PARTY OF TH	THE PARTY OF THE PARTY OF
nned Survey									
Measured			Vertical			Map	Мар		
Depth	Inclination	Azimuth	Depth	+N/-S	+E/-W	Northing	Easting		
(ft)	(°)	(°)	(ft)	(ft)	(ft)	(usft)	(usft)	Latitude	Longitude
				THE RESCRIPTION OF		200 070 55	200.072.00		
20,800.00	90.00	179.52	12,777.00	-7,916.47	-421,40	369,679,55	809,070,83	32.013388	-103.469
20,900.00	90.00	179.52	12,777.00	-8,016.46	-420.57	369,579.55	809,071.66	32.013113	-103.469
21,000.00	90.00	179.52	12,777.00	-8,116.46	-419.74	369,479.56	809,072.49	32.012838	-103.469
21,100.00	90.00	179.52	12,777.00	-8,216.46	-418.91	369,379.56	809,073.32	32.012563	-103.469
21,200.00	90.00	179,52	12,777.00	-8,316.45	-418.08	369,279,56	809,074,15 809.074,98	32.012288	-103,469
21,300.00	90.00 90.00	179.52 179.52	12,777.00 12,777.00	-8,416.45 -8,516.45	-417.24 -416.41	369,179.57 369,079.57	809,075.82	32.012014 32.011739	-103.469 -103.469
21,400.00 21,500.00	90.00	179.52	12,777.00	-8,616.44	-415.58	368,979.57	809,076.65	32.011739	-103.469
21,600.00	90.00	179.52	12,777.00	-8,716.44	-414.75	368,879,58	809,077.48	32.011464	-103.469
21,700.00	90.00	179.52	12,777.00	-8,816.43	-413.92	368,779.58	809,078.31	32.010914	-103,469
21,800.00	90.00	179.52	12,777.00	-8,916.43	-413.09	368,679.58	809,079.14	32,010639	-103.469
21,900.00	90.00	179.52	12,777.00	-9,016.43	-412.26	368,579.59	809,079.97	32.010364	-103.469
22,000.00	90.00	179.52	12,777.00	-9,116.42	-411.42	368,479.59	809,080,81	32,010089	-103,469
22,100.00	90.00	179.52	12,777.00	-9,216.42	-410.59	368,379.60	809,081.64	32.009815	-103.469
22,200.00	90.00	179.52	12,777.00	-9,316.42	-409.76	368,279.60	809,082.47	32.009540	-103.469
22,300.00	90.00	179.52	12,777.00	-9,416,41	-408.93	368,179.60	809,083.30	32.009265	-103,469
22,400.00	90.00	179.52	12,777.00	-9,516,41	-408.10	368,079.61	809,084.13	32,008990	-103.469
22,500,00	90.00	179.52	12,777.00	-9,616.41	-407.27	367,979.61	809,084.96	32.008715	-103,469
22,600.00	90.00	179.52	12,777.00	-9,716.40	-406.43	367,879.61	809.085,79	32.008440	-103,469
22,700.00	90.00	179.52	12,777.00	-9,816.40	-405.60	367,779.62	809,086,63	32.008165	-103.469
22,800.00	90.00	179.52	12,777.00	-9,916.40	-404.77	367,679,62	809,087,46	32,007890	-103,469
22,900.00	90.00	179.52	12,777.00	-10,016.39	-403.94	367,579.63	809,088.29	32.007616	-103,469
23,000.00	90.00	179.52	12,777.00	-10,116.39	-403.11	367,479,63	809,089.12	32.007341	-103,469
23,059.00	90.00	179.52	12,777.00	-10,175.39	-402.62	367,420.63	809,089.61	32.007178	-103.469
	ction @ 2305								
23,100.00	90.00	179.52	12,777.00	-10,216.39	-402.28	367,379.63	809,089.95	32.007066	-103.469
23,200.00	90.00	179.52	12,777.00	-10,316.38	-401.45	367,279.64	809,090.78	32.006791	-103,469
23,300.00	90.00	179.52	12,777.00	-10,416.38	-400.61	367,179.64	809,091.61	32,006516	-103.469
23,400.00	90.00	179,52	12,777.00	-10,516.38	-399.78	367,079.64	809,092,45	32,006241	-103.469
23,500.00	90,00	179,52	12,777,00	-10,616.37	-398.95	366,979,65	809,093,28	32,005966	-103,469
23,600.00	90.00	179.52	12,777.00	-10,716.37	-398.12	366,879.65	809,094.11	32.005691	-103.469
23,700.00	90.00	179.52	12,777.00	-10,816.37	-397.29	366,779.65	809,094.94	32.005417	-103.469
23,800,00	90.00	179.52	12,777.00	-10,916,36	-396,46	366,679,66	809,095,77	32,005142	-103,469
23,900,00	90.00	179.52	12,777.00	-11,016.36	-395.62	366,579,66	809,096.60	32.004867	-103,469
24,000.00	90.00	179.52	12,777.00	-11,116.36	-394.79	366,479.67	809,097.44	32,004592	-103,469
24,100.00	90.00	179.52	12,777.00	-11,216.35	-393.96	366,379.67	809,098.27	32.004317	-103,469
24,200,00	90,00	179,52	12,777.00	-11,316.35	-393,13	366,279.67	809,099.10	32.004042	-103,469
24,300.00	90.00	179.52	12,777.00	-11,416,35	-392,30	366,179.68	809,099.93	32.003767	-103,469
24,400.00	90.00	179.52	12,777.00	-11,516.34	-391.47	366,079.68	809,100.76	32,003492	-103.469
24,500.00	90.00	179.52	12,777.00	-11,616.34	-390.64	365,979.68	809,101.59	32,003218	-103.469
24,600.00	90.00	179.52	12,777.00	-11,716,33	-389,80	365,879,69	809,102.42	32.002943	-103,469
24,700.00	90.00	179.52	12,777.00	-11,816.33	-388.97	365,779.69	809,103.26	32.002668	-103.469
24,800.00	90.00	179.52	12,777.00	-11,916.33	-388.14	365,679.69	809,104.09	32.002393	-103.469
24,900.00	90.00	179.52	12,777.00	-12,016.32	-387.31	365,579.70	809,104.92	32.002118	-103.469
25,000.00	90.00	179.52	12,777.00	-12,116.32	-386.48	365,479.70	809,105.75	32,001843	-103,469
25,100.00	90.00	179.52	12,777.00	-12,216.32	-385.65	365,379.71	809,106.58	32,001568	-103.469
25,200.00	90.00	179.52	12,777.00	-12,316.31	-384.82	365,279.71	809,107.41	32.001293	-103.469
25,300.00	90.00	179.52	12,777.00	-12,416.31	-383.98	365,179.71	809,108.25	32.001018	-103,469
25,400.00	90.00	179,52	12,777.00	-12,516.31	-383,15	365,079.72	809,109.08	32,000744	-103.469
25,469.00	90.00	179.52	12,777.00	-12,585.30	-382.58	365,010.72	809,109.65	32,000554	-103.469
LTP @ 25	5469' MD, 100	' FSL, 1010' F	EL						
25,500.00	90.00	179.52	12,777.00	-12,616.30	-382.32	364,979.72	809,109.91	32.000469	-103.469
25,549.27	90.00	179.52		-12,665.57	-381.91	364,930.45	809,110.32	32.000333	-103,469
	)' FSL, 1010' F								

Database: Company: EDM r5000.141\_Prod US WCDSC Permian NM

Project:

Lea County (NAD83 New Mexico East) Sec 21-T26S-R34E

Site:

Well:

Cobber 21-33 Fed Com 8H

Wellbore: Design:

Wellbore #1

Permit Plan 3

Local Co-ordinate Reference:

TVD Reference:

MD Reference: North Reference:

Survey Calculation Method:

Well Cobber 21-33 Fed Com 8H

RKB @ 3329.20ft

RKB @ 3329.20ft

lanned Survey									
Measured			Vertical			Мар	Map		
Depth	Inclination	Azimuth	Depth	+N/-S	+E/-W	Northing	Easting		
(ft)	(°)	(°)	(ft)	(ft)	(ft)	(usft)	(usft)	Latitude	Longitude
25,549,28	90.00	179,52	12,777,00	-12,665,59	-381,91	364,930,44	809,110,32	32,000333	-103,469528

Design Targets									
Target Name - hit/miss target - Shape	Dip Angle (°)	Dip Dir. (°)	TVD (ft)	+N/-S (ft)	+E/-W (ft)	Northing (usft)	Easting (usft)	Latitude	Longitude
PBHL - Cobber 21-28 F€ - plan misses target - Point		0,00 6.85ft at 0.00	0.00 oft MD (0.00	-7,514.78 TVD, 0.00 N,	-426.24 0.00 E)	370,081.24	809,065.99	32.014492	-103.469539
PBHL2 - Cobber 21-33 F - plan misses target - Point	0.00 center by 126	0,00 71,34ft at 0.0	0.00 0.06 MD (0.00	-12,665.59 0 TVD, 0.00 N	-381.91 I, 0.00 E)	364,930.44	809,110.32	32,000333	-103.469528

Measured	Vertical	Local Coordinates		
Depth	Depth	+N/-S	+E/-W	
(ft)	(ft)	(ft)	(ft)	Comment
12,223.21	12,204.04	333,00	-490.00	KOP @ 12223' MD, 50' FNL, 1010' FEL
12,464.35	12,438.13	283.00	-489.58	FTP @ 12464' MD, 100' FNL, 1010' FEL
17,778.00	12,777.00	-4,894.57	-446.53	Cross section @ 17778' MD, 0' FNL, 1010' FEL
23,059.00	12,777.00	-10,175.39	-402.62	Cross section @ 23059' MD, 0' FNL, 1010' FEL
25,469.00	12,777.00	-12,585.30	-382.58	LTP @ 25469' MD, 100' FSL, 1010' FEL
25,549,27	12,777.00	-12,665,57	-381.91	PBHL, 20' FSL, 1010' FEL