#### OCD - HOBBS 05/11/2020 RECEIVED

# UNITED STATES DEPARTMENT OF THE INTERIOR BUREAU OF LAND MANAGEMENT

#### FORM APPROVED OMB No. 1004-0137 Expires: January 31, 201

| E          | Expires: January | 31, | 20 |
|------------|------------------|-----|----|
| 5. Lease S | erial No.        |     |    |

6. If Indian, Allotee or Tribe Name

NMNM094850

#### APPLICATION FOR PERMIT TO DRILL OR REENTER

| 1a. Type of work:   DRILL REE  | ENTER                      |  |              | 7. If Unit or CA Agree   | ement, Nar       | ne and No.       |
|--|----------------------------|--|--------------|--|------------------|------------------|
| 1b. Type of Well:  | er                         |  |              |  |                  |                  |
|  | gle Zone                   | Multiple Zone  |              | 8. Lease Name and W<br>PEGASUS 3 FED C   |                  |                  |
| Trype of completion.   | gie Zone _                 |  |              | [3281]   |                  |                  |
|  |                            |  |              | 702H   |                  |                  |
| 2. Name of Operator EOG RESOURCES INCORPORATED [7377]  |                            |  |              | 9. API Well No.  | 25-471           | 74               |
| 3a. Address 3  | b. Phone No                | o. (include area cod   | (e)          | 10. Field and Pool, or   | Explorator       | y <b>[98248]</b> |
| 1111 Bagby Sky Lobby2, Houston, TX 77002   | 713) 651-7                 | 000  |              | PERMIAN/SANDER   | S TANK;          | UPPER WO         |
| 4. Location of Well (Report location clearly and in accordance wit   | th any State               | requirements.*)  |              | 11. Sec., T. R. M. or E  | Blk. and Su      | rvey or Area     |
| At surface SESE / 641 FSL / 804 FEL / LAT 32.2411449   | /LONG -1                   | 03.6565551   |              | SEC 3/T24S/R32E/N  | NMP              |                  |
| At proposed prod. zone NENE / 100 FNL / 830 FEL / LAT  | 32.2680976                 | 6 / LONG -103.656  | 66421        |  |                  |                  |
| 14. Distance in miles and direction from nearest town or post office   | <u>*</u>                   |  |              | 12. County or Parish<br>LEA  | 13<br><b>N</b> I | S. State         |
|  | 16. No of ac               | res in lease   | 17. Spacii   | ng Unit dedicated to this  | s well           |                  |
| location to nearest  | 599                        |  | 639.0        |  |                  |                  |
| 18 Distance from proposed location*  | 19. Proposed               | Depth  | 20. BLM/     | BIA Bond No. in file   |                  |                  |
| to nearest well, drilling, completed, applied for, on this lease, ft.  | 2235 feet /                | 22458 feet   | FED: NM      | 12308  |                  |                  |
|  | 22. Approxir<br>06/15/2020 | nate date work will  | start*       | 23. Estimated duration 25 days   | n                |                  |
|  | 24. Attacl                 | nments   |              |  |                  |                  |
| The following, completed in accordance with the requirements of C (as applicable)  | Onshore Oil a              | and Gas Order No.  | l, and the H | Hydraulic Fracturing rul   | e per 43 C       | FR 3162.3-3      |
| Well plat certified by a registered surveyor.  |                            | 4. Bond to cover th  | e operation  | s unless covered by an e   | existing box     | nd on file (see  |
| 2. A Drilling Plan.  |                            | Item 20 above).  | •            | , and the second |                  | `                |
| 3. A Surface Use Plan (if the location is on National Forest System SUPO must be filed with the appropriate Forest Service Office).        | Lands, the                 | <ul><li>5. Operator certific</li><li>6. Such other site space</li><li>BLM.</li></ul> |              | mation and/or plans as m   | nay be requ      | ested by the     |
| 25. Signature  |                            | (Printed/Typed)  |              |  | Date             |                  |
| (Electronic Submission)  | Star H                     | arrell / Ph: (713) (   | 651-7000     | 1  | 11/19/201        | 9                |
| Title Regulatory Specialist  |                            |  |              |  |                  |                  |
| Approved by (Signature)  | Name                       | (Printed/Typed)  |              | Ι  | Date             |                  |
| (Electronic Submission)  |                            |  |              | (  | 03/31/202        | 0                |
| itle Office Assistant Field Manager Lands & Minerals Carlsbad Field Office   |                            |  |              |  |                  |                  |
| Application approval does not warrant or certify that the applicant l  |                            |  | nose rights  | in the subject lease whi   | ch would e       | ntitle the       |
| applicant to conduct operations thereon. Conditions of approval, if any, are attached.   |                            |  |              | -<br>  |                  |                  |
| Title 18 U.S.C. Section 1001 and Title 43 U.S.C. Section 1212, male of the United States any false, fictitious or fraudulent statements or |                            |  |              |  | y departme       | ent or agency    |

GCP Rec 05/11/2020

APPROVED WITH CONDITIONS

Approval Date: 03/31/2020

KZ 05|14|2020

SL

\*(Instructions on page 2)

#### INSTRUCTIONS

GENERAL: This form is designed for submitting proposals to perform certain well operations, as indicated on Federal and Indian lands and leases for action by appropriate Federal agencies, pursuant to applicable Federal laws and regulations. Any necessary special instructions concerning the use of this form and the number of copies to be submitted, particularly with regard to local, area, or regional procedures and practices, either are shown below or will be issued by, or may be obtained from local Federal offices.

ITEM I: If the proposal is to redrill to the same reservoir at a different subsurface location or to a new reservoir, use this form with appropriate notations. Consult applicable Federal regulations concerning subsequent work proposals or reports on the well

ITEM 4: Locations on Federal or Indian land should be described in accordance with Federal requirements. Consult local Federal offices for specific instructions.

ITEM 14: Needed only when location of well cannot readily be found by road from the land or lease description. A plat, or plats, separate or on the reverse side, showing the roads to, and the surveyed location of, the wen, and any other required information, should be furnished when required by Federal agency offices.

ITEMS 15 AND 18: If well is to be, or has been directionany drilled, give distances for subsurface location of hole in any present or objective productive zone.

ITEM 22: Consult applicable Federal regulations, or appropriate officials, concerning approval of the proposal before operations are started.

ITEM 24: If the proposal will involve hydraulic fracturing operations, you must comply with 43 CFR 3162.3-3, including providing information about the protection of usable water. Operators should provide the best available information about all formations containing water and their depths. This information could include data and interpretation of resistivity logs run on nearby wells. Information may also be obtained from state or tribal regulatory agencies and from local BLM offices.

#### NOTICES

The Privacy Act of 1974 and regulation in 43 CFR 2.48( d) provide that you be furnished the following information in connection with information required by this application.

AUTHORITY: 30 U.S.C. 181 et seq., 25 U.S.C. 396; 43 CFR 3160

PRINCIPAL PURPOSES: The information will be used to: (1) process and evaluate your application for a permit to drill a new oil, gas, or service wen or to reenter a plugged and abandoned well; and (2) document, for administrative use, information for the management, disposal and use of National Resource Lands and resources including (a) analyzing your proposal to discover and extract the Federal or Indian resources encountered; (b) reviewing procedures and equipment and the projected impact on the land involved; and (c) evaluating the effects of the proposed operation on the surface and subsurface water and other environmental impacts.

ROUTINE USE: Information from the record and/or the record win be transferred to appropriate Federal, State, and local or foreign agencies, when relevant to civil, criminal or regulatory investigations or prosecution, in connection with congressional inquiries and for regulatory responsibilities.

EFFECT OF NOT PROVIDING INFORMATION: Filing of this application and disclosure of the information is mandatory only if you elect to initiate a drilling or reentry operation on an oil and gas lease.

The Paperwork Reduction Act of 1995 requires us to inform you that:

The BLM conects this information to anow evaluation of the technical, safety, and environmental factors involved with drilling for oil and/or gas on Federal and Indian oil and gas leases. This information will be used to analyze and approve applications. Response to this request is mandatory only if the operator elects to initiate drilling or reentry operations on an oil and gas lease. The BLM would like you to know that you do not have to respond to this or any other Federal agency-sponsored information collection unless it displays a currently valid OMB control number.

**BURDEN HOURS STATEMENT:** Public reporting burden for this form is estimated to average 8 hours per response, including the time for reviewing instructions, gathering and maintaining data, and completing and reviewing the form. Direct comments regarding the burden estimate or any other aspect of this form to U.S. Department of the Interior, Bureau of Land Management (1004-0137), Bureau Information Conection Clearance Officer (WO-630), 1849 C Street, N.W., Mail Stop 401 LS, Washington, D.C. 20240.

#### **Additional Operator Remarks**

#### **Location of Well**

0. SHL: SESE / 641 FSL / 804 FEL / TWSP: 24S / RANGE: 32E / SECTION: 3 / LAT: 32.2411449 / LONG: -103.6565551 ( TVD: 0 feet, MD: 0 feet )

PPP: SESE / 100 FSL / 830 FEL / TWSP: 23S / RANGE: 32E / SECTION: 3 / LAT: 32.2396571 / LONG: -103.6566387 ( TVD: 11970 feet, MD: 12010 feet )

PPP: SESE / 0 FSL / 830 FEL / TWSP: 24S / RANGE: 32E / SECTION: 34 / LAT: 32.2538492 / LONG: -103.6566404 ( TVD: 12235 feet, MD: 17275 feet )


BHL: NENE / 100 FNL / 830 FEL / TWSP: 23S / RANGE: 32E / SECTION: 34 / LAT: 32.2680976 / LONG: -103.6566421 ( TVD: 12235 feet, MD: 22458 feet )

#### **BLM Point of Contact**

Name: Tyler Hill

Title: LIE

Phone: (575) 234-5972 Email: tjhill@blm.gov



#### **Review and Appeal Rights**

A person contesting a decision shall request a State Director review. This request must be filed within 20 working days of receipt of the Notice with the appropriate State Director (see 43 CFR 3165.3). The State Director review decision may be appealed to the Interior Board of Land Appeals, 801 North Quincy Street, Suite 300, Arlington, VA 22203 (see 43 CFR 3165.4). Contact the above listed Bureau of Land Management office for further information.



(Form 3160-3, page 4)

# PECOS DISTRICT SURFACE USE CONDITIONS OF APPROVAL

## Pegasus 3 Fed Com Lease Number NMNM 094850

# Well Pads, Central Tank Battery, Access Road, Buried Flowlines/Gas Lift Lines, Gas Line, Water Line, Oil Line, and Electric Line EOG Resources Inc.

Well Pad 1 - Center of Pad: 679' FSL 774' FEL

Pegasus 3 Fed Com #201H

Surface Hole Location: 836' FSL & 790' FEL, Section 3, T. 24 S., R. 32 E. Bottom Hole Location: 100' FNL & 330' FEL, Section 34, T. 23 S., R. 32 E.

Pegasus 3 Fed Com #301H

Surface Hole Location: 836' FSL & 805' FEL, Section 3, T. 24 S., R. 32 E. Bottom Hole Location: 100' FNL & 495' FEL, Section 34, T. 23 S., R. 32 E.

Pegasus 3 Fed Com #202H

Surface Hole Location: 731' FSL & 864' FEL, Section 3, T. 24 S., R. 32 E. Bottom Hole Location: 100' FNL & 990' FEL, Section 34, T. 23 S., R. 32 E.

Pegasus 3 Fed Com #302H

Surface Hole Location: 746' FSL & 865' FEL, Section 3, T. 24 S., R. 32 E. Bottom Hole Location: 100' FNL & 1155' FEL, Section 34, T. 23 S., R. 32 E.

Pegasus 3 Fed Com #702H

Surface Hole Location: 641' FSL & 804' FEL, Section 3, T. 24 S., R. 32 E. Bottom Hole Location: 100' FNL & 830' FEL, Section 34, T. 23 S., R. 32 E.

Pegasus 3 Fed Com #701H

Surface Hole Location: 626' FSL & 804' FEL, Section 3, T. 24 S., R. 32 E. Bottom Hole Location: 100' FNL & 330' FEL, Section 34, T. 23 S., R. 32 E.

Pegasus 3 Fed Com #503H

Surface Hole Location: 551' FSL & 743' FEL, Section 3, T. 24 S., R. 32 E. Bottom Hole Location: 100' FNL & 1210' FEL, Section 34, T. 23 S., R. 32 E.

Pegasus 3 Fed Com #502H

Surface Hole Location: 536' FSL & 743' FEL, Section 3, T. 24 S., R. 32 E. Bottom Hole Location: 100' FNL & 770' FEL, Section 34, T. 23 S., R. 32 E.

Pegasus 3 Fed Com #501H

Surface Hole Location: 521' FSL & 743' FEL, Section 3, T. 24 S., R. 32 E. Bottom Hole Location: 100' FNL & 330' FEL, Section 34, T. 23 S., R. 32 E.

Well Pad 2 - Center of Pad: 737' FSL 774' FEL

Pegasus 3 Fed Com #581H

Surface Hole Location: 547' FSL & 693' FEL, Section 3, T. 24 S., R. 32 E.

Bottom Hole Location: 100' FNL & 330' FEL, Section 34, T. 23 S., R. 32 E.

Pegasus 3 Fed Com #582H

Surface Hole Location: 657' FSL & 1314' FEL, Section 3, T. 24 S., R. 32 E.

Bottom Hole Location: 100' FNL & 1210' FEL, Section 34, T. 23 S., R. 32 E.

Pegasus 3 Fed Com #583H

Surface Hole Location: 690' FSL & 1314' FEL, Section 3, T. 24 S., R. 32 E.

Bottom Hole Location: 100' FNL & 2090' FEL, Section 34, T. 23 S., R. 32 E.

Pegasus 3 Fed Com #703H

Surface Hole Location: 531' FSL & 1253' FEL, Section 3, T. 24 S., R. 32 E.

Bottom Hole Location: 100' FNL & 1331' FEL, Section 34, T. 23 S., R. 32 E.

Pegasus 3 Fed Com #704H

Surface Hole Location: 564' FSL & 1253' FEL, Section 3, T. 24 S., R. 32 E.

Bottom Hole Location: 100' FNL & 1830' FEL, Section 34, T. 23 S., R. 32 E.

#### Well Pad 3 - Center of Pad: 663' FSL 2031' FEL

Pegasus 3 Fed Com #203H

Surface Hole Location: 750' FSL & 1992' FEL, Section 3, T. 24 S., R. 32 E.

Bottom Hole Location: 100' FNL & 1650' FEL, Section 34, T. 23 S., R. 32 E.

Pegasus 3 Fed Com #303H

Surface Hole Location: 722' FSL & 2008' FEL, Section 3, T. 24 S., R. 32 E.

Bottom Hole Location: 100' FNL & 1815' FEL, Section 34, T. 23 S., R. 32 E.

Pegasus 3 Fed Com #204H

Surface Hole Location: 693' FSL & 2025' FEL, Section 3, T. 24 S., R. 32 E.

Bottom Hole Location: 100' FNL & 2330' FEL, Section 34, T. 23 S., R. 32 E.

Pegasus 3 Fed Com #504H

Surface Hole Location: 611' FSL & 2003' FEL, Section 3, T. 24 S., R. 32 E.

Bottom Hole Location: 100' FNL & 1650' FEL, Section 34, T. 23 S., R. 32 E.

Pegasus 3 Fed Com #505H

Surface Hole Location: 583' FSL & 2020' FEL, Section 3, T. 24 S., R. 32 E.

Bottom Hole Location: 100' FNL & 2090' FEL, Section 34, T. 23 S., R. 32 E.

Pegasus 3 Fed Com #506H

Surface Hole Location: 554' FSL & 2036' FEL, Section 3, T. 24 S., R. 32 E.

Bottom Hole Location: 100' FNL & 2530' FEL, Section 34, T. 23 S., R. 32 E.

#### Well Pad 4 - Center of Pad: 586' FSL 2424' FWL

Pegasus 3 Fed Com #305H

Surface Hole Location: 682' FSL & 2413' FWL, Section 3, T. 24 S., R. 32 E.

Bottom Hole Location: 100' FNL & 1815' FWL, Section 34, T. 23 S., R. 32 E.

Pegasus 3 Fed Com #205H

Surface Hole Location: 649' FSL & 2413' FWL, Section 3, T. 24 S., R. 32 E.

Bottom Hole Location: 100' FNL & 2330' FWL, Section 34, T. 23 S., R. 32 E.

Pegasus 3 Fed Com #304H

Surface Hole Location: 616' FSL & 2414' FWL, Section 3, T. 24 S., R. 32 E.

Bottom Hole Location: 100' FNL & 2475' FEL, Section 34, T. 23 S., R. 32 E.

Pegasus 3 Fed Com #705H

Surface Hole Location: 491' FSL & 2474' FWL, Section 3, T. 24 S., R. 32 E.

Bottom Hole Location: 100' FNL & 2330' FEL, Section 34, T. 23 S., R. 32 E.

Pegasus 3 Fed Com #706H

Surface Hole Location: 523' FSL & 2474' FWL, Section 3, T. 24 S., R. 32 E. Bottom Hole Location: 100' FNL & 2330' FWL, Section 34, T. 23 S., R. 32 E.

Pegasus 3 Fed Com #707H

Surface Hole Location: 556' FSL & 2474' FWL, Section 3, T. 24 S., R. 32 E. Bottom Hole Location: 100' FNL & 1830' FWL, Section 34, T. 23 S., R. 32 E.

Well Pad 5 - Center of Pad: 464' FSL 1702' FWL

Pegasus 3 Fed Com #207H

Surface Hole Location: 474' FSL & 1748' FWL, Section 3, T. 24 S., R. 32 E. Bottom Hole Location: 100' FNL & 990' FWL, Section 34, T. 23 S., R. 32 E.

Pegasus 3 Fed Com #306H

Surface Hole Location: 474' FSL & 1781' FWL, Section 3, T. 24 S., R. 32 E. Bottom Hole Location: 100' FNL & 1155' FWL, Section 34, T. 23 S., R. 32 E.

Pegasus 3 Fed Com #206H

Surface Hole Location: 474' FSL & 1814' FWL, Section 3, T. 24 S., R. 32 E. Bottom Hole Location: 100' FNL & 1650' FWL, Section 34, T. 23 S., R. 32 E.

Pegasus 3 Fed Com #584H

Surface Hole Location: 414' FSL & 1688' FWL, Section 3, T. 24 S., R. 32 E. Bottom Hole Location: 100' FNL & 2090' FWL, Section 34, T. 23 S., R. 32 E.

Pegasus 3 Fed Com #507H

Surface Hole Location: 414' FSL & 1655' FWL, Section 3, T. 24 S., R. 32 E. Bottom Hole Location: 100' FNL & 2090' FWL, Section 34, T. 23 S., R. 32 E.

Pegasus 3 Fed Com #508H

Surface Hole Location: 414' FSL & 1622' FWL, Section 3, T. 24 S., R. 32 E. Bottom Hole Location: 100' FNL & 1650' FWL, Section 34, T. 23 S., R. 32 E.

Pegasus 3 Fed Com #509H

Surface Hole Location: 414' FSL & 1589' FWL, Section 3, T. 24 S., R. 32 E. Bottom Hole Location: 100' FNL & 1210' FWL, Section 34, T. 23 S., R. 32 E.

Well Pad 6 - Center of Pad: 442' FSL 948' FWL

Pegasus 3 Fed Com #585H

Surface Hole Location: 452' FSL & 1061' FWL, Section 3, T. 24 S., R. 32 E. Bottom Hole Location: 100' FNL & 1210' FWL, Section 34, T. 23 S., R. 32 E.

Pegasus 3 Fed Com #510H

Surface Hole Location: 452' FSL & 1028' FWL, Section 3, T. 24 S., R. 32 E. Bottom Hole Location: 100' FNL & 770' FWL, Section 34, T. 23 S., R. 32 E.

Pegasus 3 Fed Com #511H

Surface Hole Location: 452' FSL & 995' FWL, Section 3, T. 24 S., R. 32 E. Bottom Hole Location: 100' FNL & 030' FWL, Section 34, T. 23 S., R. 32 E.

Pegasus 3 Fed Com #586H

Surface Hole Location: 452' FSL & 962' FWL, Section 3, T. 24 S., R. 32 E. Bottom Hole Location: 100' FNL & 330' FWL, Section 34, T. 23 S., R. 32 E.

Pegasus 3 Fed Com #708H

Surface Hole Location: 392' FSL & 902' FWL, Section 3, T. 24 S., R. 32 E. Bottom Hole Location: 100' FNL & 1331' FWL, Section 34, T. 23 S., R. 32 E.

Pegasus 3 Fed Com #709H

Surface Hole Location: 392' FSL & 869' FWL, Section 3, T. 24 S., R. 32 E. Bottom Hole Location: 100' FNL & 830' FWL, Section 34, T. 23 S., R. 32 E.

Pegasus 3 Fed Com #710H

Surface Hole Location: 392' FSL & 836' FWL, Section 3, T. 24 S., R. 32 E. Bottom Hole Location: 100' FNL & 330' FWL, Section 34, T. 23 S., R. 32 E.

Well Pad 7 - Center of Pad: 421' FSL 351' FWL

Pegasus 3 Fed Com #208H

Surface Hole Location: 471' FSL & 337' FWL, Section 3, T. 24 S., R. 32 E. Bottom Hole Location: 100' FNL & 330' FWL, Section 34, T. 23 S., R. 32 E.

Pegasus 3 Fed Com #307H

Surface Hole Location: 471' FSL & 370' FWL, Section 3, T. 24 S., R. 32 E. Bottom Hole Location: 100' FNL & 495' FWL, Section 34, T. 23 S., R. 32 E.

#### TABLE OF CONTENTS

Standard Conditions of Approval (COA) apply to this APD. If any deviations to these standards exist or special COAs are required, the section with the deviation or requirement will be checked below.

| <b>☐</b> General Provisions                     |
|---|
| Permit Expiration                               |
| Archaeology, Paleontology, and Historical Sites |
| <b>☐</b> Noxious Weeds                          |
| <b>Special Requirements</b>                     |
| Lesser Prairie-Chicken Timing Stipulations      |
| Ground-level Abandoned Well Marker              |
| Hydrology                                       |
| ☐ Construction                                  |
| Notification                                    |
| Topsoil   |
| Closed Loop System                              |
| Federal Mineral Material Pits                   |
| Well Pads                                       |
| Roads   |
| ☐ Road Section Diagram                          |
| ☐ Production (Post Drilling)                    |
| Well Structures & Facilities                    |
| Pipelines                                       |
| Electric Lines                                  |
| ☐ Interim Reclamation                           |
| Final Abandonment & Reclamation                 |

Page 4 of 24

#### I. GENERAL PROVISIONS

The approval of the Application For Permit To Drill (APD) is in compliance with all applicable laws and regulations: 43 Code of Federal Regulations 3160, the lease terms, Onshore Oil and Gas Orders, Notices To Lessees, New Mexico Oil Conservation Division (NMOCD) Rules, National Historical Preservation Act As Amended, and instructions and orders of the Authorized Officer. Any request for a variance shall be submitted to the Authorized Officer on Form 3160-5, Sundry Notices and Report on Wells.

#### II. PERMIT EXPIRATION

If the permit terminates prior to drilling and drilling cannot be commenced within 60 days after expiration, an operator is required to submit Form 3160-5, Sundry Notices and Reports on Wells, requesting surface reclamation requirements for any surface disturbance. However, if the operator will be able to initiate drilling within 60 days after the expiration of the permit, the operator must have set the conductor pipe in order to allow for an extension of 60 days beyond the expiration date of the APD. (Filing of a Sundry Notice is required for this 60 day extension.)

#### III. ARCHAEOLOGICAL, PALEONTOLOGY & HISTORICAL SITES

Any cultural and/or paleontological resource discovered by the operator or by any person working on the operator's behalf shall immediately report such findings to the Authorized Officer. The operator is fully accountable for the actions of their contractors and subcontractors. The operator shall suspend all operations in the immediate area of such discovery until written authorization to proceed is issued by the Authorized Officer. An evaluation of the discovery shall be made by the Authorized Officer to determine the appropriate actions that shall be required to prevent the loss of significant cultural or scientific values of the discovery. The operator shall be held responsible for the cost of the proper mitigation measures that the Authorized Officer assesses after consultation with the operator on the evaluation and decisions of the discovery. Any unauthorized collection or disturbance of cultural or paleontological resources may result in a shutdown order by the Authorized Officer.

#### IV. NOXIOUS WEEDS

The operator shall be held responsible if noxious weeds become established within the areas of operations. Weed control shall be required on the disturbed land where noxious weeds exist, which includes the roads, pads, associated pipeline corridor, and adjacent land affected by the establishment of weeds due to this action. The operator shall consult with the Authorized Officer for acceptable weed control methods, which include following EPA and BLM requirements and policies.

Page 5 of 24

#### V. SPECIAL REQUIREMENT(S)

#### <u>Timing Limitation Stipulation / Condition of Approval for lesser prairie-chicken:</u>

Oil and gas activities including 3-D geophysical exploration, and drilling will not be allowed in lesser prairie-chicken habitat during the period from March 1st through June 15th annually. During that period, other activities that produce noise or involve human activity, such as the maintenance of oil and gas facilities, pipeline, road, and well pad construction, will be allowed except between 3:00 am and 9:00 am. The 3:00 am to 9:00 am restriction will not apply to normal, around-the-clock operations, such as venting, flaring, or pumping, which do not require a human presence during this period. Additionally, no new drilling will be allowed within up to 200 meters of leks known at the time of permitting. Normal vehicle use on existing roads will not be restricted. Exhaust noise from pump jack engines must be muffled or otherwise controlled so as not to exceed 75 db measured at 30 feet from the source of the noise.

#### **Timing Limitation Exceptions:**

The Carlsbad Field Office will publish an annual map of where the LPC timing and noise stipulations and conditions of approval (Limitations) will apply for the identified year (between March 1 and June 15) based on the latest survey information. The LPC Timing Area map will identify areas which are Habitat Areas (HA), Isolated Population Area (IPA), and Primary Population Area (PPA). The LPC Timing Area map will also have an area in red crosshatch. The red crosshatch area is the only area where an operator is required to submit a request for exception to the LPC Limitations. If an operator is operating outside the red crosshatch area, the LPC Limitations do not apply for that year and an exception to LPC Limitations is not required.

Ground-level Abandoned Well Marker to avoid raptor perching: Upon the plugging and subsequent abandonment of the well, the well marker will be installed at ground level on a plate containing the pertinent information for the plugged well. For more installation details, contact the Carlsbad Field Office at 575-234-5972.

#### **Hvdrology:**

The entire well pad(s) will be bermed to prevent oil, salt, and other chemical contaminants from leaving the well pad. The compacted berm shall be constructed at a minimum of 12 inches with impermeable mineral material (e.g. caliche). Topsoil shall not be used to construct the berm. No water flow from the uphill side(s) of the pad shall be allowed to enter the well pad. The integrity of the berm shall be maintained around the surfaced pad throughout the life of the well and around the downsized pad after interim reclamation has been completed. Any water erosion that may occur due to the construction of the well pad during the life of the well will be quickly corrected and proper measures will be taken to prevent future erosion. Stockpiling of topsoil is required. The top soil shall be stockpiled in an appropriate location to prevent loss of soil due to water or wind erosion and not used for berming or erosion control. If fluid collects within the bermed area, the fluid must be vacuumed into a safe container and disposed of properly at a state approved facility.

Page 6 of 24

Tank battery locations will be lined and bermed. A 20 mil permanent liner will be installed with a 4 oz. felt backing to prevent tears or punctures. Tank battery berms must be large enough to contain 1 ½ times the content of the largest tank or 24 hour production, whichever is greater. Automatic shut off, check valves, or similar systems will be installed for tanks to minimize the effects of catastrophic line failures used in production or drilling.

When crossing ephemeral drainages the pipeline(s) will be buried to a minimum depth of 48 inches from the top of pipe to ground level. Erosion control methods such as gabions and/or rock aprons should be placed on both up and downstream sides of the pipeline crossing. In addition, curled (weed free) wood/straw fiber wattles/logs and/or silt fences should be placed on the downstream side for sediment control during construction and maintained until soils and vegetation have stabilized. Water bars should be placed within the ROW to divert and dissipate surface runoff. A pipeline access road is not permitted to cross these ephemeral drainages. Traffic should be diverted to a preexisting route. Additional seeding may be required in floodplains and drainages to restore energy dissipating vegetation.

Prior to pipeline installation/construction a leak detection plan will be developed. The method(s) could incorporate gauges to detect pressure drops, situating valves and lines so they can be visually inspected periodically or installing electronic sensors to alarm when a leak is present. The leak detection plan will incorporate an automatic shut off system that will be installed for proposed pipelines to minimize the effects of an undesirable event.

Any water erosion that may occur due to the construction of overhead electric line and during the life of the power line will be quickly corrected and proper measures will be taken to prevent future erosion. A power pole should not be placed in drainages, playas, wetlands, riparian areas, or floodplains and must span across the features at a distance away that would not promote further erosion.

#### VI. CONSTRUCTION

#### A. NOTIFICATION

The BLM shall administer compliance and monitor construction of the access road and well pad. Notify the Carlsbad Field Office at (575) 234-5909 at least 3 working days prior to commencing construction of the access road and/or well pad.

When construction operations are being conducted on this well, the operator shall have the approved APD and Conditions of Approval (COA) on the well site and they shall be made available upon request by the Authorized Officer.

#### B. TOPSOIL

The operator shall strip the top portion of the soil (root zone) from the entire well pad area and stockpile the topsoil along the edge of the well pad as depicted in the APD. The root zone is typically six (6) inches in depth. All the stockpiled topsoil will be redistributed over the interim reclamation areas. Topsoil shall not be used for berming the pad or facilities. For final reclamation, the topsoil shall be spread over the entire pad area for seeding preparation.

Other subsoil (below six inches) stockpiles must be completely segregated from the topsoil stockpile. Large rocks or subsoil clods (not evident in the surrounding terrain) must be buried within the approved area for interim and final reclamation.

#### C. CLOSED LOOP SYSTEM

Tanks are required for drilling operations: No Pits.

The operator shall properly dispose of drilling contents at an authorized disposal site.

#### D. FEDERAL MINERAL MATERIALS PIT

Payment shall be made to the BLM prior to removal of any federal mineral materials. Call the Carlsbad Field Office at (575) 234-5972.

#### E. WELL PAD SURFACING

Surfacing of the well pad is not required.

If the operator elects to surface the well pad, the surfacing material may be required to be removed at the time of reclamation. The well pad shall be constructed in a manner which creates the smallest possible surface disturbance, consistent with safety and operational needs.

#### F. EXCLOSURE FENCING (CELLARS & PITS)

Page 8 of 24

#### **Exclosure Fencing**

The operator will install and maintain exclosure fencing for all open well cellars to prevent access to public, livestock, and large forms of wildlife before and after drilling operations until the pit is free of fluids and the operator initiates backfilling. (For examples of exclosure fencing design, refer to BLM's Oil and Gas Gold Book, Exclosure Fence Illustrations, Figure 1, Page 18.)

#### G. ON LEASE ACCESS ROADS

#### Road Width

The access road shall have a driving surface that creates the smallest possible surface disturbance and does not exceed fourteen (14) feet in width. The maximum width of surface disturbance, when constructing the access road, shall not exceed twenty-five (25) feet.

#### **Surfacing**

Surfacing material is not required on the new access road driving surface. If the operator elects to surface the new access road or pad, the surfacing material may be required to be removed at the time of reclamation.

Where possible, no improvements should be made on the unsurfaced access road other than to remove vegetation as necessary, road irregularities, safety issues, or to fill low areas that may sustain standing water.

The Authorized Officer reserves the right to require surfacing of any portion of the access road at any time deemed necessary. Surfacing may be required in the event the road deteriorates, erodes, road traffic increases, or it is determined to be beneficial for future field development. The surfacing depth and type of material will be determined at the time of notification.

#### **Crowning**

Crowning shall be done on the access road driving surface. The road crown shall have a grade of approximately 2% (i.e., a 1" crown on a 14' wide road). The road shall conform to Figure 1; cross section and plans for typical road construction.

#### **Ditching**

Ditching shall be required on both sides of the road.

#### **Turnouts**

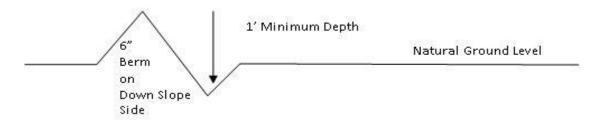
Vehicle turnouts shall be constructed on the road. Turnouts shall be intervisible with interval spacing distance less than 1000 feet. Turnouts shall conform to Figure 1; cross section and plans for typical road construction.

#### **Drainage**

Drainage control systems shall be constructed on the entire length of road (e.g. ditches, sidehill outsloping and insloping, lead-off ditches, culvert installation, and low water crossings).

A typical lead-off ditch has a minimum depth of 1 foot below and a berm of 6 inches above natural ground level. The berm shall be on the down-slope side of the lead-off ditch.

#### **Cross Section of a Typical Lead-off Ditch**



All lead-off ditches shall be graded to drain water with a 1 percent minimum to 3 percent maximum ditch slope. The spacing interval are variable for lead-off ditches and shall be determined according to the formula for spacing intervals of lead-off ditches, but may be amended depending upon existing soil types and centerline road slope (in %);

#### Formula for Spacing Interval of Lead-off Ditches

Example - On a 4% road slope that is 400 feet long, the water flow shall drain water into a lead-off ditch. Spacing interval shall be determined by the following formula:

400 foot road with 4% road slope: 
$$\frac{400'}{4\%} + 100' = 200'$$
 lead-off ditch interval

#### Cattle guards

An appropriately sized cattle guard sufficient to carry out the project shall be installed and maintained at fence/road crossings. Any existing cattle guards on the access road route shall be repaired or replaced if they are damaged or have deteriorated beyond practical use. The operator shall be responsible for the condition of the existing cattle guards that are in place and are utilized during lease operations.

#### **Fence Requirement**

Where entry is granted across a fence line, the fence shall be braced and tied off on both sides of the passageway prior to cutting. The operator shall notify the private surface landowner or the grazing allotment holder prior to crossing any fences.

#### **Public Access**

Public access on this road shall not be restricted by the operator without specific written approval granted by the Authorized Officer.

Page 10 of 24

#### **Construction Steps**

- 1. Salvage topsoil
- 3. Redistribute topsoil4. Revegetate slopes

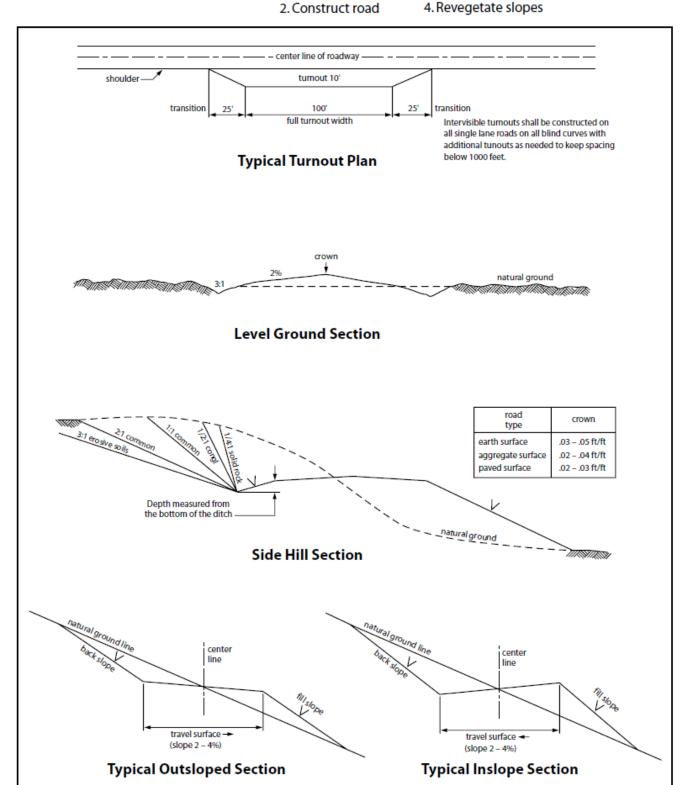


Figure 1. Cross-sections and plans for typical road sections representative of BLM resource or FS local and higher-class roads.

#### VII. PRODUCTION (POST DRILLING)

#### A. WELL STRUCTURES & FACILITIES

#### **Placement of Production Facilities**

Production facilities should be placed on the well pad to allow for maximum interim recontouring and revegetation of the well location.

#### **Exclosure Netting (Open-top Tanks)**

Immediately following active drilling or completion operations, the operator will take actions necessary to prevent wildlife and livestock access, including avian wildlife, to all open-topped tanks that contain or have the potential to contain salinity sufficient to cause harm to wildlife or livestock, hydrocarbons, or Resource Conservation and Recovery Act of 1976-exempt hazardous substances. At a minimum, the operator will net, screen, or cover open-topped tanks to exclude wildlife and livestock and prevent mortality. If the operator uses netting, the operator will cover and secure the open portion of the tank to prevent wildlife entry. The operator will net, screen, or cover the tanks until the operator removes the tanks from the location or the tanks no longer contain substances that could be harmful to wildlife or livestock. Use a maximum netting mesh size of 1½ inches. The netting must not be in contact with fluids and must not have holes or gaps.

#### Chemical and Fuel Secondary Containment and Exclosure Screening

The operator will prevent all hazardous, poisonous, flammable, and toxic substances from coming into contact with soil and water. At a minimum, the operator will install and maintain an impervious secondary containment system for any tank or barrel containing hazardous, poisonous, flammable, or toxic substances sufficient to contain the contents of the tank or barrel and any drips, leaks, and anticipated precipitation. The operator will dispose of fluids within the containment system that do not meet applicable state or U. S. Environmental Protection Agency livestock water standards in accordance with state law; the operator must not drain the fluids to the soil or ground. The operator will design, construct, and maintain all secondary containment systems to prevent wildlife and livestock exposure to harmful substances. At a minimum, the operator will install effective wildlife and livestock exclosure systems such as fencing, netting, expanded metal mesh, lids, and grate covers. Use a maximum netting mesh size of 1½ inches.

#### **Open-Vent Exhaust Stack Exclosures**

The operator will construct, modify, equip, and maintain all open-vent exhaust stacks on production equipment to prevent birds and bats from entering, and to discourage perching, roosting, and nesting. (*Recommended exclosure structures on open-vent exhaust stacks are in the shape of a cone.*) Production equipment includes, but may not be limited to, tanks, heater-treaters, separators, dehydrators, flare stacks, in-line units, and compressor mufflers.

#### **Containment Structures**

Proposed production facilities such as storage tanks and other vessels will have a secondary containment structure that is constructed to hold the capacity of 1.5 times the largest tank, plus freeboard to account for precipitation, unless more stringent protective requirements are deemed necessary.

#### **Painting Requirement**

All above-ground structures including meter housing that are not subject to safety requirements shall be painted a flat non-reflective paint color, **Shale Green** from the BLM Standard Environmental Color Chart (CC-001: June 2008).

#### B. PIPELINES

#### **BURIED PIPELINE STIPULATIONS**

A copy of the application (Grant, APD, or Sundry Notice) and attachments, including conditions of approval, survey plat and/or map, will be on location during construction. BLM personnel may request to you a copy of your permit during construction to ensure compliance with all stipulations.

Holder agrees to comply with the following stipulations to the satisfaction of the Authorized Officer:

- 1. The Holder shall indemnify the United States against any liability for damage to life or property arising from the occupancy or use of public lands under this grant.
- 2. The Holder shall comply with all applicable Federal laws and regulations existing or hereafter enacted or promulgated. In any event, the holder shall comply with the Toxic Substances Control Act of 1976 as amended, 15 USC 2601 et seq. (1982) with regards to any toxic substances that are used, generated by or stored on the right-of-way or on facilities authorized under this right-of-way grant. (See 40 CFR Part 702-799 and especially, provisions on polychlorinated biphenyls, 40 CFR 761.1-761.193.) Additionally, any release of toxic substances (leaks, spills, etc.) in excess of the reportable quantity established by 40 CFR Part 117 shall be reported as required by the Comprehensive Environmental Response, Compensation, and Liability Act, section 102b. A copy of any report required or requested by any Federal agency or State government as a result of a reportable release or spill of any toxic substances shall be furnished to the authorized officer concurrent with the filing of the reports to the involved Federal agency or State government.
- 3. The holder agrees to indemnify the United States against any liability arising from the release of any hazardous substance or hazardous waste (as these terms are defined in the Comprehensive Environmental Response, Compensation and Liability Act of 1980, 42 U.S.C. 9601, et seq. or the Resource Conservation and Recovery Act, 42 U.S.C.6901, et seq.) on the Right-of-Way (unless the release or threatened release is wholly unrelated to the Right-of-Way holder's activity on the Right-of-Way), or resulting from the activity of the Right-of-Way holder on the Right-of-Way. This agreement applies without regard to whether a release is caused by the holder, its agent, or unrelated third parties.

Page 13 of 24

- 4. If, during any phase of the construction, operation, maintenance, or termination of the pipeline, any oil or other pollutant should be discharged from the pipeline system, impacting Federal lands, the control and total removal, disposal, and cleaning up of such oil or other pollutant, wherever found, shall be the responsibility of holder, regardless of fault. Upon failure of holder to control, dispose of, or clean up such discharge on or affecting Federal lands, or to repair all damages resulting therefrom, on the Federal lands, the Authorized Officer may take such measures as he deems necessary to control and clean up the discharge and restore the area, including where appropriate, the aquatic environment and fish and wildlife habitats, at the full expense of the holder. Such action by the Authorized Officer shall not relieve holder of any responsibility as provided herein.
- 5. All construction and maintenance activity will be confined to the authorized right-of-way.
- 6. The pipeline will be buried with a minimum cover of 36 inches between the top of the pipe and ground level.
- 7. The maximum allowable disturbance for construction in this right-of-way will be **30** feet:
  - Blading of vegetation within the right-of-way will be allowed: maximum width of blading operations will not exceed <u>30</u> feet. The trench is included in this area. (*Blading is defined as the complete removal of brush and ground vegetation.*)
  - Clearing of brush species within the right-of-way will be allowed: maximum width of clearing operations will not exceed 30 feet. The trench and bladed area are included in this area. (Clearing is defined as the removal of brush while leaving ground vegetation (grasses, weeds, etc.) intact. Clearing is best accomplished by holding the blade 4 to 6 inches above the ground surface.)
  - The remaining area of the right-of-way (if any) shall only be disturbed by compressing the vegetation. (*Compressing can be caused by vehicle tires, placement of equipment, etc.*)
- 8. The holder shall stockpile an adequate amount of topsoil where blading is allowed. The topsoil to be stripped is approximately \_\_\_6\_\_ inches in depth. The topsoil will be segregated from other spoil piles from trench construction. The topsoil will be evenly distributed over the bladed area for the preparation of seeding.
- 9. The holder shall minimize disturbance to existing fences and other improvements on public lands. The holder is required to promptly repair improvements to at least their former state. Functional use of these improvements will be maintained at all times. The holder will contact the owner of any improvements prior to disturbing them. When necessary to pass through a fence line, the fence shall be braced on both sides of the passageway prior to cutting of the fence. No permanent gates will be allowed unless approved by the Authorized Officer.

- 10. Vegetation, soil, and rocks left as a result of construction or maintenance activity will be randomly scattered on this right-of-way and will not be left in rows, piles, or berms, unless otherwise approved by the Authorized Officer. The entire right-of-way shall be recontoured to match the surrounding landscape. The backfilled soil shall be compacted and a 6 inch berm will be left over the ditch line to allow for settling back to grade.
- 11. In those areas where erosion control structures are required to stabilize soil conditions, the holder will install such structures as are suitable for the specific soil conditions being encountered and which are in accordance with sound resource management practices.
- 12. The holder will reseed all disturbed areas. Seeding will be done according to the attached seeding requirements, using the following seed mix.

| ( ) seed mixture 1     | ( ) seed mixture 3          |
|------------------------|-----------------------------|
| ( ) seed mixture 2     | ( ) seed mixture 4          |
| (X) seed mixture 2/LPC | ( ) Aplomado Falcon Mixture |

- 13. All above-ground structures not subject to safety requirements shall be painted by the holder to blend with the natural color of the landscape. The paint used shall be color which simulates "Standard Environmental Colors" **Shale Green**, Munsell Soil Color No. 5Y 4/2.
- 14. The pipeline will be identified by signs at the point of origin and completion of the right-of-way and at all road crossings. At a minimum, signs will state the holder's name, BLM serial number, and the product being transported. All signs and information thereon will be posted in a permanent, conspicuous manner, and will be maintained in a legible condition for the life of the pipeline.
- 15. The holder shall not use the pipeline route as a road for purposes other than routine maintenance as determined necessary by the Authorized Officer in consultation with the holder before maintenance begins. The holder will take whatever steps are necessary to ensure that the pipeline route is not used as a roadway. As determined necessary during the life of the pipeline, the Authorized Officer may ask the holder to construct temporary deterrence structures.
- 16. Any cultural and/or paleontological resources (historic or prehistoric site or object) discovered by the holder, or any person working on his behalf, on public or Federal land shall be immediately reported to the Authorized Officer. Holder shall suspend all operations in the immediate area of such discovery until written authorization to proceed is issued by the Authorized Officer. An evaluation of the discovery will be made by the Authorized Officer to determine appropriate actions to prevent the loss of significant cultural or scientific values. The holder will be responsible for the cost of evaluation and any decision as to proper mitigation measures will be made by the Authorized Officer after consulting with the holder.

- 17. The operator shall be held responsible if noxious weeds become established within the areas of operations. Weed control shall be required on the disturbed land where noxious weeds exist, which includes associated roads, pipeline corridor and adjacent land affected by the establishment of weeds due to this action. The operator shall consult with the Authorized Officer for acceptable weed control methods, which include following EPA and BLM requirements and policies.
- 18. <u>Escape Ramps</u> The operator will construct and maintain pipeline/utility trenches [that are not otherwise fenced, screened, or netted] to prevent livestock, wildlife, and humans from becoming entrapped. At a minimum, the operator will construct and maintain escape ramps, ladders, or other methods of avian and terrestrial wildlife escape in the trenches according to the following criteria:
  - a. Any trench left open for eight (8) hours or less is not required to have escape ramps; however, before the trench is backfilled, the contractor/operator shall inspect the trench for wildlife, remove all trapped wildlife, and release them at least 100 yards from the trench
  - b. For trenches left open for eight (8) hours or more, earthen escape ramps (built at no more than a 30 degree slope and spaced no more than 500 feet apart) shall be placed in the trench.

#### STANDARD STIPULATIONS FOR SURFACE INSTALLED PIPELINES

A copy of the application (Grant, Sundry Notice, APD) and attachments, including stipulations, survey plat and/or map, will be on location during construction. BLM personnel may request to you a copy of your permit during construction to ensure compliance with all stipulations.

Holder agrees to comply with the following stipulations to the satisfaction of the Authorized Officer:

- 1. The holder shall indemnify the United States against any liability for damage to life or property arising from the occupancy or use of public lands under this grant.
- 2. The holder shall comply with all applicable Federal laws and regulations existing or hereafter enacted or promulgated. In any event, the holder shall comply with the Toxic Substances Control Act of 1976 as amended, 15 USC 2601 et seq. (1982) with regards to any toxic substances that are used, generated by or stored on the right-of-way or on facilities authorized under this right-of-way grant. (See 40 CFR, Part 702-799 and especially, provisions on polychlorinated biphenyls, 40 CFR 761.1-761.193.) Additionally, any release of toxic substances (leaks, spills, etc.) in excess of the reportable quantity established by 40 CFR, Part 117 shall be reported as required by the Comprehensive Environmental Response, Compensation, and Liability Act, section 102b. A copy of any report required or requested by any Federal agency or State government as a result of a reportable release or spill of any toxic substances shall be furnished to the authorized officer concurrent with the filing of the reports to the involved Federal agency or State government.
- 3. The holder agrees to indemnify the United States against any liability arising from the

Page 16 of 24

release of any hazardous substance or hazardous waste (as these terms are defined in the Comprehensive Environmental Response, Compensation and Liability Act of 1980, 42 U.S.C. 9601, et seq. or the Resource Conservation and Recovery Act, 42 U.S.C. 6901, et seq.) on the Right-of-Way (unless the release or threatened release is wholly unrelated to activity of the Right-of-Way holder's activity on the Right-of-Way), or resulting from the activity of the Right-of-Way holder on the Right-of-Way. This agreement applies without regard to whether a release is caused by the holder, its agent, or unrelated third parties.

- 4. The holder shall be liable for damage or injury to the United States to the extent provided by 43 CFR Sec. 2883.1-4. The holder shall be held to a standard of strict liability for damage or injury to the United States resulting from pipe rupture, fire, or spills caused or substantially aggravated by any of the following within the right-of-way or permit area:
  - a. Activities of the holder including, but not limited to construction, operation, maintenance, and termination of the facility.
  - b. Activities of other parties including, but not limited to:
    - (1) Land clearing.
    - (2) Earth-disturbing and earth-moving work.
    - (3) Blasting.
    - (4) Vandalism and sabotage.
  - c. Acts of God.

The maximum limitation for such strict liability damages shall not exceed one million dollars (\$1,000,000) for any one event, and any liability in excess of such amount shall be determined by the ordinary rules of negligence of the jurisdiction in which the damage or injury occurred.

This section shall not impose strict liability for damage or injury resulting primarily from an act of war or from the negligent acts or omissions of the United States.

5. If, during any phase of the construction, operation, maintenance, or termination of the pipeline, any oil, salt water, or other pollutant should be discharged from the pipeline system, impacting Federal lands, the control and total removal, disposal, and cleaning up of such oil, salt water, or other pollutant, wherever found, shall be the responsibility of the holder, regardless of fault. Upon failure of the holder to control, dispose of, or clean up such discharge on or affecting Federal lands, or to repair all damages resulting therefrom, on the Federal lands, the Authorized Officer may take such measures as he deems necessary to control and clean up the discharge and restore the area, including, where appropriate, the aquatic environment and fish and wildlife habitats, at the full expense of the holder. Such action by the Authorized Officer shall not relieve the holder of any responsibility as provided herein.

| 6. All construct | ion and | maintenance | e activity will be confined to the authorized right-of- |
|------------------|---------|-------------|---|
| way width of     | 20      | feet.       | . If the pipeline route follows an existing road or     |

buried pipeline right-of-way, the surface pipeline must be installed no farther than 10 feet from the edge of the road or buried pipeline right-of-way. If existing surface pipelines prevent this distance, the proposed surface pipeline must be installed immediately adjacent to the outer surface pipeline. All construction and maintenance activity will be confined to existing roads or right-of-ways.

- 7. No blading or clearing of any vegetation will be allowed unless approved in writing by the Authorized Officer.
- 8. The holder shall install the pipeline on the surface in such a manner that will minimize suspension of the pipeline across low areas in the terrain. In hummocky of duney areas, the pipeline will be "snaked" around hummocks and dunes rather then suspended across these features.
- 9. The pipeline shall be buried with a minimum of <u>24</u> inches under all roads, "two-tracks," and trails. Burial of the pipe will continue for 20 feet on each side of each crossing. The condition of the road, upon completion of construction, shall be returned to at least its former state with no bumps or dips remaining in the road surface.
- 10. The holder shall minimize disturbance to existing fences and other improvements on public lands. The holder is required to promptly repair improvements to at least their former state. Functional use of these improvements will be maintained at all times. The holder will contact the owner of any improvements prior to disturbing them. When necessary to pass through a fence line, the fence shall be braced on both sides of the passageway prior to cutting of the fence. No permanent gates will be allowed unless approved by the Authorized Officer.
- 11. In those areas where erosion control structures are required to stabilize soil conditions, the holder will install such structures as are suitable for the specific soil conditions being encountered and which are in accordance with sound resource management practices.
- 12. Excluding the pipe, all above-ground structures not subject to safety requirement shall be painted by the holder to blend with the natural color of the landscape. The paint used shall be a color which simulates "Standard Environmental Colors" **Shale Green**, Munsell Soil Color No. 5Y 4/2; designated by the Rocky Mountain Five State Interagency Committee.
- 13. The pipeline will be identified by signs at the point of origin and completion of the right-of-way and at all road crossings. At a minimum, signs will state the holder's name, BLM serial number, and the product being transported. Signs will be maintained in a legible condition for the life of the pipeline.
- 14. The holder shall not use the pipeline route as a road for purposes other than routine maintenance as determined necessary by the Authorized Officer in consultation with the holder. The holder will take whatever steps are necessary to ensure that the pipeline

route is not used as a roadway.

- 15. Any cultural and/or paleontological resource (historic or prehistoric site or object) discovered by the holder, or any person working on his behalf, on public or Federal land shall be immediately reported to the authorized officer. Holder shall suspend all operations in the immediate area of such discovery until written authorization to proceed is issued by the authorized officer. An evaluation of the discovery will be made by the authorized officer to determine appropriate cultural or scientific values. The holder will be responsible for the cost of evaluation and any decision as to proper mitigation measures will be made by the authorized officer after consulting with the holder.
- 16. The operator shall be held responsible if noxious weeds become established within the areas of operations. Weed control shall be required on the disturbed land where noxious weeds exist, which includes the roads, powerline corridor, and adjacent land affected by the establishment of weeds due to this action. The operator shall consult with the Authorized Officer for acceptable weed control methods, which include following EPA and BLM requirements and policies.
- 17. Surface pipelines must be less than or equal to 4 inches and a working pressure below 125 psi.

#### 18. Special Stipulations:

- a. <u>Lesser Prairie-Chicken:</u> Oil and gas activities will not be allowed in lesser prairie-chicken habitat during the period from March 1st through June 15th annually. During that period, other activities that produce noise or involve human activity, such as the maintenance of oil and gas facilities and pipeline, road, and well pad construction, will be allowed except between 3:00 am and 9:00 am. The 3:00 am to 9:00 am restriction will not apply to normal, around-the-clock operations, such as venting, flaring, or pumping, which do not require a human presence during this period. Normal vehicle use on existing roads will not be restricted.
- b. This authorization is subject to your Certificate of Participation and/or Certificate of Inclusion under the New Mexico Candidate Conservation Agreement. Because it involves surface disturbing activities covered under your Certificate, your Habitat Conservation Fund Account with the Center of Excellence for Hazardous Materials Management (CEHMM) will be debited according to Exhibit B Part 2 of the Certificate of Participation.

#### C. ELECTRIC LINES

STANDARD STIPULATIONS FOR OVERHEAD ELECTRIC DISTRIBUTION LINES

A copy of the grant and attachments, including stipulations, survey plat and/or map, will be on location during construction. BLM personnel may request to you a copy of your permit during construction to ensure compliance with all stipulations.

Holder agrees to comply with the following stipulations to the satisfaction of the Authorized Officer:

- 1. The holder shall indemnify the United States against any liability for damage to life or property arising from the occupancy or use of public lands under this grant.
- 2. The holder shall comply with all applicable Federal laws and regulations existing or hereafter enacted or promulgated. In any event, the holder shall comply with the Toxic Substances Control Act of 1976 as amended, 15 USC 2601 et seq. (1982) with regards to any toxic substances that are used, generated by or stored on the right-of-way or on facilities authorized under this right-of-way grant. (See 40 CFR, Part 702-799 and especially, provisions on polychlorinated biphenyls, 40 CFR 761.1-761.193.) Additionally, any release of toxic substances (leaks, spills, etc.) in excess of the reportable quantity established by 40 CFR, Part 117 shall be reported as required by the Comprehensive Environmental Response, Compensation, and Liability Act, section 102b. A copy of any report required or requested by any Federal agency or State government as a result of a reportable release or spill of any toxic substances shall be furnished to the authorized officer concurrent with the filing of the reports to the involved Federal agency or State government.
- 3. The holder agrees to indemnify the United States against any liability arising from the release of any hazardous substance or hazardous waste (as these terms are defined in the Comprehensive Environmental Response, Compensation and Liability Act of 1980, 42 U.S.C. 9601, et seq. or the Resource Conservation and Recovery Act, 42 U.S.C. 6901, et seq.) on the Right-of-Way (unless the release or threatened release is wholly unrelated to the Right-of-Way holder's activity on the Right-of-Way), or resulting from the activity of the Right-of-Way holder on the Right-of-Way. This agreement applies without regard to whether a release is caused by the holder, its agent, or unrelated third parties.
- 4. There will be no clearing or blading of the right-of-way unless otherwise agreed to in writing by the Authorized Officer.
- 5. Power lines shall be constructed and designed in accordance to standards outlined in "Suggested Practices for Avian Protection on Power lines: The State of the Art in 2006" Edison Electric Institute, APLIC, and the California Energy Commission 2006. The holder shall assume the burden and expense of proving that pole designs not shown in the above publication deter raptor perching, roosting, and nesting. Such proof shall be provided by a raptor expert approved by the Authorized Officer. The BLM reserves the right to require modification or additions to all powerline structures placed on this right-of-way, should they be necessary to ensure the safety of large perching birds. Such modifications and/or additions shall be made by the holder without liability or expense to the United States.

Raptor deterrence will consist of but not limited to the following: triangle perch discouragers shall be placed on each side of the cross arms and a nonconductive perching

deterrence shall be placed on all vertical poles that extend past the cross arms.

- 6. The holder shall minimize disturbance to existing fences and other improvements on public lands. The holder is required to promptly repair improvements to at least their former state. Functional use of these improvements will be maintained at all times. The holder will contact the owner of any improvements prior to disturbing them. When necessary to pass through a fence line, the fence shall be braced on both sides of the passageway prior to cutting the fence. No permanent gates will be allowed unless approved by the Authorized Officer.
- 7. The BLM serial number assigned to this authorization shall be posted in a permanent, conspicuous manner where the power line crosses roads and at all serviced facilities. Numbers will be at least two inches high and will be affixed to the pole nearest the road crossing and at the facilities served.
- 8. Upon cancellation, relinquishment, or expiration of this grant, the holder shall comply with those abandonment procedures as prescribed by the Authorized Officer.
- 9. All surface structures (poles, lines, transformers, etc.) shall be removed within 180 days of abandonment, relinquishment, or termination of use of the serviced facility or facilities or within 180 days of abandonment, relinquishment, cancellation, or expiration of this grant, whichever comes first. This will not apply where the power line extends service to an active, adjoining facility or facilities.
- 10. Any cultural and/or paleontological resource (historic or prehistoric site or object) discovered by the holder, or any person working on his behalf, on public or Federal land shall be immediately reported to the Authorized Officer. Holder shall suspend all operations in the immediate area of such discovery until written authorization to proceed is issued by the Authorized Officer. An evaluation of the discovery will be made by the Authorized Officer to determine appropriate actions to prevent the loss of significant cultural or scientific values. The holder will be responsible for the cost of evaluation and any decision as to proper mitigation measures will be made by the Authorized Officer after consulting with the holder.

#### 11. Special Stipulations:

- For reclamation remove poles, lines, transformer, etc. and dispose of properly.
- Fill in any holes from the poles removed.

#### VIII. INTERIM RECLAMATION

During the life of the development, all disturbed areas not needed for active support of production operations should undergo interim reclamation in order to minimize the environmental impacts of development on other resources and uses.

Within six (6) months of well completion, operators should work with BLM surface management specialists (Jim Amos: 575-234-5909) to devise the best strategies to reduce the size of the location. Interim reclamation should allow for remedial well operations, as well as safe and efficient removal of oil and gas.

During reclamation, the removal of caliche is important to increasing the success of revegetating the site. Removed caliche that is free of contaminants may be used for road repairs, fire walls or for building other roads and locations. In order to operate the well or complete workover operations, it may be necessary to drive, park and operate on restored interim vegetation within the previously disturbed area. Disturbing revegetated areas for production or workover operations will be allowed. If there is significant disturbance and loss of vegetation, the area will need to be revegetated. Communicate with the appropriate BLM office for any exceptions/exemptions if needed.

All disturbed areas after they have been satisfactorily prepared need to be reseeded with the seed mixture provided below.

Upon completion of interim reclamation, the operator shall submit a Sundry Notices and Reports on Wells, Subsequent Report of Reclamation (Form 3160-5).

#### IX. FINAL ABANDONMENT & RECLAMATION

At final abandonment, well locations, production facilities, and access roads must undergo "final" reclamation so that the character and productivity of the land are restored.

Earthwork for final reclamation must be completed within six (6) months of well plugging. All pads, pits, facility locations and roads must be reclaimed to a satisfactory revegetated, safe, and stable condition, unless an agreement is made with the landowner or BLM to keep the road and/or pad intact.

After all disturbed areas have been satisfactorily prepared, these areas need to be revegetated with the seed mixture provided below. Seeding should be accomplished by drilling on the contour whenever practical or by other approved methods. Seeding may need to be repeated until revegetation is successful, as determined by the BLM.

Operators shall contact a BLM surface protection specialist prior to surface abandonment operations for site specific objectives (Jim Amos: 575-234-5909).

### X. Special Stipulations

Range:

Livestock Watering Requirement

Any damage to structures that provide water to livestock throughout the life of the well, caused by operations from the well site, must be immediately corrected by the operator. The operator must

| notify the BLM office (575-234-5972) and the private surface landowner or the grazing allotment holder if any damage occurs to structures that provide water to livestock. |
|--|
|  |
|  |
|  |
|  |
|  |

#### Seed Mixture for LPC Sand/Shinnery Sites

Holder shall seed all disturbed areas with the seed mixture listed below. The seed mixture shall be planted in the amounts specified in pounds of pure live seed (PLS)\* per acre. There shall be no primary or secondary noxious weeds in the seed mixture. Seed will be tested and the viability testing of seed shall be done in accordance with State law(s) and within nine (9) months prior to purchase. Commercial seed shall be either certified or registered seed. The seed container shall be tagged in accordance with State law(s) and available for inspection by the Authorized Officer.

Seed will be planted using a drill equipped with a depth regulator to ensure proper depth of planting where drilling is possible. The seed mixture will be evenly and uniformly planted over the disturbed area (smaller/heavier seeds have a tendency to drop the bottom of the drill and are planted first). Holder shall take appropriate measures to ensure this does not occur. Where drilling is not possible, seed will be broadcast and the area shall be raked or chained to cover the seed. When broadcasting the seed, the pounds per acre are to be doubled. Seeding shall be repeated until a satisfactory stand is established as determined by the Authorized Officer. Evaluation of growth may not be made before completion of at least one full growing season after seeding.

Species to be planted in pounds of pure live seed\* per acre:

| <u>Species</u>  | <u>lb/acre</u>   |
|---|--|
| Plains Bristlegrass Sand Bluestem Little Bluestem Big Bluestem Plains Coreopsis | 5lbs/A<br>5lbs/A<br>3lbs/A<br>6lbs/A<br>2lbs/A<br>1lbs/A |
| Sand Dropseed   | TIDS/A   |

\*Pounds of pure live seed:

Pounds of seed **x** percent purity **x** percent germination = pounds pure live seed

# PECOS DISTRICT DRILLING CONDITIONS OF APPROVAL

OPERATOR'S NAME: EOG Resources Incorporated
WELL NAME & NO.: Pegasus 3 Fed Com 702H
LOCATION: Sec 3-24S-32E-NMP
COUNTY: Lea County, New Mexico

COA

| H2S                  | O Yes            | • No             |              |
|----------------------|------------------|------------------|--------------|
| Potash               | None             | Secretary        | © R-111-P    |
| Cave/Karst Potential | • Low            | Medium           | O High       |
| Cave/Karst Potential | Critical         |                  |              |
| Variance             | O None           | Flex Hose        | Other        |
| Wellhead             | Conventional     | • Multibowl      | O Both       |
| Other                | ☐4 String Area   | ☐ Capitan Reef   | □WIPP        |
| Other                | ☐ Fluid Filled   | ☐ Cement Squeeze | ☐ Pilot Hole |
| Special Requirements | ☐ Water Disposal | <b>☑</b> COM     | □ Unit       |

#### A. HYDROGEN SULFIDE

Hydrogen Sulfide (H2S) monitors shall be installed prior to drilling out the surface shoe. If H2S is detected in concentrations greater than 100 ppm, the Hydrogen Sulfide area shall meet Onshore Order 6 requirements, which includes equipment and personnel/public protection items. If Hydrogen Sulfide is encountered, provide measured values and formations to the BLM.

#### **B. CASING**

- 1. The 13-3/8 inch surface casing shall be set at approximately 1275 feet (a minimum of 25 feet (Lea County) into the Rustler Anhydrite and above the salt) and cemented to the surface.
  - a. If cement does not circulate to the surface, the appropriate BLM office shall be notified and a temperature survey utilizing an electronic type temperature survey with surface log readout will be used or a cement bond log shall be run to verify the top of the cement. Temperature survey will be run a minimum of six hours after pumping cement and ideally between 8-10 hours after completing the cement job.
  - b. Wait on cement (WOC) time for a primary cement job will be a minimum of **8** hours or 500 pounds compressive strength, whichever is greater. (This is to include the lead cement)
  - c. Wait on cement (WOC) time for a remedial job will be a minimum of 4 hours

- after bringing cement to surface or 500 pounds compressive strength, whichever is greater.
- d. If cement falls back, remedial cementing will be done prior to drilling out that string.
- 2. The minimum required fill of cement behind the 9-5/8 inch intermediate casing is:
  - Cement to surface. If cement does not circulate see B.1.a, c-d above.
- 3. The minimum required fill of cement behind the 5-1/2 inch production casing is:
  - Cement should tie-back at least **200 feet** into previous casing string. Operator shall provide method of verification.

#### C. PRESSURE CONTROL

- 1. Variance approved to use flex line from BOP to choke manifold. Manufacturer's specification to be readily available. No external damage to flex line. Flex line to be installed as straight as possible (no hard bends).'
- 2. Operator has proposed a multi-bowl wellhead assembly. This assembly will only be tested when installed on the surface casing. Minimum working pressure of the blowout preventer (BOP) and related equipment (BOPE) required for drilling below the surface casing shoe shall be **10,000 (10M)** psi.
  - a. Wellhead shall be installed by manufacturer's representatives, submit documentation with subsequent sundry.
  - b. If the welding is performed by a third party, the manufacturer's representative shall monitor the temperature to verify that it does not exceed the maximum temperature of the seal.
  - c. Manufacturer representative shall install the test plug for the initial BOP test.
  - d. If the cement does not circulate and one inch operations would have been possible with a standard wellhead, the well head shall be cut off, cementing operations performed and another wellhead installed.
  - e. Whenever any seal subject to test pressure is broken, all the tests in OOGO2.III.A.2.i must be followed.

#### D. SPECIAL REQUIREMENT (S)

1. Operator has been approved for their alternate casing design with a traditional cement job or Bradenhead squeeze. Any deviation from the approved casing plan should follow the sundry process.

#### **Communitization Agreement**

• The operator will submit a Communitization Agreement to the Santa Fe Office, 301 Dinosaur Trail Santa Fe, New Mexico 87508, at least 90 days before the anticipated date of first production from a well subject to a spacing order issued by the New

Mexico Oil Conservation Division. The Communitization Agreement will include the signatures of all working interest owners in all Federal and Indian leases subject to the Communitization Agreement (i.e., operating rights owners and lessees of record), or certification that the operator has obtained the written signatures of all such owners and will make those signatures available to the BLM immediately upon request.

- If the operator does not comply with this condition of approval, the BLM may take enforcement actions that include, but are not limited to, those specified in 43 CFR 3163.1.
- In addition, the well sign shall include the surface and bottom hole lease numbers. When the Communitization Agreement number is known, it shall also be on the sign.

## GENERAL REQUIREMENTS

The BLM is to be notified in advance for a representative to witness:

- a. Spudding well (minimum of 24 hours)
- b. Setting and/or Cementing of all casing strings (minimum of 4 hours)
- c. BOPE tests (minimum of 4 hours)
  - Eddy County
     Call the Carlsbad Field Office, 620 East Greene St., Carlsbad, NM 88220, (575) 361-2822
  - Lea County
     Call the Hobbs Field Station, 414 West Taylor, Hobbs NM 88240, (575)
     393-3612
- 1. Unless the production casing has been run and cemented or the well has been properly plugged, the drilling rig shall not be removed from over the hole without prior approval.
  - a. In the event the operator has proposed to drill multiple wells utilizing a skid/walking rig. Operator shall secure the wellbore on the current well, after installing and testing the wellhead, by installing a blind flange of like pressure rating to the wellhead and a pressure gauge that can be monitored while drilling is performed on the other well(s).
  - b. When the operator proposes to set surface casing with Spudder Rig
    - Notify the BLM when moving in and removing the Spudder Rig.
    - Notify the BLM when moving in the 2<sup>nd</sup> Rig. Rig to be moved in within 90 days of notification that Spudder Rig has left the location.
    - BOP/BOPE test to be conducted per Onshore Oil and Gas Order No. 2 as soon as 2nd Rig is rigged up on well.

- 2. Floor controls are required for 3M or Greater systems. These controls will be on the rig floor, unobstructed, readily accessible to the driller and will be operational at all times during drilling and/or completion activities. Rig floor is defined as the area immediately around the rotary table; the area immediately above the substructure on which the draw works are located, this does not include the dog house or stairway area.
- 3. The record of the drilling rate along with the GR/N well log run from TD to surface (horizontal well vertical portion of hole) shall be submitted to the BLM office as well as all other logs run on the borehole 30 days from completion. If available, a digital copy of the logs is to be submitted in addition to the paper copies. The Rustler top and top and bottom of Salt are to be recorded on the Completion Report.

#### A. CASING

- 1. Changes to the approved APD casing program need prior approval if the items substituted are of lesser grade or different casing size or are Non-API. The Operator can exchange the components of the proposal with that of superior strength (i.e. changing from J-55 to N-80, or from 36# to 40#). Changes to the approved cement program need prior approval if the altered cement plan has less volume or strength or if the changes are substantial (i.e. Multistage tool, ECP, etc.). The initial wellhead installed on the well will remain on the well with spools used as needed.
- 2. Wait on cement (WOC) for Potash Areas: After cementing but before commencing any tests, the casing string shall stand cemented under pressure until both of the following conditions have been met: 1) cement reaches a minimum compressive strength of 500 psi for all cement blends, 2) until cement has been in place at least 24 hours. WOC time will be recorded in the driller's log. The casing intergrity test can be done (prior to the cement setting up) immediately after bumping the plug.
- 3. Wait on cement (WOC) for Water Basin: After cementing but before commencing any tests, the casing string shall stand cemented under pressure until both of the following conditions have been met: 1) cement reaches a minimum compressive strength of 500 psi at the shoe, 2) until cement has been in place at least 8 hours. WOC time will be recorded in the driller's log. See individual casing strings for details regarding lead cement slurry requirements. The casing intergrity test can be done (prior to the cement setting up) immediately after bumping the plug.
- 4. Provide compressive strengths including hours to reach required 500 pounds compressive strength prior to cementing each casing string. Have well specific cement details onsite prior to pumping the cement for each casing string.
- 5. No pea gravel permitted for remedial or fall back remedial without prior authorization from the BLM engineer.

- 6. On that portion of any well approved for a 5M BOPE system or greater, a pressure integrity test of each casing shoe shall be performed. Formation at the shoe shall be tested to a minimum of the mud weight equivalent anticipated to control the formation pressure to the next casing depth or at total depth of the well. This test shall be performed before drilling more than 20 feet of new hole.
- 7. If hardband drill pipe is rotated inside casing, returns will be monitored for metal. If metal is found in samples, drill pipe will be pulled and rubber protectors which have a larger diameter than the tool joints of the drill pipe will be installed prior to continuing drilling operations.
- 8. Whenever a casing string is cemented in the R-111-P potash area, the NMOCD requirements shall be followed.

#### B. PRESSURE CONTROL

- 1. All blowout preventer (BOP) and related equipment (BOPE) shall comply with well control requirements as described in Onshore Oil and Gas Order No. 2 and API RP 53 Sec. 17.
- 2. If a variance is approved for a flexible hose to be installed from the BOP to the choke manifold, the following requirements apply: The flex line must meet the requirements of API 16C. Check condition of flexible line from BOP to choke manifold, replace if exterior is damaged or if line fails test. Line to be as straight as possible with no hard bends and is to be anchored according to Manufacturer's requirements. The flexible hose can be exchanged with a hose of equal size and equal or greater pressure rating. Anchor requirements, specification sheet and hydrostatic pressure test certification matching the hose in service, to be onsite for review. These documents shall be posted in the company man's trailer and on the rig floor.
- 3. 5M or higher system requires an HCR valve, remote kill line and annular to match. The remote kill line is to be installed prior to testing the system and tested to stack pressure.
- 4. If the operator has proposed a multi-bowl wellhead assembly in the APD. The following requirements must be met:
  - a. Wellhead shall be installed by manufacturer's representatives, submit documentation with subsequent sundry.
  - b. If the welding is performed by a third party, the manufacturer's representative shall monitor the temperature to verify that it does not exceed the maximum temperature of the seal.
  - c. Manufacturer representative shall install the test plug for the initial BOP test.
  - d. Whenever any seal subject to test pressure is broken, all the tests in OOGO2.III.A.2.i must be followed.

- e. If the cement does not circulate and one inch operations would have been possible with a standard wellhead, the well head shall be cut off, cementing operations performed and another wellhead installed.
- 5. The appropriate BLM office shall be notified a minimum of 4 hours in advance for a representative to witness the tests.
  - a. In a water basin, for all casing strings utilizing slips, these are to be set as soon as the crew and rig are ready and any fallback cement remediation has been done. The casing cut-off and BOP installation can be initiated four hours after installing the slips, which will be approximately six hours after bumping the plug. For those casing strings not using slips, the minimum wait time before cut-off is eight hours after bumping the plug. BOP/BOPE testing can begin after cut-off or once cement reaches 500 psi compressive strength (including lead when specified), whichever is greater. However, if the float does not hold, cut-off cannot be initiated until cement reaches 500 psi compressive strength (including lead when specified).
  - b. In potash areas, for all casing strings utilizing slips, these are to be set as soon as the crew and rig are ready and any fallback cement remediation has been done. For all casing strings, casing cut-off and BOP installation can be initiated at twelve hours after bumping the plug. However, **no tests** shall commence until the cement has had a minimum of 24 hours setup time, except the casing pressure test can be initiated immediately after bumping the plug (only applies to single stage cement jobs).
  - c. The tests shall be done by an independent service company utilizing a test plug not a cup or J-packer. The operator also has the option of utilizing an independent tester to test without a plug (i.e. against the casing) pursuant to Onshore Order 2 with the pressure not to exceed 70% of the burst rating for the casing. Any test against the casing must meet the WOC time for water basin (8 hours) or potash (24 hours) or 500 pounds compressive strength, whichever is greater, prior to initiating the test (see casing segment as lead cement may be critical item).
  - d. The test shall be run on a 5000 psi chart for a 2-3M BOP/BOP, on a 10000 psi chart for a 5M BOP/BOPE and on a 15000 psi chart for a 10M BOP/BOPE. If a linear chart is used, it shall be a one hour chart. A circular chart shall have a maximum 2 hour clock. If a twelve hour or twenty-four hour chart is used, tester shall make a notation that it is run with a two hour clock.
  - e. The results of the test shall be reported to the appropriate BLM office.
  - f. All tests are required to be recorded on a calibrated test chart. A copy of the BOP/BOPE test chart and a copy of independent service company test will be submitted to the appropriate BLM office.

- g. The BOP/BOPE test shall include a low pressure test from 250 to 300 psi. The test will be held for a minimum of 10 minutes if test is done with a test plug and 30 minutes without a test plug. This test shall be performed prior to the test at full stack pressure.
- h. BOP/BOPE must be tested by an independent service company within 500 feet of the top of the Wolfcamp formation if the time between the setting of the intermediate casing and reaching this depth exceeds 20 days. This test does not exclude the test prior to drilling out the casing shoe as per Onshore Order No. 2.

#### C. DRILLING MUD

Mud system monitoring equipment, with derrick floor indicators and visual and audio alarms, shall be operating before drilling into the Wolfcamp formation, and shall be used until production casing is run and cemented.

#### D. WASTE MATERIAL AND FLUIDS

All waste (i.e. drilling fluids, trash, salts, chemicals, sewage, gray water, etc.) created as a result of drilling operations and completion operations shall be safely contained and disposed of properly at a waste disposal facility. No waste material or fluid shall be disposed of on the well location or surrounding area.

Porto-johns and trash containers will be on-location during fracturing operations or any other crew-intensive operations.



# **EOG Resources - Midland**

Lea County, NM (NAD 83 NME) Pegasus 3 Fed Com #702H

OH

Plan: Plan #0.1

# **Standard Planning Report**

12 November, 2019



Database: EDM

Company: EOG Resources - Midland
Project: Lea County, NM (NAD 83 NME)

Site: Pegasus 3 Fed Com

 Well:
 #702H

 Wellbore:
 OH

 Design:
 Plan #0.1

Local Co-ordinate Reference:

TVD Reference:
MD Reference:
North Reference:

Survey Calculation Method:

Well #702H

KB = 25 @ 3669.0usft KB = 25 @ 3669.0usft

Grid

Minimum Curvature

Project Lea County, NM (NAD 83 NME)

Map System:US State Plane 1983Geo Datum:North American Datum 1983Map Zone:New Mexico Eastern Zone

System Datum:

Mean Sea Level

Site Pegasus 3 Fed Com

Northing: 451,857.00 usft 32° 14' 25.685 N Site Position: Latitude: Мар Easting: 747,693.00 usft Longitude: 103° 39' 57.253 W **Position Uncertainty:** 0.0 usft Slot Radius: 13-3/16 " **Grid Convergence:** 0.36°

Well #702H

 Well Position
 +N/-S
 264.0 usft
 Northing:
 452,121.00 usft
 Latitude:
 32° 14′ 28.119 N

 +E/-W
 2,889.0 usft
 Easting:
 750,582.00 usft
 Longitude:
 103° 39′ 23.597 W

Position Uncertainty 0.0 usft Wellhead Elevation: Ground Level: 3,644.0 usft

Wellbore OH

 Magnetics
 Model Name
 Sample Date
 Declination (°)
 Dip Angle (°)
 Field Strength (nT)

 IGRF2015
 11/12/2019
 6.73
 60.03
 47,690.48604745

Design Plan #0.1 Audit Notes: Version: Phase: PLAN Tie On Depth: 0.0 **Vertical Section:** Depth From (TVD) +N/-S +E/-W Direction (usft) (usft) (usft) (°) 0.0 0.0 359.48 0.0

Plan Survey Tool Program Date 11/12/2019

Depth From Depth To

(usft) (usft) Survey (Wellbore) Tool Name Remarks

0.0 22,457.8 Plan #0.1 (OH) MWD

OWSG MWD - Standard

11/12/2019 5:08:30PM Page 2 COMPASS 5000.15 Build 91



Database: Company: EDM

EOG Resources - Midland

Project:

Lea County, NM (NAD 83 NME)

Site: Pegasus 3 Fed Com

 Well:
 #702H

 Wellbore:
 OH

 Design:
 Plan #0.1

Local Co-ordinate Reference:

TVD Reference:

North Reference: Survey Calculation Method: Well #702H

KB = 25 @ 3669.0usft KB = 25 @ 3669.0usft

Grid

| Plan Sections               |                    |                |                             |                 |                 |                               |                              |                             |            |                    |
|-----------------------------|--------------------|----------------|-----------------------------|-----------------|-----------------|-------------------------------|------------------------------|-----------------------------|------------|--------------------|
| Measured<br>Depth<br>(usft) | Inclination<br>(°) | Azimuth<br>(°) | Vertical<br>Depth<br>(usft) | +N/-S<br>(usft) | +E/-W<br>(usft) | Dogleg<br>Rate<br>(°/100usft) | Build<br>Rate<br>(°/100usft) | Turn<br>Rate<br>(°/100usft) | TFO<br>(°) | Target             |
| 0.0                         | 0.00               | 0.00           | 0.0                         | 0.0             | 0.0             | 0.00                          | 0.00                         | 0.00                        | 0.00       |                    |
| 1,400.0                     | 0.00               | 0.00           | 1,400.0                     | 0.0             | 0.0             | 0.00                          | 0.00                         | 0.00                        | 0.00       |                    |
| 1,711.8                     | 6.24               | 182.23         | 1,711.2                     | -16.9           | -0.7            | 2.00                          | 2.00                         | 0.00                        | 182.23     |                    |
| 6,844.8                     | 6.24               | 182.23         | 6,813.8                     | -574.1          | -22.3           | 0.00                          | 0.00                         | 0.00                        | 0.00       |                    |
| 7,156.6                     | 0.00               | 0.00           | 7,125.0                     | -591.0          | -23.0           | 2.00                          | -2.00                        | 0.00                        | 180.00     |                    |
| 11,789.1                    | 0.00               | 0.00           | 11,757.5                    | -591.0          | -23.0           | 0.00                          | 0.00                         | 0.00                        | 0.00       | KOP(Pegasus 3 Fed  |
| 12,009.6                    | 26.46              | 0.00           | 11,970.2                    | -541.0          | -23.0           | 12.00                         | 12.00                        | 0.00                        | 0.00       | FTP(Pegasus 3 Fed  |
| 12,539.1                    | 90.00              | 359.62         | 12,234.9                    | -113.5          | -24.9           | 12.00                         | 12.00                        | -0.07                       | -0.42      |                    |
| 17,274.7                    | 90.00              | 359.62         | 12,235.0                    | 4,622.0         | -56.0           | 0.00                          | 0.00                         | 0.00                        | 0.00       | Fed PP(Pegasus 3 F |
| 21,237.8                    | 90.00              | 359.65         | 12,235.0                    | 8,585.0         | -81.0           | 0.00                          | 0.00                         | 0.00                        | 87.34      | Fed PP2(Pegasus 3  |
| 22,457.8                    | 90.00              | 359.60         | 12,235.0                    | 9,805.0         | -89.0           | 0.00                          | 0.00                         | 0.00                        | -91.33     | PBHL(Pegasus 3 Fed |



Database: EDM

Company: EOG Resources - Midland
Project: Lea County, NM (NAD 83 NME)

Site: Pegasus 3 Fed Com

 Well:
 #702H

 Wellbore:
 OH

 Design:
 Plan #0.1

Local Co-ordinate Reference:

TVD Reference:
MD Reference:
North Reference:

Survey Calculation Method:

Well #702H

KB = 25 @ 3669.0usft KB = 25 @ 3669.0usft

Grid

| Design:                     | Plan #0.1          |                |                             |                 |                 |                               |                               |                              |                             |
|-----------------------------|--------------------|----------------|-----------------------------|-----------------|-----------------|-------------------------------|-------------------------------|------------------------------|-----------------------------|
| Planned Survey              |                    |                |                             |                 |                 |                               |                               |                              |                             |
| Measured<br>Depth<br>(usft) | Inclination<br>(°) | Azimuth<br>(°) | Vertical<br>Depth<br>(usft) | +N/-S<br>(usft) | +E/-W<br>(usft) | Vertical<br>Section<br>(usft) | Dogleg<br>Rate<br>(°/100usft) | Build<br>Rate<br>(°/100usft) | Turn<br>Rate<br>(°/100usft) |
| 0.0                         | 0.00               | 0.00           | 0.0                         | 0.0             | 0.0             | 0.0                           | 0.00                          | 0.00                         | 0.00                        |
| 100.0                       | 0.00               | 0.00           | 100.0                       | 0.0             | 0.0             | 0.0                           | 0.00                          | 0.00                         | 0.00                        |
| 200.0                       | 0.00               | 0.00           | 200.0                       | 0.0             | 0.0             | 0.0                           | 0.00                          | 0.00                         | 0.00                        |
| 300.0                       | 0.00               | 0.00           | 300.0                       | 0.0             | 0.0             | 0.0                           | 0.00                          | 0.00                         | 0.00                        |
| 400.0                       | 0.00               | 0.00           | 400.0                       | 0.0             | 0.0             | 0.0                           | 0.00                          | 0.00                         | 0.00                        |
| 500.0                       | 0.00               | 0.00           | 500.0                       | 0.0             | 0.0             | 0.0                           | 0.00                          | 0.00                         | 0.00                        |
| 500.0                       | 0.00               | 0.00           | 500.0                       | 0.0             | 0.0             | 0.0                           | 0.00                          | 0.00                         | 0.00                        |
| 600.0                       | 0.00               | 0.00           | 600.0                       | 0.0             | 0.0             | 0.0                           | 0.00                          | 0.00                         | 0.00                        |
| 700.0                       | 0.00               | 0.00           | 700.0                       | 0.0             | 0.0             | 0.0                           | 0.00                          | 0.00                         | 0.00                        |
| 800.0                       | 0.00               | 0.00           | 800.0                       | 0.0             | 0.0             | 0.0                           | 0.00                          | 0.00                         | 0.00                        |
| 900.0                       | 0.00               | 0.00           | 900.0                       | 0.0             | 0.0             | 0.0                           | 0.00                          | 0.00                         | 0.00                        |
| 1,000.0                     | 0.00               | 0.00           | 1,000.0                     | 0.0             | 0.0             | 0.0                           | 0.00                          | 0.00                         | 0.00                        |
| 1,100.0                     | 0.00               | 0.00           | 1,100.0                     | 0.0             | 0.0             | 0.0                           | 0.00                          | 0.00                         | 0.00                        |
| 1,200.0                     | 0.00               | 0.00           | 1,200.0                     | 0.0             | 0.0             | 0.0                           | 0.00                          | 0.00                         | 0.00                        |
| 1,300.0                     | 0.00               | 0.00           | 1,300.0                     | 0.0             | 0.0             | 0.0                           | 0.00                          | 0.00                         | 0.00                        |
| 1,400.0                     | 0.00               | 0.00           | 1,400.0                     | 0.0             | 0.0             | 0.0                           | 0.00                          | 0.00                         | 0.00                        |
| 1,500.0                     | 2.00               | 182.23         | 1,500.0                     | -1.7            | -0.1            | -1.7                          | 2.00                          | 2.00                         | 0.00                        |
| 1,600.0                     | 4.00               | 182.23         | 1,599.8                     | -7.0            | -0.3            | -7.0                          | 2.00                          | 2.00                         | 0.00                        |
| 1,700.0                     | 6.00               | 182.23         | 1,699.5                     | -15.7           | -0.6            | -15.7                         | 2.00                          | 2.00                         | 0.00                        |
| 1,711.8                     | 6.24               | 182.23         | 1,711.2                     | -16.9           | -0.7            | -16.9                         | 2.00                          | 2.00                         | 0.00                        |
| 1,800.0                     | 6.24               | 182.23         | 1,798.9                     | -26.5           | -1.0            | -26.5                         | 0.00                          | 0.00                         | 0.00                        |
|                             |                    |                |                             |                 |                 |                               |                               |                              |                             |
| 1,900.0                     | 6.24               | 182.23         | 1,898.3                     | -37.4           | -1.5            | -37.4                         | 0.00                          | 0.00                         | 0.00                        |
| 2,000.0                     | 6.24               | 182.23         | 1,997.7                     | -48.2           | -1.9            | -48.2                         | 0.00                          | 0.00                         | 0.00                        |
| 2,100.0                     | 6.24               | 182.23         | 2,097.1                     | -59.1           | -2.3            | -59.0                         | 0.00                          | 0.00                         | 0.00                        |
| 2,200.0                     | 6.24               | 182.23         | 2,196.5                     | -69.9           | -2.7            | -69.9                         | 0.00                          | 0.00                         | 0.00                        |
| 2,300.0                     | 6.24               | 182.23         | 2,295.9                     | -80.8           | -3.1            | -80.7                         | 0.00                          | 0.00                         | 0.00                        |
| 2,400.0                     | 6.24               | 182.23         | 2,395.3                     | -91.6           | -3.6            | -91.6                         | 0.00                          | 0.00                         | 0.00                        |
| 2,500.0                     | 6.24               | 182.23         | 2,494.7                     | -102.5          | -4.0            | -102.4                        | 0.00                          | 0.00                         | 0.00                        |
| 2,600.0                     | 6.24               | 182.23         | 2,594.1                     | -113.3          | -4.4            | -113.3                        | 0.00                          | 0.00                         | 0.00                        |
| 2,700.0                     | 6.24               | 182.23         | 2,693.5                     | -124.2          | -4.8            | -124.1                        | 0.00                          | 0.00                         | 0.00                        |
| 2,800.0                     | 6.24               | 182.23         | 2,792.9                     | -135.0          | -5.3            | -135.0                        | 0.00                          | 0.00                         | 0.00                        |
| 2,900.0                     | 6.24               | 182.23         | 2,892.4                     | -145.9          | -5.7            | -145.8                        | 0.00                          | 0.00                         | 0.00                        |
| 3,000.0                     | 6.24               | 182.23         | 2,991.8                     | -156.8          | -5.7<br>-6.1    | -156.7                        | 0.00                          | 0.00                         | 0.00                        |
| 3,100.0                     | 6.24               | 182.23         | 3,091.2                     | -167.6          | -6.5            | -167.5                        | 0.00                          | 0.00                         | 0.00                        |
| 3,200.0                     | 6.24               | 182.23         | 3,190.6                     | -178.5          | -6.9            | -178.4                        | 0.00                          | 0.00                         | 0.00                        |
| 3,300.0                     | 6.24               | 182.23         | 3,290.0                     | -189.3          | -7.4            | -170.4                        | 0.00                          | 0.00                         | 0.00                        |
|                             |                    |                |                             |                 |                 |                               |                               |                              |                             |
| 3,400.0                     | 6.24               | 182.23         | 3,389.4                     | -200.2          | -7.8            | -200.1                        | 0.00                          | 0.00                         | 0.00                        |
| 3,500.0                     | 6.24               | 182.23         | 3,488.8                     | -211.0          | -8.2            | -210.9                        | 0.00                          | 0.00                         | 0.00                        |
| 3,600.0                     | 6.24               | 182.23         | 3,588.2                     | -221.9          | -8.6            | -221.8                        | 0.00                          | 0.00                         | 0.00                        |
| 3,700.0                     | 6.24               | 182.23         | 3,687.6                     | -232.7          | -9.1            | -232.6                        | 0.00                          | 0.00                         | 0.00                        |
| 3,800.0                     | 6.24               | 182.23         | 3,787.0                     | -243.6          | -9.5            | -243.5                        | 0.00                          | 0.00                         | 0.00                        |
| 3,900.0                     | 6.24               | 182.23         | 3,886.4                     | -254.4          | -9.9            | -254.3                        | 0.00                          | 0.00                         | 0.00                        |
| 4,000.0                     | 6.24               | 182.23         | 3,985.8                     | -265.3          | -10.3           | -265.2                        | 0.00                          | 0.00                         | 0.00                        |
| 4,100.0                     | 6.24               | 182.23         | 4,085.3                     | -276.1          | -10.7           | -276.0                        | 0.00                          | 0.00                         | 0.00                        |
| 4,200.0                     | 6.24               | 182.23         | 4,184.7                     | -287.0          | -11.2           | -286.9                        | 0.00                          | 0.00                         | 0.00                        |
| 4,300.0                     | 6.24               | 182.23         | 4,284.1                     | -297.9          | -11.6           | -297.7                        | 0.00                          | 0.00                         | 0.00                        |
| 4,400.0                     | 6.24               | 182.23         | 4,383.5                     | -308.7          | -12.0           | -308.6                        | 0.00                          | 0.00                         | 0.00                        |
| 4,500.0                     | 6.24               | 182.23         | 4,482.9                     | -319.6          | -12.4           | -319.4                        | 0.00                          | 0.00                         | 0.00                        |
| 4,600.0                     | 6.24               | 182.23         | 4,582.3                     | -330.4          | -12.9           | -330.3                        | 0.00                          | 0.00                         | 0.00                        |
| 4,700.0                     | 6.24               | 182.23         | 4,681.7                     | -341.3          | -13.3           | -341.1                        | 0.00                          | 0.00                         | 0.00                        |
| 4,800.0                     | 6.24               | 182.23         | 4,781.1                     | -352.1          | -13.7           | -352.0                        | 0.00                          | 0.00                         | 0.00                        |
|                             |                    |                |                             |                 |                 |                               |                               |                              |                             |
| 4,900.0                     | 6.24               | 182.23         | 4,880.5                     | -363.0          | -14.1           | -362.8                        | 0.00                          | 0.00                         | 0.00                        |
| 5,000.0                     | 6.24               | 182.23         | 4,979.9                     | -373.8          | -14.5           | -373.7                        | 0.00                          | 0.00                         | 0.00                        |
| 5,100.0                     | 6.24               | 182.23         | 5,079.3                     | -384.7          | -15.0           | -384.5                        | 0.00                          | 0.00                         | 0.00                        |
| 5,200.0                     | 6.24               | 182.23         | 5,178.7                     | -395.5          | -15.4           | -395.4                        | 0.00                          | 0.00                         | 0.00                        |



Database: Company: EDM

EOG Resources - Midland

Project:

Lea County, NM (NAD 83 NME)

Site: Pegasus 3 Fed Com

 Well:
 #702H

 Wellbore:
 OH

 Design:
 Plan #0.1

Local Co-ordinate Reference:

TVD Reference:
MD Reference:
North Reference:

Survey Calculation Method:

Well #702H

KB = 25 @ 3669.0usft KB = 25 @ 3669.0usft

Grid

| sign.                       | Fiail #0.1         |                  |                             |                  |                   |                               |                               |                              |                             |
|-----------------------------|--------------------|------------------|-----------------------------|------------------|-------------------|-------------------------------|-------------------------------|------------------------------|-----------------------------|
| anned Survey                |                    |                  |                             |                  |                   |                               |                               |                              |                             |
| Measured<br>Depth<br>(usft) | Inclination<br>(°) | Azimuth<br>(°)   | Vertical<br>Depth<br>(usft) | +N/-S<br>(usft)  | +E/-W<br>(usft)   | Vertical<br>Section<br>(usft) | Dogleg<br>Rate<br>(°/100usft) | Build<br>Rate<br>(°/100usft) | Turn<br>Rate<br>(°/100usft) |
| 5,300.0                     |                    | 182.23           | 5,278.2                     | -406.4           | -15.8             | -406.2                        | 0.00                          | 0.00                         | 0.00                        |
| 5,400.0                     | 6.24               | 182.23           | 5,377.6                     | -417.2           | -16.2             | -417.1                        | 0.00                          | 0.00                         | 0.00                        |
| 5,500.0                     |                    | 182.23           | 5,477.0                     | -428.1           | -16.7             | -417.1<br>-427.9              | 0.00                          | 0.00                         | 0.00                        |
| 5,600.0                     |                    | 182.23           | 5,576.4                     | -439.0           | -10.7<br>-17.1    | -427.9<br>-438.8              | 0.00                          | 0.00                         | 0.00                        |
| 5,700.0                     |                    | 182.23           | 5,675.8                     | -449.8           | -17.5             | -436.6<br>-449.6              | 0.00                          | 0.00                         | 0.00                        |
| 5,800.0                     |                    | 182.23           | 5,775.2                     | -460.7           | -17.9             | -460.5                        | 0.00                          | 0.00                         | 0.00                        |
|                             |                    |                  |                             |                  |                   |                               |                               |                              |                             |
| 5,900.0                     |                    | 182.23           | 5,874.6                     | -471.5           | -18.4             | -471.3                        | 0.00                          | 0.00                         | 0.00                        |
| 6,000.0                     |                    | 182.23           | 5,974.0                     | -482.4           | -18.8             | -482.2                        | 0.00                          | 0.00                         | 0.00                        |
| 6,100.0                     |                    | 182.23           | 6,073.4                     | -493.2           | -19.2             | -493.0                        | 0.00                          | 0.00                         | 0.00                        |
| 6,200.0                     |                    | 182.23           | 6,172.8                     | -504.1           | -19.6             | -503.9                        | 0.00                          | 0.00                         | 0.00                        |
| 6,300.0                     | 6.24               | 182.23           | 6,272.2                     | -514.9           | -20.0             | -514.7                        | 0.00                          | 0.00                         | 0.00                        |
| 6,400.0                     | 6.24               | 182.23           | 6,371.6                     | -525.8           | -20.5             | -525.6                        | 0.00                          | 0.00                         | 0.00                        |
| 6,500.0                     |                    | 182.23           | 6,471.1                     | -536.6           | -20.9             | -536.4                        | 0.00                          | 0.00                         | 0.00                        |
| 6,600.0                     |                    | 182.23           | 6,570.5                     | -547.5           | -21.3             | -547.3                        | 0.00                          | 0.00                         | 0.00                        |
| 6,700.0                     |                    | 182.23           | 6,669.9                     | -558.3           | -21.7             | -558.1                        | 0.00                          | 0.00                         | 0.00                        |
| 6,800.0                     |                    | 182.23           | 6,769.3                     | -569.2           | -22.2             | -569.0                        | 0.00                          | 0.00                         | 0.00                        |
| 6,844.8                     | 6 24               | 100.00           |                             | E74 1            |                   | E72 0                         | 0.00                          |                              | 0.00                        |
| 6,844.8<br>6,900.0          |                    | 182.23<br>182.23 | 6,813.8<br>6,868.7          | -574.1<br>-579.5 | -22.3<br>-22.6    | -573.8<br>-579.3              | 0.00<br>2.00                  | 0.00<br>-2.00                | 0.00                        |
| 7,000.0                     |                    | 182.23           | 6,968.5                     | -579.5<br>-586.7 | -22.8             | -579.5<br>-586.5              | 2.00                          | -2.00<br>-2.00               | 0.00                        |
| 7,000.0                     |                    | 182.23           | 7,068.4                     | -590.4           | -23.0             | -590.2                        | 2.00                          | -2.00<br>-2.00               | 0.00                        |
| 7,100.0<br>7,156.6          |                    | 0.00             | 7,000.4<br>7,125.0          | -590.4<br>-591.0 | -23.0<br>-23.0    | -590.2<br>-590.8              | 2.00                          | -2.00<br>-2.00               | 0.00                        |
|                             |                    |                  | 7,125.0                     |                  |                   |                               |                               |                              | 0.00                        |
| 7,200.0                     | 0.00               | 0.00             | 7,168.4                     | -591.0           | -23.0             | -590.8                        | 0.00                          | 0.00                         | 0.00                        |
| 7,300.0                     | 0.00               | 0.00             | 7,268.4                     | -591.0           | -23.0             | -590.8                        | 0.00                          | 0.00                         | 0.00                        |
| 7,400.0                     | 0.00               | 0.00             | 7,368.4                     | -591.0           | -23.0             | -590.8                        | 0.00                          | 0.00                         | 0.00                        |
| 7,500.0                     | 0.00               | 0.00             | 7,468.4                     | -591.0           | -23.0             | -590.8                        | 0.00                          | 0.00                         | 0.00                        |
| 7,600.0                     | 0.00               | 0.00             | 7,568.4                     | -591.0           | -23.0             | -590.8                        | 0.00                          | 0.00                         | 0.00                        |
| 7,700.0                     | 0.00               | 0.00             | 7,668.4                     | -591.0           | -23.0             | -590.8                        | 0.00                          | 0.00                         | 0.00                        |
| 7,800.0                     |                    | 0.00             | 7,768.4                     | -591.0           | -23.0             | -590.8                        | 0.00                          | 0.00                         | 0.00                        |
| 7,900.0                     | 0.00               | 0.00             | 7,868.4                     | -591.0           | -23.0             | -590.8                        | 0.00                          | 0.00                         | 0.00                        |
| 8,000.0                     | 0.00               | 0.00             | 7,968.4                     | -591.0           | -23.0             | -590.8                        | 0.00                          | 0.00                         | 0.00                        |
| 8,100.0                     | 0.00               | 0.00             | 8,068.4                     | -591.0           | -23.0             | -590.8                        | 0.00                          | 0.00                         | 0.00                        |
| 9 200 0                     | 0.00               | 0.00             | 0.460.4                     | E01.0            | 22.0              | E00.9                         | 0.00                          | 0.00                         | 0.00                        |
| 8,200.0                     |                    |                  | 8,168.4                     | -591.0           | -23.0             | -590.8                        | 0.00                          | 0.00                         | 0.00                        |
| 8,300.0<br>8,400.0          |                    | 0.00<br>0.00     | 8,268.4<br>8,368.4          | -591.0<br>-591.0 | -23.0<br>-23.0    | -590.8<br>-590.8              | 0.00<br>0.00                  | 0.00<br>0.00                 | 0.00<br>0.00                |
| 8,500.0                     |                    | 0.00             | 8,468.4                     | -591.0<br>-591.0 | -23.0<br>-23.0    | -590.8                        | 0.00                          | 0.00                         | 0.00                        |
| 8,600.0                     |                    | 0.00             | 8,568.4                     | -591.0<br>-591.0 | -23.0<br>-23.0    | -590.8                        | 0.00                          | 0.00                         | 0.00                        |
|                             |                    |                  |                             |                  |                   |                               |                               |                              |                             |
| 8,700.0                     | 0.00               | 0.00             | 8,668.4                     | -591.0           | -23.0             | -590.8                        | 0.00                          | 0.00                         | 0.00                        |
| 8,800.0                     |                    | 0.00             | 8,768.4                     | -591.0           | <del>-</del> 23.0 | -590.8                        | 0.00                          | 0.00                         | 0.00                        |
| 8,900.0                     |                    | 0.00             | 8,868.4                     | -591.0           | -23.0             | -590.8                        | 0.00                          | 0.00                         | 0.00                        |
| 9,000.0                     |                    | 0.00             | 8,968.4                     | -591.0           | -23.0             | -590.8                        | 0.00                          | 0.00                         | 0.00                        |
| 9,100.0                     | 0.00               | 0.00             | 9,068.4                     | -591.0           | -23.0             | -590.8                        | 0.00                          | 0.00                         | 0.00                        |
| 9,200.0                     | 0.00               | 0.00             | 9,168.4                     | -591.0           | -23.0             | -590.8                        | 0.00                          | 0.00                         | 0.00                        |
| 9,300.0                     |                    | 0.00             | 9,268.4                     | -591.0           | -23.0             | -590.8                        | 0.00                          | 0.00                         | 0.00                        |
| 9,400.0                     |                    | 0.00             | 9,368.4                     | -591.0           | -23.0             | -590.8                        | 0.00                          | 0.00                         | 0.00                        |
| 9,500.0                     |                    | 0.00             | 9,468.4                     | -591.0           | -23.0             | -590.8                        | 0.00                          | 0.00                         | 0.00                        |
| 9,600.0                     |                    | 0.00             | 9,568.4                     | -591.0           | -23.0             | -590.8                        | 0.00                          | 0.00                         | 0.00                        |
|                             |                    |                  |                             |                  |                   |                               |                               |                              |                             |
| 9,700.0                     |                    | 0.00             | 9,668.4                     | -591.0           | -23.0             | -590.8                        | 0.00                          | 0.00                         | 0.00                        |
| 9,800.0                     |                    | 0.00             | 9,768.4                     | -591.0           | -23.0             | -590.8                        | 0.00                          | 0.00                         | 0.00                        |
| 9,900.0                     |                    | 0.00             | 9,868.4                     | -591.0           | -23.0             | -590.8                        | 0.00                          | 0.00                         | 0.00                        |
| 10,000.0                    |                    | 0.00             | 9,968.4                     | -591.0<br>501.0  | -23.0             | -590.8                        | 0.00                          | 0.00                         | 0.00                        |
| 10,100.0                    |                    | 0.00             | 10,068.4                    | -591.0           | -23.0             | -590.8                        | 0.00                          | 0.00                         | 0.00                        |
| 10,200.0                    |                    | 0.00             | 10,168.4                    | -591.0           | -23.0             | -590.8                        | 0.00                          | 0.00                         | 0.00                        |
| 10,300.0                    |                    | 0.00             | 10,268.4                    | -591.0           | -23.0             | -590.8                        | 0.00                          | 0.00                         | 0.00                        |
| 10,400.0                    | 0.00               | 0.00             | 10,368.4                    | -591.0           | -23.0             | -590.8                        | 0.00                          | 0.00                         | 0.00                        |



Database: EDM

Company: EOG Resources - Midland
Project: Lea County, NM (NAD 83 NME)

Site: Pegasus 3 Fed Com

 Well:
 #702H

 Wellbore:
 OH

 Design:
 Plan #0.1

Local Co-ordinate Reference:

TVD Reference:
MD Reference:
North Reference:

Survey Calculation Method:

Well #702H

KB = 25 @ 3669.0usft KB = 25 @ 3669.0usft

Grid

| lanned Survey               |                    |                |                             |                  |                 |                               |                               |                              |                             |
|-----------------------------|--------------------|----------------|-----------------------------|------------------|-----------------|-------------------------------|-------------------------------|------------------------------|-----------------------------|
| Measured<br>Depth<br>(usft) | Inclination<br>(°) | Azimuth<br>(°) | Vertical<br>Depth<br>(usft) | +N/-S<br>(usft)  | +E/-W<br>(usft) | Vertical<br>Section<br>(usft) | Dogleg<br>Rate<br>(°/100usft) | Build<br>Rate<br>(°/100usft) | Turn<br>Rate<br>(°/100usft) |
| 10,500.0<br>10,600.0        |                    | 0.00<br>0.00   | 10,468.4<br>10,568.4        | -591.0<br>-591.0 | -23.0<br>-23.0  | -590.8<br>-590.8              | 0.00<br>0.00                  | 0.00<br>0.00                 | 0.00<br>0.00                |
| 10,700.0                    | 0.00               | 0.00           | 10,668.4                    | -591.0           | -23.0           | -590.8                        | 0.00                          | 0.00                         | 0.00                        |
| 10,800.0                    |                    | 0.00           | 10,768.4                    | -591.0<br>-591.0 | -23.0<br>-23.0  | -590.8                        | 0.00                          | 0.00                         | 0.00                        |
| 10,900.0                    |                    | 0.00           | 10,868.4                    | -591.0           | -23.0           | -590.8                        | 0.00                          | 0.00                         | 0.00                        |
| 11,000.0                    |                    | 0.00           | 10,968.4                    | -591.0           | -23.0           | -590.8                        | 0.00                          | 0.00                         | 0.00                        |
| 11,100.0                    |                    | 0.00           | 11,068.4                    | -591.0           | -23.0           | -590.8                        | 0.00                          | 0.00                         | 0.00                        |
| 11,200.0                    | 0.00               | 0.00           | 11,168.4                    | -591.0           | -23.0           | -590.8                        | 0.00                          | 0.00                         | 0.00                        |
| 11,300.0                    | 0.00               | 0.00           | 11,268.4                    | -591.0           | -23.0           | -590.8                        | 0.00                          | 0.00                         | 0.00                        |
| 11,400.0                    | 0.00               | 0.00           | 11,368.4                    | -591.0           | -23.0           | -590.8                        | 0.00                          | 0.00                         | 0.00                        |
| 11,500.0                    | 0.00               | 0.00           | 11,468.4                    | -591.0           | -23.0           | -590.8                        | 0.00                          | 0.00                         | 0.00                        |
| 11,600.0                    | 0.00               | 0.00           | 11,568.4                    | -591.0           | -23.0           | -590.8                        | 0.00                          | 0.00                         | 0.00                        |
| 11,700.0                    |                    | 0.00           | 11,668.4                    | -591.0           | -23.0           | -590.8                        | 0.00                          | 0.00                         | 0.00                        |
| 11,789.1                    |                    | 0.00           | 11,757.5                    | -591.0           | -23.0           | -590.8                        | 0.00                          | 0.00                         | 0.00                        |
| 11,800.0                    |                    | 0.00           | 11,768.4                    | -590.9           | -23.0           | -590.6                        | 12.00                         | 12.00                        | 0.00                        |
| 11,825.0                    |                    | 0.00           | 11,793.4                    | -589.7           | -23.0           | -589.4                        | 12.00                         | 12.00                        | 0.00                        |
| 11,850.0                    | 7.31               | 0.00           | 11,818.2                    | -587.1           | -23.0           | -586.9                        | 12.00                         | 12.00                        | 0.00                        |
| 11,875.0                    | 10.31              | 0.00           | 11,842.9                    | -583.3           | -23.0           | -583.1                        | 12.00                         | 12.00                        | 0.00                        |
| 11,900.0                    | 13.31              | 0.00           | 11,867.4                    | -578.2           | -23.0           | -577.9                        | 12.00                         | 12.00                        | 0.00                        |
| 11,925.0                    | 16.31              | 0.00           | 11,891.6                    | -571.8           | -23.0           | -571.6                        | 12.00                         | 12.00                        | 0.00                        |
| 11,950.0                    | 19.31              | 0.00           | 11,915.4                    | -564.1           | -23.0           | -563.9                        | 12.00                         | 12.00                        | 0.00                        |
| 11,975.0                    | 22.31              | 0.00           | 11,938.7                    | -555.3           | -23.0           | -555.0                        | 12.00                         | 12.00                        | 0.00                        |
| 12,000.0                    | 25.31              | 0.00           | 11,961.6                    | -545.2           | -23.0           | -544.9                        | 12.00                         | 12.00                        | 0.00                        |
| 12,009.6                    | 26.46              | 0.00           | 11,970.2                    | -541.0           | -23.0           | -540.8                        | 12.00                         | 12.00                        | 0.00                        |
| 12,025.0                    |                    | 359.97         | 11,983.9                    | -533.9           | -23.0           | -533.7                        | 12.00                         | 12.00                        | -0.19                       |
| 12,050.0                    |                    | 359.93         | 12,005.6                    | -521.5           | -23.0           | -521.2                        | 12.00                         | 12.00                        | -0.16                       |
| 12,075.0                    |                    | 359.90         | 12,026.6                    | -507.9           | -23.0           | -507.7                        | 12.00                         | 12.00                        | -0.13                       |
| 12,100.0                    | 37.31              | 359.87         | 12,046.9                    | -493.3           | -23.1           | -493.1                        | 12.00                         | 12.00                        | -0.11                       |
| 12,125.0                    | 40.31              | 359.84         | 12,066.4                    | -477.6           | -23.1           | -477.4                        | 12.00                         | 12.00                        | -0.10                       |
| 12,150.0                    | 43.31              | 359.82         | 12,085.0                    | -461.0           | -23.2           | -460.7                        | 12.00                         | 12.00                        | -0.09                       |
| 12,175.0                    | 46.31              | 359.80         | 12,102.7                    | -443.3           | -23.2           | -443.1                        | 12.00                         | 12.00                        | -0.08                       |
| 12,200.0                    | 49.31              | 359.79         | 12,119.5                    | -424.8           | -23.3           | -424.6                        | 12.00                         | 12.00                        | -0.07                       |
| 12,225.0                    | 52.31              | 359.77         | 12,135.3                    | -405.5           | -23.4           | -405.2                        | 12.00                         | 12.00                        | -0.07                       |
| 12,250.0                    | 55.31              | 359.75         | 12,150.1                    | -385.3           | -23.4           | -385.1                        | 12.00                         | 12.00                        | -0.06                       |
| 12,275.0                    |                    | 359.74         | 12,163.8                    | -364.4           | -23.5           | -364.1                        | 12.00                         | 12.00                        | -0.06                       |
| 12,300.0                    |                    | 359.73         | 12,176.3                    | -342.8           | -23.6           | -342.5                        | 12.00                         | 12.00                        | -0.05                       |
| 12,325.0                    |                    | 359.71         | 12,187.7                    | -320.5           | -23.7           | -320.3                        | 12.00                         | 12.00                        | -0.05                       |
| 12,350.0                    | 67.31              | 359.70         | 12,198.0                    | -297.7           | -23.9           | -297.5                        | 12.00                         | 12.00                        | -0.05                       |
| 12,375.0                    |                    | 359.69         | 12,207.0                    | -274.4           | -24.0           | -274.2                        | 12.00                         | 12.00                        | -0.05                       |
| 12,400.0                    |                    | 359.68         | 12,214.8                    | -250.7           | -24.1           | -250.4                        | 12.00                         | 12.00                        | -0.04                       |
| 12,425.0                    |                    | 359.67         | 12,221.4                    | -226.5           | -24.2           | -226.3                        | 12.00                         | 12.00                        | -0.04                       |
| 12,450.0                    |                    | 359.66         | 12,226.7                    | -202.1           | -24.4           | -201.9                        | 12.00                         | 12.00                        | -0.04                       |
| 12,475.0                    | 82.31              | 359.65         | 12,230.7                    | -177.4           | -24.5           | -177.2                        | 12.00                         | 12.00                        | -0.04                       |
| 12,500.0                    |                    | 359.64         | 12,233.3                    | -152.6           | -24.7           | -152.3                        | 12.00                         | 12.00                        | -0.04                       |
| 12,525.0                    |                    | 359.63         | 12,234.7                    | -127.6           | -24.8           | -127.4                        | 12.00                         | 12.00                        | -0.04                       |
| 12,539.1                    |                    | 359.62         | 12,234.9                    | -113.5           | -24.9           | -113.3                        | 12.00                         | 12.00                        | -0.04                       |
| 12,600.0                    |                    | 359.62         | 12,234.9                    | -52.6            | -25.3           | -52.4                         | 0.00                          | 0.00                         | 0.00                        |
| 12,700.0                    | 90.00              | 359.62         | 12,234.9                    | 47.4             | -26.0           | 47.6                          | 0.00                          | 0.00                         | 0.00                        |
| 12,800.0                    |                    | 359.62         | 12,234.9                    | 147.4            | -26.7           | 147.6                         | 0.00                          | 0.00                         | 0.00                        |
| 12,900.0                    |                    | 359.62         | 12,234.9                    | 247.4            | -27.3           | 247.6                         | 0.00                          | 0.00                         | 0.00                        |
| 13,000.0                    |                    | 359.62         | 12,235.0                    | 347.4            | -28.0           | 347.6                         | 0.00                          | 0.00                         | 0.00                        |
| 13,100.0                    |                    | 359.62         | 12,235.0                    | 447.4            | -28.6           | 447.6                         | 0.00                          | 0.00                         | 0.00                        |
| 13,200.0                    | 90.00              | 359.62         | 12,235.0                    | 547.4            | -29.3           | 547.6                         | 0.00                          | 0.00                         | 0.00                        |
| 13,300.0                    |                    | 359.62         | 12,235.0                    | 647.4            | -29.9           | 647.6                         | 0.00                          | 0.00                         | 0.00                        |



Database: Company: EDM

EOG Resources - Midland

Project:

Lea County, NM (NAD 83 NME)

Site: Pegasus 3 Fed Com

Well: #702H
Wellbore: OH
Design: Plan #6

Local Co-ordinate Reference:

TVD Reference:

North Reference: Survey Calculation Method: Well #702H

KB = 25 @ 3669.0usft KB = 25 @ 3669.0usft

Grid

| Design:                     | Plan #0.1          |                |                             |                 |                   |                               |                               |                              |                             |
|-----------------------------|--------------------|----------------|-----------------------------|-----------------|-------------------|-------------------------------|-------------------------------|------------------------------|-----------------------------|
| Planned Survey              |                    |                |                             |                 |                   |                               |                               |                              |                             |
| Measured<br>Depth<br>(usft) | Inclination<br>(°) | Azimuth<br>(°) | Vertical<br>Depth<br>(usft) | +N/-S<br>(usft) | +E/-W<br>(usft)   | Vertical<br>Section<br>(usft) | Dogleg<br>Rate<br>(°/100usft) | Build<br>Rate<br>(°/100usft) | Turn<br>Rate<br>(°/100usft) |
| 13,400.0                    | 90.00              | 359.62         | 12,235.0                    | 747.4           | -30.6             | 747.6                         | 0.00                          | 0.00                         | 0.00                        |
| 13,500.0                    | 90.00              | 359.62         | 12,235.0                    | 847.4           | -31.2             | 847.6                         | 0.00                          | 0.00                         | 0.00                        |
| 13,600.0                    | 90.00              | 359.62         | 12,235.0                    | 947.4           | -31.9             | 947.6                         | 0.00                          | 0.00                         | 0.00                        |
| 13,700.0                    | 90.00              | 359.62         | 12,235.0                    | 1,047.4         | -32.6             | 1,047.6                       | 0.00                          | 0.00                         | 0.00                        |
| 13,800.0                    | 90.00              | 359.62         | 12,235.0                    | 1,147.3         | -33.2             | 1,147.6                       | 0.00                          | 0.00                         | 0.00                        |
| 13,900.0                    | 90.00              | 359.62         | 12,235.0                    | 1,247.3         | -33.9             | 1,247.6                       | 0.00                          | 0.00                         | 0.00                        |
| 14,000.0                    | 90.00              | 359.62         | 12,235.0                    | 1,347.3         | -34.5             | 1,347.6                       | 0.00                          | 0.00                         | 0.00                        |
| 14,100.0                    | 90.00              | 359.62         | 12,235.0                    | 1,447.3         | -35.2             | 1,447.6                       | 0.00                          | 0.00                         | 0.00                        |
| 14,200.0                    | 90.00              | 359.62         | 12,235.0                    | 1,547.3         | -35.8             | 1,547.6                       | 0.00                          | 0.00                         | 0.00                        |
| 14,300.0                    | 90.00              | 359.62         | 12,235.0                    | 1,647.3         | -36.5             | 1,647.6                       | 0.00                          | 0.00                         | 0.00                        |
| 14,400.0                    | 90.00              | 359.62         | 12,235.0                    | 1,747.3         | -37.1             | 1,747.6                       | 0.00                          | 0.00                         | 0.00                        |
| 14,500.0                    | 90.00              | 359.62         | 12,235.0                    | 1,847.3         | -37.8             | 1,847.6                       | 0.00                          | 0.00                         | 0.00                        |
| 14,600.0                    | 90.00              | 359.62         | 12,235.0                    | 1,947.3         | -38.5             | 1,947.6                       | 0.00                          | 0.00                         | 0.00                        |
| 14,700.0                    | 90.00              | 359.62         | 12,235.0                    | 2,047.3         | -39.1             | 2,047.6                       | 0.00                          | 0.00                         | 0.00                        |
| 14,800.0                    | 90.00              | 359.62         | 12,235.0                    | 2,147.3         | -39.8             | 2,147.6                       | 0.00                          | 0.00                         | 0.00                        |
| 14,900.0                    | 90.00              | 359.62         | 12,235.0                    | 2,247.3         | -40.4             | 2,247.6                       | 0.00                          | 0.00                         | 0.00                        |
| 15,000.0                    | 90.00              | 359.62         | 12,235.0                    | 2,347.3         | -41.1             | 2,347.6                       | 0.00                          | 0.00                         | 0.00                        |
| 15,100.0                    | 90.00              | 359.62         | 12,235.0                    | 2,447.3         | -41.7             | 2,447.6                       | 0.00                          | 0.00                         | 0.00                        |
| 15,200.0                    | 90.00              | 359.62         | 12,235.0                    | 2,547.3         | -42.4             | 2,547.6                       | 0.00                          | 0.00                         | 0.00                        |
| 15,300.0                    | 90.00              | 359.62         | 12,235.0                    | 2,647.3         | -43.0             | 2,647.6                       | 0.00                          | 0.00                         | 0.00                        |
| 15,400.0                    | 90.00              | 359.62         | 12,235.0                    | 2,747.3         | <del>-4</del> 3.7 | 2,747.6                       | 0.00                          | 0.00                         | 0.00                        |
| 15,500.0                    | 90.00              | 359.62         | 12,235.0                    | 2,847.3         | -44.4             | 2,847.6                       | 0.00                          | 0.00                         | 0.00                        |
| 15,600.0                    | 90.00              | 359.62         | 12,235.0                    | 2,947.3         | -45.0             | 2,947.6                       | 0.00                          | 0.00                         | 0.00                        |
| 15,700.0                    | 90.00              | 359.62         | 12,235.0                    | 3,047.3         | -45.7             | 3,047.6                       | 0.00                          | 0.00                         | 0.00                        |
| 15,800.0                    | 90.00              | 359.62         | 12,235.0                    | 3,147.3         | -46.3             | 3,147.6                       | 0.00                          | 0.00                         | 0.00                        |
| 15,900.0                    | 90.00              | 359.62         | 12,235.0                    | 3,247.3         | -47.0             | 3,247.6                       | 0.00                          | 0.00                         | 0.00                        |
| 16,000.0                    | 90.00              | 359.62         | 12,235.0                    | 3,347.3         | -47.6             | 3,347.6                       | 0.00                          | 0.00                         | 0.00                        |
| 16,100.0                    | 90.00              | 359.62         | 12,235.0                    | 3,447.3         | -48.3             | 3,447.6                       | 0.00                          | 0.00                         | 0.00                        |
| 16,200.0                    | 90.00              | 359.62         | 12,235.0                    | 3,547.3         | -49.0             | 3,547.6                       | 0.00                          | 0.00                         | 0.00                        |
| 16,300.0                    | 90.00              | 359.62         | 12,235.0                    | 3,647.3         | -49.6             | 3,647.6                       | 0.00                          | 0.00                         | 0.00                        |
| 16,400.0                    | 90.00              | 359.62         | 12,235.0                    | 3,747.3         | -50.3             | 3,747.6                       | 0.00                          | 0.00                         | 0.00                        |
| 16,500.0                    | 90.00              | 359.62         | 12,235.0                    | 3,847.3         | -50.9             | 3,847.6                       | 0.00                          | 0.00                         | 0.00                        |
| 16,600.0                    | 90.00              | 359.62         | 12,235.0                    | 3,947.3         | -51.6             | 3,947.6                       | 0.00                          | 0.00                         | 0.00                        |
| 16,700.0                    | 90.00              | 359.62         | 12,235.0                    | 4,047.3         | -52.2             | 4,047.6                       | 0.00                          | 0.00                         | 0.00                        |
| 16,800.0                    | 90.00              | 359.62         | 12,235.0                    | 4,147.3         | -52.9             | 4,147.6                       | 0.00                          | 0.00                         | 0.00                        |
| 16,900.0                    | 90.00              | 359.62         | 12,235.0                    | 4,247.3         | -53.5             | 4,247.6                       | 0.00                          | 0.00                         | 0.00                        |
| 17,000.0                    | 90.00              | 359.62         | 12,235.0                    | 4,347.3         | -54.2             | 4,347.6                       | 0.00                          | 0.00                         | 0.00                        |
| 17,100.0                    | 90.00              | 359.62         | 12,235.0                    | 4,447.3         | -54.9             | 4,447.6                       | 0.00                          | 0.00                         | 0.00                        |
| 17,200.0                    | 90.00              | 359.62         | 12,235.0                    | 4,547.3         | -55.5             | 4,547.6                       | 0.00                          | 0.00                         | 0.00                        |
| 17,274.7                    | 90.00              | 359.62         | 12,235.0                    | 4,622.0         | -56.0             | 4,622.3                       | 0.00                          | 0.00                         | 0.00                        |
| 17,300.0                    | 90.00              | 359.62         | 12,235.0                    | 4,647.3         | -56.2             | 4,647.6                       | 0.00                          | 0.00                         | 0.00                        |
| 17,400.0                    | 90.00              | 359.63         | 12,235.0                    | 4,747.3         | -56.8             | 4,747.6                       | 0.00                          | 0.00                         | 0.00                        |
| 17,500.0                    | 90.00              | 359.63         | 12,235.0                    | 4,847.3         | -57.5             | 4,847.6                       | 0.00                          | 0.00                         | 0.00                        |
| 17,600.0                    | 90.00              | 359.63         | 12,235.0                    | 4,947.3         | -58.1             | 4,947.6                       | 0.00                          | 0.00                         | 0.00                        |
| 17,700.0                    | 90.00              | 359.63         | 12,235.0                    | 5,047.3         | -58.8             | 5,047.6                       | 0.00                          | 0.00                         | 0.00                        |
| 17,800.0                    | 90.00              | 359.63         | 12,235.0                    | 5,147.3         | -59.4             | 5,147.6                       | 0.00                          | 0.00                         | 0.00                        |
| 17,900.0                    | 90.00              | 359.63         | 12,235.0                    | 5,247.3         | -60.1             | 5,247.6                       | 0.00                          | 0.00                         | 0.00                        |
| 18,000.0                    | 90.00              | 359.63         | 12,235.0                    | 5,347.3         | -60.7             | 5,347.6                       | 0.00                          | 0.00                         | 0.00                        |
| 18,100.0                    | 90.00              | 359.63         | 12,235.0                    | 5,447.3         | -61.4             | 5,447.6                       | 0.00                          | 0.00                         | 0.00                        |
| 18,200.0                    | 90.00              | 359.63         | 12,235.0                    | 5,547.3         | -62.0             | 5,547.6                       | 0.00                          | 0.00                         | 0.00                        |
| 18,300.0                    | 90.00              | 359.63         | 12,235.0                    | 5,647.3         | -62.7             | 5,647.6                       | 0.00                          | 0.00                         | 0.00                        |
| 18,400.0                    | 90.00              | 359.63         | 12,235.0                    | 5,747.3         | -63.3             | 5,747.6                       | 0.00                          | 0.00                         | 0.00                        |
| 18,500.0                    | 90.00              | 359.63         | 12,235.0                    | 5,847.2         | -63.9             | 5,847.6                       | 0.00                          | 0.00                         | 0.00                        |
| 18,600.0                    | 90.00              | 359.63         | 12,235.0                    | 5,947.2         | -64.6             | 5,947.6                       | 0.00                          | 0.00                         | 0.00                        |



Database: EDM

Company: EOG Resources - Midland
Project: Lea County, NM (NAD 83 NME)

Site: Pegasus 3 Fed Com

 Well:
 #702H

 Wellbore:
 OH

 Design:
 Plan #0.1

Local Co-ordinate Reference:

TVD Reference:
MD Reference:
North Reference:

Survey Calculation Method:

Well #702H

KB = 25 @ 3669.0usft KB = 25 @ 3669.0usft

Grid

| Planned Survey  Measured  Depth  (usft) | Inclination<br>(°) | Azimuth | Vertical        |                 |                 |                               |                               |                              |                             |
|---|--------------------|---------|-----------------|-----------------|-----------------|-------------------------------|-------------------------------|------------------------------|-----------------------------|
| Depth<br>(usft)                         |                    | Δzimuth | Vertical        |                 |                 |                               |                               |                              |                             |
|   |                    | (°)     | Depth<br>(usft) | +N/-S<br>(usft) | +E/-W<br>(usft) | Vertical<br>Section<br>(usft) | Dogleg<br>Rate<br>(°/100usft) | Build<br>Rate<br>(°/100usft) | Turn<br>Rate<br>(°/100usft) |
| 18,700.0                                | 90.00              | 359.63  | 12,235.0        | 6,047.2         | -65.2           | 6,047.6                       | 0.00                          | 0.00                         | 0.00                        |
| 18,800.0                                | 90.00              | 359.64  | 12,235.0        | 6,147.2         | -65.9           | 6,147.6                       | 0.00                          | 0.00                         | 0.00                        |
| 18,900.0                                | 90.00              | 359.64  | 12,235.0        | 6,247.2         | -66.5           | 6,247.6                       | 0.00                          | 0.00                         | 0.00                        |
| 19,000.0                                | 90.00              | 359.64  | 12,235.0        | 6,347.2         | -67.1           | 6,347.6                       | 0.00                          | 0.00                         | 0.00                        |
| 19,100.0                                | 90.00              | 359.64  | 12,235.0        | 6,447.2         | -67.8           | 6,447.6                       | 0.00                          | 0.00                         | 0.00                        |
| 19,200.0                                | 90.00              | 359.64  | 12,235.0        | 6,547.2         | -68.4           | 6,547.6                       | 0.00                          | 0.00                         | 0.00                        |
| 19,300.0                                | 90.00              | 359.64  | 12,235.0        | 6,647.2         | -69.0           | 6,647.6                       | 0.00                          | 0.00                         | 0.00                        |
| 19,400.0                                | 90.00              | 359.64  | 12,235.0        | 6,747.2         | -69.7           | 6,747.6                       | 0.00                          | 0.00                         | 0.00                        |
| 19,500.0                                | 90.00              | 359.64  | 12,235.0        | 6,847.2         | -70.3           | 6,847.6                       | 0.00                          | 0.00                         | 0.00                        |
| 19,600.0                                | 90.00              | 359.64  | 12,235.0        | 6,947.2         | -70.9           | 6,947.6                       | 0.00                          | 0.00                         | 0.00                        |
| 19,700.0                                | 90.00              | 359.64  | 12,235.0        | 7,047.2         | -71.5           | 7,047.6                       | 0.00                          | 0.00                         | 0.00                        |
| 19,800.0                                | 90.00              | 359.64  | 12,235.0        | 7,147.2         | -72.2           | 7,147.6                       | 0.00                          | 0.00                         | 0.00                        |
| 19,900.0                                | 90.00              | 359.64  | 12,235.0        | 7,247.2         | -72.8           | 7,247.6                       | 0.00                          | 0.00                         | 0.00                        |
| 20,000.0                                | 90.00              | 359.64  | 12,235.0        | 7,347.2         | -73.4           | 7,347.6                       | 0.00                          | 0.00                         | 0.00                        |
| 20,100.0                                | 90.00              | 359.64  | 12,235.0        | 7,447.2         | -74.0           | 7,447.6                       | 0.00                          | 0.00                         | 0.00                        |
| 20,200.0                                | 90.00              | 359.65  | 12,235.0        | 7,547.2         | -74.6           | 7,547.6                       | 0.00                          | 0.00                         | 0.00                        |
| 20,300.0                                | 90.00              | 359.65  | 12,235.0        | 7,647.2         | -75.3           | 7,647.6                       | 0.00                          | 0.00                         | 0.00                        |
| 20,400.0                                | 90.00              | 359.65  | 12,235.0        | 7,747.2         | -75.9           | 7,747.6                       | 0.00                          | 0.00                         | 0.00                        |
| 20,500.0                                | 90.00              | 359.65  | 12,235.0        | 7,847.2         | -76.5           | 7,847.6                       | 0.00                          | 0.00                         | 0.00                        |
| 20,600.0                                | 90.00              | 359.65  | 12,235.0        | 7,947.2         | -77.1           | 7,947.6                       | 0.00                          | 0.00                         | 0.00                        |
| 20,700.0                                | 90.00              | 359.65  | 12,235.0        | 8,047.2         | -77.7           | 8,047.6                       | 0.00                          | 0.00                         | 0.00                        |
| 20,800.0                                | 90.00              | 359.65  | 12,235.0        | 8,147.2         | -78.3           | 8,147.6                       | 0.00                          | 0.00                         | 0.00                        |
| 20,900.0                                | 90.00              | 359.65  | 12,235.0        | 8,247.2         | -78.9           | 8,247.6                       | 0.00                          | 0.00                         | 0.00                        |
| 21,000.0                                | 90.00              | 359.65  | 12,235.0        | 8,347.2         | -79.6           | 8,347.6                       | 0.00                          | 0.00                         | 0.00                        |
| 21,100.0                                | 90.00              | 359.65  | 12,235.0        | 8,447.2         | -80.2           | 8,447.6                       | 0.00                          | 0.00                         | 0.00                        |
| 21,200.0                                | 90.00              | 359.65  | 12,235.0        | 8,547.2         | -80.8           | 8,547.6                       | 0.00                          | 0.00                         | 0.00                        |
| 21,237.8                                | 90.00              | 359.65  | 12,235.0        | 8,585.0         | -81.0           | 8,585.4                       | 0.00                          | 0.00                         | 0.00                        |
| 21,300.0                                | 90.00              | 359.65  | 12,235.0        | 8,647.2         | -81.4           | 8,647.6                       | 0.00                          | 0.00                         | 0.00                        |
| 21,400.0                                | 90.00              | 359.65  | 12,235.0        | 8,747.2         | -82.0           | 8,747.6                       | 0.00                          | 0.00                         | 0.00                        |
| 21,500.0                                | 90.00              | 359.64  | 12,235.0        | 8,847.2         | -82.6           | 8,847.6                       | 0.00                          | 0.00                         | 0.00                        |
| 21,600.0                                | 90.00              | 359.64  | 12,235.0        | 8,947.2         | -83.2           | 8,947.6                       | 0.00                          | 0.00                         | 0.00                        |
| 21,700.0                                | 90.00              | 359.63  | 12,235.0        | 9,047.2         | -83.9           | 9,047.6                       | 0.00                          | 0.00                         | 0.00                        |
| 21,800.0                                | 90.00              | 359.63  | 12,235.0        | 9,147.2         | -84.5           | 9,147.6                       | 0.00                          | 0.00                         | 0.00                        |
| 21,900.0                                | 90.00              | 359.62  | 12,235.0        | 9,247.2         | -85.2           | 9,247.6                       | 0.00                          | 0.00                         | 0.00                        |
| 22,000.0                                | 90.00              | 359.62  | 12,235.0        | 9,347.2         | -85.9           | 9,347.6                       | 0.00                          | 0.00                         | 0.00                        |
| 22,100.0                                | 90.00              | 359.61  | 12,235.0        | 9,447.2         | -86.5           | 9,447.6                       | 0.00                          | 0.00                         | 0.00                        |
| 22,200.0                                | 90.00              | 359.61  | 12,235.0        | 9,547.2         | -87.2           | 9,547.6                       | 0.00                          | 0.00                         | 0.00                        |
| 22,300.0                                | 90.00              | 359.60  | 12,235.0        | 9,647.2         | -87.9           | 9,647.6                       | 0.00                          | 0.00                         | 0.00                        |
| 22,400.0                                | 90.00              | 359.60  | 12,235.0        | 9,747.2         | -88.6           | 9,747.6                       | 0.00                          | 0.00                         | 0.00                        |
| 22,457.8                                | 90.00              | 359.60  | 12,235.0        | 9,805.0         | -89.0           | 9,805.4                       | 0.00                          | 0.00                         | 0.00                        |



Database: EDM

Company: EOG Resources - Midland
Project: Lea County, NM (NAD 83 NME)

Site: Pegasus 3 Fed Com

 Well:
 #702H

 Wellbore:
 OH

 Design:
 Plan #0.1

Local Co-ordinate Reference:

TVD Reference: MD Reference: North Reference:

**Survey Calculation Method:** 

Well #702H

KB = 25 @ 3669.0usft KB = 25 @ 3669.0usft

Grid

| Design Targets   |                  |                 |               |                 |                 |                    |                   |                  |                   |
|--|------------------|-----------------|---------------|-----------------|-----------------|--------------------|-------------------|------------------|-------------------|
| Target Name<br>- hit/miss target<br>- Shape                  | Dip Angle<br>(°) | Dip Dir.<br>(°) | TVD<br>(usft) | +N/-S<br>(usft) | +E/-W<br>(usft) | Northing<br>(usft) | Easting<br>(usft) | Latitude         | Longitude         |
| KOP(Pegasus 3 Fed Co<br>- plan hits target cent<br>- Point   | 0.00<br>er       | 0.00            | 11,757.5      | -591.0          | -23.0           | 451,530.00         | 750,559.00        | 32° 14' 22.272 N | 103° 39' 23.908 W |
| FTP(Pegasus 3 Fed Cor<br>- plan hits target cent<br>- Point  | 0.00<br>er       | 0.00            | 11,970.2      | -541.0          | -23.0           | 451,580.00         | 750,559.00        | 32° 14' 22.767 N | 103° 39' 23.904 W |
| PBHL(Pegasus 3 Fed Co<br>- plan hits target cent<br>- Point  | 0.00<br>er       | 0.00            | 12,235.0      | 9,805.0         | -89.0           | 461,926.00         | 750,493.00        | 32° 16′ 5.148 N  | 103° 39' 23.913 W |
| Fed PP2(Pegasus 3 Fed<br>- plan hits target cent<br>- Point  | 0.00<br>er       | 0.00            | 12,235.0      | 8,585.0         | -81.0           | 460,706.00         | 750,501.00        | 32° 15′ 53.075 N | 103° 39' 23.910 W |
| Fed PP(Pegasus 3 Fed (<br>- plan hits target cent<br>- Point | 0.00<br>er       | 0.00            | 12,235.0      | 4,622.0         | -56.0           | 456,743.00         | 750,526.00        | 32° 15' 13.858 N | 103° 39' 23.910 W |

# 1. GEOLOGIC NAME OF SURFACE FORMATION:

Permian

# 2. ESTIMATED TOPS OF IMPORTANT GEOLOGICAL MARKERS:

| Rustler                           | 1,180'  |
|-----------------------------------|---------|
| Tamarisk Anhydrite                | 1,250'  |
| Top of Salt                       | 1,480'  |
| Base of Salt                      | 4,675   |
| Lamar                             | 4,910'  |
| Bell Canyon                       | 4,940'  |
| Cherry Canyon                     | 5,650'  |
| Brushy Canyon                     | 7,083   |
| Bone Spring Lime                  | 8,755'  |
| Leonard A                         | 8,880'  |
| Leonard B                         | 9,320'  |
| 1 <sup>st</sup> Bone Spring Sand  | 9,878'  |
| 2 <sup>nd</sup> Bone Spring Shale | 10,070' |
| 2 <sup>nd</sup> Bone Spring Sand  | 10,515  |
| 3 <sup>rd</sup> Bone Spring Carb  | 11,125' |
| 3 <sup>rd</sup> Bone Spring Sand  | 11,815' |
| Wolfcamp                          | 12,160' |
| TD                                | 12,235' |

# 3. ESTIMATED DEPTHS OF ANTICIPATED FRESH WATER, OIL OR GAS: Upper Permian Sands 0- 400' Fresh Water

| Upper Permian Sands               | 0- 400' | Fresh Water |
|-----------------------------------|---------|-------------|
| Cherry Canyon                     | 5,650'  | Oil         |
| Brushy Canyon                     | 7,083'  | Oil         |
| Leonard A                         | 8,880'  | Oil         |
| Leonard B                         | 9,320'  | Oil         |
| 1st Bone Spring Sand              | 9,878'  | Oil         |
| 2 <sup>nd</sup> Bone Spring Shale | 10,070' | Oil         |
| 2 <sup>nd</sup> Bone Spring Sand  | 10,515' | Oil         |
| 3 <sup>rd</sup> Bone Spring Carb  | 11,125' | Oil         |
| 3 <sup>rd</sup> Bone Spring Sand  | 11,815' | Oil         |
| Wolfcamp                          | 12,160' | Oil         |

No other Formations are expected to give up oil, gas or fresh water in measurable quantities. Surface fresh water sands will be protected by setting 9.625" casing at 1,275' and circulating cement back to surface.

#### 4. CASING PROGRAM - NEW

| Hole   |                   | Csg    |        |         |          | DF <sub>min</sub> | DF <sub>min</sub> | DF <sub>min</sub> |
|--------|-------------------|--------|--------|---------|----------|-------------------|-------------------|-------------------|
| Size   | Interval          | OD     | Weight | Grade   | Conn     | Collapse          | Burst             | Tension           |
| 12.25" | 0' - 1,275'       | 9.625" | 40#    | J-55    | LTC      | 1.125             | 1.25              | 1.60              |
| 8.75"  | 0'-11,225'        | 7.625" | 29.7#  | HCP-110 | FXL      | 1.125             | 1.25              | 1.60              |
| 6.75"  | 0'-10,725'        | 5.5"   | 20#    | P-110EC | DWC/C-IS | 1.125             | 1.25              | 1.60              |
|        |                   |        |        |         | MS       |                   |                   |                   |
| 6.75"  | 10,725'-11,225'   | 5.5"   | 20#    | P-110EC | VAM SFC  | 1.125             | 1.25              | 1.60              |
| 6.75"  | 11,225' – 22,458' | 5.5"   | 20#    | P-110EC | DWC/C-IS | 1.125             | 1.25              | 1.60              |
|        |                   |        |        |         | MS       |                   |                   |                   |

Variance is requested to waive the centralizer requirements for the 7-5/8" FJ casing in the 8-3/4" hole size. An expansion additive will be utilized, in the cement slurry, for the entire length of the 8-3/4" hole interval to maximize cement bond and zonal isolation.

Variance is also requested to waive any centralizer requirements for the 5-1/2" FJ casing in the 6-3/4" hole size. An expansion additive will be utilized, in the cement slurry, for the entire length of the 6-3/4" hole interval to maximize cement bond and zonal isolation.

Variance is also requested to waive the annular clearance requirements for the 5-1/2" casing by 7-5/8" casing annulus to the proposed top of cement.

EOG requests permission to allow deviation from the 0.422" annulus clearance requirement from Onshore Order #2 under the following conditions:

- Annular clearance to meet or exceed 0.422" between intermediate casing ID and production casing coupling only on the first 500' overlap between both casing strings.
- Annular clearance less than 0.422" is acceptable for the curve and lateral portions of the production open hole section.

# **Cementing Program:**

|                   | No.   | Wt.  | Yld                 |  |
|-------------------|-------|------|---------------------|--|
| Depth             | Sacks | ppg  | Ft <sup>3</sup> /sk | Slurry Description   |
| 1,275°<br>9-5/8"  | 1,150 | 13.5 | 1.73                | Lead: Class C + 4.0% Bentonite Gel + 0.5% CaCl <sub>2</sub> + 0.25 lb/sk Cello-Flake (TOC @ Surface)           |
|                   | 80    | 14.8 | 1.34                | Tail: Class C + 0.6% FL-62 + 0.25 lb/sk Cello-Flake + 0.2% Sodium Metasilicate (TOC @ 1,075')                  |
| 11,225°<br>7-5/8" | 520   | 14.2 | 1.11                | 1 <sup>st</sup> Stage (Tail): Class C + 0.6% Halad-9 + 0.45% HR-601 + 3% Microbond (TOC @ 7,000')              |
|                   | 1,000 | 12.7 | 2.30                | 2 <sup>nd</sup> Stage (Bradenhead squeeze): Class C + 3% Salt + 1% PreMag-M + 6% Bentonite Gel (TOC @ surface) |
| 22,458'<br>5-1/2" | 900   | 14.2 | 1.31                | Lead: Class H + 0.4% Halad-344 + 0.35% HR-601 + 3% Microbond (TOC @ 10,725')                                   |

| Additive            | Purpose                                 |
|---------------------|---|
| Bentonite Gel       | Lightweight/Lost circulation prevention |
| Calcium Chloride    | Accelerator                             |
| Cello-flake         | Lost circulation prevention             |
| Sodium Metasilicate | Accelerator                             |
| MagOx               | Expansive agent                         |
| Pre-Mag-M           | Expansive agent                         |
| Sodium Chloride     | Accelerator                             |
| FL-62               | Fluid loss control                      |
| Halad-344           | Fluid loss control                      |
| Halad-9             | Fluid loss control                      |
| HR-601              | Retarder                                |
| Microbond           | Expansive Agent                         |

EOG requests to pump a two stage cement job on the 7-5/8" intermediate casing string with the first stage being pumped conventionally with the calculated top of cement at the Brushy Canyon (7,083") and the second stage performed as a bradenhead squeeze with planned cement from the Brushy Canyon to surface. If necessary, a top out consisting of 1,000 sacks of Class C cement + 3% Salt + 1% PreMag-M + 6% Bentonite Gel (2.30 yld, 12.91 ppg) will be executed as a contingency. The final cement top will be verified by Echo-meter.

EOG will include the Echo-meter verified fluid top and the volume of displacement fluid above the cement slurry in the annulus in all post-drill sundries on wells utilizing this cement program.

EOG will report to the BLM the volume of fluid (limited to 5 bbls) used to flush intermediate casing valves following backside cementing procedures.

Note: Cement volumes based on bit size plus at least 25% excess in the open hole plus 10% excess in the cased-hole overlap section.

#### 5. MINIMUM SPECIFICATIONS FOR PRESSURE CONTROL:

Variance is requested to use a co-flex line between the BOP and choke manifold (instead of using a 4" OD steel line).

The minimum blowout preventer equipment (BOPE) shown in Exhibit #1 will consist of a single ram, mud cross and double ram-type (10,000 psi WP) preventer and an annular preventer (5,000-psi WP). Both units will be hydraulically operated and the ram-type will be equipped with blind rams on bottom and drill pipe rams on top.

Variance is requested to use a 5,000 psi annular BOP with the 10,000 psi BOP stack.

Pipe rams and blind rams will be operationally checked on each trip out of the hole. These checks will be noted on the daily tour sheets.

A hydraulically operated choke will be installed prior to drilling out of the intermediate casing shoe.

# **6.** TYPES AND CHARACTERISTICS OF THE PROPOSED MUD SYSTEM:

During this procedure we plan to use a Closed-Loop System and haul contents to the required disposal.

The applicable depths and properties of the drilling fluid systems are as follows.

| Depth             | Type        | Weight (ppg) | Viscosity | Water Loss |
|-------------------|-------------|--------------|-----------|------------|
| 0 – 1,275'        | Fresh - Gel | 8.6-8.8      | 28-34     | N/c        |
| 1,275' – 11,225'  | Brine       | 10.0-10.2    | 28-34     | N/c        |
| 11,225' – 11,789' | Oil Base    | 8.7-9.4      | 58-68     | N/c - 6    |
| 11,789' – 22,458' | Oil Base    | 10.0-14.0    | 58-68     | 3 - 6      |
| Lateral           |             |              |           |            |

The highest mud weight needed to balance formation is expected to be 11.5 ppg. In order to maintain hole stability, mud weights up to 14.0 ppg may be utilized.

An electronic pit volume totalizer (PVT) will be utilized on the circulating system, to monitor pit volume, flow rate, pump pressure and stroke rate.

Sufficient mud materials to maintain mud properties and meet minimum lost circulation and weight increase requirements will be kept at the wellsite at all times.

# 7. AUXILIARY WELL CONTROL AND MONITORING EQUIPMENT:

- (A) A kelly cock will be kept in the drill string at all times.
- (B) A full opening drill pipe-stabbing valve (inside BOP) with proper drill pipe connections will be on the rig floor at all times.
- (C) H<sub>2</sub>S monitoring and detection equipment will be utilized from surface casing point to TD.

## **8. LOGGING, TESTING AND CORING PROGRAM:**

Open-hole logs are not planned for this well.

GR–CCL Will be run in cased hole during completions phase of operations.

# 9. ABNORMAL CONDITIONS, PRESSURES, TEMPERATURES AND POTENTIAL HAZARDS:

The estimated bottom-hole temperature (BHT) at TD is 192 degrees F with an estimated maximum bottom-hole pressure (BHP) at TD of 8,897 psig and a maximum anticipated surface pressure of 6,206 psig (based on 14.0 ppg MW). No hydrogen sulfide or other hazardous gases or fluids have been encountered, reported or are known to exist at this depth in this area. Severe loss circulation is expected from 7,300' to Intermediate casing point.

#### 10. ANTICIPATED STARTING DATE AND DURATION OF OPERATIONS:

The drilling operation should be finished in approximately one month. If the well is productive, an additional 60-90 days will be required for completion and testing before a decision is made to install permanent facilities.

(A) EOG Resources requests the option to contract a Surface Rig to drill, set surface casing, and cement on the subject well. After WOC 8 hours or 500 psi compressive strength (whichever is greater), the Surface Rig will move off so the wellhead can be installed. A welder will cut the casing to the proper height and weld on the wellhead (both "A" and "B" sections). The weld will be tested to 1000 psi. All valves will be closed and a wellhead cap will be installed (diagram attached). If the timing between rigs is such that EOG Resources would not be able to preset the surface, the Primary Rig will MIRU and drill the well in its entirety per the APD.

#### 11. WELLHEAD:

A multi-bowl wellhead system will be utilized.

After running the 9-5/8" surface casing, a 9-5/8" BOP/BOPE system with a minimum working pressure of 10,000 psi will be installed on the wellhead system and will be pressure tested to 250 psi low followed by a 10,000 psi pressure test. This pressure test will be repeated at least every 30 days, as per Onshore Order No. 2

The minimum working pressure of the BOP and related BOPE required for drilling below the surface casing shoe shall be 10,000 psi.

The multi-bowl wellhead will be installed by vendor's representative(s). A copy of the installation instructions for the Cactus Multi-Bowl WH system has been sent to the NM BLM office in Carlsbad, NM.

The wellhead will be installed by a third party welder while being monitored by WH vendor's representative.

All BOP equipment will be tested utilizing a conventional test plug. Not a cup or J-packer type.

A solid steel body pack-off will be utilized after running and cementing the intermediate casing. After installation the pack-off and lower flange will be pressure tested to 5000 psi.

Casing strings will be tested as per Onshore Order No. 2 to at least 0.22 psi/ft or 1500 psi, whichever is greater.

641' FSL 804' FEL Section 3 T-24-S, R-32-E

**Proposed Wellbore** 

KB: 3,669' GL: 3,644'

API: 30-025-\*\*\*\*

