N * 1 1 A		STATES F THE INTERIOR <b>HC</b> D MANAGEMENT	OCD Habits			
Form 3160- 5	UNITED	STATES	and OCL		FORM APPROVED	
(August, 2007)	DEPARTMENT O	F THE INTERIOR	)BD-		OMB No. 1004- 0137	
	BUREAU OF LANI	MANAGEMENT	1 2013		Expires: July 31, 2010	
	Dordanio or Anna		N14	5. Lease Serial No	).	
SUNDRY NOTICES AND REPORTS ON WERE'S			NM-120910			
Do i aban	not use this form for propo doned well. Use Form 316	osals to drill or to re-ente 0-3 (APD) for such prop	er an osals RECEIVED	6. If Indian, Allott	tee, or Tribe Name	,
SUBMIT IN	TRIPLICATE - Other In.	structions on page 2.		7. If Unit or CA.	Agreement Name and/or 1	No.
1. Type of Well						/
Cil Well Gas Well	Other			8. Well Name and		
2. Name of Operator					nead "10" Federal	#1H /
COG Production, LLC			_ <u></u>	9. API Well No.		
3a. Address		3b. Phone No. (includ	le area code)		30-025-40423	,
2208 W. Main Street		675-7-	48-6940	10 Field and Poo	l, or Exploratory Area	
	Artesia, NM 88210 // Events of the second			Jennings-Delaware		
4. Location of wen ( <i>Poolage</i> , Sec., 1., R.,	, M., Or Survey Description	L'al.		11. County or Par		
330' FNL and 1650' FEL, Unit B, Sec	tion 10, T26S-R32E	Long.		Lea Cou		VM
12. CHECK APPROPRIATE BOZ	X(S) TO INDICATE NATU	JRE OF NOTICE, REPO	RT, OR OTHER DA	ATA		
TYPE OF SUBMISSION		TY	PE OF ACTION			
X Notice of Intent	Acidize	Deepen	Production ( Sta	art/ Resume)	Water Shut-off	
	Altering Casing	Fracture Treat	Reclamation		Well Integrity	
Subsequent Report	Casing Repair	New Construction	Recomplete		X Other	<u></u>
	Change Plans	Plug and abandon	Temporarily Ab	andon	SWD Li	ine
Final Abandonment Notice	Convert to Injection	Plug back	Water Disposal			

13. Describe Proposed or Completed Operation (clearly state all pertinent details including estimated starting date of any proposed work and approximate duration thereof. If the proposal is to deepen directionally or recomplete horizontally, give subsurface locations and measured and true vertical depths or pertinent markers and sands. Attach the Bond under which the work will performed or provide the Bond No. on file with the BLM/ BIA. Required subsequent reports shall be filed within 30 days following completion of the involved operations. If the operation results in a multiple completion or recompletion in a new interval, a Form 3160-4 shall be filed once testing has been completed. Final Abandonment Notice shall be filed only after all requirements, including reclamantion, have been completed, and the operator has determined that the site is ready for final inspection.)

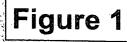
, surface pipeline

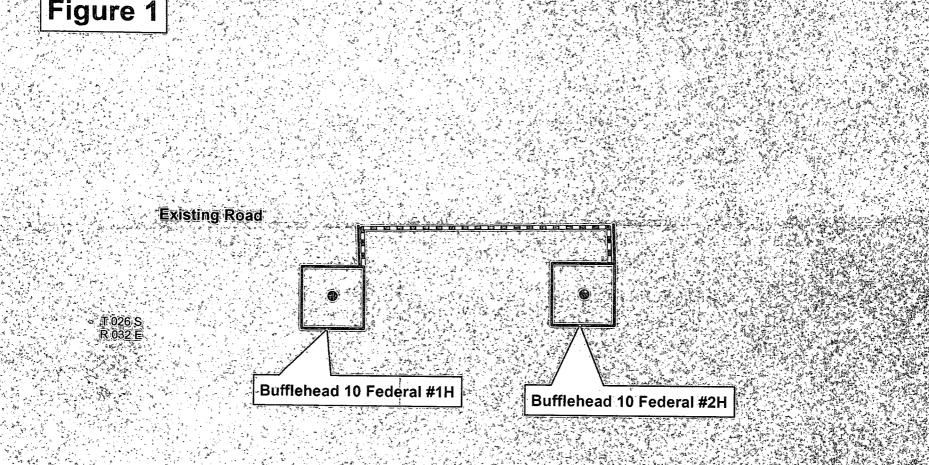
COG Production LLC, proposes to construct a 4" SWD flow line from the Bufflehead "10" Federal #1H to the Bufflehead "10" Federal #2H in the NE/4 of Section 10, T26S-R32 E, Lea County, New Mexico.

The SWD line will be 30 feet wide and 1262.0 feet long (see attached plat).

2

14. I hereby certify that the foregoing is true and correct.							
Name (Printed/ Typed)							
Monty Sanders, A	Title: Regulatory Technician						
Signature M. Unders	Date: 10/10/12						
THIS SPACE FOR FEDERAL OR STATE OFFICE USE							
Approved by: //s/ James A. Amos	FIELD MANAGER	Date: JAN 10 2013					
Conditions of approval, if any are attached. Approval of this notice does not warran	t or						
Title 18 U.S.C. Section 1001 AND Title 43 U.S.C. Section 1212, make it a crim- States any false, fictitiousor fraudulent statements or representations as to any matter within its.	e for any person knowingly and willfully to r jurisdiction.	nake any department or agency of the United					
(Instructions on page 2)							

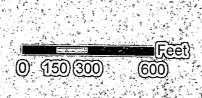






No warranty is made by the Bureau of Land Management as to the accuracy, reliability, or completeness of these data for individual (use or aggregate use with other data, or for purposes not intended) by BLM "Spatial information may not meet National Map Accuracy) (Standards This information may be updated without notification)

15.1



a ,	Legend	The second s		18.12
	an analysis a generative of a star and a star star star and a star star a generative star star star star star s	Access_Road	であ	
		Pipeline Route		
		Well_Pad		
- 0 <sup>4</sup>				

## BLM LEASE NUMBER: NM120910 COMPANY NAME: COG Production, LLC WELL NO. & NAME: Bufflehead 10 Federal #1H

## STANDARD STIPULATIONS FOR SURFACE INSTALLED PIPELINES

A copy of the Sundry Notice and attachments, including stipulations, survey plat and/or map, will be on location during construction. BLM personnel may request to you a copy of your permit during construction to ensure compliance with all stipulations.

Holder agrees to comply with the following stipulations to the satisfaction of the Authorized Officer:

1. The holder shall indemnify the United States against any liability for damage to life or property arising from the occupancy or use of public lands under this grant.

2. The holder shall comply with all applicable Federal laws and regulations existing or hereafter enacted or promulgated. In any event, the holder shall comply with the Toxic Substances Control Act of 1976 as amended, 15 USC 2601 et seq. (1982) with regards to any toxic substances that are used, generated by or stored on the right-of-way or on facilities authorized under this right-of-way grant. (See 40 CFR, Part 702-799 and especially, provisions on polychlorinated biphenyls, 40 CFR 761.1-761.193.) Additionally, any release of toxic substances (leaks, spills, etc.) in excess of the reportable quantity established by 40 CFR, Part 117 shall be reported as required by the Comprehensive Environmental Response, Compensation, and Liability Act, section 102b. A copy of any report required or requested by any Federal agency or State government as a result of a reportable release or spill of any toxic substances shall be furnished to the authorized officer concurrent with the filing of the reports to the involved Federal agency or State government.

3. The holder agrees to indemnify the United States against any liability arising from the release of any hazardous substance or hazardous waste (as these terms are defined in the Comprehensive Environmental Response, Compensation and Liability Act of 1980, 42 U.S.C. 9601, <u>et seq</u>. or the Resource Conservation and Recovery Act, 42 U.S.C. 6901, <u>et seq</u>.) on the Right-of-Way (unless the release or threatened release is wholly unrelated to activity of the Right-of-Way holder's activity on the Right-of-Way), or resulting from the activity of the Right-of-Way holder on the Right-of-Way. This agreement applies without regard to whether a release is caused by the holder; its agent, or unrelated third parties.

4. The holder shall be liable for damage or injury to the United States to the extent provided by 43 CFR Sec. 2883.1-4. The holder shall be held to a standard of strict liability for damage or injury to the United States resulting from pipe rupture, fire, or spills caused or substantially aggravated by any of the following within the right-of-way or permit area:

à.

Activities of the holder including, but not limited to construction, operation, maintenance, and termination of the facility.

Activities of other parties including, but not limited to:

- (1) Land clearing.
- (2) Earth-disturbing and earth-moving work.

(3) Blasting.

(4) Vandalism and sabotage.

## Acts of God.

The maximum limitation for such strict liability damages shall not exceed one million dollars (\$1,000,000) for any one event, and any liability in excess of such amount shall be determined by the ordinary rules of negligence of the jurisdiction in which the damage or injury occurred.

This section shall not impose strict liability for damage or injury resulting primarily from an act of war or from the negligent acts or omissions of the United States.

5. If, during any phase of the construction, operation, maintenance, or termination of the pipeline, any oil, salt water, or other pollutant should be discharged from the pipeline system, impacting Federal lands, the control and total removal, disposal, and cleaning up of such oil, salt water, or other pollutant, wherever found, shall be the responsibility of the holder, regardless of fault. Upon failure of the holder to control, dispose of, or clean up such discharge on or affecting Federal lands, or to repair all damages resulting therefrom, on the Federal lands, the Authorized Officer may take such measures as he deems necessary to control and clean up the discharge and restore the area, including, where appropriate, the aquatic environment and fish and wildlife habitats, at the full expense of the holder. Such action by the Authorized Officer shall not relieve the holder of any responsibility as provided herein.

6. The pipeline shall be routed no farther than 6 feet from and parallel to existing roads. The authorized right-of-way width will be 20 feet. 14 feet of the right-of-way width will consist of existing disturbance (existing lease roads) and the remaining 6 feet will consist of area adjacent to the disturbance. All construction and maintenance activity will be confined to existing roads.

7. No blading or clearing of any vegetation will be allowed unless approved in writing by the Authorized Officer.

8. The holder shall install the pipeline on the surface in such a manner that will minimize suspension of the pipeline across low areas in the terrain. In hummocky of duney areas, the pipeline will be "snaked" around hummocks and dunes rather then suspended across these features.

9. The pipeline shall be buried with a minimum of 24 inches under all roads, "two-tracks," and trails. Burial of the pipe will continue for 20 feet on each side of each crossing. The condition of the road, upon completion of construction, shall be returned to at least its former state with no bumps or dips remaining in the road surface.

b.

· c.

10. The holder shall minimize disturbance to existing fences and other improvements on public lands. The holder is required to promptly repair improvements to at least their former state. Functional use of these improvements will be maintained at all times. The holder will contact the owner of any improvements prior to disturbing them. When necessary to pass through a fence line, the fence shall be braced on both sides of the passageway prior to cutting of the fence. No permanent gates will be allowed unless approved by the Authorized Officer.

11. In those areas where erosion control structures are required to stabilize soil conditions, the holder will install such structures as are suitable for the specific soil conditions being encountered and which are in accordance with sound resource management practices.

12. Excluding the pipe, all above-ground structures not subject to safety requirement shall be painted by the holder to blend with the natural color of the landscape. The paint used shall be a color which simulates "Standard Environmental Colors" – **Shale Green**, Munsell Soil Color No. 5Y 4/2; designated by the Rocky Mountain Five State Interagency Committee.

13. The pipeline will be identified by signs at the point of origin and completion of the right-ofway and at all road crossings. At a minimum, signs will state the holder's name, BLM serial number, and the product being transported. Signs will be maintained in a legible condition for the life of the pipeline.

14. The holder shall not use the pipeline route as a road for purposes other than routine maintenance as determined necessary by the Authorized Officer in consultation with the holder. The holder will take whatever steps are necessary to ensure that the pipeline route is not used as a roadway.

15. Any cultural and/or paleontological resource (historic or prehistoric site or object) discovered by the holder, or any person working on his behalf, on public or Federal land shall be immediately reported to the authorized officer. Holder shall suspend all operations in the immediate area of such discovery until written authorization to proceed is issued by the authorized officer. An evaluation of the discovery will be made by the authorized officer to determine appropriate cultural or scientific values. The holder will be responsible for the cost of evaluation and any decision as to proper mitigation measures will be made by the authorized officer after consulting with the holder.

16. The operator shall be held responsible if noxious weeds become established within the areas of operations. Weed control shall be required on the disturbed land where noxious weeds exist, which includes the roads, powerline corridor, and adjacent land affected by the establishment of weeds due to this action. The operator shall consult with the Authorized Officer for acceptable weed control methods, which include following EPA and BLM requirements and policies.