Property Code

DISTRICT II 811 S. First St., Artesia, NM 88210 Phone: (575) 748-1283 Fax: (575) 748-9720

DISTRICT III 1000 Rio Brazos Road, Aziec, NM 87410 FEB 1 4 2013 Phone: (505) 334-6178 Fax: (505) 334-6170

DISTRICT 1
1625 N. French Dr., Hobbs, NM 88240
Phone: (575) 393-6161 Fax: (575) 393-0720 HOBBS OCD OIL CONSERVATION DIVISION

DISTRICT II 1220 South St. Francis Dr.

Form C-102 Revised August 1, 2011 Submit one copy to appropriate District Office

DAMENDED REPORT

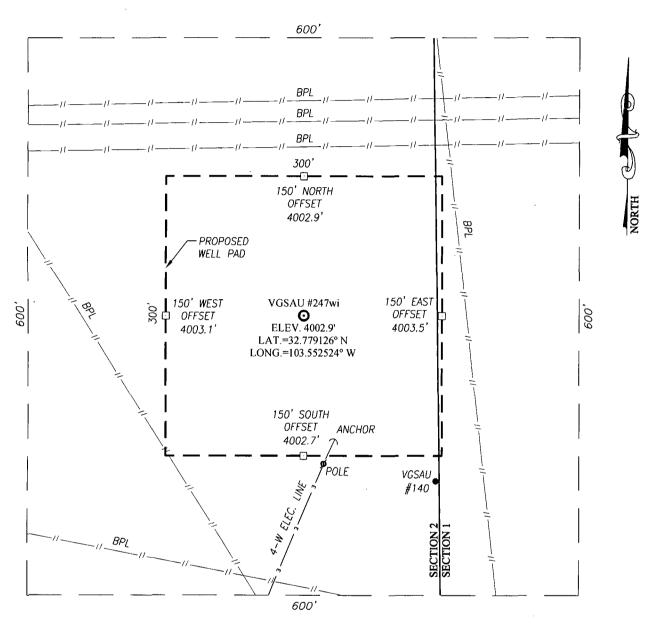
Phone: (303) 3376-11.

DISTRICT IV
1220 S. St. Francis Dr., Santa Fe, NM 87505
Phone: (505) 476-3460 Fax: (505) 476-3460 Fax:

Santa Fe, New Mexico 87505

30022	VACCUM GEAVE	VACCUM GEAYDING AN AUDIES VGSAU MINIT					247	
OGRID No.	CH	Operator Name CHEVRON USA INC				Elevation 4003		
Surface Location								
UL or lot No. Section	Township Range	Lot Idn	Feet from the	North/South line	Feet from the	East/West line	County	
H 2	18-S 34-E		1800	NORTH	145	EAST	LEA	
Bottom Hole Location If Different From Surface								
UL or lot No. Section	1 . 1	Lot Idn	Feet from the	North/South line	Feet from the	East/West line	County	
H 2 Dedicated Acres Join	185 346		1320 ler No.	MORTH	100	LASI	LEA	
40								
NO ALLOWABLE WILL BE ASSIGNED TO THIS COMPLETION UNTIL ALL INTERESTS HAVE BEEN CONSOLIDATED OR A NON-STANDARD UNIT HAS BEEN APPROVED BY THE DIVISION								
	NAD  SURFAC  Y=64  X=7-  LAT.=3		<del> </del>		I hereby cer complete to that this org unleased min proposed be well at this of such min pooling agn heretofore.  Signature Printed N. E-mail Ad  SURV I hereby cer was plotted me or under and correct  Date of Su Signature I Signature	EYOR CERTIFITY  The strict of	erein is true and e and belief, and orking interest or including the a right to drill this tract with an owner or to a voluntary wooling order  LON  CATION  Shown on this plat surveys made by the same is true  2012  Surveyor:	

## SECTION 2, TOWNSHIP 18 SOUTH, RANGE 34 EAST, N.M.P.M. LEA COUNTY NEW MEXICO



DIRECTIONS TO LOCATION

FROM THE INTERSECTION OF STATE HIGHWAY 238 AND TEXAS CAMP ROAD FOLLOW TEXAS CAMP ROAD WEST APPROX 1.1 MILES. TURN LEFT AND GO SOUTH APPROX 0.1 MILES. THE LOCATION IS APPROX 200 FEET WEST.



PROVIDING SURVEYING SERVICES
SINCE 1946
JOHN WEST SURVEYING COMPANY
412 N. DAL PASO

HOBBS, N.M. 88240 (575) 393-3117 www.jwsc.biz 100 0 100 200 Feet
| Scale: 1"=100'

# CHEVRON USA INC

VGSAU #247wi WELL LOCATED 1800 FEET FROM THE NORTH LINE AND 145 FEET FROM THE EAST LINE OF SECTION 2, TOWNSHIP 18 SOUTH, RANGE 34 EAST, N.M.P.M., LEA COUNTY, NEW MEXICO

Survey Date: 10/19/12

CAD Date: 10/30/12

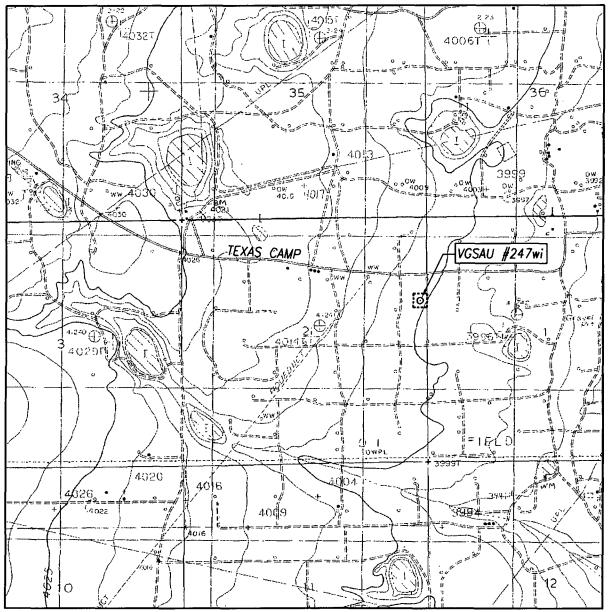
Drawn By: BKL

W.O. No.: 12111708 Rev:

Rel. W.O.:

Sheet 1 of 1

# LOCATION VERIFICATION MAP



SCALE: 1'' = 2000'

CONTOUR INTERVAL: LOVINGTON SW, N.M. - 5'

SEC. 2 TWP. 18-S RGE. 34-E

SURVEY N.M.P.M.

COUNTY LEA STATE NEW MEXICO

DESCRIPTION 1800' FNL & 145' FEL

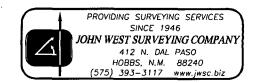
ELEVATION 4003'

OPERATOR CHEVRON USA INC

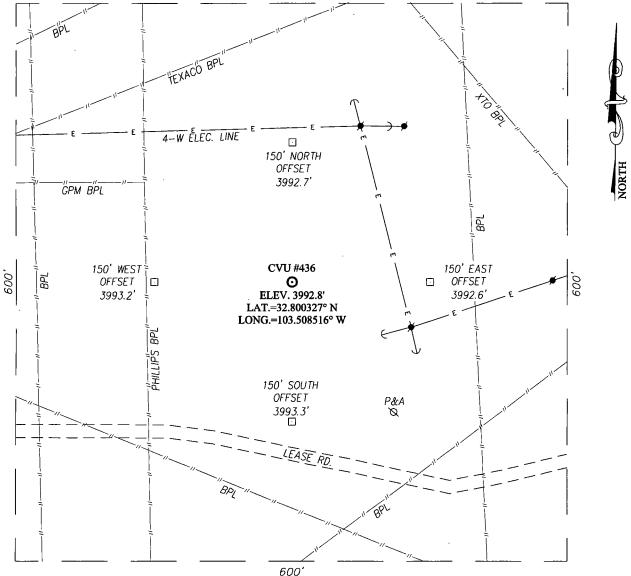
LEASE VGSAU

U.S.G.S. TOPOGRAPHIC MAP

LOVINGTON SW, N.M.

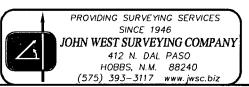


# SECTION 25, TOWNSHIP 17 SOUTH, RANGE 34 EAST, N.M.P.M. NEW MEXICO



DIRECTIONS TO LOCATION

FROM THE INTERSECTION OF ST. HWY. #238 AND CO. RD. #50 (BUCKEYE) GO SOUTH APPROX. 0.1 MILES. TURN RIGHT AND GO WEST APPROX. 0.2 MILES TO THIS LOCATION.

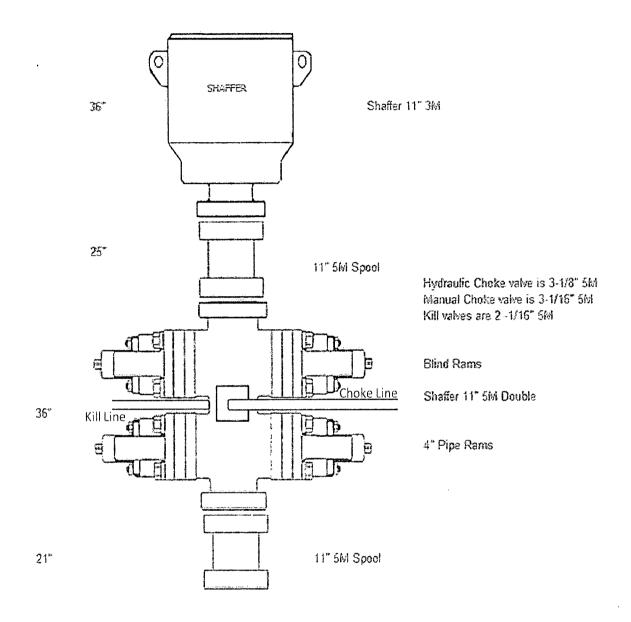


100 0 100 200 Feet

| Scale: 1"=100'

# CHEVRON USA INC.

CVU #436 WELL LOCATED 600 FEET FROM THE SOUTH LINE AND 1100 FEET FROM THE EAST LINE OF SECTION 25, TOWNSHIP 17 SOUTH, RANGE 34 EAST, N.M.P.M., LEA COUNTY, NEW MEXICO



## **Choke Manifold Diagram**

