MAY 2 1 2013

COG Operating LLC

RECEIVED

Hydrogen Sulfide Drilling Operation Plan

I. HYDROGEN SULFIDE TRAINING

All personnel, whether regularly assigned, contracted, or employed on an unscheduled basis, will receive training from a qualified instructor in the following areas prior to commencing drilling operations on this well:

- 1. The hazards an characteristics of hydrogen sulfide (H2S)
- 2. The proper use and maintenance of personal protective equipment and life support systems.
- 3. The proper use of H2S detectors alarms warning systems, briefing areas, evacuation procedures, and prevailing winds.
- 4. The proper techniques for first aid and rescue procedures.

In addition, supervisory personnel will be trained in the following areas:

- 1. The effects of H2S on metal components. If high tensile tubular are to be used, personnel well be trained in their special maintenance requirements.
- 2. Corrective action and shut-in procedures when drilling or reworking a well and blowout prevention and well control procedures.
- 3. The contents and requirements of the H2S Drilling Operations Plan and Public Protection Plan.

There will be an initial training session just prior to encountering a known or probable H2S zone (within 3 days or 500 feet) and weekly H2S and well control drills for all personnel in each crew. The initial training session shall include a review of the site specific H2S Drilling Operations Plan and the Public Protection Plan. The concentrations of H2S of wells in this area from surface to TD are low enough that a contingency plan is not required.

II. H2S SAFETY EQUIPMENT AND SYSTEMS

Note: All H2S safety equipment and systems will be installed, tested, and operational when drilling reaches a depth of 500 feet above, or three days prior to penetrating the first zone containing or reasonable expected to contain H2S.

1. Well Control Equipment:

- A. Flare line.
- B. Choke manifold. w remotely operated choke
- C. Closed Loop Blow Down Tank
- D. Blind rams and pipe rams to accommodate all pipe sizes with properly sized closing unit.
- E. Auxiliary equipment may include if applicable: annular preventer & rotating head.

2. Protective equipment for essential personnel:

A. SCBA (Self contained breathing apparatus) 30-minute units located in the doghouse and at briefing areas, as indicated on well site diagram.

3. H2S detection and monitoring equipment:

A. Portable H2S monitors positioned on location for best coverage and response. These units have warning lights and audible sirens when H2S levels of 20 PPM are reached.

4. Visual warning systems:

- A. Wind direction indicators as shown on well site diagram.
- B. Caution/Danger signs (Exhibit #7) shall be posted on roads providing direct access to location. Signs will be painted a high visibility yellow with black lettering of sufficient size to be readable at a reasonable distance from the immediate location. Bilingual signs will be used, when appropriate. See example attached.

5. Mud program:

A. The mud program has been designed to minimize the volume of H2S circulated to surface. Proper mud weight, safe drilling practices, and the use of H2S scavengers will minimize hazards when penetrating H2S bearing zones.

6. Metallurgy:

- A. All drill strings, casings, tubing, wellhead, blowout preventer, drilling spool, kill lines, choke manifold and lines, and valves shall be suitable for H2S service.
- B. All elastomers used for packing and seals shall be H2S trim.

7. Communication:

- A. Radio communications in company vehicles including cellular telephone and 2-way radio.
- B. Land line (telephone) communication at Office.

8. Well testing:

- A. Drill stem testing will be performed with a minimum number of personnel in the immediate vicinity, which are necessary to safely and adequately conduct the test. The drill stem testing will be conducted during daylight hours and formation fluids will not be flowed to the surface. All drill-stem-testing operations conducted in an H2S environment will use the closed chamber method of testing.
- B. There will be no drill stem testing.

EXHIBIT #7

WARNING YOU ARE ENTERING AN H2S

AUTHORIZED PERSONNEL ONLY

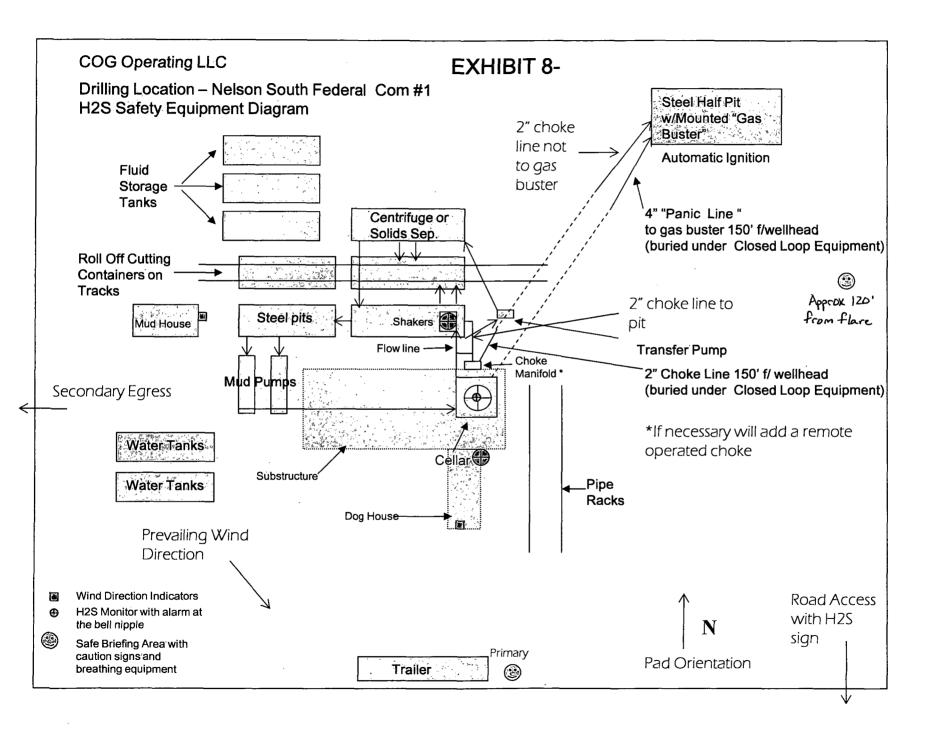
- 1. BEARDS OR CONTACT LENSES NOT ALLOWED
- 2. HARD HATS REQUIRED
- 3. SMOKING IN DESIGNATED AREAS ONLY
- 4. BE WIND CONSCIOUS AT ALL TIMES
- 5. CHECK WITH COG OPERATING FOREMAN AT

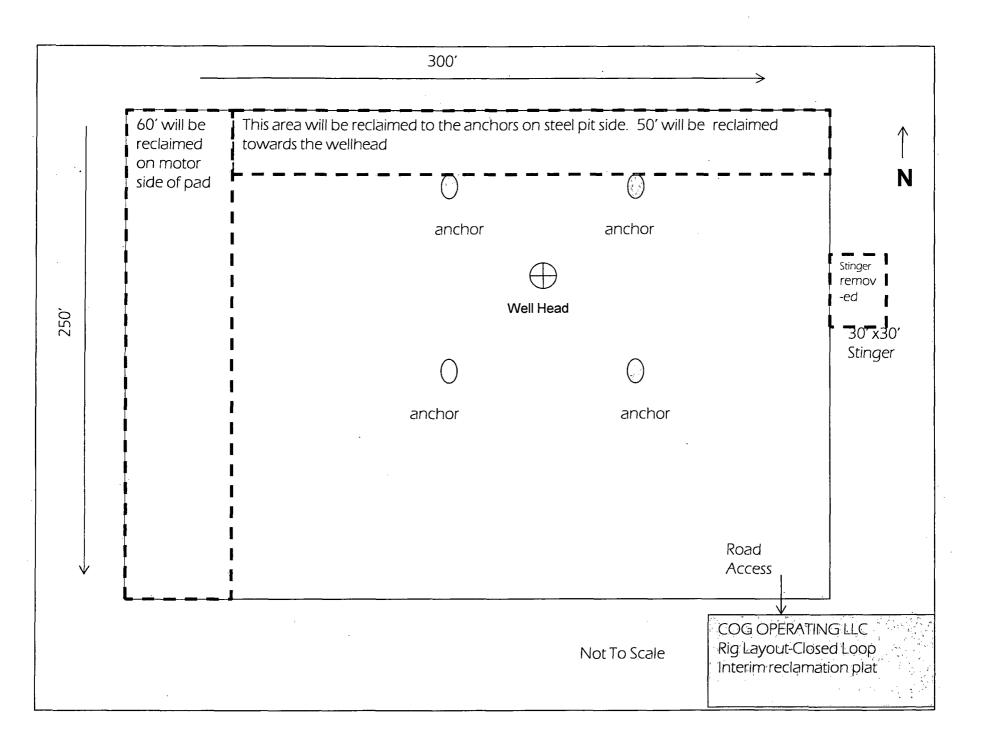
COG OPERATING LLC 1-432-683-7443 1-575-746-2010

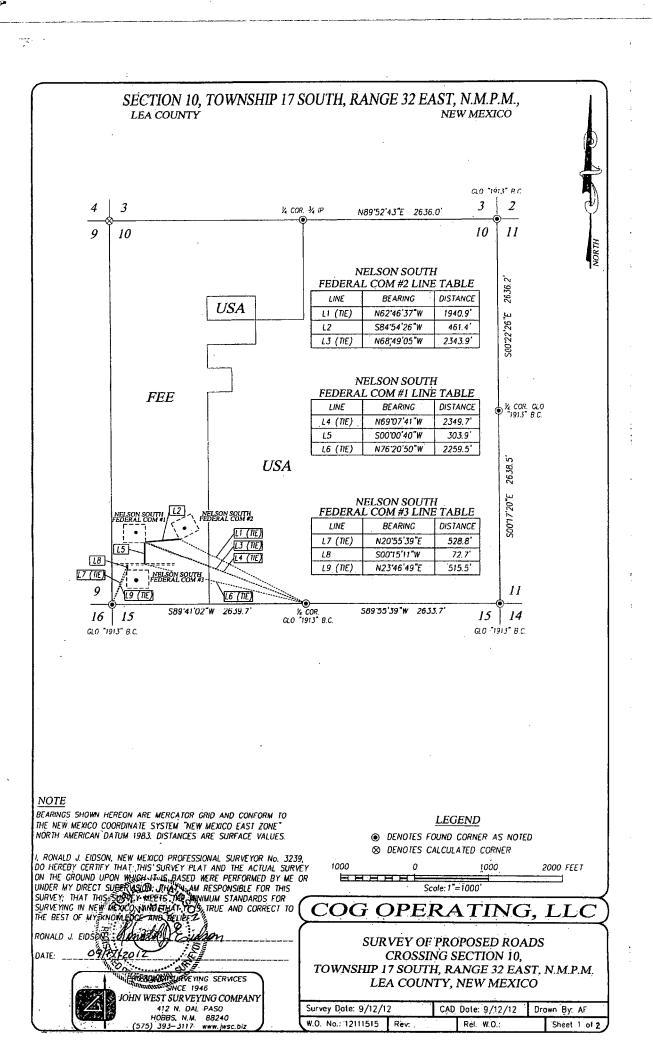
EDDY COUNTY EMERGENCY NUMBERS

ARTESIA FIRE DEPT. 575-746-5050 ARTESIA POLICE DEPT. 575-746-5000 EDDY CO. SHERIFF DEPT. 575-746-9888 LEA COUNTY EMERGENCY NUMBERS

HOBBS FIRE DEPT. 575-397-9308 HOBBS POLICE DEPT. 575-397-9285 LEA CO. SHERIFF DEPT. 575-396-1196







SECTION 10, TOWNSHIP 17 SOUTH, RANGE 32 EAST, N.M.P.M., LEA COUNTY

DESCRIPTION TO THE NELSON SOUTH FEDERAL COM #2

SURVEY OF A PROPOSED ROAD CROSSING SECTION 10. TOWNSHIP 17 SOUTH, RANGE 32 EAST, N.M.P.M., LEA COUNTY, NEW MEXICO, AND BEING MORE PARTICULARLY DESCRIBED AS FOLLOWS:

BEGINNING AT A POINT IN THE SOUTHWEST QUARTER OF THE SOUTHWEST QUARTER OF SAID SECTION 10, WHICH LIES N62'46'37"W 1940.9 FEET FROM THE SOUTH QUARTER CORNER OF SAID SECTION 10: THEN S84'54'26"W 461.4 FEET TO A POINT IN SAID SOUTHWEST QUARTER OF THE SOUTH QUARTER OF SAID SECTION 10, WHICH LIES N68'49'05"W 2343.9 FEET FROM SAID SOUTH QUARTER CORNER OF SAID SECTION 10.

TOTAL LENGTH EQUALS 461.4 FEET OR 27.96 RODS.

DESCRIPTION TO THE NELSON SOUTH FEDERAL COM #1

SURVEY OF A PROPOSED ROAD CROSSING SECTION 10, TOWNSHIP 17 SOUTH, RANGE 32 EAST, N.M.P.M., LEA COUNTY, NEW MEXICO, AND BEING MORE PARTICULARLY DESCRIBED AS FOLLOWS:

BEGINNING AT A POINT IN THE SOUTHWEST QUARTER OF THE SOUTHWEST QUARTER OF SAID SECTION 10, WHICH LIES N69'07'41 W 2349.7 FEET FROM THE SOUTH QUARTER CORNER OF SAID SECTION 10; THEN S00°00'40"W 303.9 FEET TO A POINT IN SAID SOUTHWEST QUARTER OF THE SOUTHWEST QUARTER OF SAID SECTION 10, WHICH LIES N76"20"50"W 2259.5 FEET FROM THE SOUTH QUARTER CORNER OF SAID SECTION 10.

TOTAL LENGTH EQUALS 303.9 FEET OR 18.42 RODS.

DESCRIPTION TO THE NELSON SOUTH FEDERAL COM #3

SURVEY OF A PROPOSED ROAD CROSSING SECTION 10, TOWNSHIP 17 SOUTH, RANGE 32 EAST, N.M.P.M., LEA COUNTY, NEW MEXICO, AND BEING MORE PARTICULARLY DESCRIBED AS FOLLOWS:

BEGINNING AT A POINT IN THE SOUTHWEST QUARTER OF THE SOUTHWEST QUARTER OF SAID SECTION 10, WHICH LIES N20"55"39"E 582.8 FEET FROM THE SOUTHWEST CORNER OF SAID SECTION 10: THEN 500"15"11"W 72.7 FEET TO A POINT IN SAID SOUTHWEST QUARTER OF THE SOUTHWEST QUARTER OF SAID SECTION 10, WHICH LIES N23-46'49'E 515.5 FEET FROM SAID SOUTHWEST CORNER OF SAID SECTION 10.

TOTAL LENGTH EQUALS 72.7 FEET OR 4.41 RODS.

RONALD J. EIDSON, NEW MEXICO PROFESSIONAL SURVEYOR No. 3239, I, KUNALU J. EIDSON, NEW MEXICO PROFESSIONAL SURVEYOR NO. 3239,

OD HEREBY CERTIFY THAT THIS SURVEY PLAT AND THE ACTUAL SURVEY

ON THE GROUND UPON WHICH IT IS BASED WERE PERFORMED BY ME OR

UNDER MY DIRECT SUPERVISION THAT I AM RESPONSIBLE FOR THIS

SURVEY. THAT THE SURVEY MEDISTRIE MINIMUM STANDARDS FOR

SURVEYING IN REDMENIO AND TRATITIS TRUE AND CORRECT TO

THE BEST OF MERIOD THAT IS TRUE AND CORRECT TO

RONALD J. EIDSON (APPARALL)

PROVIDING SURVEYING SERVICES SINCE 1946 OHN WEST SURVEYING COMPANY

412 N. DAL PASO HOBBS, N.M. 88240 (575) 393-3117 www.jwsc.biz

COG OPERATING, LLC

SURVEY OF PROPOSED ROADS **CROSSING SECTION 10,** TOWNSHIP 17 SOUTH, RANGE 32 EAST, N.M.P.M. LEA COUNTY, NEW MEXICO

Survey Date: 9/12/12

CAD Date: 9/12/12

Drawn By: AF

W.O. No.: 12111515 Rev. .

Rel. W.O.:

Sheet 2 of 2