District I 1625 N. French Dr., Hobbs, NM 88240 Phone: (575) 393-6161 Fax: (575) 393-0720 District II		State of New Mexico Energy Minerals and Natural Reso	HOBBS OCD	Form C-101 Revised November 14, 2012
811 S. First St., Artesia, NM 88210 Phone: (575) 748-1283 Fax: (575) 748-9720 District III 1000 Rio Brazos Road, Aztec, NM 87410	HOBBS OCD	Oil Conservation Division		AMENDED REPORT
Phone: (505) 334-6178 Fax: (505) 334-6170 <u>District IV</u> 1220 S. St. Francis Dr., Santa Fe, NM 87505 Phone: (505) 476-3460 Fax: (505) 476-3462	JUN 17 2013	1220 South St. Francis Dr. Santa Fe, NM 87505	RECEIVED	

APPLICATION FOR PERMIT TO DRILL, RE-ENTER, DEEPEN, PLUGBACK, OR ADD A ZONE

			Operator Name a			, DELLE	<u>,,,,,,,,,,,,,,,,,,,,,,,,,,,,,,,,,,,,,</u>	² OGRID Number	
			•				269324		
		LI	NN OPERAT 500 Travis, S	ING, INC lite 5100	•		20,521	³ API Number	
		I	Houston, Texa	as 77002			_300	25-41	221
⁴ Prop 30	erty Code 19534			CAPRO	² Property Name CK MALJAMA	R UNIT		60	No. 5
				7.	Surface Locatio	n			
UL - Lot	Section	Township	Range	Lot Idn	Feet from	N/S Line	Feet From	E/W Line	County
0	19	17S	33E		394'	SOUTH	1646'	EAST	LEA
				⁸ Prop	osed Bottom Hol	e Location			
UL - Lot	Section	Township	Range	Lot Idn	Feet from	N/S Line	Feet From	E/W Line	County
0	19	17S	33E		394'	SOUTH	1646'	EAST	LEA
	L	<u>_</u>		9.	Pool Informatio	l n		I	
				F	ool Name				Pool Code
Maljamar;Grayburg - San Andres					43329				
				Additi	onal Well Inform	nation			
^{11.} Wo	ork Type		^{12.} Well Type		13. Cable/Rotary		14. Lease Type	15. Groun	d Level Elevation
	N		0		R		S		4075'
^{16.} N	Iultiple		17. Proposed Depth		18. Formation		19. Contractor	20.	Spud Date

N	5500'		San Andres	TBD		09/01/2013	
Depth to Ground water	Distance from		nearest fresh water well		Distance to n	earest surface water	
1179'	7474'				6363'		

^{21.} Proposed Casing and Cement Program

Hole Size	Casing Size	Casing Weight/ft	Setting Depth	Sacks of Cement	Estimated TOC
12-1/4"	8-5/8"	24.00#/J55 STC	1210'	632	Surface
7-7/8"	5-1/2"	15.50#/J55 LTC	5500'	764	Surface
-	12-1/4"	12-1/4" 8-5/8" 7-7/8" 5-1/2"	12-1/4" 8-5/8" 24.00#/J55 STC 7-7/8" 5-1/2" 15.50#/J55 LTC	12-1/4" 8- 5/8" 24.00#/J55 STC 1210'	12-1/4" 8-5/8" 24.00#/J55 STC 1210' 632 7-7/8" 5-1/2" 15.50#/J55 LTC 5500' 764

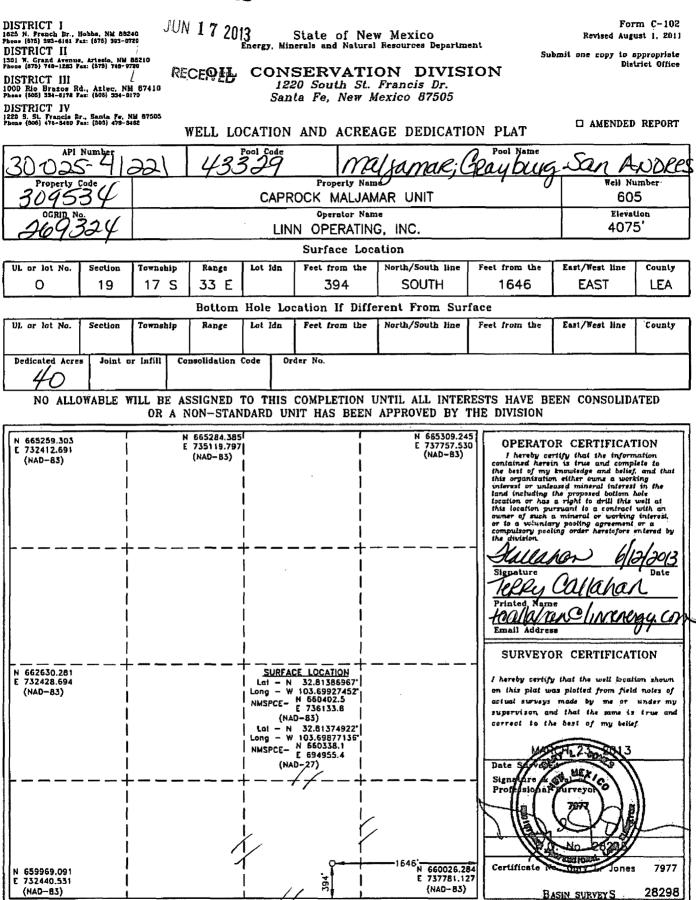
Casing/Cement Program: Additional Comments

^{22.} Proposed Blowout Prevention Program

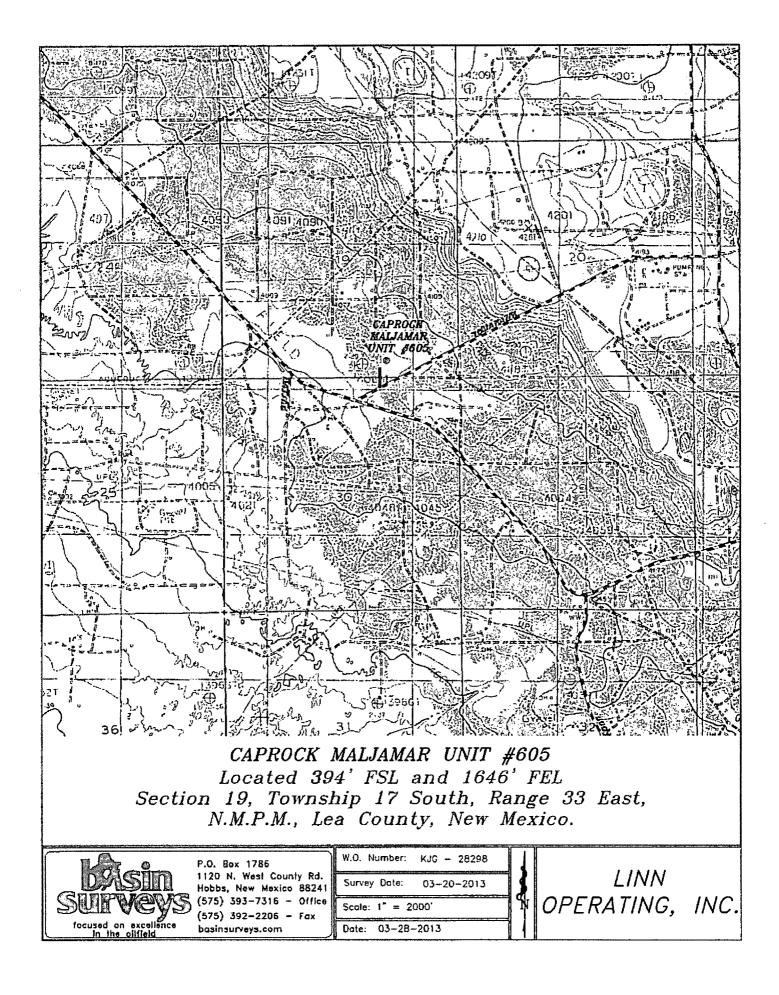
			<u> </u>
Туре	Working Pressure	Test Pressure	Manufacturer
DOUBLE	2000 PSI	3000 PSI	CAMERON

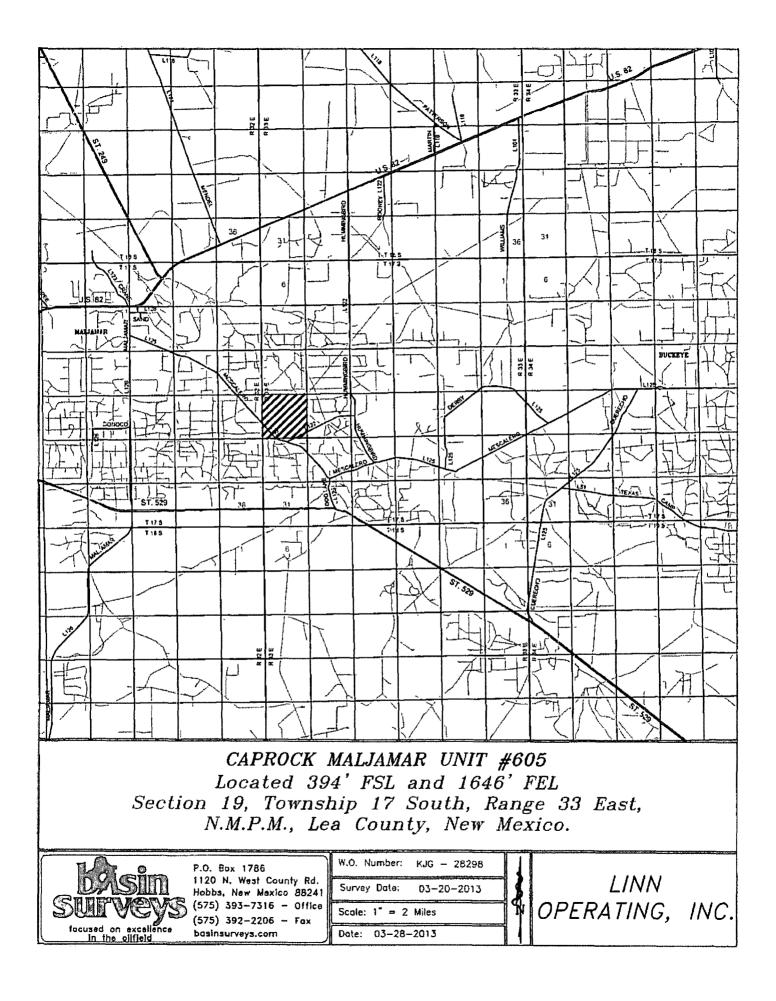
best of my knowledge and belief.	given above is true and complete to the	OIL CONSERVATION DIVISION
I further certify that I have complete 19.15.14.9 (B) MAC , if applicat Signature:	l with 19.15.14.9 (A) NMAC 🗌 and/c ole.	Approved By:
Printed name: Terry Callahan		Title: Petroleum Engineer
Title: Regulatory Compliance Specialist III		Approved Date: 06/18/13 Expiration Date: 08/18/16
E-mail Address: tcallahan@linnenergy.com		
Date: 06/12/2013	Phone: 281-840-4272	Conditions of Approval Attached


HOBBS OCD



SECTION 19, TOWNSHIP 17 SOULEA COUNTY,	UTH, RANGE 33 EAST, N.M.P.M., New Mexico.
4073.2' LINN OPERATING, INC. CAPROCK MALJAMAR UNIT #605 ELEV 4075' Long - W 103.69927452: Long - W 103.69927135: NMSPCC - K 660338.1 4072.6 (NAD-83) MSPCC - N 660338.1 4072.6 (NAD-27)	4079.6' 150' 0 150' 2 4078.2' 100 200 0 200 400 FEET
DIRECTIONS TO LOCATION:	SCALE: 1" = 200'
FROM MESCALERO AND TOMAHAWK ROAD, GO EAST	LINN OPERATING, INC.
ON TOMAHAWK ROAD FOR 0.1 MILE TO PROPOSED LEASE ROAD.	REF: CAPROCK MALJAMAR UNIT #605 / WELL PAD TOPO
	THE CAPROCK MALJAMAR UNIT #605 LOCATED 394' FROM
	THE SOUTH LINE AND 1646' FROM THE EAST LINE OF
BASIN SURVEYS P.O. BOX 1786-HOBBS, NEW MEXICO	SECTION 19, TOWNSHIP 17 SOUTH, RANGE 33 EAST,
W.O. Number: 28298 Drawn By: K. GOAD	N.M.P.M., LEA COUNTY, NEW MEXICO.
Date: 03-28-2013 Disk: KJG - 28298WELL	Survey Date: 03-20-2013 Sheet 1 of 1 Sheets







CAPROCK MALJAMAR UNIT #605 Located 394' FSL and 1646' FEL Section 19, Township 17 South, Range 33 East, N.M.P.M., Lea County, New Mexico.

F.O. Box 1786 1120 N. West County Rd. Hobbs, New Mexico 8824 (575) 393-7316 - Offici (575) 392-2206 - Fax basinsurveys.com			LINN OPERATING, I	NC.
---	--	--	----------------------	-----