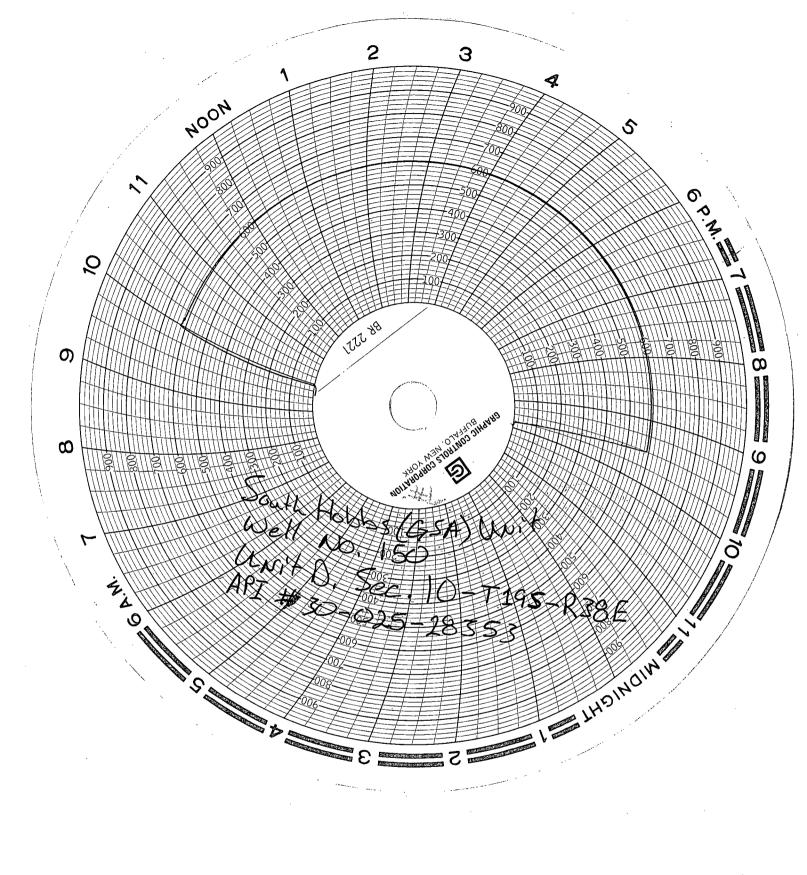

State of New Mexico Energy, Minerals and Natural Resources Department

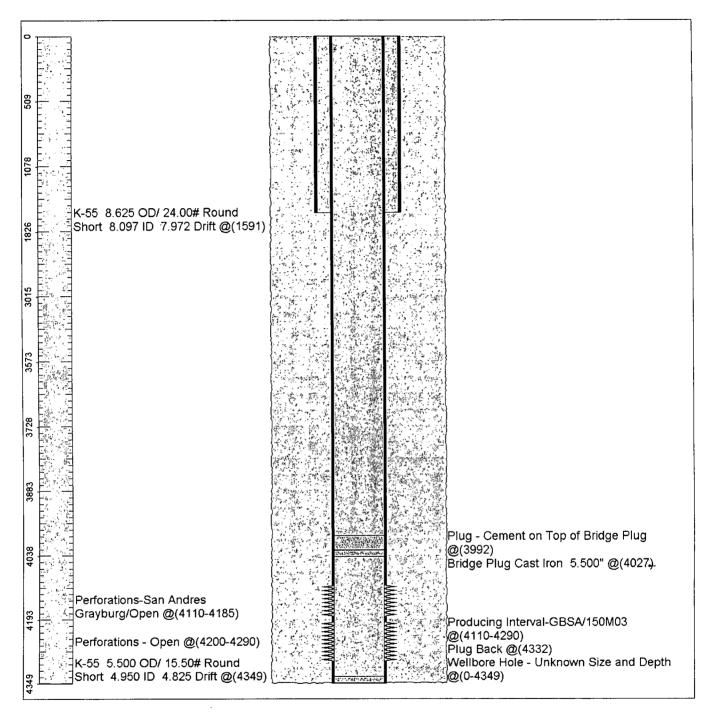
| FILE IN TRIPLICATE | 5 SEDVATION DIVISION | Revised 5-27-2004 |
|--|-----------------------------------|--|
| FILE IN TRIPLICATE OIL CON DISTRICT I 1625 N. French Dr., Hobbs, NM 88240 DISTRICT II | 0 South St. Francis Dr. | WELL API NO. |
| 1625 N. French Dr. , Hobbs, NM 88240 HODD S | anta Fe, NM 87505 | 30-025-28353 |
| | | 5. Indicate Type of Lease |
| 1301 W. Grand Ave, Artesia, NM 88210 JUL 20 | | STATE X FEE 6. State Oil & Gas Lease No. |
| 1000 Rio Brazos Rd, Aztec, NM 87410 | | 6. State On & Gas Lease No. |
| SUNDRY NOTICES AND REPORTS | ON WELLS | 7. Lease Name or Unit Agreement Name |
| (DO NOT USE THIS FORM FOR PROPOSALS TO DRILL OR TO | | South Hobbs (G/SA) Unit |
| DIFFERENT RESERVOIR. USE "APPLICATION FOR PERMIT" 1. Type of Well: | (Form C-101) for such proposals.) | 8. Well No. 150 |
| | ther Temporarily Abandoned | 8. Well No. 150 |
| 2. Name of Operator | Temporarily Houndoned | 9. OGRID No. 157984 |
| Occidental Permian Ltd. | | |
| 3. Address of Operator HCR 1 Box 90 Denver City, TX 79323 | | 10. Pool name or Wildcat Hobbs (G/SA) |
| 4. Well Location | | |
| Unit Letter D : 330 Feet From The Nort | h Line and 1220 Feet | t From The West Line |
| Section 10 Township 1 | 9-S Range 38-E | E NMPM Lea County |
| 11. Elevation (Show wheth | | |
| 3622' КВ | | |
| Pit or Below-grade Tank Application or Closure | | |
| Pit Type Depth of Ground Water Distance from nearest fresh water well Distance from nearest surface water | | |
| Pit Liner Thickness mil Below-Grade Tank: Volume bbls; Construction Material | | |
| | | |
| 12. Check Appropriate Box to Indicate Nature of Notice, Report, or Other Data NOTICE OF INTENTION TO: SUBSEQUENT REPORT OF: | | |
| | | |
| | | |
| | | |
| PULL OR ALTER CASING Multiple Completion | CASING TEST AND CEMEN | |
| OTHER: | OTHER: TA well/TA | status request X |
| 13. Describe Proposed or Completed Operations (Clearly state all pertinent details, and give pertinent dates, including estimated date of starting any proposed work) SEE RULE 1103. For Multiple Completions: Attach wellbore diagram of proposed completion or recompletion. | | |
| 1. RUPU & RU. | | |
| 2. ND wellhead/NU BOP. | | |
| 3. ⁶ RU wire line and perforate tubing @4023'. RD wire line. | | |
| POOH and lay down ESP and equipment. RIH w/bit. Tag @4116'. POOH w/bit. | | |
| 6. RIH w/CIBP set @4027'. | | |
| RU wire line & dump bail 35' of cement on top of CIBP. RD wire line. RIH and tag top of cement @3975'. Test casing to 600 PSI for 30 minutes and chart for the NMOCD. This Approval of Temporary Abandonment Expires A | | |
| 9. Test casing to 600 PSI for 30 minutes and chart for the | NMOCD. Abandonmer | t Expires |
| 10. ND BOP/NU TA wellhead. | | |
| 11. RDPU & RU. Clean location. Well is TA'd | RUPU 06/0 | 07/2013 RDPU~06/14/2013 ^ |
| I hereby certify that the information above is true and complete to the best of my knowledge and belief. I further certify that any pit or below-grade tank has been/will be | | |
| constructed or | | |
| closed according to NMOCD guidelines , a general permit or an (attached) alternative OCD-approved plan | | |
| SIGNATURE MEALY RADAN TITLE Administrative Associate DATE 07/24/2013 | | |
| TYPE OR PRINT NAME Mendy A. Johnson E-mail address: mendy johnson@oxy.com TELEPHONE NO. 806-592-6280 | | |
| For State Use Only | | |
| APPROVED BY DATE TITLE NTST MAR DATE -3/-20/3 | | |
| CONDITIONS OF APPROVAL IF ANY | | |
| | | |
| | | |

JUL 31 2013

Form C-103 Revised 5.27 200







Work Plan Report for Well:SHOU-150M03

Survey Viewer