1625 N. French Dr., Hobbs, NM 88240 Phone: (575) 393-6161 Fax: (575) 393-6720885 En DISTRICT II 811 S. First St., Artesia, NM 88210 Phone: (575) 748-1283 Fax: (575) 748-9720

DISTRICT IV 1220 S. St. Francis Dr., Santa Fe, NM 87505 Phone: (505) 476-3460 Fax: (505) 476-3462

State of New Mexico Energy, Minerals & Natural Resources Department

Phone: (575) 748-1283 Fax: (575) 748-9720
DISTRICT III
1000 Rio Bruzos Road, Aztec, NM 87410
DISTRICT IV
1270 S C T

Form C-102 Revised August 1, 2011 Submit one copy to appropriate District Office

□AMENDED REPORT

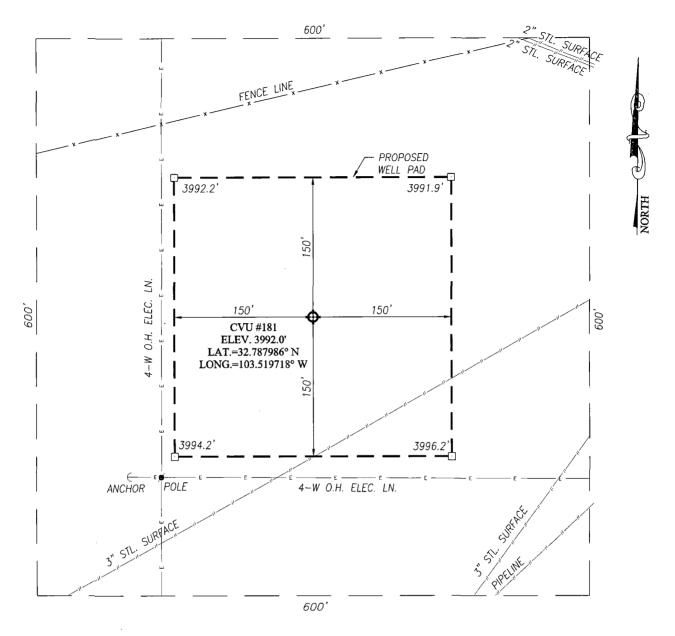
WELL LOCATION AND ACREAGE DEDICATION PLAT

30-02	1 Number 5-413	344	62180 VACHUM; GIRNBURG SAN ANDIRS							
Property Code 29923			Property Name CVU						Well Number 181	
OGRID No.			Operator Name CHEVRON USA INC						Elevation 3992'	
Surface Location										
UL or lot No.	Section	Township Range Lot Idn Feet from the North/South line Feet from the East/West					East/West line	County		
L	36	17-S 34-E 1420 SOUTH 730 WEST						LEA		
Bottom Hole Location If Different From Surface										
UL or lot No.	Section	Township	Range	Lot ldn	Feet from the	North/South line	Feet from the	East/West line	County	
Dedicated Acres	Joint or	Infill Co	onsolidation C	ode Ord	er No.					

NO ALLOWABLE WILL BE ASSIGNED TO THIS COMPLETION UNTIL ALL INTERESTS HAVE BEEN CONSOLIDATED OR A NON-STANDARD UNIT HAS BEEN APPROVED BY THE DIVISION

730'	GEODETIC COORDINATES NAD 27 NME SURFACE LOCATION Y=651341.8 N X=750039.1 E LAT.=32.787986 N LONG.=103.519718 W		OPERATOR CERTIFICATION I hereby certify that the information herein is true and complete to the best of my knowledge and belief, and that this organization either owns a working interest or unleased mineral interest in the land including the proposed bottom hole location or has a right to drill this well at this location pursuant to a contract with an owner of such mineral or working interest, or to a voluntary pooling agreement or a compulsory pooling order heretofore entered by the division. Signature Date Printed Name Churkov-Com E-mail Address SURVEYOR CERTIFICATION I hereby certify that the well location shown on this plat was plotted from field notes of actual surveys made by me or under my supervision, and that the same is true and correct to the best of my belief. JULY 26, 2013 Date of Survey Signature Stall of Professional Surveyor: ME 3239 ACR MINIMUMMENT JWSC W.O.: 13.11.0854

SECTION 36, TOWNSHIP 17 SOUTH, RANGE 34 EAST, N.M.P.M. LEA COUNTY NEW MEXICO



DIRECTIONS TO LOCATION

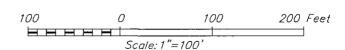
FROM THE INTERSECTION OF STATE HWY. 238 AND CO. RD. L51 (TEXAS CAMP), GO WEST ON CO. RD. L51 FOR APPROX. 0.5 MILES TO CHEVRON OFFICE. TURN RIGHT AND GO NORTH APPROX. 0.2 MILES. TURN LEFT AND GO WEST APPROX. 0.3 MILES. TURN RIGHT AND GO NORTH APPROX. 0.15 MILES. TURN LEFT AND GO WEST APPROX. 300 FEET TO EXIST. PAD CORNER. THIS LOCATION IS APPROX. 350 FEET NORTHWEST.



PROVIDING SURVEYING SERVICES SINCE 1946

JOHN WEST SURVEYING COMPANY 412 N. DAL PASO

HOBBS, N.M. 88240 (575) 393-3117 www.jwsc.biz



CHEVRON USA INC

CVU #181 WELL LOCATED 1420 FEET FROM THE SOUTH LINE AND 730 FEET FROM THE WEST LINE OF SECTION 36, TOWNSHIP 17 SOUTH, RANGE 34 EAST, N.M.P.M., LEA COUNTY, NEW MEXICO

 Survey Date: 7/26/13
 CAD Date: 7/31/13
 Drawn By: ACR

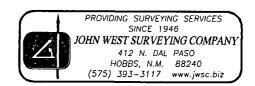
 W.O. No.: 13110854
 Rev: .
 Rel. W.O.:
 Sheet 1 of 1

VICINITY MAP

	16	TITO IS	14 NATTURAL LI18	13	18 8 5. HWY 8	2	16	15	O 14	13	18	17	16
	21	MARTIN	23 23	M-LIAMS	19	20	21	22	23	24	25. 63. 64.	E10SON 2.1.20	21
NO.	ROONE Y	27	26	1M 1017	30	29	28	27	26	25	30	29	28
TOWNWINGE	33	34	35	36	31	32	33 T 16 S	34	35	36	31	32	33
ľ	4	3	2		6	5	T17S	3	2		6	5	4
	9	10	11	12	7	8	9	10	11	12	7	В	9
	16	15	14	а R 33 E	R 34 E	17	16	15 ME	14 SCALERO	S7. 238 R 34 E	R 35 E	17	16
	21 HUMMIN GOIRO	22	100	24	E P. 19	20	21	22	L125	24	19	20	21
1	25 28 BIRD 25 ALER	27	26	25	30)	20	28	27	3UCK	EYE	30 BUCKEY	29 E	28
1 200		34	35	36	31	32 15	TEXAS 1 33 T 17 S	CA34 Mp	35	Q 35	31	32	33
	4	3 S ₇	2	- OH.	6	5	T 18 S	CVU	#181Z	1/	1. 2. 2. 2. 2. 2. 2. 2. 2. 2. 2. 2. 2. 2.	5	4
	9	10	29 11	o∪EREGHO	7 7	8	9	10	11	12	7	8	9
	16	15	14	13.	18	17	16	15	14	13	18	17	16

SCALE: 1" = 2 MILES

SEC. <u>36</u>	TWP. <u>17-S</u> RGE. <u>34-E</u>						
SURVEY	N.M.P.M.						
COUNTY	LEA STATE NEW MEXICO						
DESCRIPTION	1420' FSL & 730' FWL						
	3992'						
	CHEVRON USA INC						
-							
LEASE							





LOCATION VERIFICATION MAP



SCALE: 1" = 2000'

CONTOUR INTERVAL: BUCKEYE, N.M. - 5'

SEC. 36 TWP. 17-S RGE. 34-E

SURVEY N.M.P.M.

COUNTY LEA STATE NEW MEXICO

DESCRIPTION 1420' FSL & 730' FWL

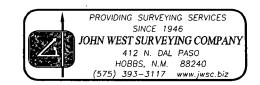
ELEVATION 3992'

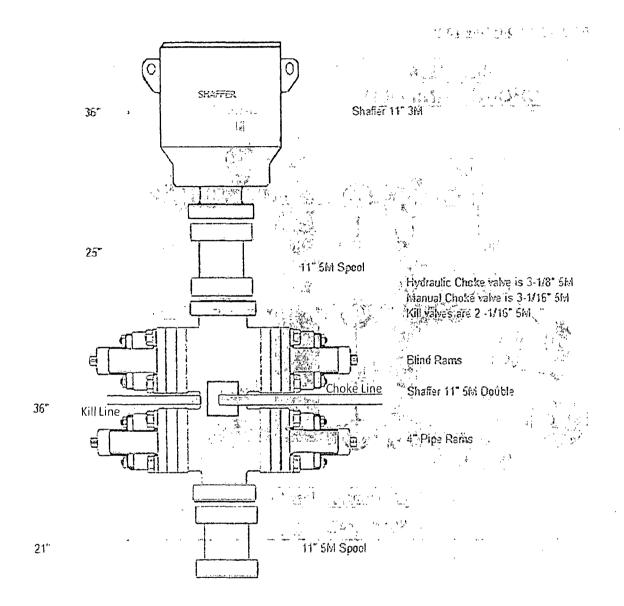
OPERATOR CHEVRON USA INC

LEASE CVU

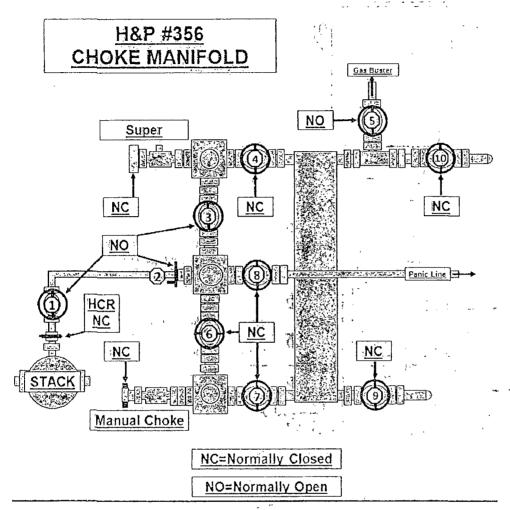
U.S.G.S. TOPOGRAPHIC MAP

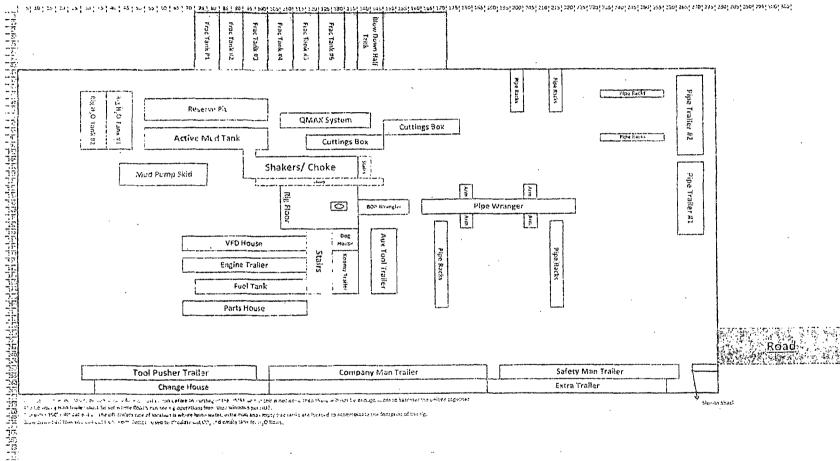
BUCKEYE, N.M.





Choke Manifold Diagram





The control of the co

Same Some field than the content for not former was to treate untity, and empty than telling thous,