DISTRICT I

DISTRICT II SEP 2 6 2013

State of New Mexico Energy, Minerals and Natural Resources Department

Form C-102 Revised July 16, 2010

Submit one copy to appropriate District Office

DISTRICT III 1000 Rio Brazos Rd., Aztec, NM 87410ECEIVED

OIL CONSERVATION DIVISION

1220 South St. Francis Dr. Santa Fe, New Mexico 87505

DISTRICT IV

1220 S. St. Francis Dr., Santa Fe, NM 87505

WELL LOCATION AND ACREAGE DEDICATION PLAT

□ AMENDED REPORT

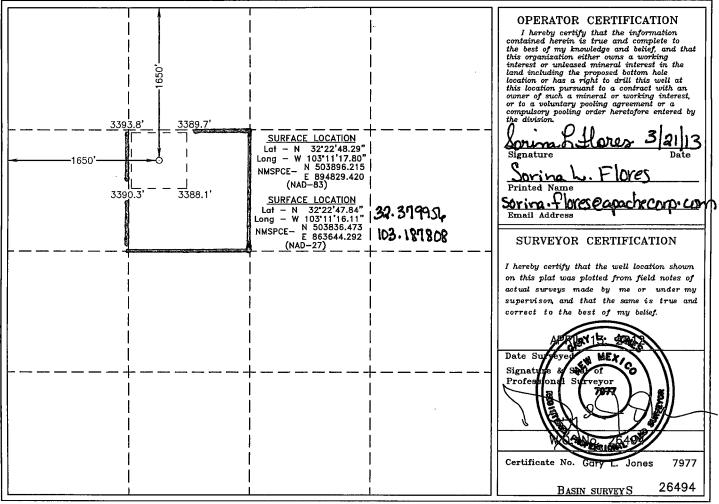
30-025- 4	1443 49210	Paddock Pool Name	-		
Property Code		Property Name  ELLIOTT EM "20" FEDERAL			
873		Operator Name E CORPORATION	Elevation 3390'		

### Surface Location

UL or lot No.	Section	Township	Range	Lot Idn	Feet from the	North/South line	Feet from the	East/West line	County
F	20	22 S	37 E		1650	NORTH	1650	WEST	LEA

#### Bottom Hole Location If Different From Surface

UL or lot No.	Section	Township	Range	Lot Idn	Feet from the	North/South line	Feet from the	East/West line	County
Dedicated Acres   Joint or Infill   Co			nsolidation (	ode Oro	der No.				•
40									



HOBBS OCD DISTRICT I 1625 N. French Dr., Hobbs, NM 88240

State of New Mexico Energy, Minerals and Natural Resources Department

Form C-102 Revised July 16, 2010

Submit one copy to appropriate

1301 W. Grand Avenue, Artesia, NH 80810 2 6 2013 DISTRICT III

1220 S. St. Francis Dr., Santa Fe, NM 87505

OIL CONSERVATION DIVISION

District Office

1000 Rio Brazos Rd., Aztec, NM 87410 RECEIVED DISTRICT IV

1220 South St. Francis Dr. Santa Fe, New Mexico 87505

WELL LOCATION AND ACREAGE DEDICATION PLAT

□ AMENDED REPORT

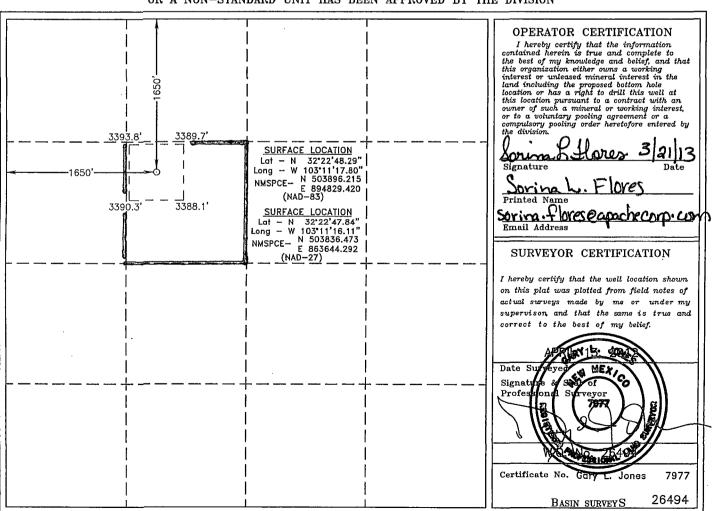
30-025-41443	Pool Code Blinebry D	Pool Name
Property Code	Property Name	Well Number
40164	ELLIOTT EM "20" FEDERAL	3
OGRID No.	Operator Name	Elevation
873	APACHE CORPORATION	3390'

# Surface Location

UL or lot No.	Section	Township	Range	Lot Idn	Feet from the	North/South line	Feet from the	East/West line	County
F	20	22 S	37 E		1650	NORTH	1650	WEST	LEA

## Bottom Hole Location If Different From Surface

UL or lot No.	Section	Township	Range	Lot Idn	Feet from the	North/South line	Feet from the	East/West line	County
Dedicated Acres	Joint of	r Infill Con	nsolidation (	Code Ord	der No.	<u></u>			



1625 N. French Dr., Hobbs, NN 68240

State of New Mexico Energy, Minerals and Natural Resources Department

Form C-102 Revised July 16, 2010

Submit one copy to appropriate
District Office

DISTRICT II 1301 W. Grand Avenue, Artesia, Nu 88210 6 2013

DISTRICT III

OIL CONSERVATION DIVISION 1220 South St. Francis Dr.

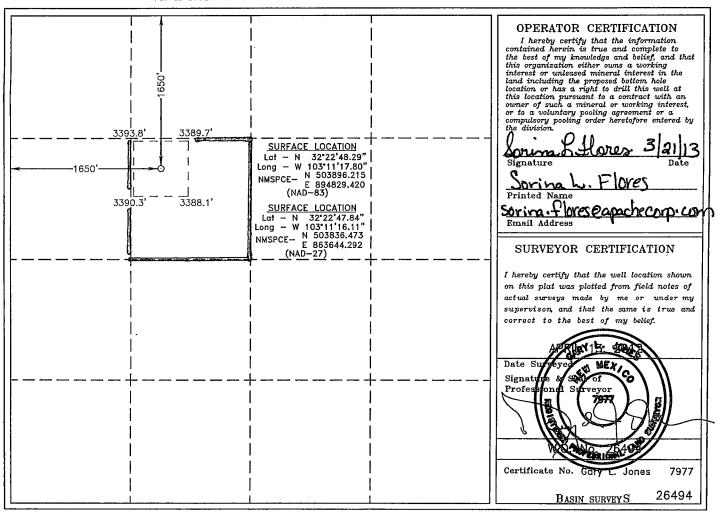
1220 S. St. Francis Dr., Santa Fe, NN 87505

1000 Rio Brazos Rd., Aztec, NM 87410

Santa Fe, New Mexico 87505

□ AMENDED REPORT

icou s. su francis i	WELL LOCATION AND ACREAGE DEDICATION PLAT											
	Number	,		Pool Code	7		Pool Name					
30-025-41443			60	240	<i>y</i>	Tubb	1960	<b>.</b>				
Property Code				•	Property Nam	ıe		Well Nu	ımber			
401	64			ELLIO'	TT EM "20"	FEDERAL		3				
OGRID N					Operator Nam	ie		Elevat				
873			APACHE CORPORATION					3390'				
	Surface Location											
UL or lot No.	Section	Township	Range	Lot Idn	Feet from the	North/South line	Feet from the	East/West line	County			
F	20	22 S	37 E		1650	NORTH	1650	WEST	LEA			
			Bottom	Hole Loc	eation If Diffe	rent From Sur	face					
UL or lot No.	Section	Township	Range	Lot Idn	Feet from the	North/South line	Feet from the	East/West line	County			
					<u> </u>							
Dedicated Acre	s Joint o	or Infill Co	nsolidation (	Code Or	der No.							
40												



1625 N. French Dr., Hobbs, NK 68240 DISTRICT I

State of New Mexico Energy, Minerals and Natural Resources Department

Form C-102 Revised July 16, 2010

DISTRICT II 1301 W. Grand Avenue, Artesia, NM 88210 2 6 2013

OIL CONSERVATION DIVISION

Submit one copy to appropriate District Office

DISTRICT III
1000 Rio Brazos Rd., Aztec, NM 87410

PECEIVED 1220 S. St. Francis Dr., Santa Fe, NM 87505

1220 South St. Francis Dr. Santa Fe, New Mexico 87505

WELL LOCATION AND ACREAGE DEDICATION PLAT

☐ AMENDED REPORT

30-025- 4	19190 Drinkard	ol Name
Property Code	Property Name	Well Number
40164	ELLIOTT EM "20" FEDERAL	3
OGRID No.	Operator Name	Elevation
873	APACHE CORPORATION	3390'

# Surface Location

Г	UL or lot No.	Section	Township	Range	Lot Idn	Feet from the	North/South line	Feet from the	East/West line	County
	F	20	22 S	37 E		1650	NORTH	1650	WEST	LEA

# Bottom Hole Location If Different From Surface

					Босоот	11010 110	odolom in Dillo	Tomo IIomi Dui	2400		
	UL or lot No.	Section	Townsh	ip	Range	Lot Idn	Feet from the	North/South line	Feet from the	East/West line	County
										ļ	
	Dedicated Acres	Toint	r Infill	Co	nsolidation (	Codo I On	der No.	1		<u> </u>	<u> </u>
1	Deutcateu Acres	3011111		CO	nondadion (	Lode   Or	der No.				
1	UL	l									
	10		1								

3393.8' 3389.7'    SURFACE LOCATION   Lot - N 32'22'48.29"   Long - W 103'11'17.80"   NMSPCE - E 894829.420   (NAD-83)   SURFACE LOCATION   Lot - N 32'22'47.84"   Long - W 103'11'18.11"   NMSPCE - E 8958544.292   (NAD-27)   (NAD-27)	OPERATOR CERTIFICATION  I hereby certify that the information contained herein is true and complete to the best of my knowledge and belief, and that this organization either owns a working interest or unleased mineral interest in the land including the proposed bottom hole location or has a right to drill this well at this location pursuant to a contract with an owner of such a mineral or working interest, or to a voluntary pooling agreement or a compulsory pooling order heretofore entered by the division.  Surveyor Certification  I hereby certify that the well location shown on this plat was plotted from field notes of actual surveys made by me or under my supervison, and that the same is true and correct to the best of my belief.  Date Surveyor the same of the same is true and correct to the best of my belief.  Certificate No. Gay L. Jones 7977  Basin surveys 26494

DISTRICT I

1625 N. French Dr., Hobbs, NW 88249 2 6 2013 DISTRICT II

State of New Mexico Energy, Minerals and Natural Resources Department

Form C-102 Revised July 16, 2010

Submit one copy to appropriate District Office

DISTRICT III
1000 Rio Brazos Rd., Aztec, NM 87410

DIVISION
1220 South St Francis R Santa Fe, New Mexico 87505

WELL LOCATION AND ACREAGE DEDICATION PLAT

DISTRICT IV 1220 S. St. Francis Dr., Santa Fe, NM 87505

□ AMENDED REPORT

30-025-41449	Pool Code Wantz ABO	e
Property Code	Property Name	Well Number
40164	ELLIOTT EM "20" FEDERAL	3
OGRID No.	Operator Name	Elevation
873	APACHE CORPORATION	3390'

#### Surface Location

1	UL or lot No.	Section	Township	Range	Lot Idn	Feet from the	North/South line	Feet from the	East/West line	County
	F	20	22 S	37 E		1650	NORTH	1650	WEST	LEA

### Bottom Hole Location If Different From Surface

UL or lot No.	Section	Township	Range	Lot Idn	Feet from the	North/South line	Feet from the	East/West line	County
Dedicated Acres	Joint o	r Infill Co	nsolidation (	Code Ore	der No.				

