Submit I Copy To Appropriate District Office	State of New Me	exico	Form C-103				
District 1 (575) 393-6161	Energy, Minerals and Natural Resources		Revised July 18, 2013 WELL API NO.				
1625 N. French Dr., Hobbs, NM 88240 <u>District II</u> – (575) 748-1283	OH GOVERNAMON	PHUGION	30-025-41369				
811 S. First St., Artesia, NM 88210	OIL CONSERVATION		5. Indicate Type of Lease				
<u>District III</u> - (505) 334-6178 1000 Rio Brazos Rd., Aztec, NM 87410	1220 South St. Francis Dr.		STATE S FEE				
<u>District IV</u> – (505) 476-3460 1220 S. St. Francis Dr., Santa Fe, NM 87505	Santa Fe, NM 87	7303	6. State Oil & Gas Lease No.				
SUNDRY NOT	TICES AND REPORTS ON WELLS		7. Lease Name or Unit Agreement Name				
	OSALS TO DRILL OR TO DEEPEN OR PLU ICATION FOR PERMIT" (FORM C-101) FO	VACUUM GRAYBURG SAN ANDRES UNIT					
1. Type of Well: Oil Well	Gas Well Other		8. Well Number 113				
2. Name of Operator	F	lobus ocd	9. OGRID Number 4323				
CHEVRON U.S.A. INC.	htt	34/ # 0 0040	y, deskib remoti				
 Address of Operator SMITH ROAD, MIDLAND, 		ð∜ 1 2 2013	10. Pool name or Wildcat VACUUM GRAYBURG SAN ANDRES				
4. Well Location		RECEIVED					
Unit Letter: P 820	feet from SOUTH line and 175 fee	et from the EAST	line				
Section 1		Range 34E	NMPM County LEA				
	11. Elevation (Show whether DR, 3985' GR	, RKB, RT, GR, etc.					
12. Check	Appropriate Box to Indicate N	ature of Notice,	Report or Other Data				
NOTICE OF I	NTENTION TO:	SUB	SEQUENT REPORT OF:				
PERFORM REMEDIAL WORK		REMEDIAL WOR					
TEMPORARILY ABANDON		COMMENCE DR	_				
PULL OR ALTER CASING	· · · · · · · · · · · · · · · · · · ·	CASING/CEMEN	T JOB				
DOWNHOLE COMMINGLE							
CLOSED-LOOP SYSTEM ☐ OTHER: NEW WELL IS RE-	STAKED – MOVED FOOTAGES	OTHER:					
	ork). SEE RULE 19.15.7.14 NMAC		d give pertinent dates, including estimated date mpletions: Attach wellbore diagram of				
PLEASE FIND ATTACHED, THE	•	ΓΙΟΝS ΤΟ WELL,	LOCATION VERIFICATION MAP, AND				
VICINITY MAP.							
THIS NEW WELL WAS RE-STA	KED, AND MOVED 150' NORTH	OF PRIOR POSIT	ION.				
A NSL ORDER IS BEING SOUGH PLATS.	HT THROUGH SANTA FE, AND T	HEY WILL RECE	EIVE NOTICE OF RE-STAKING AND NEW				
ANY QUESTIONS SHOULD BE	DIRECTED TO EDGAR ACERO, C	CHEVRON, AT 68	7-7343				
Spud Date:	Ríg Release Da	ate:					
,,,,,,,,,,,,,,,,,,,,,,,,,,,,,,,,,,,,,,,	Nig Notease Da	L	de los plantidos minimos de la companio della companio de la companio de la companio della compa				
hereby certify that the information	above is true and complete to the be	est of my knowledg	ge and belief.				
SIGNATURE MUSE MIN	<u> Je. In</u> title regi	JLATORY SPECI	ALIST DATE 11/07/2013				
Type or print name DENISE PINE) KERTON E-mail address	s: leakejd@chevro					
For State Use Only	/ ,		AI∩\/ 16 ຄ ባ∩ 19				
APPROVED BY	TITLE P	etroleum Engin	eer NOV 1 2 2013				
Conditions of Approved (if any):							

DISTRICT 1
1625 N French Dr., Hobbs, NM 88240
Plione: (575) 393-6161 Fax (575) 393-0720
DISTRICT II
811 S First SI, Artesia, NM 88210
Phone: (575) 748-1283 Fax (575) 748-9720
DISTRICT III
1000 Rin Brazos Road, Azec, NM 87410
Phone: (505) 334-6178 Fax. (505) 334-613
DISTRICT IV
1220 S. St Francis Dr., Santu Fe, NM 87505
Phone: (505) 476-3460 Fax. (505) 476-3462

State of New Mexico HOB Energy, Minerals & Natural Resources Department

OIL CONSERVATION DIVISION 1220 South St. Francis Dr.

1220 South St. Francis Dr. Santa Fe, New Mexico 87505

HOBBS OCD trinent

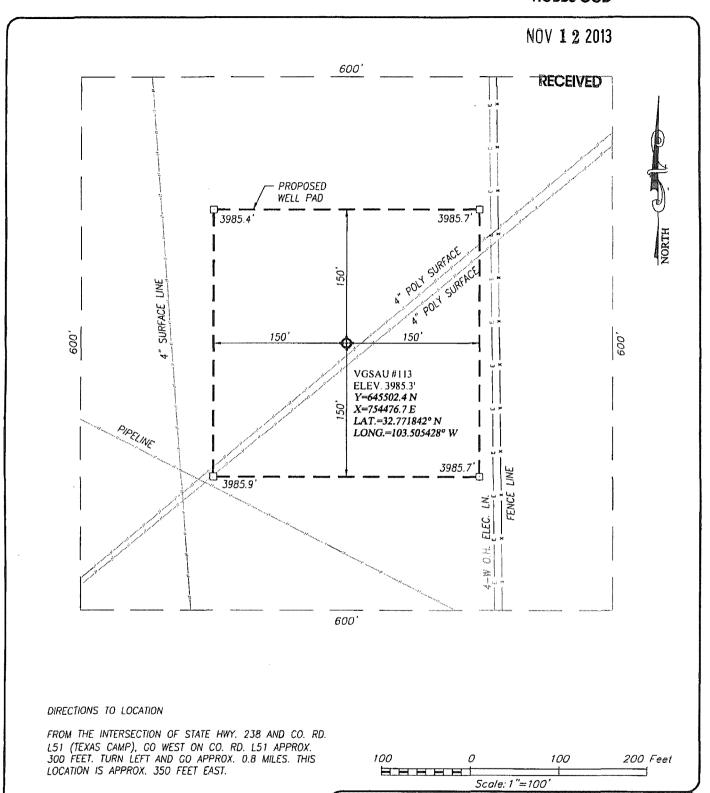
NOV 1 2 2013

Form C-102
Revised August 1, 2011
Submit one copy to appropriate
District Office

MAMENDED REPORT

RECEIVED

WELL LOCATION AND ACREAGE DEDICATION PLAT								
API Number 30-025-4131	69	lo	Pool Code 2187	D VA	cuun' G	Pool Name	MANDER	4
Property Code VACUUM BRAY DU				Property Name VGSAU	it we	Well Number		
OGRID No.			Operator Nam		DRAS UNI	E	llevation 3985'	
CHEVRON USA INC Surface Location 3985'								3763
UL or lot No. Section	Township					East/West line	County	
P 1	18-S	S 34-E 820 SOUTH				175	EAST	LEA
				e Location If Diffe				
UL or lot No. Section	Township Range		Lot ldn	Feet from the	North/South line	Feet from the	East/West line	County
Dedicated Acres Joint or	Infill Co	onsolidation Co	ode Ord	ler No.				
40								
NO ALLOWABLE WILL BE ASSIGN	ED TO THIS CO	MPLETION UN	TIL ALL INTE	RESTS HAVE BEEN C	ONSOLIDATED OR A N	ION-STANDARD UNI	T HAS BEEN APPROVE	D BY THE DIVISION
			GEODETIC NAD SURFAC Y = 64: X = 75 LAT. = 32	COORDINATES 27 NME E LOCATION 5502.4 N 4476.7 E 2.771842 N 03.505428 W	/	OPER I bereby cer complete to that this org unlessed mi proposed be well at this of such min pooling agn heretofore e Signature Printed Ni L mail Ac SURV I bereby cee was plotted me or unde and correct Date of Su Signature	ATOR CERTIFI tify that the information be the best of my knowledge anization either owns a we ineral interest in the land in stom hole location or bas locatio a pursuant to a cont cral or working interest, on cement or a compulsory pe ant sectify the division. Life of the compulsory pe ant sectify the division time EYOR CERTIFI riffy that the well location from field notes of actual r my supervision, and that to the best of my belief. NOVEMBER 7,	CATION erein is true and and belief, and orking interest or achiding the aright to drill this ract with an owner to a voluntary politing order II OTZOJE Latte LYEON-CON CATION shown on this plat surveys made by the same is sue 2013 Surveyer:



CHEVRON USA INC

VGSAU #113 WELL
LOCATED 820 FEET FROM THE SOUTH LINE
AND 175 FEET FROM THE EAST LINE OF SECTION 1,
TOWNSHIP 18 SOUTH, RANGE 34 EAST, N.M.P.M.,
LEA COUNTY, NEW MEXICO

 Survey Date: 11/7/13
 CAD Date: 11/7/13
 Drawn By: BKL

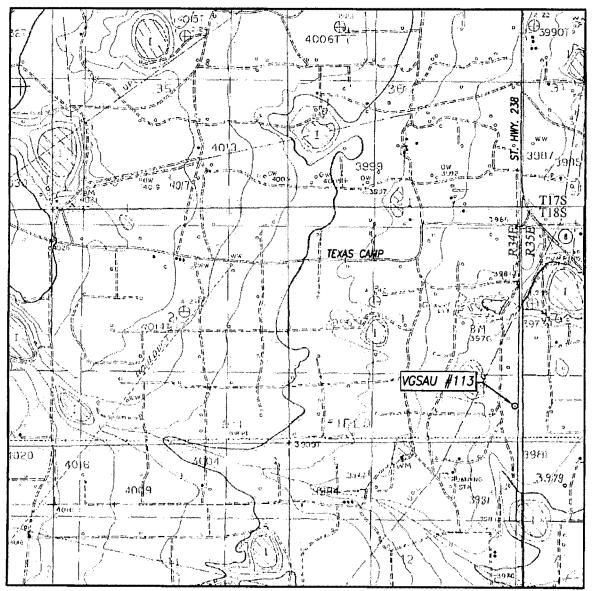
 W.O. No.: 13111253
 Rev: .
 Rel. W.O.: 13110856
 Sheet 1 of



PROVIDING SURVEYING SERVICES
SINCE 1946
JOHN WEST SURVEYING COMPANY

OHN WEST SURVEYING COMPANY 412 N. DAL PASO HOBBS, N.M. 88240 (575) 393–3117 www.jwsc.biz

LOCATION VERIFICATION MAP RECEIVED



SCALE: 1'' = 2000'

CONTOUR INTERVAL: BUCKEYE, N.M. - 5'

SEC. 1 TWP. 18-S RGE. 34-E

SURVEY N.M.P.M.

COUNTY LEA STATE NEW MEXICO

DESCRIPTION 820' FSL & 175' FEL

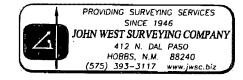
ELEVATION 3985'

OPERATOR CHEVRON USA INC

LEASE VGSAU

U.S.G.S. TOPOGRAPHIC MAP

BUCKEYE, N.M.



NOV 1 2 2013

VICINITY MAP

RECEIVED

16	15 TE CO		13	18 F	17	16	15	Ç	13	18	17	16
21	S S N N N N N N N N N N N N N N N N N N	23	W_LIAMS	19	20	21	22	2.3	24	13 5. 23. 83.	NOSO13 0217	21
28	27	25	25 JOS	30	29	78	27	26	25	30	29	28
2° 60	34	35	36	31	32	33 T 16 S	34	35	36	31	32	33
4	3	2		6	5	T 17 S	3	2		6	\$	4
9	10	11	12	7	8	9	10	11	12	7	8	9
16	15	14		R 34 E	17	16	15 ME	14 SCALERO	ST. 238 R 34 E		17	16
7-121 121 128 128	22	Street	24	CRO,	20	.5%/ 21	22	L125 23	24	19	20	21
28 WESCA	EFO "	26	25	30)	20	28	²⁷ I	26 BUCK		30 BUCKE	2 9	28
33	34	35	36	I A	32 13	T 17 S	CAN	35	36 1	31	32	33
^	3	2	HO .	6	5	T 18 S	<u>V</u> GS/	¥113		1. 5. 4. 1. 1. 1. 1. 1. 1. 1. 1. 1. 1. 1. 1. 1.	5	4
9	10	120	ă OUEREGHO	\$2 ₁₇ 7	8	9	10	¥ †	12	7	8	g
16	15	14	13	18	17	16	15	14	13	18	17	16

SCALE: 1" = 2 MILES

SEC1	TWP. <u>18-S</u> RGE. <u>34-E</u>						
SURVEY	N.M.P.M.						
COUNTY	LEA STATE NEW MEXICO						
	820' FSL & 175' FEL						
ELEVATION _	<i>3985</i> '						
OPERATOR	CHEVRON USA INC						
LEASE	VGSAU						

