District I 1625 N. French Dr., Hobbs, NM 88240 Phone; (575) 393-6161 Fax: (575) 393-0720 State of New Mexico

Revised August 1, 2011 Submit one copy to appropriate

Energy, Minerals & Natural Resources Department District II Phone: (575) 748-1283 Fax: (575) 748-973 HOBBS OCD

OIL CONSERVATION DIVISION 1220 South St. Francis Dr.

District Office

Form C-102

District III 1000 Rio Brazos Road, Aztec, NM \$7410 Phone: (505) 334-6178 Fax: (505) 334-6178 NOV 2 6 2013

Santa Fe, NM 87505

☐ AMENDED REPORT

District IV 1220 S. St. Francis Dr., Santa Fe, NM 87505 Phone: (505) 476-3460 Fax: (505) 476-3462

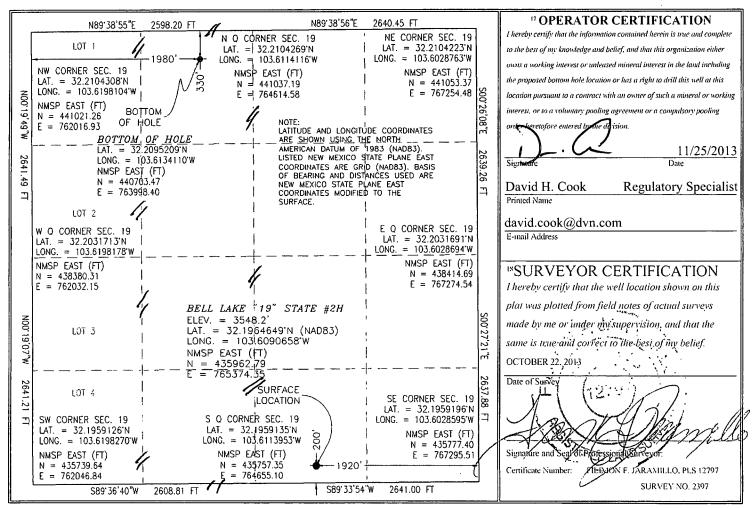
PROFESSE DEDICATION AND ACREAGE DEDICATION PLAT

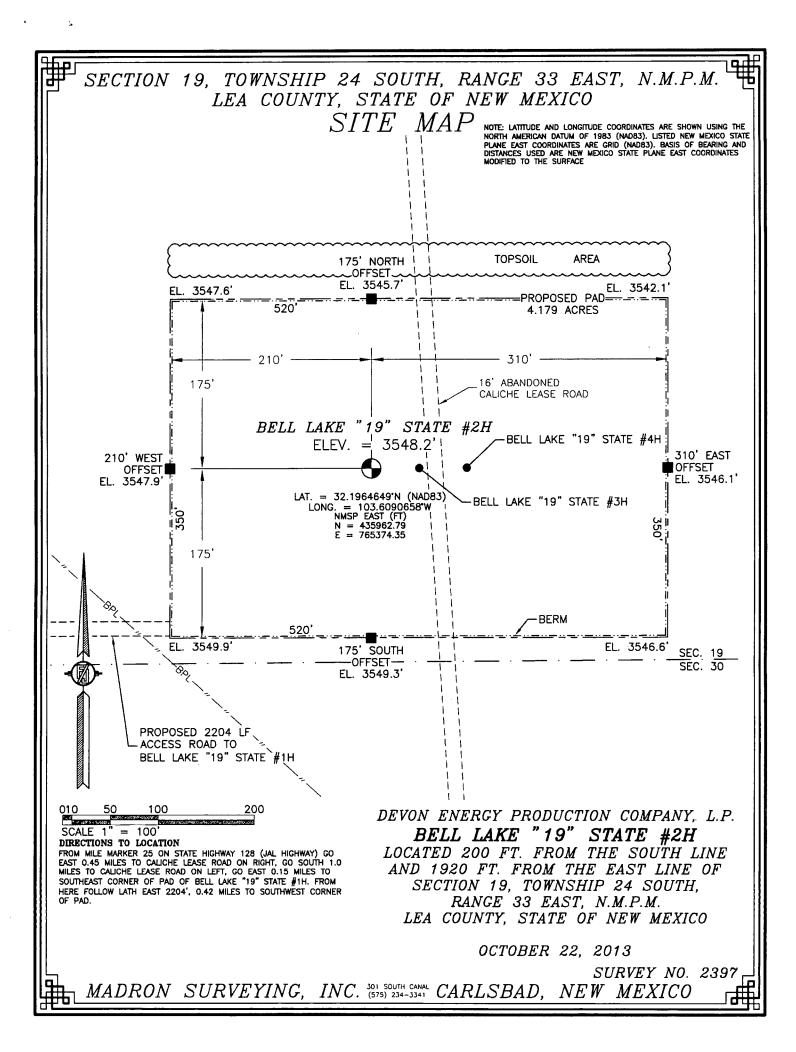
	a *===				
30-026-4		² Pool Code 97964	WC-025 G-07 S243225C; LOWER BONE SPRING		
⁴ Property Code		⁵ Pr	⁶ Well Number		
39747		BELL LA	2Н		
⁷ OGRID No.	•	⁹ Elevation			
6137	DEVO	ON ENERGY PRO	3548.2		

10 Surface Location

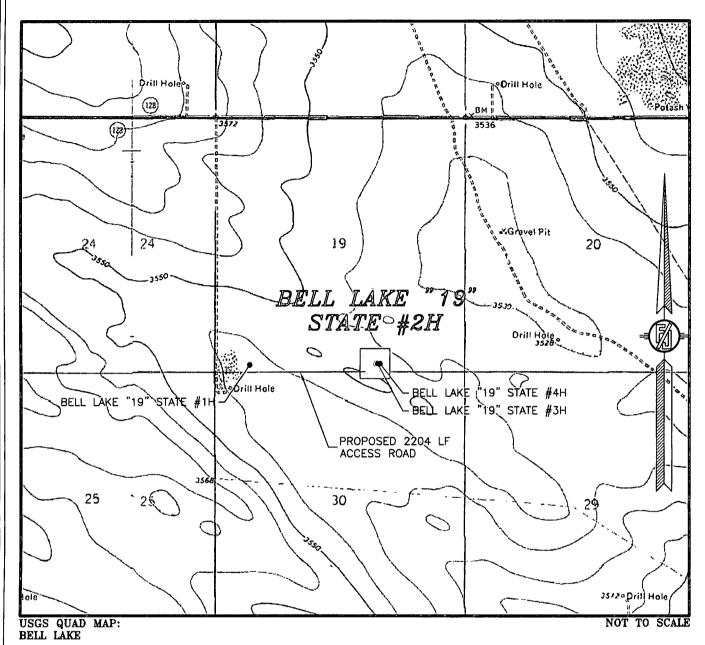
9 24 S	33 E		200	SOUTH	1920	EAST	LEA
					-/-/	2,10.	DEA
	" Bo	ttom Ho	le Location I	f Different Fron	n Surface		
ion Township	Range	Lot Idn	Feet from the	North/South line	Feet from the	East/West line	County
24 S	33 E		330	NORTH	1980	WEST	LEA
)		on Township Range 24 S 33 E	Township Range Lot Idn 24 S 33 E	Township Range Lot Idn Feet from the 330	Township Range Lot Idn Feet from the North/South line 330 NORTH	24 S 33 E 330 NORTH 1980	Township Range Lot Idn Feet from the North/South line Feet from the East/West line VEST

No allowable will be assigned to this completion until all interests have been consolidated or a non-standard unit has been approved by the division.





SECTION 19, TOWNSHIP 24 SOUTH, RANGE 33 EAST, N.M.P.M. LEA COUNTY, STATE OF NEW MEXICO LOCATION VERIFICATION MAP



DEVON ENERGY PRODUCTION COMPANY, L.P.

BELL LAKE "19" STATE #2H

LOCATED 200 FT. FROM THE SOUTH LINE

AND 1920 FT. FROM THE EAST LINE OF

SECTION 19, TOWNSHIP 24 SOUTH,

RANGE 33 EAST, N.M.P.M.

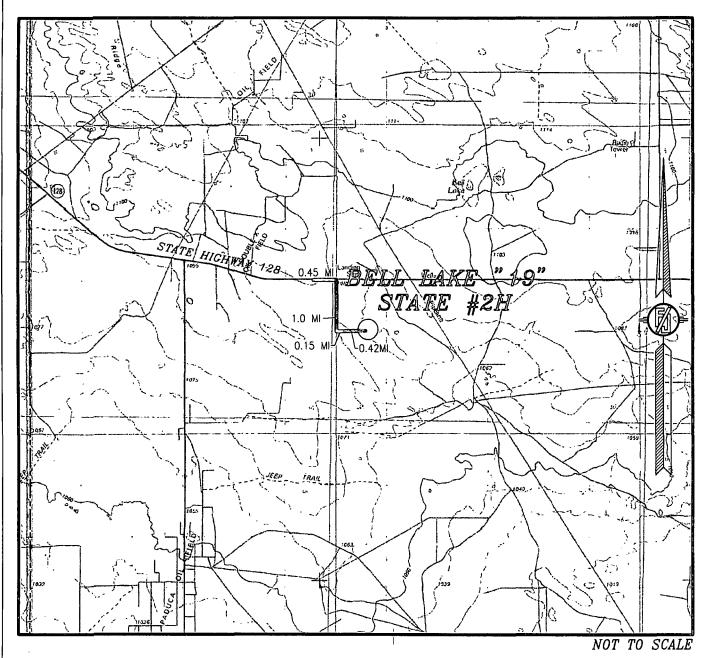
LEA COUNTY, STATE OF NEW MEXICO

OCTOBER 22, 2013

SURVEY NO. 2397

MADRON SURVEYING, INC. 301 SOUTH CANAL CARLSBAD, NEW MEXICO

SECTION 19, TOWNSHIP 24 SOUTH, RANGE 33 EAST, N.M.P.M. LEA COUNTY, STATE OF NEW MEXICO VICINITY MAP



DEVON ENERGY PRODUCTION COMPANY, L.P.

BELL LAKE "19" STATE #2H LOCATED 200 FT. FROM THE SOUTH LINE AND 1920 FT. FROM THE EAST LINE OF SECTION 19, TOWNSHIP 24 SOUTH. RANGE 33 EAST, N.M.P.M. LEA COUNTY, STATE OF NEW MEXICO

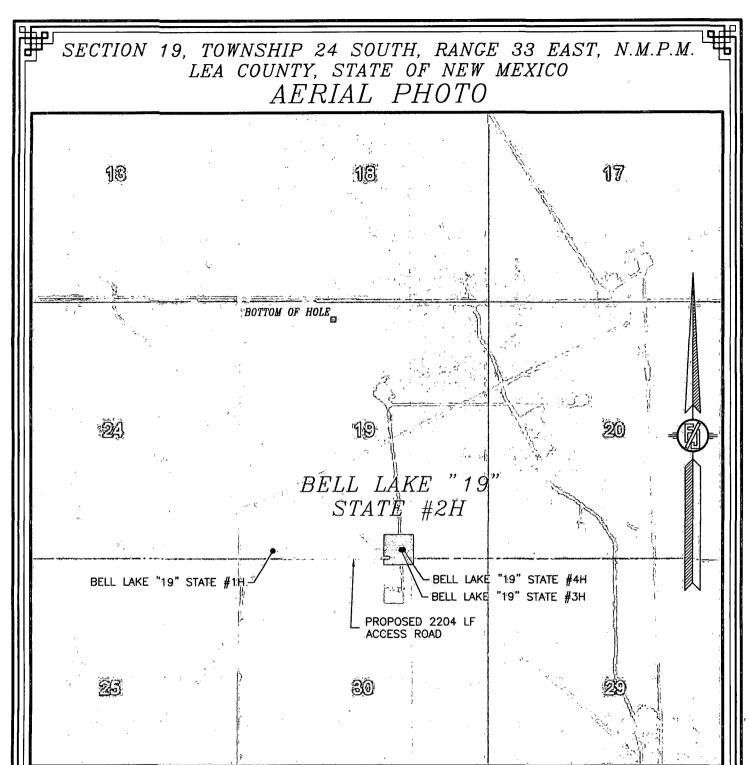
OCTOBER 22, 2013

DIRECTIONS TO LOCATION

FROM MILE MARKER 25 ON STATE HIGHWAY 128 (JAL HIGHWAY) GO EAST 0.45 MILES TO CALICHE LEASE ROAD ON RIGHT, GO SOUTH 1.0 MILES TO CALICHE LEASE ROAD ON LEFT, GO EAST 0.15 MILES TO SOUTHEAST CORNER OF PAD OF BELL LAKE "19" STATE #1H. FROM HERE FOLLOW LATH EAST 2204', 0.42 MILES TO SOUTHWEST CORNER OF PAD.

SURVEY NO. 2397

MADRON SURVEYING, INC. 301 SOUTH CANAL CARLSBAD, NEW MEXICO



NOT TO SCALE AERIAL PHOTO: GOOGLE EARTH MARCH 2012

DEVON ENERGY PRODUCTION COMPANY, L.P. BELL LAKE "19" STATE #2H

BELL LAKE 19 STATE #2H
LOCATED 200 FT. FROM THE SOUTH LINE
AND 1920 FT. FROM THE EAST LINE OF
SECTION 19, TOWNSHIP 24 SOUTH,
RANGE 33 EAST, N.M.P.M.
LEA COUNTY, STATE OF NEW MEXICO

OCTOBER 22, 2013

SURVEY NO. 2397

MADRON SURVEYING, INC. 301 SOUTH CARLSBAD, NEW MEXICO